

MAILING ADDRESS	LAND	DESCRIPTION MPROVEMENTS TOTAL VALUE	TAXES CHARGED	DECEMBER TAXES PENALTY	JUNE TAXES	PENALTY TOTA	JENT DAT	
			C. Starter					
COUNTY TOTAL BREA	KDOWN	FIRST TAXES	HALF	SECOND	HAL	E TOTAL	DELINQUE	
	••••••	·····	PAID	TAX	PAID			••
JONES, THELMA EILEEN RT. 1 BOX 539	15-01-18 24 0037.39A							DESCRIPT OF
PROCTORVILLE, DHID PARCEL-ID 18-001-0100.000	AUV 920	AGR USE CODE 100 00 920			1			
JONES, THELMA EILEEN RT. 1 BOX 539	15-01-18 24 0038.16A	707 CEN. PT E PT. AGR USE CODE 101	••••••	••••••	••••••	••••••		••
PROCTORVILLE, OHIO PARCEL-ID 18-001-0200.000	AUV 1,610 HOMESITE VAL	9,800 11,410 LUE LISTED BELOW						
JONES, THELMA EILEEN RT. 1 BOX 539	770 15-01-18 24 FRD.	9,800 10,570 707 E PT W SIDE O				•••••		
PROCTORVILLE, OHIO PARCEL-ID 18-001-0300.000	0000.91A AUV 100	RES USE CODE 501 00 100						
WILLIAMSCN, BURNIE & EMMA LOU RT. 1 BOX 665-A	115-01-18 24		•••••••••••••••••••••••••••••••••••••••	••••••				••
PROCTORVILLE, OHIO 45669-00 PARCEL-ID 18-001-0400.000	•79A 0 0000.71A 850	AGR USE CODE 100 00 850			123.8			
RAMEY, GARY R.	15-01-18 24	707 PT E PT.						
RT. 1 PROCTORVILLE, OHIO PARCEL-ID 18-001-0500.000	0000.79A 1,010	RES USE CODE 501 00 1,010	100000000					
NILLIAMSON, BURNIE & EMMA L. RT. 1 BOX 665-A	15-01-18 24 0000.35A	707 PT E PT. RES USE CODE 511		•••••	••••••	•••••	•••••	•••
PROCTORVILLE, OHIO 45669-000 PARCEL-ID 18-001-0600.000	440	2,960 3,400						
ILLIAMSCN, BURNIE & EMMA L. RT. 1 BOX 665-A PROCTORVILLE, OHIO 45669-000	RD. LESS 1.3		••••••			•••••	••••	•••
ARCEL-ID 18-001-0700.000	420	00 420						
NILLIAMSCN, BURNIE & EMMA L. RT. 1 BOX 665-A PROCTORVILLE, DHIO 45669-000	15-01-18 24 RD PT.	707 PT E PT W OF	••••••	•••••	••••••	•••••	•••••	••
PARCEL-ID 18-001-0800.000	420	AGR USE CODE 101 570 990						
	1.1.2.2							
					The second		1	
-								
			•					
TAX RAT A/R RED FACTOR 04.0546 OTH RED FACTOR 05.2538	LAWRENCE TAX DISTRICT 1	GENERAL TAX LIST A COUNTY RE 8-ROME TWP-FAIRLAND	AL ESTATE TAXES AND SP S-D-	AND PUBLIC UTILITY P PECIAL ASSESSMENTS	PROPERTY S 01/20/	INTEREST RA	EAR 1988 ATE NO 2447	· ·
A/R RED FACTOR 04.0546	TAX DISTRICT 1	COUNTY REA	AL ESTATE TAXES AND SE	AND PUBLIC UTILITY P PECIAL ASSESSMENTS DECEMBER TAXES PENALTY	S 01/20/	INTEREST RA	ATE NO 2447	
A/R RED FACTOR 04.0546 OTH RED FACTOR 05.2538 OWNER'S NAME MAILING ADDRESS	TAX DISTRICT 1	COUNTY REALSAND L8-ROME TWP-FAIRLAND DESCRIPTION PROVEMENTS TOTAL VALUE	AL ESTATE TAXES AND SF S.D.	DECEMBER DENALTY	S 01/20/	89 PAGE	ATE NO 2447	
A/R RED FACTOR 04.0546 OTH RED FACTOR 05.2538 OWNER'S NAME MAILING ADDRESS ILLIAMSON, BURNIE ETAL RT. 1 BOX 665-A PROCTORVILLE, DHIO 45669 JUDG. ENTRY CASE #85-284	R. 15 T. 1 S. SEE 1983 DUP)	COUNTY REAL COUNTY REAL DESCRIPTION PROVEMENTS TOTAL VALUE , 24 PT 707 CCP ( 0.36ACS. AGR USE CODE 100	AL ESTATE TAXES AND SF S.D.	DECEMBER DENALTY	S 01/20/	89 PAGE	ATE NO 2447	
A/R RED FACTOR 04.0546 OTH RED FACTOR 05.2538 OWNER'S NAME MAILING ADDRESS ILL I AMSON, BURN IE ETAL RT. 1 BOX 665-A PROCTOR VILLE, OHIO 45669 JUDG. ENTRY CASE #85-284 ARCEL- ID 18-001-0810.000	TAX DISTRICT 1	COUNTY REAL COUNTY REAL DESCRIPTION PROVEMENTS TOTAL VALUE 24 PT 707 CCP ( 0.36ACS. AGR USE CODE 100 00 500	AL ESTATE TAXES AND SF S.D.	DECEMBER DENALTY	S 01/20/	89 PAGE	ATE NO 2447	
A/R RED FACTOR 04.0546 OTH RED FACTOR 05.2538 OWNER'S NAME MAILING ADDRESS ILLIAMSON, BURN IE ETAL RT. 1 BOX 665-A PROCTORVILLE, OHIO 45669 JUDG. ENTRY CASE #85-284 ARCEL-ID 18-001-0810.000	TAX DISTRICT 1	COUNTY REAL COUNTY REAL DESCRIPTION PROVEMENTS TOTAL VALUE , 24 PT 707 CCP ( 0.36ACS. AGR USE CODE 100	AL ESTATE TAXES AND SF S.D.	DECEMBER DENALTY	S 01/20/	89 PAGE	ATE NO 2447	
A/R RED FACTOR 04.0546 OTH RED FACTOR 05.2538 OWNER'S NAME MAILING ADDRESS ILL IAMSON, BURN IE ETAL RT. 1 BOX 665-A PROCTORVILLE, OHIO 45669 JUDG. ENTRY CASE #85-284 ARCEL-ID 18-001-0810.000 AMEY, GARY R. RT. 1 PROCTORVILLE, OHIO ARCEL-ID 18-001-0900.000	TAX DISTRICT 1 LAND IMP R. 15 T. 1 S. SEE 1983 DUP) 500 15-01-18 24 RD PT. 0000.65A 850	COUNTY REAL COUNTY	AL ESTATE TAXES AND SF S.D.	DECEMBER DENALTY	S 01/20/	89 PAGE	ATE NO 2447	
A/R RED FACTOR 04.0546 OTH RED FACTOR 05.2538 OWNER'S NAME MAILING ADDRESS ILL I AMSON, BURN IE ETAL RT. 1 BOX 665-A PROCTORVILLE, OHIO 45669 JUDG. ENTRY CASE #85-284 ARCEL-ID 18-001-0810.000 AMEY, GARY R. RT. 1 PROCTORVILLE, OHIO ARCEL-ID 18-001-0900.000	TAX DISTRICT 1 LAND IMP R. 15 T. 1 S. SEE 1983 DUP) 500 15-01-18 24 RD PT. 0000.65A 850 15-01-18 24 OF RD. LESS	COUNTY REAL COUNTY	AL ESTATE TAXES AND SF S.D.	DECEMBER DENALTY	S 01/20/	89 PAGE	ATE NO 2447	
A/R RED FACTOR 04.0546 OTH RED FACTOR 05.2538 OWNER'S NAME MAILING ADDRESS ILLIAMSON, BURNIE ETAL RT. 1 BOX 665-A PROCTORVILLE, OHIO 45669 JUDG. ENTRY CASE #85-284 ARCEL-ID 18-001-0810.000 AMEY, GARY R. RT. 1 PROCTORVILLE, OHIO ARCEL-ID 18-001-0900.000 CODYARD, ABE LIFE EST. RT. 1 BOX 540 PROCTORVILLE, OHIO 45638 ARCEL-ID 18-001-1000.000	TAX DISTRICT 1 LAND IMP R. 15 T. 1 S. SEE 1983 DUP) 500 15-01-18 24 RD PT. 0000.65A 850 15-01-18 24 0F RD. LESS 0000.43A 560	COUNTY REAL COUNTY	AL ESTATE TAXES AND SF S.D.	DECEMBER DENALTY	S 01/20/	89 PAGE	ATE NO 2447	
A/R RED FACTOR 04.0546 OTH RED FACTOR 05.2538	TAX DISTRICT 1 LAND IMP R. 15 T. 1 S. SEE 1983 DUP) 500 15-01-18 24 RD PT. 0000.65A 850 15-01-18 24 OF RD. LESS 0000.43A 560 15-01-18 24 3.39A 0001.49A	COUNTY REAL COUNTY REAL COUNTY REAL COUNTY REAL COUNTY REAL COUNTY REAL COUNTY REAL COUNTY REAL COUNTY REAL TOTAL VALUE COUNTY REAL TOTAL VALUE COUNTY REAL TOTAL VALUE COUNTY REAL TOTAL VALUE COUNTY REAL TOTAL VALUE COUNTY REAL TOTAL VALUE COUNTY REAL COUNTY REAL TOTAL VALUE COUNTY REAL TOTAL VALUE COUNTY REAL TOTAL VALUE COUNTY REAL COUNTY REAL COUNTY REAL TOTAL VALUE COUNTY REAL COUNTY REAL TOTAL VALUE COUNTY REAL COUNTY REAL TOTAL VALUE COUNTY REAL COUNTY REAL COUNT	AL ESTATE TAXES AND SF S.D.	DECEMBER DENALTY	S 01/20/	89 PAGE	ATE NO 2447	
A/R RED FACTOR 04.0546 OTH RED FACTOR 05.2538	TAX DISTRICT 1 LAND IMP R. 15 T. 1 S. SEE 1983 DUP) 500 15-01-18 24 RD PT. 0000.65A 850 15-01-18 24 OF RD. LESS 0000.43A 560 15-01-18 24 3.39A 0001.49A AUV 100	COUNTY REAL COUNTY	AL ESTATE TAXES AND SF S.D. TAXES CHARGED	DECEMBER DENALTY	S 01/20/	89 PAGE	ATE NO 2447	
A/R RED FACTOR 04.0546 OTH RED FACTOR 05.2538 OWNER'S NAME MAILING ADDRESS ILLIAMSON, BURNIE ETAL RT. 1 BOX 665-A PROCTORVILLE, OHIO 45669 JUDG. ENTRY CASE #85-284 ARCEL-ID 18-001-0810.000 AMEY, GARY R. RT. 1 PROCTORVILLE, OHIO ARCEL-ID 18-001-0900.000 CODYARD, ABE LIFE EST. RT. 1 BOX 540 PROCTORVILLE, OHIO 45638 ARCEL-ID 18-001-1000.000 AISER, WM. HAROLD ATHALIA, OHIO ARCEL-ID 18-001-1100.000	TAX DISTRICT 1 LAND IMP R. 15 T. 1 S. SEE 1983 DUP) 500 15-01-18 24 RD PT. 0000.65A 850 15-01-18 24 0F RD. LESS 0000.43A 560 15-01-18 24 3.39A 0001.49A AUV 100 -00-00 RIVE LOT 1 0000.00A	COUNTY RE. 18-ROME TWP-FAIRLAND DESCRIPTION PROVEMENTS TOTAL VALUE 24 PT 707 0CP ( 0.36ACS. AGR USE CODE 100 00 500 707 PT E PT W OF RES USE CODE 501 00 850 707 PT IN E PT W 5.50A RES USE CODE 501 00 560 707 E END LESS RES USE CODE 501 00 100	AL ESTATE TAXES AND SF S.D. TAXES CHARGED	DECEMBER DENALTY	S 01/20/	89 PAGE	ATE NO 2447	
A/R RED FACTOR 04.0546 OTH RED FACTOR 05.2538 OWNER'S NAME MAILING ADDRESS ILL IAMSON, BURN IE ETAL RT. 1 BOX 665-A PROCTOR VILLE, OHIO 45669 JUDG. ENTRY CASE #85-284 ARCEL-ID 18-001-0810.000 AMEY, GARY R. RT. 1 PROCTOR VILLE, OHIO ARCEL-ID 18-001-0900.000 CODYARD, ABE LIFE EST. RT. 1 BOX 540 PROCTOR VILLE, OHIO 45638 ARCEL-ID 18-001-1000.000 AISER, WN. HAROLD ATHALIA, OHIO ARCEL-ID 18-001-1100.000 MITH, WAYNE & BEVERLY 31 E. FIRESTONE BLVD. APT. 128 AKR ON, OHIO 44301 ARCEL-ID 18-001-1201.000	TAX DISTRICT 1 LAND IMP R. 15 T. 1 S. SEE 1983 DUP) 500 15-01-18 24 RD PT. 0000.65A 850 15-01-18 24 OF RD. LESS 0000.43A 560 15-01-18 24 3.39A 0001.49A AUV 100 -00-00 RIVE LOT 1 0000.00A 1,810	COUNTY RE. 18-ROME TWP-FAIRLAND DESCRIPTION PROVEMENTS TOTAL VALUE 24 PT 707 CCP ( 0.36ACS. AGR USE CODE 100 00 500 707 PT E PT W OF RES USE CODE 501 00 850 707 PT IN E PT W 5.50A RES USE CODE 501 00 560 707 E END LESS RES USE CODE 501 00 100 RVIEW ACRES RES USE CODE 500 00 1,810	AL ESTATE TAXES AND SF S.D. TAXES CHARGED	DECEMBER DENALTY	S 01/20/	89 PAGE	ATE NO 2447	
A/R RED FACTOR 04.0546 OTH RED FACTOR 05.2538 OWNER'S NAME MAILING ADDRESS ILL I AMSON, BURN IE ETAL RT. 1 BOX 665-A PROCTORVILLE, OHIO 45669 JUDG. ENTRY CASE #85-284 ARCEL-ID 18-001-0810.000 AMEY, GARY R. RT. 1 PROCTORVILLE, OHIO ARCEL-ID 18-001-0900.000 CODYARD, ABE LIFE EST. RT. 1 BOX 540 PROCTORVILLE, OHIO 45638 ARCEL-ID 18-001-1000.000 AISER, WM. HAROLD ATHALIA, OHIO ARCEL-ID 18-001-1100.000 MITH, WAYNE & BEVERLY 31 E. FIRESTONE BLVD. APT. 128 AKR CN, OHIO 44301 ARCEL-ID 18-001-1201.000	TAX DISTRICT 1 LAND IMP R. 15 T. 1 S. SEE 1983 DUP) 500 15-01-18 24 RD PT. 0000.65A 850 15-01-18 24 OF RD. LESS 0000.43A 560 15-01-18 24 3.39A 0001.49A AUV 100 -00-00 RIVE LOT 1 0000.00A 1,810 -00-00 RIVE	COUNTY REA 18-ROME TWP-FAIRLAND DESCRIPTION PROVEMENTS TOTAL VALUE 24 PT 707 CCP ( 0.36ACS. AGR USE CODE 100 00 500 707 PT E PT W OF RES USE CODE 501 00 850 707 PT IN E PT W 5.50A RES USE CODE 501 00 560 707 E END LESS RES USE CODE 501 00 100 RVIEW ACRES RES USE CODE 500 00 1,810	AL ESTATE TAXES AND SF S.D. TAXES CHARGED	DECEMBER DENALTY	S 01/20/	89 PAGE	ATE NO 2447	
A/R RED FACTOR 04.0546 OTH RED FACTOR 05.2538	TAX DISTRICT 1 LAND IMP R. 15 T. 1 S. SEE 1983 DUP) 500 15-01-18 24 RD PT. 0000.65A 850 15-01-18 24 OF RD. LESS 0000.43A 560 15-01-18 24 3.39A 0001.49A AUV 100 -00-00 RIVE LOT 1 0000.00A 1,810	COUNTY REA IS-ROME TWP-FAIRLAND DESCRIPTION PROVEMENTS TOTAL VALUE 24 PT 707 CCP ( 0.36ACS. AGR USE CODE 100 00 500 707 PT E PT W DF RES USE CODE 501 00 850 707 PT IN E PT W 5.50A RES USE CODE 501 00 560 707 E END LESS RES USE CODE 501 00 100 RVIEW ACRES RES USE CODE 500 00 1,810	AL ESTATE TAXES AND SP TAXES CHARGED TAXES CHARGED $H^{88-061492}$ J.ENTRYWaynes mith	DECEMBER DENALTY	S 01/20/	89 PAGE	ATE NO 2447	
AR RED FACTOR 04.0546 OTH RED FACTOR 05.2538 OWNER'S NAME MAILING ADDRESS ILL IAMSON, BURN IE ETAL RT. 1 BOX 665-A PROCTOR VILLE, OHIO 45669 JUDG. ENTRY CASE #85-284 ARCEL-ID 18-001-0810.000 AMEY, GARY R. RT. 1 PROCTOR VILLE, OHIO ARCEL-ID 18-001-0900.000 CODYARD, ABE LIFE EST. RT. 1 BOX 540 PROCTOR VILLE, OHIO 45638 ARCEL-ID 18-001-1000.000 AISER, WM. HAROLD ATHALIA, OHIO ARCEL-ID 18-001-1100.000 MITH, WAYNE & BEVERLY 31 E. FIRESTONE BLVD. APT. 128 AKR CN, OHIO 44301 ARCEL-ID 18-001-1201.000 AMMONS, FRED H. & ANN D. 125 WCODLAND DR. HUNTINGTON, W. VA. ARCEL-ID 18-001-1202.000	TAX DISTRICT 1 LAND IMP R. 15 T. 1 S. SEE 1983 DUP) 500 15-01-18 24 RD PT. 0000.65A 850 15-01-18 24 OF RD. LESS 0000.43A 560 15-01-18 24 3.39A 0001.49A AUV 100 -00-00 RIVE LOT 1 0000.00A 1,810 -00-00 RIVE LOT 2 0000.00A 1,810	COUNTY REA BE-ROME TWP-FAIRLAND DESCRIPTION PROVEMENTS TOTAL VALUE 24 PT 707 CCP ( 0.36ACS. AGR USE CODE 100 00 500 707 PT E PT W OF RES USE CODE 501 00 850 707 PT IN E PT W 5.50A RES USE CODE 501 00 560 707 E END LESS RES USE CODE 501 00 100 RES USE CODE 501 00 100 RES USE CODE 500 00 1,810 RVIEW ACRES	AL ESTATE TAXES AND SP TAXES CHARGED TAXES CHARGED $H^{88-061492}$ J.ENTRYWaynes mith	DECEMBER DENALTY	S 01/20/	89 PAGE	ATE NO 2447	
AR RED FACTOR 04.0546 OTH RED FACTOR 05.2538	TAX DISTRICT 1 LAND IMP R. 15 T. 1 S. SEE 1983 DUP) 500 15-01-18 24 RD PT. 0000.65A 850 15-01-18 24 0F RD. LESS 0000.43A 560 15-01-18 24 3.39A 0001.49A AUV 100 -00-00 RIVE LOT 1 0000.00A 1,810 -00-00 RIVE	COUNTY REA 18-ROME TWP-FAIRLAND DESCRIPTION PROVEMENTS TOTAL VALUE 24 PT 707 CCP ( 0.36ACS. AGR USE CODE 100 00 500 707 PT E PT W OF RES USE CODE 501 00 850 707 PT IN E PT W 5.50A RES USE CODE 501 00 560 707 E END LESS RES USE CODE 501 00 100 RVIEW ACRES RES USE CODE 500 00 1,810 RVIEW ACRES RES USE CODE 500 00 1,810	AL ESTATE TAXES AND SP TAXES CHARGED TAXES CHARGED $H^{88-061492}$ J.ENTRYWaynes mith	DECEMBER DENALTY	S 01/20/	89 PAGE	ATE NO 2447	
AVR RED FACTOR 04.0546 OTH RED FACTOR 05.2538 OWNER'S NAME MAILING ADDRESS ILL I AMSON, BURN IE ETAL RT. 1 BOX 665-A PROCTORVILLE, OHIO 45669 JUDG. ENTRY CASE #85-284 ARCEL-ID 18-001-0810.000 AMEY, GARY R. RT. 1 PROCTORVILLE, OHIO ARCEL-ID 18-001-0900.000 CODYARD, ABE LIFE EST. RT. 1 BOX 540 PROCTORVILLE, OHIO 45638 ARCEL-ID 18-001-1000.000 ALSER, WM. HAROLD ALSER, WM. HAROLD AMMONS, FRED H. & ANN D. 125 WODLAND DR. HUNTINGTON, W. VA. ARCEL-ID 18-001-1202.000 AMMONS, FRED H. & ANN D. 125 WODLAND DR. HUNTINGTON, W. VA. ARCEL-ID 18-001-1203.000	TAX DISTRICT 1 LAND IMP R. 15 T. 1 S. SEE 1983 DUP) 500 15-01-18 24 RD PT. 0000.65A 850 15-01-18 24 OF RD. LESS 0000.43A 560 15-01-18 24 3.39A 000.43A 560 15-01-18 24 3.39A 000.43A 560 15-01-18 24 1.5-00 15-01-18 24 0.000.43A 560 15-01-18 24 1.5-00 15-01-18 24 1.5-00 15-01-18 24 1.5-00 15-01-18 24 0.000.43A 560 15-01-18 24 1.5-00 15-01-18 24 1.5-000 1.5-00 1.5-00 1.5-00 1.5-00	COUNTY REA BE-ROME TWP-FAIRLAND DESCRIPTION PROVEMENTS TOTAL VALUE 24 PT 707 CCP ( 0.36ACS. AGR USE CODE 100 00 500 707 PT E PT W OF RES USE CODE 501 00 850 707 PT IN E PT W 5.50A RES USE CODE 501 00 560 707 E END LESS RES USE CODE 501 00 100 RVIEW ACRES RES USE CODE 500 00 1,810 RVIEW ACRES RES USE CODE 500 00 1,810 RVIEW ACRES	AL ESTATE TAXES AND SP TAXES CHARGED TAXES CHARGED $H^{88-061492}$ J.ENTRYWaynes mith	DECEMBER DENALTY	S 01/20/	89 PAGE	ATE NO 2447	
AR RED PACTOR 04.0546 OTH RED FACTOR 05.2538 OWNER'S NAME MAILING ADDRESS ALLIAMSON, BURN IE ETAL T. 1 BOX 665-A PROCTOR VILLE, OHIO 45669 JUDG. ENTRY CASE #85-284 ARCEL-ID 18-001-0810.000 AMEY, GARY R. RT. 1 PROCTOR VILLE, OHIO ARCEL-ID 18-001-0900.000 DODYARD, ABE LIFE EST. AT. 1 BOX 540 PROCTOR VILLE, OHIO 45638 ARCEL-ID 18-001-1000.000 AISER, WM. HAROLD ATHALIA, OHIO ARCEL-ID 18-001-1100.000 AISER, WM. HAROLD ATHALIA, OHIO ARCEL-ID 18-001-1100.000 AMMONS, FRED H. & ANN D. L25 WCODLAND DR. HUNTINGTON, W. VA. ARCEL-ID 18-001-1202.000	TAX DISTRICT 1 LAND IMP R. 15 T. 1 S. SEE 1983 DUP) 500 15-01-18 24 RD PT. 0000.65A 850 15-01-18 24 OF RD. LESS 0000.43A 560 15-01-18 24 3.39A 0001.49A AUV 100 -00-00 RIVE LOT 1 0000.00A 1,810 -00-00 RIVE LOT 2 0000.00A 1,810 -00-00 RIVE	COUNTY REA 18-ROME TWP-FAIRLAND DESCRIPTION PROVEMENTS TOTAL VALUE 24 PT 707 CCP ( 0.36ACS. AGR USE CODE 100 00 500 707 PT E PT W OF RES USE CODE 501 00 850 707 PT IN E PT W 5.50A RES USE CODE 501 00 560 707 E END LESS RES USE CODE 501 00 100 RVIEW ACRES RES USE CODE 500 00 1,810 RVIEW ACRES RES USE CODE 500 00 1,810 RVIEW ACRES RES USE CODE 500 00 1,810	AL ESTATE TAXES AND SP TAXES CHARGED TAXES CHARGED $H^{88-061492}$ J.ENTRYWaynes mith	DECEMBER DENALTY	S 01/20/	89 PAGE	ATE NO 2447	
AR RED FACTOR 04.0546 OTH RED FACTOR 05.2538 OWNER'S NAME MAILING ADDRESS ALLIAMSON, BURNIE ETAL T. 1 BOX 665-A PROCTOR VILLE, OHIO 45669 DUDG. ENTRY CASE #85-284 ARCEL-ID 18-001-0810.000 AMEY, GARY R. T. 1 PROCTOR VILLE, OHIO ARCEL-ID 18-001-0900.000 AMEY, GARY R. T. 1 BOX 540 PROCTOR VILLE, OHIO 45638 ARCEL-ID 18-001-1000.000 AISER, WM. HAROLD ATHALIA, OHIO ARCEL-ID 18-001-100.000 ATHALIA, OHIO ARCEL-ID 18-001-1201.000 AMMONS, FRED H. & ANN D. L25 WCODLAND DR. HUNTINGTON, W. VA. ARCEL-ID 18-001-1203.000 AMMONS, FRED H. & ANN D. L25 WCODLAND DR. HUNTINGTON, W. VA. ARCEL-ID 18-001-1203.000	TAX DISTRICT 1 LAND IMP R. 15 T. 1 S. SEE 1983 DUP) 500 15-01-18 24 RD PT. 0000.65A 850 15-01-18 24 OF RD. LESS 0000.43A 560 15-01-18 24 3.39A 0001.49A AUV 100 -00-00 RIVE LOT 1 0000.00A 1,810 -00-00 RIVE LOT 2 0000.00A 1,810 -00-00 RIVE LOT 3 0000.00A 610 -00-00 RIVE	COUNTY REA B8-ROME TWP-FAIRLAND DESCRIPTION PROVEMENTS TOTAL VALUE 24 PT 707 CCP ( 0.36ACS. AGR USE CODE 100 00 500 707 PT E PT W OF RES USE CODE 501 00 850 707 PT IN E PT W 5.50A RES USE CODE 501 00 560 707 E END LESS RES USE CODE 501 00 100 RVIEW ACRES RES USE CODE 500 00 1,810 RVIEW ACRES RES USE CODE 500 00 1,810	AL ESTATE TAXES AND SP TAXES CHARGED	DECEMBER DENALTY	S 01/20/	89 PAGE	ATE NO 2447	

0										the second of the second second second
TAX RATE 37.10 A/R RED FACTOR 04.0546		GENERAL TAX	IST AND D	UPLICATE OF REA						6
OTH RED FACTOR 05.2538	LAWRENCE TAX DISTRICT	18-ROME TWP-FAIR	Y REAL ES	STATE TAXES AND	SPECIAL ASS	ESSMENTS	OPERTY	INT	TAX YEAR	1988
OWNER'S NAME		DESCRIPTION		and the second			01/20	/89	PAGE NO	2448
MAILING ADDRESS	LAND	IMPROVEMENTS TOTAL VA	LUE	TAXES CHARGED	DECEMBER	PENALTY	JUNE	PENALTY		C.D. MEMO
	11-11-11-1			the second second					DELINGUENT	DATE MEMO
	610	00	610		The second	-		-	-	
DUNCAN, FOREST SAMMONS & DUNC								1997		
N, SALLY FLETCHER 321 11TH AVE.	LUI 6	VERVIEW ACRES	-				••••••			•••••
HUNTINGTON, W. VA. 25701-00	A00.0000	RES USE CODE	500							THE MANAGEMENT
PARCEL-ID 18-001-1206.000	1,810	00 1,	810							
DUNCAN, FOREST SAMMONS & DUNC N, SALLY FLETCHER	A -00-00 RI	VERVIEW ACRES						••••••		
321 11TH AVE. HUNTINGTON, W. VA. 25701-00	A00.0000	RES USE CODE	500							
PARCEL-ID 18-001-1207.000	610	00	610							
DUNCAN, FOREST SAMMONS & DUNC N, SALLY FLETCHER	A -00-00 RI	VERVIEW ACRES			••••••••	••••••	••••••			
321 11TH AVE.	0000.000	RES USE CODE	500							
HUNTINGTON, W. VA. 25701-00 PARCEL-ID 18-001-1208.000	1,810									
			810							
DUNCAN, FOREST SAMMONS & DUNC	A -00-00 RI	VERVIEW ACRES	••••	•••••	•• •••••	••••••				
321 11TH AVE.	LOT 9		500							
HUNTINGTON, W. VA. 25701-00 PARCEL-ID 18-001-1209.000	00	RES USE CODE						10.40		
	610	00	610					Nes 19		
KETCHUM, MENIS E. & JUDY V.	-00-00 PT	VERVIEW ACRES	••••							
4014 PIEDMONT RD.	LOT 10									
HUNTINGTON, W. VA. 25704-00 PARCEL-ID 18-001-1210.000	A00.0000	RES USE CODE	500					1.1.2.10		
	1,810	00 1,	810							
KETCHUM, MENIS E. & JUDY V. 4014 PIEDMONT RD.	LOT 11	VERVIEW ACRES								
HUNTINGTON, W. VA. 25704-00 PARCEL-ID 18-001-1211.000		RES USE CODE	500						1	
10-001-1211.000	610	00	610						and the second second	
KETCHUM, MENIS E. & JUDY V.		VERVIEW ACRES						••••••	••••••	•••••
4014 PIEDMONT RD. HUNTINGTON, W. VA. 25704-00	LOT 12 0 0000.00A	RES USE CODE	500			1. 2. 10				
PARCEL-ID 18-001-1212.000	1,810	00 1.	810		10000			19939		
									and the second second	
KETCHUM, MENIS E. & JUDY V.		VERVIEW ACRES	••••	•••••	•••••••••	••••••	•••••	••••••	•••••	•••••
4014 PIEDMONT RD. HUNTINGTON, W. VA. 25704-00	LOT 13	RES USE CODE	500					211		
PARCEL-ID 18-001-1213.000										
	610	00	610					1	December 1	
	-00.00.00					••••••		••••••		
RICE, PAUL E. & DOROTHY 2637 4TH AVE.	LOT 14	VERVIEW ACRES			-					
HUNTINGTON, W. VA.	A00.0000	RES USE CODE	500			1.2.		241.9		
and the second second second second									A NUMBER	
				U						
A/R RED FACTOR 04.0546	LAWRENCE	GENERAL TAX L	Y REAL ES	TATE TAXES AND	AND PUBLIC	UTILITY PRO	OPERTY	INITS	TAX YEAR	.988
		18-ROME TWP-FAIRL	AND S.D.		AUGL		01/20/		PAGE NO 2	449
OWNER'S NAME MAILING ADDRESS		DESCRIPTION	200 A.S.A.	TAXES CHARGED	DECEMBER	PENALTY	JUNE	PENALTY	TOTAL	C.D. MEMO
MAILING ADDRESS	LAND	MPROVEMENTS TOTAL VA	UE	of Million	TAXES		TAXES		DELINQUENT	DATE MEMO
PARCEL-ID 18-001-1214.000	1,810	00 1,	810						Contraction of the	
		Sector Contractor						MAG		
RICE, PAUL E. & DOROTHY		VERVIEW ACRES								
2637 4TH AVE. HUNTINGTON, W. VA.	LOT 15 0000.00A	RES USE CODE	500							
PARCEL-ID 18-001-1215.000									and and	
	610	00	610							
RICE, PAUL E. & DOROTHY	-00-00 01	VERVIEW ACRES	••••		••••••	••••••		•••••	••••••	
2637 4TH AVE.	LOT 16					NEW STR				
HUNTINGTCN, W. VA. PARCEL-ID 18-001-1216.000	0000.00A	RES USE CODE	500							
	1,810	00 1,	810							
										iil

	1,810	00 1	1,810						
			ALC: NOT			1			
	-00-00 RIVER								
ICE, PAUL E. & DOROTHY		VIEW ACKES							
2637 4TH AVE.	LOT 17		500				And a second second		
HUNTINGTON, W. VA.	0000.00A	RES USE CODE	500						
ARCEL-ID 18-001-1217.000									
	610	00	610						
	a contraction of the					And a starting			
						••••••			
ITTER, WILLIAM R. JR.	-00-00 RIVER	VIEW ACRES	2000						
/O FREDERICK HOTEL	LOT 18								
4TH AVE. & 10TH ST.	0000.00A	RES USE CODE	500		A Barrison Providence				
HUNTINGTON, W. VA.	in the second second second		100000					11	
ARCEL-ID 18-001-1218.000	1,400	00 1	1,400						
							The state of the s		
						•••••			
ITTER, WILLIAM R. JR.	-00-00 RIVER	VIEW ACRES	ACCOUNTS AND						
TO FREDERICK HOTEL	LOT 19		10000						
4TH AVE. & 10TH ST.		RES USE CODE	500						
HUNTINGTON, W. VA.	0000.001	NEW USE							
PARCEL-ID 18-001-1219.000	610	00	610			Concerning and the			
ARCEL-10 18-001-1213.000	010								
	-00-00 RIVER	WIEW ACRES							
ITTER, WILLIAM R. JR.	LOT 20	VIEW MONES			and an and the second s				
TO FREDERICK HOTEL		RES USE CODE	500						
4TH AVE. & 10TH ST.	A00.0000	KES USE CODE	500						
HUNTINGTON, W. VA.	1 (00	00	. 400						
PARCEL-ID 18-001-1220.000	1,400	00 1	.,400						
	A BAREAR AND A								
	······								
RITTER, WILLIAM R. JR.	-00-00 RIVER	VIEW ACKES							
70 FREDERICK HOTEL	LOT 21		500				and the second second		
4TH AVE. & 10TH ST.	0000.00A	RES USE CODE	500						
HUNTINGTON, W. VA.									
ARCEL-ID 18-001-1221.000	610	00	610						
				A second					
TTTER, WILLIAM R. JR.	-00-00 RIVER	VIEW ACRES							
TO FREDERICK HOTEL	LOT 22								
4TH AVE. & 10TH ST.	0000.00A	RES USE CODE	500						
HUNTINGTON, W. VA.			PROPERTY AND INCOME.						
PARCEL- ID 18-001-1222.000	1,400	00 7	1,400			ALCONG DECIMANU			
ARCEL ID TO OUT TELETOT						and the second			
RITTER, WILLIAM R. JR.	-00-00 RIVER	VIEW ACRES	AND DESCRIPTION OF			ALL RECEIPT			
C/O FREDERICK HOTEL	LOT 23		49.56			A LODEL MARTIN	A COLORADO AND A COLORADO	11	
TU FREDERICK HOTEL	LUI LS								
						A REAL PROPERTY			
						ALC: NO. OF THE OWNER OF			
							And the second states of		
			A CONTRACTOR OF THE OWNER						

1

TAX RATE 37:10           A/R RED FACTOR         04.0546           OTH RED FACTOR         05.2538	LAWRENCE TAX DISTRICT	GENERAL TAX COUN 18-ROME TWP-FAIR		ND DUPLICATE OF REAL A AL ESTATE TAXES AND SP	ND PUBLIC I	UTILITY PR SSMENTS		INT	TAX YEAR I	988	
OWNER'S NAME MAILING ADDRESS		DESCRIPTION MPROVEMENTS TOTAL	LAND	TAXES CHARGED	DECEMBER TAXES	PENALTY	01/20/ JUNE TAXES	PENALTY	PAGE NO	C.D. DATE	МЕМО
TH AVE. & 10TH ST. WINTINGTON, W. VA. RCEL-ID 18-001-1223.000	A00.0000	RES USE CODE	500						DELINGUENT	DATE	MEINU
	610	00	610					- 17			
TTER, WILLIAM R. JR. O FREDERICK HOTEL TH AVE. & 10TH ST.	LOT 24	VERVIEW ACRES				••••••					
UNTINGTON, W. VA. RCEL-ID 18-001-1224.000	A00.0000	RES USE CODE						14			
NOLE 10 10-001-1224.000	1,400		,400								
TTER, WILLIAM R. JR. O FREDERICK HOTEL	-00-00 RIV	VERVIEW ACRES		•••••••••••••••••••••••••••••••••••••••		••••••	•••••	•••••			
TH AVE. & 10TH ST. UNTINGTON, W. VA.	0000.00A	RES USE CODE	500					13.10			
RCEL-ID 18-001-1225.000	610	00	610					-			
TTER, WILLIAM R. JR.	-00-00 RI	VERVIEW ACRES	•••••	••••••		••••••					
O FREDERICK HOTEL TH AVE. & 10TH ST.	LOT 26 0000.00A	RES USE CODE	500								
RCEL-ID 18-001-1226.000	1,400	00 1	,400								
TTER, WILLIAM R. JR.	-00-00 00	VERVIEW ACRES									
O FREDERICK HOTEL TH AVE. & 10TH ST.	LOT 27 0000.00A	RES USE CODE	600								
UNTINGTON, W. VA. RCEL-ID 18-001-1227.000	610	NES USE CODE	610					1	S. Martin		
ASE, WILLIAM F. 703 3RD. AVE.	LOT 28	VERVIEW ACRES							••••••		
UNGTINGTON, WVA. 25702 RCEL-ID 18-001-1228.000	0000.00A	RES USE CODE									
	1,810	00 1	,810					A Law	and a start		
ASE, WILLIAM F. 703 3RD. AVE.	-00-00 RIV	VERVIEW ACRES	•••••	••••••	••••••	••••••	•••••	••••••	•••••	••••	
UNGTINGTON, WVA. 25702 RCEL-ID 18-001-1229.000	0000.00A	RES USE CODE	500								
	610	00	610			101157			-		
ASE, WILLIAM F.	-00-00 RIV	VERVIEW ACRES	•••••	••••••		•••••	•••••	••••••	•••••	•••••	
UNGTINGTON, WVA. 25702	LOT 30 0000.00A	RES USE CODE	500					1-15-10			
RCEL-ID 18-001-1230.000	1,810	00 1	,810			1					
ASE, WILLIAM F.	-00-00 RIV	VERVIEW ACRES		•••••		••••••					
703 3RD. AVE. UNGTINGTON, WVA. 25702	LOT 31 0000.00A	RES USE CODE	500								
RCEL-ID 18-001-1231.000	610	00	610								
ASE, WILLIAM F.	-00-00 RIV	VERVIEW ACRES									
									1000000		
					3 19		-				
				•							
	an a										
TAX RATE				ND DUPLICA OF REAL A					TAX YEAR	1988	0
A/R RED FACTOR 04.0546	LAWRENCE TAX DISTRICT		ITY RE	AL ESTATE TAXES AND SP					EREST RATE PAGE NO		
OWNER'S NAME MAILING ADDRESS	LAND	DESCRIPTION MPROVEMENTS TOTAL V	ALUE	TAXES CHARGED	DECEMBER TAXES	PENALTY	JUNE TAXES	PENALTY	TOTAL DELINQUENT	C.D. DATE	МЕМО
703 3RD AVE.	LOT 32					-		1000			
UNTINGTON, W.V. RCEL-ID 18-001-1232.000	0000.00A 1,810	RES USE CODE									
										i i l	
ASE, WILLIAM F. 703 3RD AVE. UNTINGTON, W.V.		VERVIEW ACRES									

P.O. BOX 3186	LOT 34	VERVIEW ACRES					
HUNTINGTON, W. VA. 25702	0000.00A	RES USE CODE	500				
ARCEL-ID 18-001-1234.000		00 1					
				•••••		 	
ENNISON, ROBERT RUSSELL	-00-00 RIV	VERVIEW ACRES	14 14 12 1 20				
HUNTINGTON, W. VA. 25702		RES USE CODE					
		00				 	
ALDWELL, T. J. S. & ELIZABETH		VERVIEW ACRES					
207 UCODI AND DD	101 36				200 10000		
HUNTINGTON, WV. 25705-000	0 0000.00A						
ARCEL-10 18-001-1230.000	1,810	00 1	1,810				
						 •••••	
CALDWELL, T. J. S. & ELIZABETH	H -00-00 RIV	VERVIEW ACKES					
HUNTINGTON, WV. 25705-000	A00.0000 0	RES USE CODE					
			610				
		·····					
CALDWELL, T. J. S. & ELIZABETH	H -00-00 RIV	VERVIEW ACKES	The second s				
327 WODDLAND DR. HUNTINGTCN, WV. 25705-000 PARCEL-ID 18-001-1238.000	0000.00A	RES USE CODE	500				
		00 1				 	
	·····	ACRES					
CALDWELL, T. J. S. & ELIZABETH	LOT 39	TENTIES House					
HUNTINGTON, WV. 25705-000	A00.0000 00A	RES USE CODE					
	The second se	00					
SMITH, LYLE V. & ANNA B.	-00-00 KI	VERVIER HOUSE					
C/O TIMOTHY A. DEEULS 6131 PRESTON CREST	0000.00A	RES USE CODE	500				
DALLAS, TX. 75230 PARCEL-ID 18-001-1240.000	1,810	00	1,810				
	and the second se						
				3			
			ALC: Carlos				

MAILING ADDRESS	LAND	PROVEMENTS TOTAL	VALUE	TAXES CHARGED	DECEMBER	PENALTY	JUNE	DENNE	TOTAL	CD	
		TOTAL	VALUE		TAXES	T ENAL IY	TAXES	PENALTY	DELINQUENT	C.D. DATE	MEMO
ITH, LYLE V. & ANNA B. O TIMOTHY A. DEEULS	-00-00 RIV	ERVIEW ACRES	NT DE		-						
131 PRESTON CREST	0000.00A	RES USE CODE	500		a stranger find						
ALLAS, TX. 75230 RCEL-ID 18-001-1241.000	610	00	610								
								1	Nel State		
ITH, TERRENCE L. O TIMOTHY A. DEEULS	-00-00 RIV	ERVIEW ACRES			••••••••••••	••••••	•••••	•••••	••••••		
131 PRESTON CREST	0000.00A	RES USE CODE	500					13070	HER THE ARE		
ALLAS, TX. 75230 RCEL-ID 18-001-1242.000	1,810	00	1,810								
					. Contamany	- vir		1000	and the second		
ITH, TERRENCE L. D TIMOTHY A. DEEULS	-00-00 RIV	ERVIEW ACRES				••••••	••••••	•••••			
131 PRESTON CREST	A00.0000	RES USE CODE	500								
ALLAS, TX. 75230 RCEL-ID 18-001-1243.000	610	00	610			1 miles		1			
RDIN, J. C. & ASSOC. INC. .O. BOX 759	-00-00 RIV	ERVIEW ACRES				••••••			••••••		
UNTINGTON, W. VA. RCEL-ID 18-001-1244.000	0000.00A	RES USE CODE	500					2 152			
10 10 001-1244.000	1,810	00	1,810			11000		178373			
RDIN, J. C. & ASSOC. INC. .O. BOX 759	-00-00 RIV	ERVIEW ACRES							••••••		
UNTINGTON, W. VA. RCEL-ID 18-001-1245.000	A00.0000	RES USE CODE	500								
10 10 10 101-1245.000	610	00	610								
RDIN, J. C. & ASSOC, INC. .O. BOX 759	-00-00 RIV	ERVIEW ACRES									
UNTINGTON, W. VA. RCEL-ID 18-001-1246.000	0000.00A	RES USE CODE	500	and the second				1111			
10 10 001-1240.000	1,810	00	1,810								
RDIN, J. C. & ASSOC. INC. .O. BOX 759	-00-00 RIV LOT 47	ERVIEW ACRES									
UNTINGTON, W. VA. RCEL-ID 18-001-1247.000	A00.0000	RES USE CODE	500		The sector	1000		1999			
	610	00	610						Almonth Statistics		
C. RARDIN & ASSOC. INC. O. BOX 759	-00-00 RIV LOT 48	ERVIEW ACRES	in the second second								
UNTINGTON, W. VA. RCEL-ID 18-001-1248.000	0000.00A	RES USE CODE	500					1			
	1,810	00	1,810			1					
C. RARDIN & ASSOC. INC. .O. BOX 759	LOT 49	ERVIEW ACRES									
UNTINGTON, W. VA. RCEL-ID 18-001-1249.000	A00.0000	RES USE CODE	500						Relia Contra		
	610	00	610						12.00.00		
						A CONTRACTOR		1000	ACCEL STORE		
						10000					
			2					14-2	The second second		-
						1000					States of
				•						. (	
									TAX YEAR EREST RATE	1988	)
A/R RED FACTOR 04.0546 OTH RED FACTOR 05.2538	LAWRENCE AX DISTRICT	18-ROME TWP-FAI		AL ESTATE TAXES AND S.D.	OF EGIAL ASSE	SOMENTS	01/20		PAGE NO	2453	
OWNER'S NAME		DESCRIPTION	5195 V	TAXES CHARGED	DECEMBER	PENALTY	JUNE TAXES	PENALTY		C.D. DATE	мемо
MAILING ADDRESS	LAND	MPROVEMENTS TOTAL	VALUE	THREE CHARGED	TAXES		TAXES		DELINQUENT	DATE	
	6										
AK, VERNON & ALOMA SUE		ERVIEW ACRES									
I. 2, BOX 287	LOT 50 0000.00A	RES USE CODE	500								
						1.		1		11	
OUTH POINT, OHIO 45680		00	1.810			1.2.5		1	Cate the fill		
	1,810	00	1,810								

		Construction of the State				
	-00-00 RIVERVIEW AC	RES	•••••••••••••••••••••••••••••••••••••••	••••••		
DAR, VERNER & AEGINA SOL	LOT 52			and the second second		
RT. 2, BOX 287 SOUTH PCINT, OHIO 45680	0000.00A RES US	E CODE 500				
ARCEL-ID 18-001-1252.000						
ANGLE ID IG OUT ILSETOUD	1,810 00	1,810		A State of the second s		
			State of the second second			
DAK, VERNCN & ALOMA SUE	-00-00 RIVERVIEW AC	RES				
RT. 2, BOX 287	LOT 53 0000.00A RES US	E CODE 500	and the second second second			
	0000.00A KES 05	L CODE SOO				
ARCEL-ID 18-001-1253.000	610 00	610				
			a train the state of the	a state of the state of the state of the		
IDRIDGE, LARRY G. & KAY E.	-00-00 RIVERVIEW AC	RES			and all and a second	
10 LARRY & KAY ALDRIDGE	LOT 54	5 CODE 510				
R. 2 BOX 724	0000.00A RES US			A REAL PROPERTY OF THE REAL PR		
PROCTORVILLE, OH. 45669-000	1,810 10,340	12,150				
ARCEL-ID 18-001-1254.000	1,010 10,010			and the second second		
			•••••••••••••••••••••			
REENLEE, OTHO C. ET AL	-00-00 RIVERVIEW AC	RES				
/O VERNON & ALMA DOAK	10T 55					
RT. 2. BOX 287	0000.00A RES US	E CODE 500				
SOUTH POINT, OHIO 45680	610 00	610				
ARCEL-ID 18-001-1255.000	610 00					
				••••••		
AMMONS, FRED H. & ANN D.	-00-00 RIVERVIEW AC	RES			and the second se	
125 WOODLAND DR.	LOT 56	and the second se				11
HUNTINGTON, W. VA.	0000.00A RES US	E CODE 500				
ARCEL-ID 18-001-1256.000	1,810 00	1.810				
		CONTRACTOR OF THE OWNER OWNE	A REAL PROPERTY AND A REAL			
OUNCAN, FOREST SAMMONS & SALLY	-00-00 RIVERVIEW AC	RES				
221 11TH AVE					NAMES OF A DESCRIPTION	
HUNTINGTON, W. VA. 25701-000	0000.00A RES US	E CODE 500			The local sector and	
PARCEL-ID 18-001-1257.000	1,410 00	1.410				11
	1,410 00					
				••••••		
KETCHUM, MENIS E. & JUDY V.	-00-00 RIVERVIEW AC	RES				
L. Olioni,	LOT ED					
HUNTINGTON, W. VA. 25704-000	0000.00A RES US	SE CODE 500		And the second se	191	
PARCEL-ID 18-001-1258.000		1,410		Contraction of the second		
	1,410 00	11113				
					THE REAL PROPERTY AND	
		TO A CONTRACT OF THE		Sand States		
			Service and the service of the servi			
	THE THE REAL PROPERTY OF					iil

OWNER'S NAME	TAX DISTRICT	18-ROME TWP-FAIR	LAND	3.0.		SSMENTS	01/20	/89	EREST RATE PAGE NO	2454	
OWNER'S NAME MAILING ADDRESS	LAND IN	DESCRIPTION IPROVEMENTS TOTAL V	ALUE	TAXES CHARGED	DECEMBER TAXES	PENALTY	JUNE	PENALTY		C.D. DATE	мемо
				Later Street States					DELINGUENT		MEMU
ISON, FLETCHER & BONNIE	-00-00 RIV	ERVIEW ACRES									
3 BOX 220 DCTORVILLE, OHIO	LOT 59 0000.00A	RES USE CODE	500		38 80			14.2			
CEL-ID 18-001-1259.000	1,410	00 1	.410					-			
									1		
ENLEE, OTHO C. & DOROTHY D. 31 PALM AVE. NTER PARK, FLA. 32789-000	LOT 60										
CEL-ID 18-001-1260.000	1.410	RES USE CODE	.410			1					
			,410								
SE, WILLIAM F. 03 3RD. AVE.	-00-00 RIV	ERVIEW ACRES			•••••	•••••	••••••	••••••	•••••		
NTINGTON, WVA. 25702 CEL-ID 18-001-1261.000	0000.00A	RES USE CODE	500								
	1,410	00 1	,410		1000			a series			
DIN, DAN S.	-00-00 RIV	ERVIEW ACRES	•••••	••••••	•••••	•••••	•••••	••••••	•••••		
17 ACADEMY DR. LINGTON, TX. 76013 CEL-ID 18-001-1262.000	LOT 62 0000.00A	RES USE CODE	500						T S LERO		
000-10 10-001-1202.000	790	00	790	- Standard							
DIN, DAN S.	-00-00 814	ERVIEW ACRES									
17 ACADEMY DR. LINGTON, TX. 76013	LOT 63 0000.00A	RES USE CODE	500					-	1		
CEL-ID 18-001-1263.000	790	00	790			12.00					
DWELL, T. J. S. & ELIZABETH 7 WOODLAND DR.	LOT 64										
NTINGTON, WV. 25705-000 CEL-ID 18-001-1264.000	0000.00A	RES USE CODE									
	1,410	00 1	,410			ALL BAR					
		ERVIEW ACRES			•••••	••••••	••••••	•••••	••••••	••••••	
31 PRESTON CREST LLAS, TX 75230	LOT 65 0000.00A	RES USE CODE	500		and the second	100012					
CEL-ID 18-001-1265.000	1,410	00 1	,410		-	I POPOR	-	1000	All States		
C. RARDIN & ASSOCIATES, INC	-00-00 RIV	ERVIEW ACRES		•••••		••••••	•••••		••••••	•••••	
O. BOX 759 NTINGTON, W. VA.	LOT 66 0000.00A	RES USE CODE	500	THE REAL PROPERTY OF					10000		
CEL-ID 18-001-1266.000	1,410		,410		1.5 11.14						
C. RARDIN & ASSOCIATES, INC C. BOX 759	LOT 67										
NTINGTON, W. VA. CEL-ID 18-001-1267.000	A00.0000	RES USE CODE	500		1.1.2.5				1		
									P.L.		
						1.22					
										-	
				-							
TAX RATE		GENERAL TAX			AND PUBLIC				TAX YEAR		8
A/R RED FACTOR 04.0546 OTH RED FACTOR 05.2538	LAWRENCE TAX DISTRICT	18-ROME TWP-FAIR		AL ESTATE TAXES AND S S.D.	PECIAL ASSE	SSMENTS	01/20		PAGE NO		
OWNER'S NAME MAILING ADDRESS	Made Could	DESCRIPTION	VALUE	TAXES CHARGED	DECEMBER TAXES	PENALTY	JUNE TAXES	PENALTY		C.D. DATE	мемо
MAILING ADDRESS	LAND	MPROVEMENTS TOTAL	VALUE								
	1,410	00 1	,410	And the second second	1155	Print State			THE REAL		
	-00-00 819	VERVIEW ACRES		••••••	•••••	••••••	• • • • • • • • • • •	••••••	•••••	•••••	
. 2, BOX 287	LOT 68		500	STATES OF THE STATES	191 - 20 - 10	1.					
OUTH POINT, OHIO 45680	A00.0000	RES USE CODE	200		A REAL PROPERTY AND A REAL			-	and the second se	1 1	

PARCEL-ID 18-001-1269.000	790	00	790						
	A STATE OF STATE			 					
MITH, DAVID HOWARD	-00-00 RIVE	ERVIEW ACRES		 					
74 EATREAY DRIVE	LOT 70								
HUNTINGTON, WVA 25705	A00.0000	RES USE CODE	E 500			And the second	A Contraction of the	1	
PARCEL-ID 18-001-1270.000	a second second second second second		States and states and				A		
ANGLE IS IS	1,410	00	1,410		-				
				 			••••••••		
MITH. DAVID HOWARD	-00-00 KIVE	ARVIEW ACRES	A CONTRACTOR				ANTERNO	1:11	
74 FAIRFAX DRIVE	1 OT 71				A				
HUNTINGTON, WVA 25705		RES USE CODI							
ARCEL-ID IS-OUT ILITIT	1,410	00	1,410						
	1			 			•••••••		
GREENLEE, OTHO C. & DOROTHY G.	-00-00 RIVE	ERVIEW ACRES			and the second second	and the second second	A REAL PROPERTY.		
LOGI CALM AVE			1E 500		6 02000 000				
WINTER PARK, FLA. 32789-000 PARCEL-ID 18-001-1272.000						1993			
ARCEL-10 18-001 1212011	1,410	00	1,410		And the second second	and the second			
GREENLEE, OTHO C. & DOROTHY G.	-00-00 RIVE	ERVIEW ACRES		ALL REAL PROV	A STREET	ALL			
				ALL F.	A CONTRACTOR		A CONTRACTOR OF		
1331 PALM AVE. WINTER PARK, FLA. 32789-000	A 0000.00A	RES USE COD	E 500		A 98866 877				
				ALL DISCOURSES	A CONTRACT	A CONTRACT OF STREET			
	1,410		1,410						
CORDENS OTHOR C C DOROTHY D.	-00-00 KIVE	ERVIEW ACKES		ALL DESCRIPTION OF	A DESCRIPTION OF THE OWNER				
1331 PALM AVE.	LOT 74					11 T T 10 1 1 1 1 1 1 1 1 1 1 1			
GREENLEE, UTHO C. 2 DOKOTTI D. 1331 PALM AVE. WINTER PARK, FLA. 32789-000	0 0000.00A	RES USE CUD	E 500		A Designation of the	THE REAL PROPERTY.	A STREET, STRE		
PARCEL-ID 18-001-1274.000	1	00	1.410			ALL ST STATE	A CONTRACTOR	A B B B B B B B B B B B B B B B B B B B	
		00							
CREENIEF. OTHO C. & DURUINY D.	-00-00 KIT	ERVIEW ACKES	100000			A COLORED IN COLORED	A CONSTRUCTION OF	ALC: NO DECIMANT	
1331 PALM AVE.	LOT 75	DEC USE CO	AE 500						
WINTER PARK, FLA. 32789-000	A00.0000	RES USE COD	E 900				A		
		00		And Description	A DESCRIPTION OF	AGE COMPANY	A	ALL	
	A REAL PROPERTY OF A REAL PROPER								
		CONTEN ACRES		 					
SMITH, DAVID HOWARD	-00 00 8142	ZRVIEW ACKES	1	and and a stand	100000000000		Alexander		
TEATDEAY ORIVE	LOT 76 0000.00A	RES USE COD	JE 500		4				
HUNTINGTON									
	A CONTRACTOR OF A CONTRACTOR O		and the second	12. 10. 200	2 2 2 2 2 2 2 2				
	A STORE STORE AND		A STREET, ST				ALIERA		
	A Designed and the second seco							11	

16.1

TAX RATE 3710 A/R RED FACTOR 04.0546	LAWRENCE			ID DUPLICATE OF R	EAL AND PUBLIC	UTILITY PF	OPERTY		TAX YEAR	988	
OTH RED FACTOR 05-2538 OWNER'S NAME MAILING ADDRESS	Frank Barran	DESCRIPTION	IRLAND S	•D•	DECEMBER TAXES	PENALTY	01/20/ JUNE TAXES	89	PAGE NO 2		
ARCEL-ID 18-001-1276.000		00	1,410		TAXES		TAXES	PENALTY	TOTAL DELINQUENT	DATE	MEMO
MITH, DAVID HOWARD 74 FAIRFAX DRIVE HUNTIGTON WVA 25705		VERVIEW ACRES				•••••••	•••••				
ARCEL-ID 18-001-1277.000	1,410	RES USE COD	1,410								
AYS, JOSEPH & EDNA 276 FOREST RD. HUNTINGTON, W. VA. ARCEL-ID 18-001-1278.000		VERVIEW ACRES RES USE COD 00	E 500 700					••••••	••••••		
. C. RARDIN AND ASSOC., INC. P.O. BOX 759 HUNTINGTON, W. VA. 25711-000 ARCEL-ID 18-001-1279.000	LOT 79 0000.00A	RES USE COD			•••••	••••••					
• C. RARDIN AND ASSOC., INC. P.O. BOX 759 HUNTINGTON, W. VA. 25711-000	-00-00 RIV	00 VERVIEW ACRES RES USE COD	1,410 							•••••	
ARCEL-ID 18-001-1280.000	1,410	00 VERVIEW ACRES	1,410								
RT. 2, BOX 287 SOUTH PCINT, OHIO 45680 ARCEL-ID 18-001-1281.000	LOT 81	RES USE COD	DE 500								
MITH, DAVID HOWARD 74 FAIRFAX DRIVE HUNTINGTCN, WVA 25705 ARCEL-ID 18-001-1282.000	-00-00 L01 ACRES 0000.00A 1,810	RES USE COD	THE REAL PROPERTY IN			••••••		••••••	••••••	•••••	
ATHALIA, OHIO		707 E END LES HY.EASE.NO.31L USE COE	A					••••••		•••••	
ILLIAMSON, BURNIE & EMMA LOUI RT. 1 BOX 665-A	15-01-18 24 •45A	707 MID E PT	LESS							•••••	
PROCTORVILLE, OHIO 45669-000 ARCEL-ID 18-001-1400.000	460	00	460								
AMEY, GARY R.	15-01-18 24	707 MID E PT									
OWNER'S NAME	LAWRENCE TAX DISTRICT		UNTY REA	ND DUPLICA OF R AL ESTATE TAXES A S.D. TAXES CHARGED	ND SPECIAL ASSE		01/20 JUNE		TAX YEAR EREST RATE PAGE NO	2457 C.D.	мемо
MAILING ADDRESS	LAND 0000.45A	RES USE COL	AL VALUE	TAXES CHARGED	TAXES		TAXES		DELINQUENT	DATE	
PROCTORVILLE, OHIO ARCEL-ID 18-001-1500.000	560	8,080 ALUE LISTED BEI 8,080	8,640 .0W 8,640								
RT. 1 BOX 540 PROCTORVILLE, OHIO 45669	0001.23A	707 E ENDON I RES USE CO	RIVER DE 511								
ARCEL-ID 18-001-1600.000	1,570 HOMESITE VA 1,570	5,690 ALUE LISTED BEI 5,690	7,260 OW 7,260								

OODYARD, JIMMY MACK & GERALDI RT. 1 BOX 540	15-1-18/24 PT 707 0.C.P. PT I					
PROCTORVILLE OHIO 45669 ARCEL-ID 18-001-1601.000	RES USE CODE	and the second states		a the second	in the second	
	890 14,900 15	,790				
EBB, RUDOLPH & MITTIE ANN	15-1-18-24 708 PT N 1/2 E PT	L		wD.		ACRUATE CHAN
RT. 2 BOX 3 CROWN CITY, CHIO 45623	RES USE CODE	501 Richard.	+ ANITA QUISENE			ACRUATE CHAR By SURVEY 6 Charle M. Plat Lic. No. 6244
ARCEL-ID 18-001-1700.000	500 00	500	Contraction of the server	sereg		Lic. No. 6244
0-20-88 SPLIT FROM 18-001-170						
EBB, RUDOLPH & MITTE ANN	15-1-18/24 108 PI NIZ E FI	LE				
RT. 2 BOX 3 CROWN CITY, OHIO 45623	55 18.85A. DAL-2.05AC3.					
PARCEL-ID 18-001-1700.000	. 00 00	00				
04-20-88 SPLIT TO 18-001-170	0.000 WEBB, RUDULPH & MITT		110			
04-20-88 SPLIT TO 18-001-170						
NEBB, RUDOLPH & MITTIE ANN	15-1-18-24 708 PT N 1/2 E PT ESS 19.12A BAL=1.78ACS	L				
RT. 2 BOX 3 CROWN CITY, OHIO 45623	ESS 19.12A DAL-1. OACS					
PARCEL-ID 18-001-1700.000 04-20-88 SPLIT FROM 18-001-170	00 00 0.000 WEBB, RUDDLPH & MITT	00 E ANN				
10-20-88 SPLIT TU 18-001-110		IE AN				
10-20-88 SPLIT TO 18-001-170	0.008 COMBS, RAYMOND E.					
THOMAS, JACK LEWIS, JR. & GINA	15-1-18 & 24 PT. 708 N1/2 E	РТ				
LOUISE PO BOX 1092	RES USE CODE	501				
PROCTORVILLE, DHIO 45669 \$1,700 SALE, 4/26/83 PARCEL-ID 18-001-1700.001	810 00	810				
LAWLESS, THOMAS E. & JANE R.	15-1-10 6 24 11 100 1112 -	т				
908 NC. 6TH ST. IRONTON, OHIO 45638	0.27ACS. RES USE CODE	501			a concerta series and a	
\$7,500 SALE, 7/06/83 PARCEL-ID 18-001-1700.002	560 00	560				
			and the second second			
				1 1 1 1 1 1 1 1 1 1 1 1 1 1 1 1 1 1 1		

.

TAX RATE 3720				(			<b>F</b>			La la la	6
A/R RED FACTOR 04.0546 OTH RED FACTOR 05.2538	LAWRENCE TAX DISTRICT	GENERAL TAL COU 8-ROME TWP-FAI	IRLAND	ND DUPLICATE OF REAL A AL ESTATE TAXES AND SP S.D.	ND PUBLIC U	SSMENTS	ROPERTY 01/20/	INTER	TAX YEAR		•
OWNER'S NAME MAILING ADDRESS	the second s	DESCRIPTION PROVEMENTS TOTAL	LVALUE	TAXES CHARGED	DECEMBER TAXES	PENALTY	JUNE	PENALTY	TOTAL	C.D. DATE	МЕМО
			-							DATE	
URLEY, PAUL E. & MYRTLE L. RT. 4 BOX 127-A	15-1-18 & 24 0.27ACS.	PT. 708 N1/2 E	PT	•••••••••••••••••••••••••••••••••••••••		••••••			••••••		
PROCTORVILLE, OHIO 45669 \$2,500 SALE, 9/12/84 PARCEL-ID 18-001-1700.003	110	RES USE CODE	501 110		1000						
CORE, JAMES W. & ADA M. RT. 2 BOX 224	15-1-18 & 24 0.28ACS	708 PT N1/2 E	PT.	•••••••••••••••••••••••••••••••••••••••		•••••					
PROCTORVILLE, OHIO 45669 \$2,500 SALE CN 6/20/85 ARCEL-ID 18-001-1700.004	440	RES USE CODE	501 440	HARIAN STOVER	RANG	James	Stover	2 WD	-		
CORE, JAMES W. AND ADA M.	15-01-18 24-	708 PT. N1/2 P		•••••••			•••••				
RT. 2 BOX 224 PROCTORVILLE, OHIO 45669 PARCEL-ID 18-001-1700.005	PT. 0.28ACS 440	RES USE CODE	501 440	- SAMe-							
OLLAND, CHARLES R. & JUANITA	15-18/24 PT 7	08 N1/2 F PT 0									
PO BOX 604 EATON PARK, FLORIDA 33840 PARCEL-ID 18-001-1700.006	690	RES USE CODE	Contraction of the								
ICLLAND, CHARLES R. & JUANITA	15-1-18/24 70							••••••			
	• 27AC S	RES USE CODE	501			7123					
04-20-88 SPLIT FROM 18-001-170	00 0.000 WEBB,	00 RUDOLPH & MIT	00 TTE ANN						-		
	15-1-18-24 70 .24ACS	08 PT N 1/2 E F	PT 0			•••••		••••••		•••••	
PROCTORVILLE, OHIO 45669		RES USE CODE					611	10.			
ARCEL-ID 18-001-1700.008 0-20-88 SPLIT FROM 18-001-170	110 0.000 WEBB,	OO RUDOLPH & MIT	110 TTIE AN			1710317	-				
	15-01-18 24 7	708 PT N 1/2 E RES USE CODE	PT	••••••			•••••	••••••		•••••	
4832 GREEN VALLEY RD. HUNTINGTON, W. VA. PARCEL-ID 18-001-1701.000	3,660		3,660								
VILLIAMSON, BRIAN C. & NAN J. RT.1 BOX 541 PROCTORVILLE, OHIO 45669-000	15-01-18 PT 2 N 1/2 E PT	AGR USE CODE		•		•••••	•••••	••••••	••••••	•••••	
PARCEL-ID 18-001-1702.000	3,040 HOMESITE VAL	6,840 UE LISTED BELD	9,880 DW								
	1,350	6,840	8,190			•••••				•••••	
and the second second											No. of the local distribution of the local d
				-							•
TAN DAT			VUETA				BOPERTY		TAX YEAR	1988	•
		COL L8-ROME TWP-FAI	UNTY REA	AL ESTATE TAXES AND SP	ECIAL ASSE	SSMENTS	01/20	189 INTE	PAGE NO	2459	
OWNER'S NAME MAILING ADDRESS	and the other has a low state of the second st	DESCRIPTION PROVEMENTS TOTA	L VALUE	TAXES CHARGED	DECEMBER TAXES	PENALTY	JUNE TAXES	PENALTY	TOTAL DELINQUENT	C.D. DATE	мемо
WEBB, RUDOLPH & MINTIE ANN RT. 2 BOX 3 CROWN CITY, OHIO 45623-000 PARCEL-ID 18-001-1703.000	0000.26A	708 PT N 1/2 E RES USE CODI 00	РТ 501 210								
STOWERS, WAYNE & REBECCA 115 GREEN ST. BLUEFIELD, W. VA. 24701-000	15-01-18 24 E PT		T				•••••	•••••••		••••	
PARCEL-ID 18-001-1704.000	2,010		2,010								

4599 OHIO RIVER RD.	PT 0000.32A RES USE CODE 501	1				
HUNTINGTON, W. VA. ARCEL-ID 18-001-1705.000	The manufacture of the second s					
ARCEL-10 18-001-1100000	1,190 00 1,190	1				
EWELL, PAUL VO PAUL JEWELL	15-01-18 24 PT 708 PT N172 E P					
PROCTORVILLE, DH. 45669-000	000					
ARCEL-ID 18-001-1706.000	2,660 00 2,660					
	15-01-18 24 PT 708 PT N1/2 F P					
R. 2 BOX 3	15-01-18 24 PT 708 PT N1/2 E P T					
CROWN CITY, CHIO PARCEL-ID 18-001-1707.000	0000.29A RES USE CODE 501					
ARCEL-10 18-001-1101.000	210 00 210					
					•••••••	
SPRAGUE, JAMES A. & Hyllis E. Sprague	15-01-18 PT 24 708 PT N1/2 PT					
HYLLIS E. SPRAGUE	E PT 0000.30A RES USE CODE 501					
PASSCHRISTIAN, MS. 39571					an area a la table	
PARCEL-ID 18-001-1708.000	21230					
	15-01-18 24 708 PT N 1/2 E PT			All and a second second		
2019 BRANDON RD.	0000.504 125 002 0001					
HUNTINGTON, W. VA. 25704-00 PARCEL-ID 18-001-1709.000	1,120 00 1,120		1			
						•••••
WEBB, RUDOLPH & MINTIE ANN	15-01-18 24 708 PT N 1/2 E PT		A CONTRACTOR OF			
RT. 2 BUX 3 CROWN CITY, OHIO 45623-00	0000.28A RES USE CODE 501 0000 00 00 00					
05-18-88 TRNSF TO 18-001-17	710.000 STOVER, JAMES & BELINDA					
	15-01-18 24 708 PT N 1/2 E PT					
STOVER. JAMES & BELINDA	15-01-18 24 700 PT N 172 C 005 501	and the second se	GYCI.			
PROCTORVILLE. DHIU 45009	210 00 210		Crici.			
PARCEL-ID 18-001-1710.000	CITY SUPPLIER MINTLE /	JAMES DAUER	1	and an and		
05-18-88 TRNSF FROM 18-001-17	710.000 WEBB, RUDOLPH & MINTIE AN	1				
			1		-	

OTH RED FACTOR 05.2538	TAX DISTRICT	The second secon	EAL ESTATE TAXES AND SE	CUAL ASSE	SSMENTS	01/20/	INTEREST F	EAR 1988	
OWNER'S NAME MAILING ADDRESS	LAND	DESCRIPTION IMPROVEMENTS TOTAL VALUE	TAXES CHARGED	DECEMBER TAXES	PENALTY	JUNE TAXES	PENALTY TOTA DELING		MEMO
EBB, RUDCLPH & MINTIE ANN RT. 2 BOX 3 CROWN CITY, OHIO 45623-00	0000.274	708 PT N 1/2 E PT RES USE CODE 501					•••••		
ARCEL-ID 18-001-1711.000	210	00 210				10000			
ETERS, GLEN & PEARL	15-01-18 24	708 PT N 1/2 E PT							
2722 NODYNE DR. DONALDSON, TN.	0000.24A	RES USE CODE 501	The second second	-					
ARCEL-ID 18-001-1712.000	1,930	00 1,930							
EWELL, PAUL /O PAUL JEWELL	15-01-18 24 0000.27A	708 PT N 1/2 E PT RES USE CODE 511		•••••	••••••		••••••	••••	
RT. 1 BOX 553 PROCTORVILLE, DH. 45669-00									
ARCEL-ID 18-001-1713.000									
IRTLEY, HARRY OSCAR RT. 1 BOX 107 MILTON, W. VA.	15-01-18 24 0000-33A	708 PT N 1/2 E PT RES USE CODE 501							
ARCEL-ID 18-001-1714.000	350	00 350		Sec. 1					
IRTLEY, HARRY OSCAR	15-01-18 24	708 PT N 1/2 PT E	••••••						
RT. 1 BOX 107 MILTON, W. VA.	PT 0000.27A	RES USE CODE 501							
ARCEL-ID 18-001-1715.000	350	00 350							
ARNETT, JCHN S. & LAURA BELL	15-01-18 24	708 PT N 1/2 PT							
2761 HIGHLAWN AVE. HUNTINGTON, W. VA. 25704-00	0000.61A		1 mar	OhiD		0			
ARCEL-ID 18-001-1716.000		6,930 10,350	James & Belinda S	tover —	VA	mes Sto	vert		
AWHON, CAVID & BRENDA	15-01-18 PT	24 708 PT N 1/2 PT	•••••••••••••••••••••••••••••••	•••••	••••••			•••••	
RT. 3 BOX 66 BARBOURSVILLE, W.V. 25504-00 ARCEL-ID 18-001-1717.000	0000.45A 2,740	RES USE CODE 501	and the second se						
	21140	2,140							
TOVER, JAMES & BELINDA ROUTE 3 BOX 727		708 PT N 1/2 E PT RES USE CODE 501		QtC					
PROCTORVILLE, OHIO 45669 ARCEL-ID 18-001-1718.000	210	00 210	JAMES Stoven	4.0					
5-18-88 TRNSF FROM 18-001-17	18.000 WEB								
EBB, RUDCLPH & MINTIE ANN				•••••	••••••		•••••		
	0000.28A	RES USE CODE 501							
ARCEL-ID 18-001-1718.000	00								
5-18-88 TRNSF TO 18-001-17		VER, JAMES & BELINDA							
EBB, RUDCLPH & MINTIE ANN		24 708 PT N1/2 E P			••••••	••••••	•••••		
RT. 2 BOX 3									
							1000		
			-						4
TAX RAT			AND DUPLICA				TAX Y	TEAR 1988	
A/R RED FACTOR 04.0546 OTH RED FACTOR 05.2538	LAWRENCE TAX DISTRICT	COUNTY R 18-ROME TWP-FAIRLAND	EAL ESTATE TAXES AND SI S.D.	PECIAL ASSE	SSMENTS	01/20/		E NO 2461	
OWNER'S NAME MAILING ADDRESS	LAND	DESCRIPTION IMPROVEMENTS TOTAL VALUE	TAXES CHARGED	DECEMBER TAXES	PENALTY	JUNE TAXES	PENALTY DELING	AL C.D. UENT DATE	MEMO
	The second								
CROWN CITY, OHIO 45623-00 PARCEL-ID 18-001-1719.000	A Contractor								
	210								
EBB, RUDCLPH & MINTIE ANN	15-01-18 PT	24-708 PT N1/2 E P							
RT. 2 BOX 3 CROWN CITY, OHIO 45623-00 PARCEL-ID 18-001-1720.000	00 0000.24A	RES USE CODE 501							
ANGLE 10 10-001-1120:000	210	00 210							
		-708 PT N 1/2 F PT	• • • • • • • • • • • • • • • • • • • •	• • • • • • • • • • •	••••••		•••••		

(IRTLEY, HARRY OSCAR RT. 1 BOX 107	15-01-18 24-70 PT	08 PT N 1/2	EPT			
MILTON, W. VA.		RES USE CO	DE 501			
ARCEL-ID 18-001-1721.000						
	700	00	700			
	15-01-18 24	708 PT N1/2		 ••••••••••••••••••	 	
PT 1 BOY 539	0025.00A	AGR USE CO				
PROCTORVILLE, OHIG PARCEL-ID 18-001-1800.000	AUV 620	00	620			
SINGER, JCE & CORINE	15-01-18 24	708 W END AGR USE CO				
RT. 1 PROCTORVILLE, OHIC PARCEL-ID 18-002-0100.000						
KANEFF, MANFORD W. & NAOMI G.	15-01-18 24-7	08 PT S1/2 U	IND 7/			
RT. 1 BOX 543 PROCTORVILLE, OHIO 45669	8 0029-594	AGR USE CO				
PARCEL-ID 18-002-0200.000	AUV 2.930	6.550	9,480			
	HOMESITE VAL	UE LISTED BE	LOW .			
			10 C C C C C C C C C C C C C C C C C C C	 	 	
KANEFF, MANFORD W. & NAOMI G.	15-01-18 24-7	108 UND 7/8 S	T-HY-			
		RES USE CO	.24A-			
SCOTTOWN, OHIO 48678-00	120					
PARCEL-ID 18-002-0500.000				 	 	
KANEFF, MANFORD WARREN JR.	15-01-18 24 7	08 PT S1/2 U	IND 1/			
RT. 1 BOX 543 PROCTORVILLE, OHIO 45669	8 0029.59A	AGR USE CO	DE 101			
PARCEL-ID 18-002-0400.000	850	980	1,830		-	
	HOMESITE VAL	980	1,830		 	
	15-01-18 24-7			 		
KANEFF, JR. MANFORD WARREN RT. 1, BOX 379	N 241 A-2.764	AEN - 24- 40AEN	-24A-			
PROCTORVILLE, OHIO PARCEL-ID 18-002-0500.000	. 0003.91A	RES USE CU	JDE SUI			
PARCEL-10 18-002-09000000	120	00	120		 	

.

6		1	and the state of t	A - THE REAL PROPERTY OF A STREET, SALES		
TAX RATE 37:10 A/R RED FACTOR 04.0546 OTH RED FACTOR 05.2538		TAX LIST AND DUPLIC COUNTY REAL ESTATE FAIRLAND S.D.	CATE OF REAL AND PUE	ASSESSMENTS	TAX YEAR 1988 INTEREST RATE	•
OWNER'S NAME MAILING ADDRESS	DESCRIPTION LAND IMPROVEMENTS T	TAXE	S CHARGED DECEM	BER JUNE	PAGE NO 2462 PENALTY TOTAL C.D. DELINQUENT DATE	МЕМО
SINGER, JOE & CORINE RT. 1	15-01-18 24-709 W END 0020.00A AGR USE C	CDE 100				
PROCTORVILLE, OHIO PARCEL-ID 18-002-0600.000		2,100				
KANEFF, MANFORD W. & NAOM RT. 1 BOX 543 PROCTORVILLE, OHIO 456 SEE 1983 DUP.	II G. 15-01-18 24-709 6 RODS N 0012.33A AGR USE C AUV 740 00	ODE 100	••••••	••••	•••••	
PARCEL-ID 18-002-0700.000 KENDRICK, HENRY & MAGGIE 550 N. LINWOOD DR.	15-01-18 24-709 PT LESS 0037.67A AGR USE C	740 62.33A ODE 100	••••••			
HUNTINGTON, W. VA. 257 PARCEL-ID 18-002-0800.000 01-06-89 2220.74		5,810 B:11 4 D.	onna Dingas			
CHURCH, LAVINIA RT. 1 BOX 544 PROCTCRVILLE, OHIO	18-1-18 24-709 PT ON E E S SIDE LESS 22.79 BAL = ( AGR USE C	1.80 9/19	ardi		£	trace to buter.
PARCEL-ID 18-002-0900.000	1,550 00 HDMESITE VALUE LISTED B 860 00 2-0900.000 CHURCH, LAVINIA	1.550 Chio Valle	46611898 Ine ERI	vestJR+Barbaral. Fulle		charles K. Clatt
CHURCH, LAVINIA RT. 3 BOX 194	15-01-18 24-709 PT ON E S SIDE	END OF				
PROCTORVILLE, OHIO 456 PARCEL-ID 18-002-0900.000 07-21-88 SPLIT TO 18-00	69 0024.59A AGR USE C 00 00 2-0900.000 CHURCH. LAVINIA	00				
WILLIAMSON, PATRICIA JUNE RT. 1 BOX 544	2-0900.001 WILLIAMSON, PATR 15-1-18 24-709 PT ON E E S SIDE 22.79A					•
PROCTORVILLE, OHIO 456 PARCEL-ID 18-002-0900.001	69 AGR USE C	ODE 101 11,060				
07-21-88 SPLIT FROM 18-00	2-0900.000 CHURCH, LAVINIA					
CHURCH, LAVINIA RT. 3 BOX 194 PROCTORVILLE, OHIO 456 PARCEL-ID 18-002-1000.000		0.23X ODE 501				•
07-21-88 SPLIT TO 18-00 07-21-88 SPLIT TO 18-00	2-1000.000 CHURCH, LAVINIA 2-1000.001 WILLIAMSON, PATR	00 ICIA JUNE				
CHURCH, LAVINIA RT. 3 BOX 194 PROCTORVILLE, OHIO 456 PARCEL-ID 18-002-1000.000	69 USE C	20 40	ley College Tric. E	rnest Jp. + Barbara F	<u>Core</u> Ullex	•
PARCEL-10 18-002-1000.000	120 00	120				
			•			•
TAX RAT	GENERAL LAWRENCE TAX DISTRICT 18-ROME TWP-	COUNTY REAL ESTATI	CA OF REAL AND PUR	BLIC UTILITY PROPERTY ASSESSMENTS 01/20/	TAX YEAR 1988 INTEREST RATE 89 PAGE NO 2463	۲
OWNER'S NAME MAILING ADDRESS	DESCRIPTION		S CHARGED DECEM	IBER DENALTY JUNE	PENALTY TOTAL C.D. DELINQUENT DATE	мемо
07-21-88 SPLIT FROM 18-00	02-1000.000 CHURCH, LAVINIA					
WILLIAMSON, PATRICIA JUNE	E 15-01-18 24-709 PT. 2.21	AC. CDE 610			•••••	•
RT. 1 BOX 544 PROCTORVILLE, OHIO 450 PARCEL-ID 18-002-1000.001	110 00	110				
07-21-88 SPLIT FROM 18-00	02-1000.000 CHURCH, LAVINIA					
DINGUS, BILL AND DONNA	15-01-18 24-710 711 PT E	1/2 &				Sale Contractor

PT 1 BOX 437	15-01-18 24-710 711 PT E1/2 EPT W1/2 N SIDE IN SEC. 18 S	5 5					A Stability		
SOUTH POINT, OHIO 45680-000	DOI 0001.12A RES USE CODE	501	1	1			11-1-1-1-1-1-1-1-1-1-1-1-1-1-1-1-1-1-1-1		
ARCEL-ID 18-002-1100.000	AUV	100.000	(	1	1		and the second		
	100 00	100							
						•••••			
TEPHENS, CHARLES AND JOAN Y.	15-01-18 24-710 711			1			A CONTRACTOR		
OT 1 DOV E70	LESS 19.80A 0009.04A AGR USE CODE	100							
ARCEL-ID 18-002-1200.000	2,270 00 2			.Sx					
	A REAL PROPERTY AND A REAL	1000		1 . t . O					
·····	E15-1-18/26 710.711 PT LESS 6	6.8		1100					
MITH, MARSHALL & FULLER RELLE	54 BAL=1.39ACS.	••	0,56 1201.005	1 8 0 M. O.	(man and				
RT. 1 BOX 586	AGR USE CODE	100-	HC.	1					
PROCTORVILLE, OHIO 45669	200	320	TACK+PATSY TO!	liver					
ARCEL-ID 18-002-1201.000	LE15-1-18/24 710,711 PT LESS 6 5A BAL=1.39ACS. AGR USE CODE 220 00	220	Sherring	(					
SMITH, MARSHALL	15-1-18/24 /10, /11 /1 2.54	140		1					
RT. 1 BOX 586		500		1				4	
PROCTORVILLE, OHIO 45669 PARCEL-ID 18-002-1201.001				1					
ARCEL-10 18-002 1201001	390 00	390		1					
WILLIAMS, EUGENE & ALICE MAE	15-1-18/24 710, 711 PT LESS	1.	1	1					
PT 1 BOX 586	DIA. DAL-I.IJACS			1					
PROCTORVILLE, OHIO 45669	STA. BAL=1. TSACS RES USE CODE	500	(	1					
PARCEL-ID 18-002-1201.002	990 00			1		00703			
				1				A	
02-19-88 TRNSF FROM 18-002-120	201.002 FULLER, KELLY	,		1			ART		
FULLER, KELLY RT. 1 BOX 586 PROCTORVILLE, OHIO 45669	15-1-18/24 710, 711 PT LESS	1.		1					
AULLER, KELLY	57A. BAL=1.75ACS	500		1			1.1		
PROCTORVILLE, OHIO 45669	RES USE CODE	500	1	A					
PARCEL-10 18-002-1201.002	00	00		1				ATT	
02-19-88 TRNSF TO 18-002-12	WILLIAMS, EUGENE & /	ALICE		1					
		OAC					A CONTRACTOR	All	
TOLLIVER, JACK & PATSEY	15/1/10/24 1207 11	1000		1					
PROCTORVILLE, OHIO 45669		500	1						
PARCEL-ID 18-002-1201.003	150 00	150		( Caller and					
				1		10000	A CONTRACTOR OF THE		
							A CEPECIAL		
				1					
and a second sec				1				Lil	_
			1	1					

19.00

OWNER'S NAME MAILING ADDRESS		RIPTION	TAXES CHARGED	DECEMBER PENALTY	JUNE PENALTY	TOTAL C.D.	1.1.1
	MPAOVA	TOTAL VALUE		TAXES	TAXES PENALTY	DELINQUENT DATE	МЕМО
ULLER EDNEST IN C DIRAC							
ULLER, ERNEST JR. & BARBARA RT. 2 BOX 84 PROCTORVILLE, OHIO 45669	15-1-18/24 710, R	TIL PT 1.57ACS					
ARCEL-ID 18-002-1201.004	240	00 240					
	15-01-18 710-711	PT.	• • • • • • • • • • • • • • • • • • • •				
R. 1 BOX 552 PROCTORVILLE, OH. 45669-000	0001.10A F	ES USE CODE 511					
ARCEL-ID 18-002-1202.000	4,430 16 HOMESITE VALUE 4,430 16	LISTED BELOW	A CONTRACTOR OF CONTRACTOR				
ARKIN, STEVEN B. L-D AND KATH	-00-00 24-710	711 PT	•••••••••••••••	• • • • • • • • • • • • • • • • • • • •			
EEN J. P.C. BOX 536	0002.70A F	RES USE CODE 511		The second	AND AN ISLAM		
PROCTORVILLE, OHIO 45669 ARCEL-ID 18-002-1203.000		LISTED BELOW					
MITH, MARSHLL & FULLER, KELLY	2,940						
RT.1 BOX 586 PROCTORVILLE, OHIO 45669	LESS 3.55 BAL=2	2.21ACS.	0.37 1300.005 AC TACK + PATSy T	u.D.			
ARCEL-ID 18-002-1300.000	AUV 840	00 840	JACK + Parsy T	Tolliver			
RT.1	15-1-18/24 710,7 PT 1.44ACS.						
PROCTORVILLE, OHIO 45669 ARCEL-ID 18-002-1300.001	110	USE CODE 610					
		00 110					
ULLER, KELLY RT. 1 BOX 586	15-1-18/24 710,7 PT LESS 0.69A E	BAL=66ACS				•••••••	
PROCTORVILLE, OHIO 45669 ARCEL-ID 18-002-1300.002		COM USE CODE 400					
2-19-88 TRNSF TO 18-002-130	00.002 WILLIAMS	00 00 δ, EUGENE & ALICE					
ILLIAMS, EUGENE & ALICE MAE				•••••••••••••••••••••••••••••••••••••••	••••••	•••••••	
10101 JOHNSTOWN ROAD NEW ALBANY, OHIO 45304							
ARCEL-ID 18-002-1300.002	2,150	00 2,150	)				
2-19-88 TRNSF FROM 18-002-130	0.002 FULLER,	KELLY					
	15-1-18/24 710,			•••••••••••••••••••••••••••••••••••••••	•••••••••••••••••••••••••••••••••••••••	••••••	
RT.1 PROCTORVILLE, OHIO 45669	ASE. PT. 0.76AC	S. COM USE CODE 400					
ARCEL-ID 18-002-1300.003	00	00 00	)				
ULLER, ERNEST JR. & BARBARA	15-1-18/24 710	711 ST HWY FAS				••••••	
	E PT 0.69ACS	TT ST THE CAS					
						•	
					PROPERTY	TAX YEAR 1988	
A/R RED FACTOR 04.0546 OTH RED FACTOR 05.2538	LAWRENCE		AND DUPLICA OF REAL			TAX YEAR 1950 TEREST RATE PAGE NO 2465	
OWNER'S NAME			TAXES CHARGED	DECEMBER TAXES PENALT		70741 0.0	мемо
MAILING ADDRESS	LAND IMPROV	EMENTS TOTAL VALUE	TAXES CHARGED	TAXES	TAXES	DELINQUENT DATE	
PROCTORVILLE, OHIO 45669		USE CODE 610					
PARCEL-ID 18-002-1300.004	110	00 110	0				
WALTERS. DOROTHY	15-01-18 24-710	711 MID. PT NE			••••••	••••••	
WALTERS, DOROTHY C/O REECE WALTERS	COR W PT.						
P.O. BOX 734	0028.00A	AGR USE CODE 100	)				

INGUS, DCNNA A.	15-01-18 24-1 END N SIDE	/10 /11 MID. P	1. E	- Inder Martin and Party					
RT. 1 BOX 437	0019.48A								
SOUTH POINT, OHIO 45680	and the second se		The second s	and the second second second					
ARCEL-ID 18-002-1500.000	2,040	00	2,040				and a state of the		
	La solo sur								
		710 711 MID. P	T. F						
OOVER, RUSSELL & ELOISE	15-01-10 24	10 111 1100							
C/D RUSSELL HOOVER	END N SIDE	AGR USE CODE	E 100	and the second se	A REAL PROPERTY AND	Construction of the other	TT DESCRIPTION OF	11	
RT. 1 BCX 397	0019.48A	AUN OUL DUD.		A CONTRACTOR OF THE				11	
PROCIORVILLE, OHIO 45009	00	00	00	The second s	and the state of the second				
RT. 1 BCX 397 PROCIORVILLE, OHIO 45669 ARCEL-ID 18-002-1500.000	00	00			in the second second	and the second			
06-06-88 TRNSF TO 18-002-150	00.000 DING	SUS, DONNA A.	1000						
ARKIN, STEVEN B. L-D AND KAT	H15-01-18 24-	711 N SIDE				and an other states of the sta		11	
CEN I	0000.25A	RES USE COD	E 501	ALC: NOT THE REAL PROPERTY OF	A REAL PROPERTY OF	Called File by Barry		11	
P.C. BOX 536				A CONTRACTOR OF A CONTRACT					
PROCIERVILLE, OHIO 45669	120	00	120						
ARKIN, STEVEN B. L-D AND KAT									
	0000.624	RES USE CODI	F 501						
EEN I	0000.0ZA	NES OSE CODI		1					
P.O. BOX 536 PROCIORVILLE, OHIO 45669	120	00	120		STATE STATE	TRADING STRAT	A REAL PROPERTY		
PROCTORVILLE, OHIO 49009	120			A CONTRACTOR OF T	and the state of the second second	Personal Providence			
ARCEL-ID 18-002-1700.000									
ALTERS, DOROTHY ALTERS, REECE	15-01-18 24-	711 712 MID.							
ALTERS, DOROTHY	15-01-10 24	AGR USE CODI	E 101	and the second s	THE REAL PROPERTY AND A				
ALTERS, REECE	AUV	ACTION				State of the state of the same	Carlo and and a second		
ALTERS, REECE P.O. BOX 734 PROCTORVILLE, OHIO 45669-00	1.620	760	2,380		THE REAL PROPERTY.		Contraction Service		
PROCTORVILLE, OHIO 45669-00	JO THESITE VA	ALUE LISTED BEL	OW I			and the second second			
PARCEL-ID 18-002-1800.000	HUMESTIC TA	760	6.340		The second se				
	5,500								
	15-01-18 24-	711 713 E END			and the second second				
DINGUS, BILL AND DONNA RT. 1 BOX 437	0047.734	AGR USE COD	E 100						
			and the second se					11	
SOUTH POINT, OHIO 45680-00	1,170	00	1,170		and the second second	La San Rent and			
HAMILTON, ROBERT III HAMILTON ROBERT III P.O. BOX 59	15-01-18 24	711.713 E END	CONTRACTOR OF THE OWNER	CHARTER STORES					
HAMILTON, RUBERT III	1555 0.40A			A STATE OF A STATE OF	Contraction of the second	Dark Company and the			
HAMILTON ROBERT III	0000-70A	RES USE COD	E 501						
P.O. BOX 59 (5619-00	100								
CHESAPEAKE, OHIU 49019-00	830	00	830	Constant of the second s	Sales and the second		Section Section 1		
HAMILTON ROBERT III P.O. BOX 59 CHESAPEAKE, OHIO 45619-00 PARCEL-ID 18-003-0101.000	0.50			ATTENDED BERET	and the second second				
	A DESCRIPTION OF A		And the second second	1					
				O'S A STATE OF A STATE				A CONTRACTOR OF	
			and a second second	COLUMN TO A DECK	TAXABLE PROPERTY				
			ACCESSION OF THE OWNER	Martin Carl	Section Street Street	Contraction of the second			
States and an and a state of the state of the states of th			Contraction of the owner						
								1 dealers	1

.

•

•

•

NUMBER         CONTRACT         CONTRACT <thcontract< th="">         CONTRACT         <t< th=""><th>С. D. МЕМО</th></t<></thcontract<>	С. D. МЕМО
NUMBER         LINE OF ANT         LINE ANT	
Number 2017/00	
NREEL-10 18-003-0102.000         NOTE: 111 12 Xuuu LISTED BLEM         NOTE: 111 12 Xuuu LISTED BLEM           VIA. 1000 K.	
HORESTER VALUE LISTO BELO*           WAA. JOHN E.         South E.S.           WAA. JOHN E.         South E.S.           JOHN E.S.         South E.S.           OODSLA         RES USE CODE 501           JONG         South E.S.         South E.S.           OODSLA         RES USE CODE 501         South E.S.           OODSLA         RES USE CODE 501         South E.S.           OODSLA         RES USE CODE 501         South E.S.         South E.S.           OODSLA         RES USE CODE 501         South E.S.         South E.S.         South E.S.           OODSLA         RES USE CODE 501         South E.S.         South E.S.         South E.S.           WEEL-10 IL=-003-0105.000         970         R.S. USE CODE 501         South E.S.         South E.S.           MACTOWILES, OHD         South E.S.         South E.S.         South E.S.         South E.S.           MACTOWILES, OHD         South E.S.         South E.S.         South E.S.         South E.S.           MACTOWILES, OHD         South E.S.         South E.S.         South E.S.         South E.S.           MACTOWILES, OHD         South E.S.         South E.S.         South E.S.         South E.S.           MACTOWILES, OHD         South E.S.	
WAN, JONE 5.         1-90-118 24-711-713 E PT END P         9000-40.         FES USE CODE 501           UNORSTRUCTURVILLE, OPI. 5560         9000-40.         FES USE CODE 501         9000-41.         9000-41.           0-00 000         1-900         000-41.         1500-110 24-711         713 E END PT         9000-41.         9000-41.           0-00-41.         1-900         000-41.         FES USE CODE 501         9000-41.         9000-41.         9000-41.           0-00-41.         FES USE CODE 501         9000-41.         FES USE CODE 501         9000-41. <td></td>	
No.1, EKX. 32         0000, 40A         RES USE CODE S01         000         1,000         000         1,000           NUMLER-ID IF=003-010.000         Image: Number 1,000         1,000         0.0         0.0         0.0         0.0         0.0         0.0         0.0         0.0         0.0         0.0         0.0	
10.900         1.000         1.000         1.000           10.000         1.000         1.000         1.000         1.000           10.000         1.000         1.000         1.000         1.000           10.000         1.000         7.000         7.900         1.000         1.000           0000         1.000         7.900         7.900         1.000         1.000         1.000           0001.000         7.000         7.900         1.970         00         1.970         1.000         1.970         0.	
YANAL JOHA E. 5 KAREN 01 C120 22 MACTORVILLE, UNIC 45609-0000       10-01-18 24-711 713 E END PT 0000-14 RE5 USE CODE 511 0000-14 RE5 USE CODE 501 0000-053-0100-000       ICOL I 54-711 713 E END PT 0001-000-0100-000         1000 11 BC AT 10 1000 MARCEL-10 11-00-0105-000       970       7,020       7,990         INFERT, MICHAEL L. & JUXCE G. 15-01-18 24-711 713 E END 0000-053A       RE5 USE CODE 501 RE5USE CODE 501 RESULT 01 10-001-0105-000       1,970       0       1,970         INFERT, MICHAEL L. & JUXCE G. 15-01-18 24-711 713 E END 0000-053A       RE5 USE CODE 511 RESULT 01 10-000-0100-000       1,970       0       1,970         INFERT, MICHAEL L. & JUXCE G. 15-01-18 24-713 F END 0013-927A       0       1,970       0       1,970         INFERT, MICHAEL L. & JUXCE G. 15-01-18 24-713 F END 0013-927A       0       1,200       0       1,070         INFERT, MICHAEL L. & JUXCE G. 15-01-18 24-713 F END MICHAEL STATE TAXES FARC N 0013-937A       0       1,000       1,000         INFERT DI 18-003-0111,000       120       00       120       120       120       120         ILCETTE, RUBERT MICHAEL DI 18-003-0300.000       120 <td< td=""><td></td></td<>	
0.93 RECEL-TO 18-003-0104,000         970 RECEL-TO 18-003-0104,000         970 RECEL-TO 18-003-0104,000         970 RECEL-TO 18-003-0104,000         970 RECEL-TO 18-003-0104,000         10-01-18 RECEL-TO 18-003-0104,000           NUMULS SILLS // ADDOMAA ANN 15-01-18 24-711 /13 E END PT 0001-0004, RES USE CODE 501 RECEL-TO 18-003-0105,000         1.970 RECEL-TO 18-003-0101,000         1.970 RECEL-TO 18-003-0200,000         1.970 RECEL-TO 18-003-0200,000         1.970 RECEL-TO 18-003-0300,000         1.970 RECEL	
PROCTOWILLE, ONID     9569-0000     970     7,020     7,990       NUMS, BILL     AND DODARA ANN     DS-DI-LI     24-711     71.5 C MANY       DOUL-PRAR     RES USE CODE SOI     0001-08A     RES USE CODE SOI       RECT-DI 1-003-0105-000     1,970     0     1,970       RECT-DI 1-003-0105-000     970     8,250     9,220       RENCTOR VILLE, ONID     0000-45A     RES USE CODE SOI       RENCTOR VILLE, ONID     0000-45A     RES USE CODE SOI       RECT-DI 1-003-0105-000     970     8,250     9,220       NUUS, BILL AND DONA     15-01-18 STATE HWY EASE PARC N     0011-18 STATE HWY EASE PARC N       0011-REVEND     0011-10 STATE HWY EASE PARC N     0011-10 STATE HWY EASE PARC N       0011-REVEND     0011-20     00     120       NUUS, BILL AND DONA     15-01-18 STATE HWY EASE PARC N     0011-20       011-REVEND     0011-20     00     120       NUCT RVILLE, OND     15-01-18 STATE HWY EASE PARC N     0011-10 STATE HWY EASE PARC N       0011-REVEND     15-01-18 STATE HWY EASE PARC N     0011-10 STATE HWY EASE PARC N       0011-REVEND     10-10 STATE HWY EASE PARC N     0011-10 STATE HWY EASE PARC N       0011-REVEND     10-01-10 STATE HWY EASE PARC N     0011-10 STATE HWY EASE PARC N       0001-REVEND     10-01-10 STATE HWY EASE PARC N	
NNUUS, BILL W. AND DONNA ANN IS-01-18 24-711 713 E END 01     0001000A     RES USE CODE 501       0001000A     RES USE CODE 501     000-45A     RES USE CODE 511       0001-55A     RES USE CODE 511     000-45A     RES USE CODE 511       RECLE 10 10-003-0105.000     970 8,250     9,220       NNUUS, BILL NO 500MA     015-01-18 24-711 713 E END 01     000-45A       NEGUTAVILLE, OHID     0000-45A     RES USE CODE 511       RECLE 10 18-003-0106.000     970 8,250     9,220       NNUUS, BILL NO 500MA     015-01-18 24-713 E END 51.44Y.NO     0013.42A       NUULE, OHID     0013.42A     USE CODE 610       RECLE 10 18-003-0111.000     120     00       120     00     120       0003.41A     USE CODE 610       RECLE 10 18-003-0200.000     0003.40A       RES USE CODE 501       RECLE 10 18-003-0300.000       0003.41A     USE CODE 501       RECLE 10 18-003-0300.000       0003.41A     USE CODE 501       RECLE 10 18-003-0300.000       0003.40A     RES USE CODE 501       RECLE 10 18-003-0300.000       0003.40A     RES USE CODE 501       RECLE 10 18-003-0300.000     00       0003.40A     RES USE CODE 501       RECLE 10 18-003-0300.000     00       0003.480A     RES USE CODE 50	
11     10     1001.08A     RES USE CODE 501       0001.08A     1970     00     1,770       0001.08A     1970     00     1,770       0001.08A     1970     00     1,770       0001.08A     1970     00     1,770       0001.08A     RES USE CODE 501     0001.08A     RES USE CODE 511       0001.08A     0001.08A     RES USE CODE 511     0001.08A       0001.08A     RES USE CODE 511     0001.08A     RES USE CODE 511       0001.08A     RES USE CODE 511     0001.02A     RES USE CODE 511       0001.02A     001.02A     VSE CODE 510     001.02A       001.02A     001.02A     VSE CODE 510     001.02A       001.02A     001.02A     VSE CODE 610     001.02A       001.120     001.120     120     001.120       11.1     1.5-01-18 24-713 M END LESS .18     1000     1000       120     00     120     000       120     00     120     000       120     00     120     000       120     00     120     000       120     00     120     000       120     00     120     000       120     00     000     000       120 <td></td>	
RACEL-TO 18-003-0105.000       1,970       00       1,970       00       1,970         RARETT, MICHAEL L. & JUXKE G. 15-01-16 24-7111 71.5 E KM0       0000.45A       RES USE CODE 511       RES CODE 511         RACCTORVILLE, OHIO       0000.45A       RES USE CODE 511       RES CODE 511       RES CODE 511         RACCTORVILLE, OHIO       001.392A       USE CODE 610       001.392A       USE CODE 610         RECEL-10 18-003-011.000       120       00       120       00       120         ILLES ROBERT       15-01-18 24-7113 E END 51.41V.NC       001.392A       USE CODE 610       001.392A         RECEL-10 18-003-010.000       120       00       120       00       120         ILLES ROBERT       15-01-18 24-713 E END 51.41V.NC       1001.392A       00       120         ILLES ROBERT       15-01-18 24-713 E END 51.41V.NC       1001.300       120       00       120         ILLES ROBERT       15-01-18 24-713 E END 51.41V.NC       1001.300       120       00       120       120         ILLES ROBERT       15-01-18 24-713 W END LESS .18       16-01-18 24-713 W END LESS .18       16-01-18 24-7	
INSECT:     MENTION     ALLES 1.18     24-711     713 E END       NOUTROVILLE, OHI     OUD-0540     RESU USE CODE 511       ROUTROVILLE, OHI     970     8,250     9,220       NOUS, BILL AND DONNA     15-01-18     24-713 K END     000.450       NUE, I DI B-003-0101.000     120     000.120     000.120       NOUS, BILL AND DONNA     12-01-18     24-713 E END     01-01-18       NUE, ROUTH PCINT, OHIO     0005-81 A     USE CODE 610       NOUT, NULLE, OHIO     0005-81 A     USE CODE 610       NOUS, BILLE, OHIO     0005-81 A     USE CODE 610       NOUT, NULLE, OHIO     0005-81 A     USE CODE 610       NOUT, NULLE, OHIO     0005-81 A     USE CODE 501       RACTORVILLE, OH, 45669-000     0003.000 A     RES USE CODE 501       RACTORVILLE, OH, 45669-000     0003.000 A     RES USE CODE 501       RACTORVILLE, OH, 45669-000     0003.000 A     RES USE CODE 501       RACTORVILLE, OH, 45669-000     0003.000 A     RES USE CODE 501       RACTORVILLE, OH, 45669-000     0003.000 A     RES USE CODE 501       RACTORVILLE, OH, 45669-000     0003.000 A     RES USE CODE 501       RACTORVILLE, OH, 45669-000     0003.000 A     RES USE CODE 501       RACEL-10 18-003-0300.000     480     000     480       OUTORVILLE,	
MCCTORVILLE, OHIC       MCCOUL JAK         MRCEL-10 18-003-0106.000       970       8,250       9,220         NOUS, BILL AND DONNA       13-01-18 STATE HWY EASE PARC N       0013.92A       0013.92A         MCCTORVILLE, ROBERT       12-01-18 24-713 K END ST.HY.NC       120       00       120         ILLETIE, ROBERT       15-01-18 24-713 K END ST.HY.NC       0005.81A       USE CODE 610         RCEL-10 18-003-0000       120       000 120       000 120         ILLETIE, ROBERT       15-01-18 24-713 K END LESS .18       0003.80A       RES USE CODE 610         RCEL-10 18-003-0300.000       MALTER, KENNETH       0003.00A       RES USE CODE 501         RCEL-10 18-003-0300.000       MALTER, KENNETH       15-01-18 24-713 K END LESS .18       0003.00A         -00-988 TRNSF T0       18-003-0300.000       MALTER, KENNETH       19-003-0300.000       MALTER, KENNETH         -1 18 CX 549       430       00       480       0003.00A       RES USE CODE 501         RCEL-10 18-003-0300.000       MALTER, KENNETH       15-01-18 24-713 K END LESS .18       NEED WEED WILLE OHIL OHIL OHIL OHIL OHIL OHIL OHIL OHIL	••••
NUUS, BILL AND DONNA         15-01-18 STATE HWY EASE PARC N         NUUS, BILL AND DONNA         15-01-18 STATE HWY EASE PARC N           NUUS, BILL AND DONNA         15-01-18 STATE HWY EASE PARC N         0013,922         005 CODE 610           NUUS, BILL AND DONNA         15-01-18 STATE HWY EASE PARC N         012         013,922         012           NUUS, BILL AND DONNA         15-01-18 24-713 E END ST.HY.NO         10-01-18 24-713 W END LESS .18         0005.91A         0005.91A         0005.91A           RCEL-TD 18-003-020,000         120         00         120         0         120           NANN, RALPP C.         15-01-18 24-713 W END LESS .18         0003.000 A RES USE CODE 501         000         00           RCEL-TD 18-003-0300.000         00         00         00         00         00           HATER, KENNETH         15-01-18 24-713 W END LESS .18         0003.000 A RES USE CODE 501         0122070         TAX REAL           MICHERNICH         LAWRENCE         GENERAL TAX LIST AND DUPLICA OF REAL AND PUBLICUTILITY PROPERTY         TAX YERA 1 <td< td=""><td></td></td<>	
NOUS, BILL AND DONNA IS-01-18 STATE HHY EASE PARC N OUI3-92A USE CODE 610 IZO 00 IZO USE CODE 610 IZO 00 IZO IZO 00 IZO IZO 00 IZO IZO 00 IZO IZO 00 IZO IZO 00 IZO IS-01-18 24-713 E END ST.HY.NO IS-01-18 24-713 E END ST.HY.NO IS-01-18 24-713 W END LESS 18 A 0005.81A USE CODE 610 IZO 00 IZO	
SOUTH PEINT, OHO         0013.92A         USE CODE 610           120         00         120           ILLETIE, ROBERT         15-01-18 24-713 E END ST.HY.NC         1041.4           INCCTURVILLE, OHD         003.00.81A         USE CODE 610           120         00         120           IANN, RALPF. C.         15-01-18 24-713 W END LESS .18           1.1 BOX 549         5003.000           RCCTURVILLE, OHL         003.00.4           REEL-10 18-003-0300.000         00           000         00           009-38 TANSF TO         15-01-18 24-713 W END LESS .18           ANN, RALPF. C.         15-01-18 24-713 W END LESS .18           ADD -03-0300.000         00           0003.000         REE USE CODE 501           RECEL-10 18-003-0300.000         00           0003.000         REE USE CODE 501           RECEL-10 18-003-0300.000         00           0003.000         REE USE CODE 501           RECEL-10 18-003-0300.000         00           480         00           480         00           480         00           480         00           480         00           012/20/89         INTERESTRATE	
120     00     120     120     120     120       ILLETIE, ROBERT     15-01-18 24-713 E END ST.HY.NO.     104LA     005.81A     USE CODE 610       ROCTORVILLE, OHIO     120     00     120     120     120       RANN, RALPF C.     1.1     15-01-18 24-713 H END LESS .18       A 0003.000     00     00     00     00     00     00       SHORTORVILLE, OH. 45669-000     0.000 WALTER, KENNETH     15-01-18 24-713 H END LESS .18     16-01-18 24-713 H END LESS .18       A 0003.000     RES USE CODE 501     0003.000 R ES USE CODE 501     16-01-18 24-713 H END LESS .18     16-01-18 24-713 H END LESS .18       A 11 BOX 549     15-01-18 24-713 H END LESS .18     16-01-18 24-713 H END LESS .18     16-01-18 24-713 H END LESS .18       A 0003.000     WALTER, KENNETH     15-01-18 24-713 H END LESS .18     16-01-18 24-713 H END LESS .18       A 0003.000     HALTER, KENNETH     15-01-18 24-713 H END LESS .18     16-01-18 24-713 H END LESS .18       A 0003.000     HE     EGNERAL TAX LIST AND DUPLICAL OF REAL AND PUBLIC UTILITY PROPERTY     TAX YEAR 1       TAX REAT     LANRENCE     GENERAL TAX LIST AND DUPLICAL OF REAL AND PUBLIC UTILITY PROPERTY     TAX YEAR 1       TAX REAT     LANRENCE     ELANERINEE     GENERICO	
NT. 1       1       104LA       0005.81A       USE CODE 610         RC0CTCRVILLE, 0H10       120       001.81A       USE CODE 610         120       00       120       120         MANN, RALPH C.       15-01-18 24-713 H END LESS .18       0003.00A       RES USE CODE 501         RCCEL-10 18-003-0300.000       00       00       00       00         y=09-38 TRASE T0       18-003-0300.000       ALTER, KENNETH       15-01-18 24-713 W END LESS .18       0003.00A       RES USE CODE 501         ALTER, KENNETH       15-01-18 24-713 W END LESS .18       0003.00A       RES USE CODE 501         RRCEL-10 18-003-0300.000       480       0034.00A       RES USE CODE 501         RRCEL-10 18-003-0300.000       480       000       480       000       16         YAT RATION 04.0546       LAWRENCE       GENERAL TAX LIST AND DUPLICA OF REAL AND PUBLIC UTILITY PROPERTY       TAX YEAR 1         VART RED FACIOR 04.0546       LAWRENCE       GENERAL TAX LIST AND DUPLICA OF REAL AND PUBLIC UTILITY PROPERTY	
PROCTOR VILLE, OHD       0005.81A       USE CODE 610         120       00       120         120       00       120         VANN, RALPH C.       15-01-18 24-713 W END LESS .18         1 BCX 549       0003.000         wann, RALPH C.       0003.000         1 BCX 549       0003.000         wanne RECEL-10 18-003-0300.000       00         000       00         000       00         000       00         000       00         0003.000       WALTER, KENNETH         15-01-18 24-713 W END LESS .18         ALTER, KENNETH         16-01-18 24-713 W END LESS .18         ALTER, KENNETH         18-003-0300.000         480       00         480       00         480       00         480       00         480       00         480       00         480       00         480       00         480       00         480       00         18-001-0546       LAWRENCE         COUNTY REAL ESTATE TAXES AND SPECIAL ASSESSMENTS       01/20/89         TAX YEAR 1       INTERESTATE TAXES AND SPEC	
120       00       120         MANN, RALPH C.       15-01-18 24-713 W END LESS .18         ANN, RALPH C.       0003.00A         RECEL-10 18-003-0300.000       00         00       00         00       00         00       00         00       00         0003.000       00         000       00         00       00         00       00         0003.000       WALTER, KENNETH         ALTER, KENNETH       15-01-18 24-713 W END LESS .18         0003.00A       RES USE CODE 501         ARCEL-10 18-003-0300.000       480         480       00         480       00         480       00         480       00         480       00         480       00         480       00         480       00         480       00         480       00         480       00         480       00         480       00         480       00         480       00         480       00         480       00	
MANN, RALPP C.       15-01-18 24-713 H END LESS .18         A       A         PROCTORVILLE, OH. 45669-000       0003.00A         RES USE CODE 501         ARCEL-1D 18-003-0300.000       00         00       00         00       00         0003.00A       RES USE CODE 501         ALTER, KENNETH       15-01-18 24-713 H END LESS .18         A 0003.00A       RES USE CODE 501         ARCEL-1D 18-003-0300.000       0003.00A         480       0003.00A         490       004 480         490       004 480         490       004 480         490       004 480         490       004 480         490       004 480         490       004 480         490       004 480         490       004 480         490       004 480         18-ROME THP-FAIRLAND DUPLICA OF REAL AND PUBLIC UTILITY PROPERTY       TAX YEAR 1         1720/89       TAX PATE	
3: 1 80X 549       A       0003.00A       RES USE CODE 501         ARCEL-ID 18-003-0300.000       00       00       00       00         ALTER, KENNETH       15-01-18 24-713 W END LESS .18       15-01-18 24-713 W END LESS .18       15-01-18 24-713 W END LESS .18         ALTER, KENNETH       15-01-18 24-713 W END LESS .18       0003.00A       RES USE CODE 501         ALTER, KENNETH       15-01-18 24-713 W END LESS .18       0003.00A       RES USE CODE 501         ARCEL-ID 18-003-0300.000       480       000 480       000       480         VAR RAT WARK       15-01-18 24-713 W END LESS .18       000 480       000       1000         ARCEL-ID 18-003-0300.000       480       000 480       000       1000       1000         VAR RAT WARK       15-01-18 24-713 W END LESS .18       000 480       000       1000       1000         ARCEL-ID 18-003-0300.000       480       000 480       000       1000       1000       1000         TAX RAT WARK       18-003-0300.000       GENERAL TAX LIST AND DUPLICA OF REAL AND PUBLIC UTILITY PROPERTY       TAX YEAR 1         WARK RED FACTOR 04.0546       LAWRENCE       GENERAL TAX LIST AND DUPLICA OF REAL AND SPECIAL ASSESSMENTS       01/20/89       TAX YEAR 1         WARK RED FACTOR 05.25388       LAWRENCE       GENERAL TA	
00       00 <td< td=""><td></td></td<>	
ALTER, KENNETH       15-01-18 24-713 KEND LESS .18         ALTER, KENNETH       15-01-18 24-713 KEND LESS .18         AUTER, KENNETH       0003.00A RES USE CODE 501         AUTER, KENNETH       430 00 480         AUTER, KENNETH       430 00 480         AUTER, KENNETH       6003.00A RES USE CODE 501         AUTER, KENNETH       430 00 480         AUTER, KENNETH       6003.00A RES USE CODE 501         AUTER, KENNETH       6000.00A RES USE CODE 501         AUTER, KENNETH       6000.00A RES USE CODE 501         AUTER, KENNETH       6000.00A RES USE CODE 501         AUTER, KENNETH, COUTER, KENNETH, COUTER, KENNETH, COUTER, KENNETH, COUTE	
I. 1       BCX 549       A       0003.00A       RES USE CODE 501         RRCEL-ID 18-003-0300.000       480       480       00       480         TAX RAT       GENERAL TAX LIST AND DUPLICA       FREAL AND PUBLIC UTILITY PROPERTY       TAX YEAR 1         TAX RAT       COUNTY REAL ESTATE TAXES AND SPECIAL ASSESSMENTS       01/20/89       TAX YEAR 1         OWNER'S NAME       DESCRIPTION       CALEGO AUGOSO       DESCRIPTION	
ARCEL-ID 18-003-0300.000       480 <td< td=""><td></td></td<>	
TAX RAT     AR RED FACTOR 04.0546     LAWRENCE     GENERAL TAX LIST AND DUPLICA OF REAL AND PUBLIC UTILITY PROPERTY     TAX YEAR 1       AR RED FACTOR 05.2538     LAWRENCE     GENERAL TAX LIST AND DUPLICA OF REAL AND PUBLIC UTILITY PROPERTY     TAX YEAR 1       INTEREST RATE     DESCRIPTION     DESCRIPTION     DESCRIPTION     DESCRIPTION	
A/R RED FACTOR 04.0546 OTH RED FACTOR 05.2538 LAWRENCE TAX DISTRICT 18-ROME TWP-FAIR LAND S.D. INTEREST RATE PAGE NO 2 OWNER'S NAME DESCRIPTION TAKES OWNERD DECEMBER DENALTY JUNE DENALTY TOTAL	
A/R RED FACTOR 04.0546 OTH RED FACTOR 05.2538 LAWRENCE TAX DISTRICT 18-ROME TWP-FAIRLAND S.D. DECEMBER DECLAL ASSESSMENTS 01/20/89 PAGE NO 2	
A/R RED FACTOR 04.0546 OTH RED FACTOR 05.2538 LAWRENCE TAX DISTRICT 18-ROME TWP-FAIRLAND S.D. DECEMBER DECLAL ASSESSMENTS 01/20/89 PAGE NO 2	
A/R RED FACTOR 04.0546 OTH RED FACTOR 05.2538 LAWRENCE TAX DISTRICT 18-ROME TWP-FAIRLAND S.D. DECEMBER DECLAL ASSESSMENTS 01/20/89 PAGE NO 2	
A/R RED FACTOR 04.0546 OTH RED FACTOR 05.2538 LAWRENCE TAX DISTRICT 18-ROME TWP-FAIR LAND S.D. INTEREST RATE PAGE NO 2 OWNER'S NAME DESCRIPTION TAKES OWNERD DECEMBER DENALTY JUNE DENALTY TOTAL	
A/R RED FACTOR 04.0546 OTH RED FACTOR 05.2538 LAWRENCE TAX DISTRICT 18-ROME TWP-FAIRLAND S.D. DECEMBER DECLAL ASSESSMENTS 01/20/89 PAGE NO 2	
A/R RED FACTOR 04.0546 OTH RED FACTOR 05.2538 LAWRENCE TAX DISTRICT 18-ROME TWP-FAIRLAND S.D. INTEREST RATE OWNER'S NAME DESCRIPTION TAKES OWNERS DECEMBER DEMALTY JUNE DEMALTY TOTAL	88
OWNER'S NAME DESCRIPTION TAKES OULDOED DECEMBER DEMALTY JUNE DENALTY TOTAL	-
TAXES CHARGED TAXES PENALIT DELINOUENT	C.D. MEMO
MAILING ADDRESS LAND IMPROVEMENTS TOTAL VALUE TAXES TAXES DELINCOLIN	
5-09-88 TRNSF FROM 18-003-0300.000 SWANN, RALPH C.	
	••••
ENKINS, JESS & MARY MAXINE 15-01-18 24-713 PT W END RT.2 BOX 79 0018.00A AGR USE CODE 100 AUX	
PROCTORVILLE, DHIO 45669-0000 AUV ARCEL-ID 18-003-0400.000 440 00 440	

L

PROCTORVILLE, OHIO PARCEL-ID 18-003-0500.000	4,000	160	4,160		
				•••••••••••••••••••••••••••••••••••••••	
ALTERS, DOROTHY	15-01-18 24-71 0025.00A	AGR USE	CODE 100		
PROCTORVILLE, OHIO 45669 PARCEL-ID 18-003-0600.000	AUV	00	610		
JEFFERS, MELVIN RT. 1 BOX 547A	15-01-18 24-71 0001.21A	3 PI LESS	1.60A		
PROCTORVILLE, OHIO PARCEL-ID 18-003-0700.000	1,610 HOMESITE VALU 1,610	JE LISTED	5.100		
BURCHAM, FRANKLIN D & CAROL RT. 1 BOX 548 PROCTORVILLE, OHIO 45669-000	15-01-18 24-71 0001.74A	RES USE	CODE 511	CAROL BURCHAM	
PARCEL-ID 18-003-0800.000	HOMESITE VALU	JE LISTED	BELOW		
	15-01-18 24-71	3 PT.	• • • • • • • • • • • •	Cept Terminate life AFF	
BURCHAM, FRANK & CAROL R. 1	0000.50A	RES USE	CODE 511	CAROL Burcham CAROL Burcham	
	15-01-18 24-7	13 PT.			
SWANN, FLUSSIL	0001.10A	RES USE	CODE 511		
PROCIDENVILLE, OHIO 45669-000 PARCEL-ID 18-003-1000.000	HOMESITE VALL	IE LISTED	10,980 BELOW 10,980		
THE PARTY AND MAYINE	15 01 26 713	END	• • • • • • • • • • • • •	13.010 (19.00.001)	
JENKINS, JESSIE & MARY MAXINE	0020.00A	AGR USE	CODE 100	Too Scheda	
PROCTORVILLE, OHIO 45669-000 PARCEL-ID 18-003-1200.000	0 AUV 490	00	490	13.04 (1200.001) 100 Julian M& Janice & Aldridg WD	
	15-01-26 711	712 W END	••••••		
JACK, ALICE JUSTINE	0027.40A	AGR USE	CODE 100		
PARCEL-ID 18-003-1300.000	670	00	670		
WALTERS, DOROTHY	15-01-24 710,	711,712 PT			
WALLENST BURGTH					
	CALL CONTRACT				

		LAWRENCE TAX DISTRICT	18-ROME TWP-FAIRLAND S	ID DUPLICATE OF REAL	AND PUBLIC UTILITY		TAX YEAR 1988 REST RATE PAGE NO 2468
	OWNER'S NAME MAILING ADDRESS	LAND	DESCRIPTION IMPROVEMENTS TOTAL VALUE	TAXES CHARGED	DECEMBER TAXES PENALTY	JUNE TAXES PENALTY	TOTAL C.D. DELINQUENT DATE MEMO
	C/O REECE WALTERS P.O. BOX 734 PROCTORVILLE, OHIO 45669 PARCEL-ID 18-003-1400.000	0046.88A AUV 1,150	AGR USE CODE 100 00 1,150				
	CASELLA, SAMMY W. & MARIAN DIA NNE RT. 3 BOX 530	15-01-24 71 0030.28A AUV	1,712 PT. AGR USE CODE 100	•••••••••••••••••••••••••••••••••••••••	••••••	••••••	
1	PROCTORVILLE, OHIO 45669-000 PARCEL-ID 18-003-1500.000	0 1,090	00 1,090				
	FULLER, CHARLES H. & RUBY M. RT. 1 PROCTORVILLE, OHIO	15-01-24 71 0021.00A	O W END AGR USE CODE 100			•••••••••••••••••••••••••••••••••••••••	
		3,230					
	RT. 4 BCX 30 PROCTORVILLE, CHIO PARCEL-ID 18-003-1800.000	0018.98A 20,670 HDMESITE V	AGR USE CODE 101 3,500 24,170 ALUE LISTED BELOW				
	P. C. BOX 783 PROCTORVILLE, OHIO	15-01-21 C 0002.29A	RES USE CODE 511		••••••	••••••	
	PARCEL-ID 18-004-0200.000	8,850	15,560 24,420 ALUE LISTED BELOW 15,560 24,410				
-	CORNELL, BEVERLY SUSAN	15-01-21 C N.E. PT	PT RES USE CODE 500				
	BOND, KENNETH DALE & CARRIE J.				•••••••••••••••••••••••••••••••••••••••		
	022 C/O TRANSAMERICA REAL ESTATE TAX SERVICE 6600 BUSCH BLVD, SUITE 221 COLUMBUS. CHIO 43229 PARCEL-ID 18-004-0202.000	1,650	RES USE CODE         511           14,700         16,350           ALUE LISTED BELOW         16,350           14,700         16,350	terres disco			
	SWAIN, JIMMIE C. & PATRICIA A. RT. 4 BOX 3 PROCTORVILLE, OHIO 45669-000 PARCEL-ID 18-004-0300.000	0000.35A 1,970	RES USE CODE 510 9,560 11,530		•••••••••••••••••••••••••••••••••••••••		
	EDMONDS, JOSEPH M.	1,970					·····
	1329 BRCCKTON LN. CHARLOTTE, NC. 28211-000 PARCEL-ID 18-004-0400.000	LESS 0.25 0000.56A	AC.				
	EDMONDS, JCSEPH M. 1329 BROCKTON LN.	15-01-21 C	PT SW PT RES USE CODE 511		•••••••	•••••••••••••••••••••••••••••••••••••••	••••••
1				•			
		LAWRENCE TAX DISTRICT		ND DUPLICA OF REAL			TAX YEAR 1988 EREST RATE PAGE NO 2469
	OWNER'S NAME MAILING ADDRESS	LAND	DESCRIPTION IMPROVEMENTS TOTAL VALUE	TAXES CHARGED	DECEMBER TAXES PENALT	Y JUNE TAXES PENALTY	TOTAL C.D. MEMO
	CHARLOTTE, NC. 28211-000 PARCEL-ID 18-004-0401.000	00 1,130	13,100 14,230				
	09-19-88 219.10 HOWSER , MARGARET RI. 4 BOX 10 PROCTORVILLE, OHIO 45669 PARCEL-ID 18-004-0500.000	15-01-21 C 0001.67A 3,340 HOMESITE	PT. RES USE CODE 511 11,670 15,010 (ALUE LISTED BELOW		•••		
		3,340	11,670 15,010			•••••••	•••••

ARSHNER, WILLIAM L. & PEGGY Y	15-01-21 C PT. 0000.09A RES USE CODE	501			
220 WILGUS ST. PROCTORVILLE, DHIO 45669 ARCEL-ID 18-004-0600.000				 	
RT. 4 BOX 24	15-01-21 C N PT (SEE 1982 DU ICATE) 0.52AC. RES USE CODE	FL			
PROCTORVILLE, OHIO 45669 ARCEL-ID 18-004-0700.000	1,850 11,740 13 HOMESITE VALUE LISTED BELOW 1,850 11,740 13	, 590 , 590			
	15-1-21 C PT LESS 1.64A BAL= .93A	0			
PROCTORVILLE, OHIO 45669 ARCEL-ID 18-004-0800.000	COM USE CODE 3,420 8,930 12				
	HOMESITE VALUE LISTED BELOW	1330	A CONTRACTOR OF THE OWNER		
1-06-88 SPLIT FROM 18-004-08				 	
AYTER, ESTELLE D. RT 4 BOX 28 A PROCTORVILLE, OHIO 45669 ARCEL-ID 18-004-0800.000	15-01-21 C PT. 0002.57A COM USE CODE	499			
PROCTORVILLE, 0H10 45669 PARCEL-ID 18-004-0800.000	00 00	00	-		
01-06-88 SPLIT TO 18-004-08 01-06-88 SPLIT TO 18-004-08	00.001 SCHENKY MALIN LU -			 	
CHENK, RALPH E. & MABEL RT. 4 BOX 20	T				
PROCTORVILLE, OHIO 45669 PARCEL-ID 18-004-0800.001	COM USE CODE 6,030 7,560 13	The second s			
01-06-88 SPLIT FROM 18-004-08					
YATES, NORMA JUNE 42646 SOMERSET DR.		500	••••••		
CANTON, MI. 48187 PARCEL-ID 18-004-1000.000	3,020 00 3	,020			
SPURLOCK, JAMES LEE 3026 WALLACE CIRCLE	-00-00 2 LE MAE SUBDIVISIO 0000.00A RES USE CODE	500			
			1.400.0		
				11	

OTH RED FACTOR 05-2538 T. OWNER'S NAME MAILING ADDRESS	TAX DISTRICT 18-ROME TWP-FAIRLAND DESCRIPTION LAND IMPROVEMENTS TOTAL VALUE	AL ESTATE TAXES AND SPECIAL ASSESSME S.D. TAXES CHARGED DECEMBER PENA	INTS 01/20/89	PAGE NO 2470 TOTAL C.D. DELINQUENT DATE MEMO
HUNTINGTON, W. VA. 25705 ARCEL-ID 18-004-1100.000	970 00 970			DELINQUENT DATE MEMO
PURLOCK, JAMES LEE 3026 WALLACE CIRCLE HUNTINGTON, W.VA. 25705	-00-00 3 LE MAE SUBDIVISION 0000.00A RES USE CODE 500			
PURLOCK, JAMES LEE 3026 WALLACE CIRCLE	1,410 00 1,410 -00-00 4 LE MAE SUBDIVISION 0000.00A RES USE CODE 500			
HUNTINGTON, W.VA. 25705 ARCEL-ID 18-004-1300.000 PURLOCK, JAMES LEE	1,450 00 1,450			
3026 WALLACE CIRCLE HUNTINGTON W.VA. 25705 ARCEL-ID 18-004-1400.000	0000.00A RES USE CODE 500 1,490 00 1,490			
YRICK, CLYDE O. & JUANITA RT. 4 BOX 616 PROCTORVILLE, OHIO ARCEL-ID 18-004-1500.000	-00-00 6 LE MAE SUBDIVISION 0000.00A RES USE CODE 511 1,090 16,280 17,370 HOMESITE VALUE LISTED BELOW			
YRICK, CLYDE O. & JUANITA RT. 4 BOX 616 PROCTORVILLE, OHIO	-00-00 7 LE MAE SUBDIVISION 0000.00A RES USE CODE 510			
ARCEL-ID 18-004-1600.000 PURLCCK, JACK D.	1,370 00 1,370			
BARBOURSVILLE, W. VA ARCEL-ID 18-004-1700.000	0000.00A RES USE CODE 500 1,450 00 1,450			
PURLOCK, JACK D. 46 SETZER DR. BARBOURSVILLE, W. VA ARCEL-ID 18-004-1800.000	-00-00 9 LE MAE SUBDIVISION 0000.00A RES USE CODE 500 1,250 00 1,250			
PURLCCK, JACK D. 46 SETZER DR. BARBOURSVILLE, W. VA ARCEL-ID 18-005-0100.000	-00-00 10 LE MAE SUBDIVISICN 0000.00A RES USE CODE 500 1,090 00 1,090			
PURLECK, JACK D. 46 SETZER DR. BARBOURSVILLE, W.VA 25504-000				
PURLECK, JACK D. 46 SETZER DR.	1,370 00 1,370 -00-00 12 LE MAE SUBDIVISION 0000.00A RES USE CODE 500			
BARBOURSVILLE, W.VA 25504-000	0			
TAX RAT A/R RED FACTOR 04.0546 OTH RED FACTOR 05.2538		AND DUPLICA OF REAL AND PUBLIC UTILI		TAX YEAR 1988 TEREST RATE PAGE NO 2471
A/B BED FACTOR 04.0546	LAWRENCE COUNTY RE	AND DUPLICA OF REAL AND PUBLIC UTILI EAL ESTATE TAXES AND SPECIAL ASSESSME S.D.	ENTS 01/20/89	TEREST RATE
A/R RED FACTOR 04.0546 OTH RED FACTOR 05.2538 OWNER'S NAME MAILING ADDRESS PARCEL-ID 18-005-0300.000	LAWRENCE TAX DISTRICT 18-ROME TWP-FAIRLAND DESCRIPTION LAND IMPROVEMENTS TOTAL VALUE 1,370 00 1,370	AND DUPLICA OF REAL AND PUBLIC UTILI EAL ESTATE TAXES AND SPECIAL ASSESSME S.D. TAXES CHARGED DECEMBER PEN	ENTS 01/20/89	PAGE NO 2471
A/R RED FACTOR 04.0546 OTH RED FACTOR 05.2538 OWNER'S NAME MAILING ADDRESS PARCEL-ID 18-005-0300.000 SPURLCCK, JACK D.	LAWRENCE TAX DISTRICT 18-ROME TWP-FAIRLAND DESCRIPTION LAND IMPROVEMENTS TOTAL VALUE 1,370 00 1,370	AND DUPLICA OF REAL AND PUBLIC UTILI EAL ESTATE TAXES AND SPECIAL ASSESSME S.D. TAXES CHARGED DECEMBER PEN.	ENTS 01/20/89	PAGE NO 2471
A/R RED FACTOR 04.0546 OTH RED FACTOR 05.2538 OWNER'S NAME MAILING ADDRESS PARCEL-ID 18-005-0300.000 SPURLCCK, JACK D. 43 SETZER DR. BARBOURSVILLE, W. VA PARCEL-ID 18-005-0400.000 SPURLCCK, JACK D. 46 SETZER DR. BARBOURSVILLE, W. VA	LAWRENCE TAX DISTRICT         COUNTY RE 18-ROME         COUNTY RE TWP-FAIRLAND           DESCRIPTION         DESCRIPTION           LAND         IMPROVEMENTS         TOTAL VALUE           1,370         00         1,370           -00-00         13         LE         MAE           0000.00A         RES         USE         CODE           1,370         00         1,370           -00-00         14         LE         MAE         SUBDIVISION           -00-00         14         LE         MAE         SUBDIVISION           -00-00         14         LE         MAE         SUBDIVISION           0000.00A         RES         USE         CODE         500	AND DUPLICA OF REAL AND PUBLIC UTILI EAL ESTATE TAXES AND SPECIAL ASSESSME S.D. TAXES CHARGED DECEMBER PEN	ENTS 01/20/89	PAGE NO 2471
A/R RED FACTOR 04.0546 OTH RED FACTOR 05.2538 OWNER'S NAME MAILING ADDRESS PARCEL-ID 18-005-0300.000 SPURLCCK, JACK D. 43 SETZER DR. BARBOURSVILLE, W. VA PARCEL-ID 18-005-0400.000 SPURLCCK, JACK D. 46 SETZER DR. BARBOURSVILLE, W. VA PARCEL-ID 18-005-0500.000 SPURLCCK, JAMES LEE 3026 WALLACE CIRCLE	LAWRENCE TAX DISTRICT         COUNTY RE 18-ROME TWP-FAIRLAND           DESCRIPTION         DESCRIPTION           LAND         IMPROVEMENTS         TOTAL VALUE           1,370         00         1,370           -00-00         13         LE         MAE           0000.00A         RES         USE CCDE         500           1,370         00         1,370         1,370           -00-00         14         LE         MAE         SUBDIVISION           0000.00A         RES         USE CCDE         500           1,370         00         1,370         1,370           -00-00         14         LE         MAE         SUBDIVISION           0000.00A         RES         USE CODE         500           1,250         00         1,250         1,250	AND DUPLICA OF REAL AND PUBLIC UTILI EAL ESTATE TAXES AND SPECIAL ASSESSME S.D. TAXES CHARGED DECEMBER PEN	ENTS 01/20/89	PAGE NO 2471
A/R RED FACTOR 04.0546 OTH RED FACTOR 05.2538 OWNER'S NAME MAILING ADDRESS PARCEL-ID 18-005-0300.000 SPURLOCK, JACK D. 43 SETZER DR. BARBOURSVILLE, W. VA PARCEL-ID 18-005-0400.000 SPURLOCK, JACK D. 46 SETZER DR. BARBOURSVILLE, W. VA PARCEL-ID 18-005-0500.000 SPURLOCK, JAMES LEE 3026 WALLACE CIRCLE HUNTINGTON, W.VA. 25705 PARCEL-ID 18-005-0600.000	LAWRENCE TAX DISTRICT         COUNTY RE 18-ROME TWP-FAIRLAND           DESCRIPTION         DESCRIPTION           LAND         IMPROVEMENTS         TOTAL VALUE           1,370         00         1,370           -00-00         13         LE         MAE           0000.00A         RES         USE         CODE           1,370         00         1,370           -00-00         14         LE         MAE         SUBDIVISION           0000.00A         RES         USE         CODE         500           1,250         00         1,250         1,250         00         1,250           -00-00         15         LE         MAE         SUBDIVISION         0000.00A         RES         USE         CODE         500           1,250         00         1,250         2,250         2,250         2,250         1,250         00         2,250         1,250	AND DUPLICA OF REAL AND PUBLIC UTILI EAL ESTATE TAXES AND SPECIAL ASSESSME S.D. TAXES CHARGED DECEMBER TAXES PEN	ENTS 01/20/89	PAGE NO 2471
A/R RED FACTOR 04.0546 OTH RED FACTOR 05.2538 OWNER'S NAME MAILING ADDRESS PARCEL-ID 18-005-0300.000 SPURLCCK, JACK D. 43 SETZER DR. BARBOURSVILLE, W. VA PARCEL-ID 18-005-0400.000 SPURLCCK, JACK D. 46 SETZER DR. BARBOURSVILLE, W. VA PARCEL-ID 18-005-0500.000 SPURLCCK, JAMES LEE 3026 WALLACE CIRCLE HUNTINGTON, W.VA. 25705 PARCEL-ID 18-005-0600.000 SPURLOCK, RUTH LOUISE 46 SELTZER DR. BARBOURSVILLE, W. V 00025-000 PARCEL-ID 18-005-0700.000	LAWRENCE TAX DISTRICT         COUNTY RE 18-ROME TWP-FAIRLAND           DESCRIPTION           LAND         IMPROVEMENTS         TOTAL VALUE           1,370         00         1,370           -00-00         13 LE MAE SUBDIVISION 0000.00A         RES USE CODE 500           1,370         00         1,370           -00-00         14 LE MAE SUBDIVISION 0000.00A         RES USE CODE 500           1,250         00         1,250           -00-00         15 LE MAE SUBDIVISION 0000.00A         RES USE CODE 500           2,250         00         2,250           -00-00 A LE MAE SUBDIVISION 0000.00A         RES USE CODE 500           1,610         00         1,610	AND DUPLICA OF REAL AND PUBLIC UTILI EAL ESTATE TAXES AND SPECIAL ASSESSME S.D. TAXES CHARGED DECEMBER PEN	ENTS 01/20/89	PAGE NO 2471
A/R RED FACTOR 04.0546 OTH RED FACTOR 05.2538 OWNER'S NAME MAILING ADDRESS PARCEL-ID 18-005-0300.000 SPURLCCK, JACK D. 43 SETZER DR. BARBOURSVILLE, W. VA PARCEL-ID 18-005-0400.000 SPURLCCK, JACK D. 46 SETZER DR. BARBOURSVILLE, W. VA PARCEL-ID 18-005-0500.000 SPURLCCK, JAMES LEE 3026 WALLACE CIRCLE HUNTINGTON, W.VA. 25705 PARCEL-ID 18-005-0600.000 SPURLOCK, RUTH LOUISE 46 SELTZER DR. BARBOURSVILLE, W. V 00025-000 PARCEL-ID 18-005-0700.000 SPURLCCK, RUTH LOUISE 46 SELTZER DR. BARBOURSVILLE, W. V 00025-000 PARCEL-ID 18-005-0700.000	LAWRENCE TAX DISTRICT         COUNTY RE 18-ROME TWP-FAIRLAND           DESCRIPTION           LAND         IMPROVEMENTS         TOTAL VALUE           1,370         00         1,370           -00-00         13 LE         MAE         SUBDIVISION           0000.00A         RES         USE CODE         500           1,370         00         1,370           -00-00         14 LE         MAE         SUBDIVISION           0000.00A         RES         USE CODE         500           1,250         00         1,250         1,250           -00-00         15 LE         MAE         SUBDIVISION           0000.00A         RES         USE CODE         500           1,250         00         2,250         2,250           -00-00         15 LE         MAE         SUBDIVISION           0000.00A         RES         USE CODE         500           2,250         00         2,250         00         1,610           -00-00         A         LE         MAE         SUBDIVISION           0000.00A         RES         USE         CODE         500           1,610         00         1,610 <td< td=""><td>AND DUPLICA OF REAL AND PUBLIC UTILI EAL ESTATE TAXES AND SPECIAL ASSESSME S.D. TAXES CHARGED DECEMBER TAXES (CHARGED ) (COMPARING (COMPARING)) (COMPARING) (COMP</td><td>ENTS 01/20/89</td><td>PAGE NO 2471</td></td<>	AND DUPLICA OF REAL AND PUBLIC UTILI EAL ESTATE TAXES AND SPECIAL ASSESSME S.D. TAXES CHARGED DECEMBER TAXES (CHARGED ) (COMPARING (COMPARING)) (COMPARING) (COMP	ENTS 01/20/89	PAGE NO 2471
A/R RED FACTOR 04.0546 OTH RED FACTOR 05.2538 OWNER'S NAME MAILING ADDRESS PARCEL-ID 18-005-0300.000 SPURLCCK, JACK D. 43 SETZER DR. BARBOURSVILLE, W. VA PARCEL-ID 18-005-0400.000 SPURLCCK, JACK D. 46 SETZER DR. BARBOURSVILLE, W. VA PARCEL-ID 18-005-0500.000 SPURLCCK, JAMES LEE 3026 WALLACE CIRCLE HUNTINGTON, W.VA. 25705 PARCEL-ID 18-005-0600.000 SPURLCCK, RUTH LOUISE 46 SELTZER DR. BARBOURSVILLE, W. V 00025-000 PARCEL-ID 18-005-0700.000	LAWRENCE TAX DISTRICT         COUNTY RE 18-ROME TWP-FAIRLAND           DESCRIPTION           LAND         IMPROVEMENTS         TOTAL VALUE           1,370         00         1,370           -00-00         13         LE         MAE           0000.00A         RES         USE         CODE           1,370         00         1,370           -00-00         14         LE         MAE         SUBDIVISION           0000.00A         RES         USE         CODE         500           1,370         00         1,370         00         1,370           -00-00         14         LE         MAE         SUBDIVISION         0000.00A           -00-00         14         LE         MAE         SUBDIVISION         0000.00A           0000.00A         RES         USE         CODE         500           2,250         00         2,250         02         2,250           -00-00         15         LE         MAE         SUBDIVISION           0000.00A         RES         USE         CODE         500           1,610         00         1,610         0         1,610           -00-00	AND DUPLICA OF REAL AND PUBLIC UTILITEAL ESTATE TAXES AND SPECIAL ASSESSME S.D. TAXES CHARGED DECEMBER PENA 	ENTS 01/20/89	PAGE NO 2471
A/R RED FACTOR 04.0546 OTH RED FACTOR 05.2538 OWNER'S NAME MAILING ADDRESS PARCEL-ID 18-005-0300.000 SPURLCCK, JACK D. 43 SETZER DR. BARBOURSVILLE, W. VA PARCEL-ID 18-005-0400.000 SPURLCCK, JACK D. 46 SETZER DR. BARBOURSVILLE, W. VA PARCEL-ID 18-005-0500.000 SPURLCCK, JAMES LEE 3026 WALLACE CIRCLE HUNTINGTON, W.VA. 25705 PARCEL-ID 18-005-0600.000 SPURLOCK, RUTH LOUISE 46 SELTZER DR. BARBOURSVILLE, W. V 00025-000 PARCEL-ID 18-005-0700.000 SPURLCCK, RUTH LOUISE 46 SELTZER DR. BARBOURSVILLE, W. V 00025-000 PARCEL-ID 18-005-0800.000 SPURLCCK, RUTH LOUISE 46 SELTZER DR. BARBOURSVILLE, W. V 00025-000 PARCEL-ID 18-005-0800.000	LAWRENCE TAX DISTRICT         COUNTY RE 18-ROME TWP-FAIRLAND           DESCRIPTION           LAND         IMPROVEMENTS         TOTAL VALUE           1,370         00         1,370           -00-00         13 LE         MAE         SUBDIVISION           0000.00A         RES         USE CODE         500           1,370         00         1,370           -00-00         14 LE         MAE         SUBDIVISION           0000.00A         RES         USE CODE         500           1,250         00         1,250         1,250           -00-00         15 LE         MAE         SUBDIVISION           0000.00A         RES         USE CODE         500           1,250         00         2,250         02,250           -00-00         15 LE         MAE         SUBDIVISION           0000.00A         RES         USE CODE         500           2,250         00         2,250         00         1,610           -00-00         A         LE         MAE         SUBDIVISION           0000.00A         RES         USE         CODE         500           000         1,610         00	AND DUPLICA OF REAL AND PUBLIC UTILITE EAL ESTATE TAXES AND SPECIAL ASSESSME S.D. TAXES CHARGED DECEMBER PEN TAXES (CHARGED OF CAMERARY PEN) COMPARING COMPARING CO		PAGE NO 2471
A/R RED FACTOR 04.0546 OTH RED FACTOR 05.2538 WARCEL-ID 18-005-0300.000 SPURLCCK, JACK D. 43 SETZER DR. BARBOURSVILLE, W. VA PARCEL-ID 18-005-0400.000 SPURLCCK, JACK D. 46 SETZER DR. BARBOURSVILLE, W. VA PARCEL-ID 18-005-0500.000 SPURLCCK, JAMES LEE 3026 WALLACE CIRCLE HUNTINGTON, W.VA. 25705 PARCEL-ID 18-005-0600.000 SPURLOCK, RUTH LOUISE 46 SELTZER DR. BARBOURSVILLE, W. V 00025-000 PARCEL-ID 18-005-0700.000 SPURLCCK, RUTH LOUISE 46 SELTZER DR. BARBOURSVILLE, W. V 00025-000 PARCEL-ID 18-005-0800.000 SPURLCCK, RUTH LOUISE 46 SELTZER DR. BARBOURSVILLE, W. V 00025-000 PARCEL-ID 18-005-0800.000 SPURLCCK, RUTH LOUISE 46 SELTZER DR. BARBOURSVILLE, W. V 00025-000 PARCEL-ID 18-005-0800.000 SPURLCCK, RUTH LOUISE 46 SELTZER DR. BARBOURSVILLE, W. V 00025-000 PARCEL-ID 18-005-1000.000	LAWRENCE TAX DISTRICT         18-ROME         TWP-FAIRLAND           DESCRIPTION           LAND         IMPROVEMENTS         TOTAL VALUE           1,370         00         1,370           -00-00         13         LE         MAE           0000.00A         RES         USE         CODE           -00-00         14         LE         MAE         SUBDIVISION           0000.00A         RES         USE         CODE         500           1,370         00         1,370	AND DUPLICA OF REAL AND PUBLIC UTILI EAL ESTATE TAXES AND SPECIAL ASSESSME S.D. TAXES CHARGED DECEMBER PEN TAXES CHARGED AND PUBLIC UTILI TAXES CHARGED AND		PAGE NO 2471
A/R RED FACTOR 04.0546 OTH RED FACTOR 05.2538 WAILING ADDRESS PARCEL-ID 18-005-0300.000 SPURLCCK, JACK D. 43 SETZER DR. BARBOURSVILLE, W. VA PARCEL-ID 18-005-0400.000 SPURLCCK, JACK D. 46 SETZER DR. BARBOURSVILLE, W. VA PARCEL-ID 18-005-0500.000 SPURLCCK, JAMES LEE 3026 WALLACE CIRCLE HUNTINGTON, W.VA. 25705 PARCEL-ID 18-005-0600.000 SPURLOCK, RUTH LOUISE 46 SELTZER DR. BARBOURSVILLE, W. V 00025-000 PARCEL-ID 18-005-0700.000 SPURLCCK, RUTH LOUISE 46 SELTZER DR. BARBOURSVILLE, W. V 00025-000 PARCEL-ID 18-005-0800.000 SPURLCCK, RUTH LOUISE 46 SELTZER DR. BARBOURSVILLE, W. V 00025-000 PARCEL-ID 18-005-0800.000 SPURLCCK, RUTH LOUISE 46 SELTZER DR. BARBOURSVILLE, W. V 00025-000 PARCEL-ID 18-005-0800.000	LAWRENCE TAX DISTRICT         18-ROME         TWP-FAIRLAND           DESCRIPTION           LAND         IMPROVEMENTS         TOTAL VALUE           1,370         00         1,370           -00-00         13         LE         MAE           0000.00A         RES         USE         CODE           -00-00         14         LE         MAE         SUBDIVISION           0000.00A         RES         USE         CODE         500           1,370         00         1,370         00         1,370           -00-00         14         LE         MAE         SUBDIVISION         0000.00A           0000.00A         RES         USE         CODE         500           1,250         00         1,250         0         1,250           -00-00         15         LE         MAE         SUBDIVISION         0000.00A           0000.00A         RES         USE         CODE         500           2,250         00         1,250         00         1,610           0000.00A         RES         USE         CODE         500           1,610         00         1,610         0         1,610	AND DUPLICA OF REAL AND PUBLIC UTILI EAL ESTATE TAXES AND SPECIAL ASSESSME S.D. TAXES CHARGED DECEMBER PEN AND OUTLOAND OF REAL AND PUBLIC UTILI AND OUTLOAND OF REAL AND SPECIAL ASSESSME AND OUTLOAND OF REAL AND SPECIAL AND SPECIAL ASSESSME AND OUTLOAND OF REAL AND SPECIAL		PAGE NO 2471
A/R RED FACTOR 04.0546 OTH RED FACTOR 05.2538 OWNER'S NAME MAILING ADDRESS PARCEL-ID 18-005-0300.000 SPURLCCK, JACK D. 43 SETZER DR. BARBOURSVILLE, W. VA PARCEL-ID 18-005-0400.000 SPURLCCK, JACK D. 46 SETZER DR. BARBOURSVILLE, W. VA PARCEL-ID 18-005-0500.000 SPURLCCK, JAMES LEE 3026 WALLACE CIRCLE HUNTINGTON, W.VA. 25705 PARCEL-ID 18-005-0600.000 SPURLOCK, RUTH LOUISE 46 SELTZER DR. BARBOURSVILLE, W. V 00025-000 PARCEL-ID 18-005-0700.000 SPURLCCK, RUTH LOUISE 46 SELTZER DR. BARBOURSVILLE, W. V 00025-000 PARCEL-ID 18-005-0700.000 SPURLCCK, RUTH LOUISE 46 SELTZER DR. BARBOURSVILLE, W. V 00025-000 PARCEL-ID 18-005-0800.000 SPURLCCK, RUTH LOUISE 46 SELTZER DR. BARBOURSVILLE, W. V 00025-000 PARCEL-ID 18-005-1000.000 SURLCCK, BRENDA KAY RT. 4 BOX 13 PROCTORVILLE, OHIO PARCEL-ID 18-005-1100.000 SHAFFER, CURTIS & DORIS RI. 4 BOX 12 PROCTORVILLE, OHIO PARCEL-ID 18-005-1200.000	LAWRENCE TAX DISTRICT         18-ROME TWP-FAIRLAND           DESCRIPTION           LAND         IMPROVEMENTS         TOTAL VALUE           1,370         00         1,370           -00-00         13 LE MAE SUBDIVISION 0000.00A         RES USE CODE         500           1,370         00         1,370           -00-00         14 LE MAE SUBDIVISION 0000.00A         RES USE CODE         500           -00-00         14 LE MAE SUBDIVISION 0000.00A         RES USE CODE         500           -00-00         15 LE MAE SUBDIVISION 0000.00A         RES USE CODE         500           -00-00         15 LE MAE SUBDIVISION 0000.00A         RES USE CODE         500           2,250         00         2,250         0         2,250           -00-00         15 LE MAE SUBDIVISION 0000.00A         RES USE CODE         500           00         1,610         0         1,610           -00-00         B LE MAE SUBDIVISION 0000.00A         RES USE CODE         500           00         1,290         0         1,290           -00-00         FAIR PLACE SUBDIV.         0000.00A         RES USE CODE         510           2,740         9,880         12,620         12,620         12,620 <td>AND DUPLICA OF REAL AND PUBLIC UTILI EAL ESTATE TAXES AND SPECIAL ASSESSME TAXES CHARGED DECEMBER TAXES CHARGED IN TAXES DECEMBER John + Brenda Kay Tame</td> <td></td> <td>PAGE NO 2471</td>	AND DUPLICA OF REAL AND PUBLIC UTILI EAL ESTATE TAXES AND SPECIAL ASSESSME TAXES CHARGED DECEMBER TAXES CHARGED IN TAXES DECEMBER John + Brenda Kay Tame		PAGE NO 2471
A/R RED FACTOR 04.0546 OTH RED FACTOR 05.2538 WARCEL-ID 18-005-0300.000 SPURLCCK, JACK D. 43 SETZER DR. BARBOURSVILLE, W. VA PARCEL-ID 18-005-0400.000 SPURLCCK, JACK D. 46 SETZER DR. BARBOURSVILLE, W. VA PARCEL-ID 18-005-0500.000 SPURLCCK, JAMES LEE 3026 WALLACE CIRCLE HUNTINGTON, W.VA. 25705 PARCEL-ID 18-005-0600.000 SPURLOCK, RUTH LOUISE 46 SELTZER DR. BARBOURSVILLE, W. V 00025-000 PARCEL-ID 18-005-0700.000 SPURLCCK, RUTH LOUISE 46 SELTZER DR. BARBOURSVILLE, W. V 00025-000 PARCEL-ID 18-005-0800.000 SPURLCCK, RUTH LOUISE 46 SELTZER DR. BARBOURSVILLE, W. V 00025-000 PARCEL-ID 18-005-0800.000 SPURLCCK, RUTH LOUISE 46 SELTZER DR. BARBOURSVILLE, W. V 00025-000 PARCEL-ID 18-005-0800.000 SPURLCCK, RUTH LOUISE 46 SELTZER DR. BARBOURSVILLE, W. V 00025-000 PARCEL-ID 18-005-1000.000 SPURCTORVILLE, OHIO PARCEL-ID 18-005-1000.000 SHAFFER, CURTIS & DORIS RT. 4 BOX 13 PROCTORVILLE, OHIO PARCEL-ID 18-005-1200.000	LAWRENCE TAX DISTRICT         18-ROME TWP-FAIRLAND           DESCRIPTION           LAND         IMPROVEMENTS         TOTAL VALUE           1,370         00         1,370           -00-00         13 LE         MAE SUBDIVISION           0000.00A         RES         USE CODE           -00-00         14 LE         MAE SUBDIVISION           0000.00A         RES         USE CODE           -00-00         14 LE         MAE SUBDIVISION           0000.00A         RES         USE CODE           -00-00         14 LE         MAE SUBDIVISION           0000.00A         RES         USE CODE           -00-00         15 LE         MAE SUBDIVISION           0000.00A         RES         USE CODE           -00-00         15 LE         MAE SUBDIVISION           0000.00A         RES         USE CODE           -00-00         A         LE         MAE SUBDIVISION           0000.00A         RES         USE CODE         500           -00-00         B         LE         MAE SUBDIVISION           0000.00A         RES         USE CODE         500           -1,290         00         1,610	AND DUPLICA OF REAL AND PUBLIC UTILI AND DUPLICA OF REAL AND SPECIAL ASSESSME TAXES CHARGED DECEMBER TAXES CHARGED DECEMBER TAXES CHARGED IN TAXES TAXES TAXES TAXES TAXES TAXES TAXES TAXES TAXES TAXES TAX		PAGE NO 2471

OWNER'S NAME MAILING ADDRESS	DESCRIPTION LAND IMPROVEMENTS TOTAL VALUE	TAXES CHARGED	TAXES PENALT	Y JUNE PI	9 PAGE NO ENALTY TOTAL DELINQUENT	C.D. DATE MEMO
RT. 4 BOX 14 PROCTORVILLE, OHIO	0000.00A RES USE CODE 510					
ARCEL-ID 18-005-1400.000	2,780 12,040 14,820 HOMESITE VALUE LISTED BELOW 2,780 12,040 14,820					
RCHER, HATTIE MARIE 3092 PARSENS AVE.	-00-00 6 FAIR PLACE SUBDIV. 0000.00A RES USE CODE 510	•••••••••••••••••••••••••••••••••••••••	••••••	•••••••••••••••••••••••••••••••••••••••	•••••	
COLUMBUS, OHIO 43207 ARCEL-ID 18-005-1500.000	2,780 10,170 12,950					
RT. 1, BOX 459	-00-00 7 FAIR PLACE SUBDIV. 0000.00A RES USE CODE 510	•••••••••••••••••••••••••••••••••••••••	•••••	••••••••	•••••	
PROCTORVILLE, OHIO ARCEL-ID 18-005-1600.000	2,780 11,010 13,790 HOMESITE VALUE LISTED BELOW					
RNOLD, JESSE O AND ANNA M LET	2,780 11,010 13,790	•••••••••••••••••••••••••••••••••••••••	•••••			
P. C. BOX 113 PROCTORVILLE, OHIO 45669-000	0000.00A RES USE CODE 510 0 2,780 13,600 16,380					
ARCEL-ID 18-005-1700.000	HOMESITE VALUE LISTED BELOW 2,780 13,600 16,380					
RNOLD, JESSE O AND ANNA M LET P.O. BOX 113	-00-00 9 FAIR PLACE SUBDIV. 0000.00A RES USE CODE 500					
PROCTORVILLE, OHIO 45669-000 ARCEL-ID 18-005-1800.000	0 2,780 00 2,780					
ULKS, J. MACK C/O ANTHONY FULKS 7965 CORSHAM CT.	-00-00 10 FAIR PLACE SUBDIV. 0000.00A RES USE CODE 500	1	CERt.			
AUBLIN, OHIO 43017 ARCEL-ID 18-006-0100.000		ANTHONY M. FULKS				
ULKS, J. MACK C/O ANTHONY FULKS 7965 CORSHAM CT.	-00-00 11 FAIR PLACE SUBDIV. 0000.00A RES USE CODE 510					
AUBLIN, CHIO 43017 ARCEL-ID 18-006-0200.000	6,000 17,690 23,690 HOMESITE VALUE LISTED BELOW 6,000 17,690 23,690	-Same-				
ILLIAM, JAMES M AND CAROL RT 4 BOX 21	-00-00 12 FAIR PLACE SUBDIV. 0000.00A RES USE CODE 500	••••••	•••••	•••		
PROCTORVILLE, OH 45669	1,400 00 1,400					
ILLIAMS, JAMES M. & CAROL J. RT. 4 BOX 21	-00-00 13 FAIR PLACE SUBDIV. 0000.00A RES USE CODE 510	•••••••••••••••••••••••••••••••••••••••	•••••	•••••••••••••••••••••••••••••••••••••••	•••••	•••••
PROCTORVILLE, OHIO ARCEL-ID 18-006-0400.000	2,780 13,600 16,380 HOMESITE VALUE LISTED BELOW					
GRIMES, GLEN & ELOISE	2,780 13,600 16,380	••••••••••				•••••
RT 4 BOX 19 PROCTORVILLE, OHIO 45669 PARCEL-ID 18-006-0500.000	0000.00A RES USE CODE 510 2,780 9,600 12,380					
ARCEL-10 18-008-0500.000	2,100 9,000 12,500					
					a second s	i i
TAX RAT	GENERAL TAX LIST /	AND DUPLICA OF REAL AN	D PUBLIC UTILITY	PROPERTY		
A/R RED FACTOR 04.0546 OTH RED FACTOR 05.2538	LAWRENCE TAX DISTRICT 18-ROME TWP-FAIRLAND	AL ESTATE TAXES AND SPE S.D.	CIAL ASSESSMEN	01/20/8	INTEREST RATE PAGE NO	2473
A/R RED FACTOR 04.0546	LAWRENCE COUNTY RE	AL ESTATE TAXES AND SPE S.D.	D PUBLIC UTILITY CIAL ASSESSMEN DECEMBER TAXES PENAL	01/20/8	INTEREST RATE	2473 C.D. 41540
A/R RED FACTOR 04.0546 OTH RED FACTOR 05.2538 OWNER'S NAME MAILING ADDRESS	LAWR ENCE TAX DISTRICT 18-RDME TWP-FAIRLAND DESCRIPTION LAND IMPROVEMENTS TOTAL VALUE HOMESITE VALUE LISTED BELOW 2,780 9,600 12,380	AL ESTATE TAXES AND SPE S.D.	DECEMBER	01/20/8	INTEREST RATE PAGE NO	2473 C.D. 41540
A/R RED FACTOR 04.0546 OTH RED FACTOR 05.2538 OWNER'S NAME MAILING ADDRESS	LAWRENCE TAX DISTRICT 18-RDME TWP-FAIRLAND DESCRIPTION LAND IMPROVEMENTS TOTAL VALUE HOMESITE VALUE LISTED BELOW	AL ESTATE TAXES AND SPE S.D.	DECEMBER	01/20/8	INTEREST RATE PAGE NO	2473 C.D. 41540
A/R RED FACTOR 04.0546 OTH RED FACTOR 05.2538 OWNER'S NAME MAILING ADDRESS	LAWRENCE TAX DISTRICT 18-ROME TWP-FAIRLAND DESCRIPTION LAND IMPROVEMENTS TOTAL VALUE HOMESITE VALUE LISTED BELOW 2,780 9,600 12,380 -00-00 15 FAIR PLACE SUBDIV.	AL ESTATE TAXES AND SPE S.D.	DECEMBER	01/20/8	INTEREST RATE PAGE NO	2473 C.D. 41540
A/R RED FACTOR 04.0546 OTH RED FACTOR 05.2538 OWNER'S NAME MAILING ADDRESS CLARK, LECNARD W. AND MARILYN J. RT. 4 BOX 15 PROCTORVILLE, OHIO 45669 PARCEL-ID 18-006-0600.000	LAWRENCE TAX DISTRICT 18-ROME TWP-FAIRLAND DESCRIPTION LAND IMPROVEMENTS TOTAL VALUE HOMESITE VALUE LISTED BELOW 2,780 9,600 12,380 -00-00 15 FAIR PLACE SUBDIV. 0000.00A RES USE CODE 500	AL ESTATE TAXES AND SPE S.D.	DECEMBER	01/20/8	INTEREST RATE PAGE NO	2473 C.D. 41540
A/R RED FACTOR 04.0546 OTH RED FACTOR 05.2538 OWNER'S NAME MAILING ADDRESS CLARK, LECNARC W. AND MARILYN J. RT. 4 BOX 15 PROCTORVILLE, CHIO 45669 PARCEL-ID 18-006-0600.000 REICH, CYRIL W. AND GLYNDA M.	LAWRENCE TAX DISTRICT 18-RDME TWP-FAIRLAND DESCRIPTION LAND IMPROVEMENTS TOTAL VALUE HOMESITE VALUE LISTED BELOW 2,780 9,600 12,380 -00-00 15 FAIR PLACE SUBDIV. 0000.00A RES USE CODE 500 2,780 00 2,780 -00-00 16 FAIR PLACE SUBDIV.	AL ESTATE TAXES AND SPE S.D.	DECEMBER	01/20/8	INTEREST RATE PAGE NO	2473 C.D. 41540
A/R RED FACTOR 04.0546 OTH RED FACTOR 05.2538 OWNER'S NAME MAILING ADDRESS CLARK, LECNARD W. AND MARILYN J. RT. 4 BOX 15 PROCTORVILLE, OHIO 45669 PARCEL-ID 18-006-0600.000 REICH, CYRIL W. AND GLYNDA M. RT. 4, BOX 17 PROCTORVILLE, OHIO 45669 PARCEL-ID 18-006-0700.000	LAWRENCE TAX DISTRICT 18-RDME TWP-FAIRLAND DESCRIPTION LAND IMPROVEMENTS TOTAL VALUE HOMESITE VALUE LISTED BELOW 2,780 9,600 12,380 -00-00 15 FAIR PLACE SUBDIV. 0000.00A RES USE CODE 500 2,780 00 2,780 -00-00 16 FAIR PLACE SUBDIV. 0000.00A RES USE CODE 510 2,780 17,420 20,200 UNION ROME SUB SEWER ASSESSMEN T	AL ESTATE TAXES AND SPE	DECEMBER	01/20/8	INTEREST RATE PAGE NO	2473 C.D. 41540
A/R RED FACTOR 04.0546 OTH RED FACTOR 05.2538 OWNER'S NAME MAILING ADDRESS CLARK, LECNARD W. AND MARILYN J. RT. 4 BOX 15 PROCTORVILLE, OHIO 45669 PARCEL-ID 18-006-0600.000 REICH, CYRIL W. AND GLYNDA M. RT. 4, BOX 17 PROCTORVILLE, OHIO 45669 PARCEL-ID 18-006-0700.000	LAWRENCE TAX DISTRICT 18-RDME TWP-FAIRLAND DESCRIPTION LAND IMPROVEMENTS TOTAL VALUE HOMESITE VALUE LISTED BELOW 2,780 9,600 12,380 -00-00 15 FAIR PLACE SUBDIV. 0000.00A RES USE CODE 500 2,780 00 2,780 -00-00 16 FAIR PLACE SUBDIV. 0000.00A RES USE CODE 510 2,780 17,420 20,200	AL ESTATE TAXES AND SPE	DECEMBER	01/20/8	INTEREST RATE PAGE NO	2473 C.D. 41540
A/R RED FACTOR 04.0546 OTH RED FACTOR 05.2538 OWNER'S NAME MAILING ADDRESS CLARK, LECNARD W. AND MARILYN J. RT. 4 BOX 15 PROCTORVILLE, OHIO 45669 PARCEL-ID 18-006-0600.000 REICH, CYRIL W. AND GLYNDA M. RT. 4, BOX 17 PROCICRVILLE, OHIO 45669 PARCEL-ID 18-006-0700.000 REICH, CYRIL W. & GLYNDA M. RT 4 BOX 17 PROCTORVILLE, OHIO 45669 PARCEL-ID 19-006-0700.222	LAWR ENCE TAX DISTRICT         COUNTY RE 18-RDME TWP-FAIRLAND           DESCRIPTION           LAND         IMPROVEMENTS         TOTAL VALUE           HOMESITE VALUE LISTED BELOW 2,780         9,600         12,380           -00-00 15 FAIR PLACE SUBDIV.         0000.00A         RES USE CODE         500           2,780         00         2,780         -780         -780           -00-00 16 FAIR PLACE SUBDIV.         0000.00A         RES USE CODE         510           2,780         17,420         20,200           UNION ROME SUB SEWER ASSESSMEN         T         RES USE CODE         500           00         00         00         00         00           -00-00 17 FAIR PLACE SUBDIV.         -00-00 17         FAIR PLACE SUBDIV.	AL ESTATE TAXES AND SPE	DECEMBER	01/20/8	INTEREST RATE PAGE NO	2473 C.D. 41540
A/R RED FACTOR 04.0546 OTH RED FACTOR 05.2538 OWNER'S NAME MAILING ADDRESS CLARK, LECNARD W. AND MARILYN J. RT. 4 BOX 15 PROCTORVILLE, OHIO 45669 PARCEL-ID 18-006-0600.000 REICH, CYRIL W. AND GLYNDA M. RT. 4, BOX 17 PROCICRVILLE, OHIO 45669 PARCEL-ID 18-006-0700.000 REICH, CYRIL W. & GLYNDA M. RT 4 BOX 17 PROCTORVILLE, OHIO 45669 PARCEL-ID 19-006-0700.222	LAWR ENCE TAX DISTRICT         COUNTY RE 18-RDME TWP-FAIRLAND           DESCRIPTION           LAND         IMPROVEMENTS         TOTAL VALUE           HOMESITE VALUE LISTED BELOW 2,780         9,600         12,380           -00-00 15 FAIR PLACE SUBDIV. 0000.00A         RES USE CODE 500           2,780         00         2,780           -00-00 16 FAIR PLACE SUBDIV. 0000.00A         RES USE CODE 510           2,780         17,420         20,200           UNION ROME SUB SEWER ASSESSMEN         T           RES USE CODE 500         00         00           000         00         00         00           000         00         RES USE CODE 500         2,780           2,780         17,420         20,200	AL ESTATE TAXES AND SPE	DECEMBER	01/20/8	INTEREST RATE PAGE NO	2473 C.D. 41540
A/R RED FACTOR 04.0546 OTH RED FACTOR 05.2538 OWNER'S NAME MAILING ADDRESS CLARK, LECNARC W. AND MARILYN J. RT. 4 BOX 15 PROCTORVILLE, OHIO 45669 PARCEL-ID 18-006-0600.000 REICH, CYRIL W. AND GLYNDA M. RT. 4, BOX 17 PROCTORVILLE, OHIO 45669 PARCEL-ID 18-006-0700.000 REICH, CYRIL W. & GLYNDA M. RT 4 BOX 17 PROCTORVILLE, OHIO 45669 PARCEL-ID 18-006-0700.222 CLARK, LECNARD W. & MARILYN J RT. 4 BOX 15 PROCTORVILLE, OHIC PARCEL-ID 18-006-0800.000	LAWR ENCE TAX DISTRICT         COUNTY RE 18-RDME TWP-FAIRLAND           DESCRIPTION           LAND         IMPROVEMENTS         TOTAL VALUE           HOMESITE VALUE LISTED BELOW 2,780         9,600         12,380           -00-00         15 FAIR PLACE SUBDIV.         0000.00A         RES USE CODE         500           2,780         00         2,780         0         2,780           -00-00         16 FAIR PLACE SUBDIV.         0000.00A         RES USE CODE         510           2,780         17,420         20,200         20,200           UNION ROME SUB SEWER ASSESSMEN         T         RES USE CODE         500           000         00         00         00         00           000         00         00         8,110         15,330         18,110	AL ESTATE TAXES AND SPE	DECEMBER	01/20/8	INTEREST RATE PAGE NO	2473 C.D. 41540
A/R RED FACTOR 04.0546 OTH RED FACTOR 05.2538 OWNER'S NAME MAILING ADDRESS CLARK, LECNARD W. AND MARILYN J. RT. 4 BOX 15 PROCTORVILLE, OHIO 45669 PARCEL-ID 18-006-0600.000 REICH, CYRIL W. AND GLYNDA M. RT. 4 BOX 17 PROCICRVILLE, OHIO 45669 PARCEL-ID 18-006-0700.000 REICH, CYRIL W. & GLYNDA M. RT 4 BOX 17 PROCTORVILLE, OHIO 45669 PARCEL-ID 18-006-0700.222 CLARK, LECNARD W. & MARILYN J RT. 4 BOX 15 PROCTORVILLE, OHIC 45669 PARCEL-ID 18-006-0700.222	LAWRENCE TAX DISTRICT 18-RDME TWP-FAIRLAND DESCRIPTION LAND IMPROVEMENTS TOTAL VALUE HOMESITE VALUE LISTED BELOW 2,780 9,600 12,380 -00-00 15 FAIR PLACE SUBDIV. 0000.00A RES USE CODE 500 2,780 00 2,780 -00-00 16 FAIR PLACE SUBDIV. 0000.00A RES USE CODE 510 2,780 17,420 20,200 UNION ROME SUB SEWER ASSESSMEN T RES USE CODE 500 00 00 00 -00-00 17 FAIR PLACE SUBDIV. 0000.00A RES USE CODE 500 00 00 00 -00-00 17 FAIR PLACE SUBDIV. 0000.00A RES USE CODE 510 2,780 15,330 18,110 HOMESITE VALUE LISTED BELOW 2,780 15,330 18,110	AL ESTATE TAXES AND SPE	DECEMBER	01/20/8	INTEREST RATE PAGE NO	2473 C.D. 41540
A/R RED FACTOR 04.0546 OTH RED FACTOR 05.2538 OWNER'S NAME MAILING ADDRESS CLARK, LECNARC W. AND MARILYN J. RT. 4 BOX 15 PROCTORVILLE, OHIO 45669 PARCEL-ID 18-006-0600.000 REICH, CYRIL W. AND GLYNDA M. RT. 4, BOX 17 PROCICRVILLE, OHIO 45669 PARCEL-ID 18-006-0700.000 REICH, CYRIL W. & GLYNDA M. RT 4 BOX 17 PROCTORVILLE, OHIO 45669 PARCEL-ID 18-006-0700.222 CLARK, LECNARD W. & MARILYN J RT. 4 BOX 15 PROCTORVILLE, OHIC 45669 PARCEL-ID 18-006-0700.222	LAWRENCE TAX DISTRICT 18-RDME TWP-FAIRLAND DESCRIPTION LAND IMPROVEMENTS TOTAL VALUE HOMESITE VALUE LISTED BELOW 2,780 9,600 12,380 -00-00 15 FAIR PLACE SUBDIV. 0000.00A RES USE CODE 500 2,780 00 2,780 -00-00 16 FAIR PLACE SUBDIV. 0000.00A RES USE CODE 510 2,780 17,420 20,200 UNION ROME SUB SEWER ASSESSMEN T RES USE CODE 500 00 00 00 -00-00 17 FAIR PLACE SUBDIV. 0000.00A RES USE CODE 500 00 00 00 -00-00 17 FAIR PLACE SUBDIV. 0000.00A RES USE CODE 500 00 00 00 -00-00 17 FAIR PLACE SUBDIV. 0000.00A RES USE CODE 510 2,780 15,330 18,110 HOMESITE VALUE LISTED BELOW 2,780 15,330 18,110 15-01-22 28-720 721 PT W END P TW OF LITTLE PADDY ROAD 0012.61A AGR USE CODE 101 3,470 7,150 10,620 HOMESITE VALUE LISTED BELOW	AL ESTATE TAXES AND SPE	DECEMBER	01/20/8	INTEREST RATE PAGE NO	2473 C.D. 41540
A/R RED FACTOR 04.0546 OTH RED FACTOR 05.2538 OWNER'S NAME MAILING ADDRESS CLARK, LECNARC W. AND MARILYN J. RT. 4 BOX 15 PROCTORVILLE, OHIO 45669 PARCEL-ID 18-006-0600.000 REICH, CYRIL W. AND GLYNDA M. RT. 4, BOX 17 PROCTORVILLE, OHIO 45669 PARCEL-ID 18-006-0700.000 REICH, CYRIL W. & GLYNDA M. RT 4 BOX 17 PROCTORVILLE, OHIO 45669 PARCEL-ID 18-006-0700.222 CLARK, LECNARD W. & MARILYN J RT. 4 BOX 15 PROCTORVILLE, OHIO 45669 PARCEL-ID 18-006-0800.000 PERRY, EMORY GENE & ESTHER C/O PERRY, ESTHER RT. 2 PROCTORVILLE, OHIO 45669 PARCEL-ID 18-006-1000.000	LAWRENCE TAX DISTRICT 18-RDME TWP-FAIRLAND DESCRIPTION LAND IMPROVEMENTS TOTAL VALUE HOMESITE VALUE LISTED BELOW 2,780 9,600 12,380 -00-00 15 FAIR PLACE SUBDIV. 0000.00A RES USE CODE 500 2,780 00 2,780 -00-00 16 FAIR PLACE SUBDIV. 0000.00A RES USE CODE 510 2,780 17,420 20,200 UNION ROME SUB SEWER ASSESSMEN T RES USE CODE 500 00 00 00 -00-00 17 FAIR PLACE SUBDIV. 0000.00A RES USE CODE 500 00 00 00 -00-00 17 FAIR PLACE SUBDIV. 0000.00A RES USE CODE 500 00 00 00 100 00 100 00 100 00 100 00 115-01-22 28-720 721 PT W END PT W 0F LITTLE PADDY ROAD 0012.61A AGR USE CODE 101 3,470 7,150 10,620 HOMESITE VALUE LISTED BELOW 2,120 7,150 9,270 J15-01-22 28-720 721 W END PT	AL ESTATE TAXES AND SPE	DECEMBER	01/20/8	INTEREST RATE PAGE NO	2473 C.D. 41540
A/R RED FACTOR 04.0546 OTH RED FACTOR 05.2538 OWNER'S NAME MAILING ADDRESS CLARK, LECNARD W. AND MARILYN J. RT. 4 BOX 15 PROCTORVILLE, OHIO 45669 PARCEL-ID 18-006-0600.000 REICH, CYRIL W. AND GLYNDA M. RT. 4, BOX 17 PROCTORVILLE, OHIO 45669 PARCEL-ID 18-006-0700.000 REICH, CYRIL W. & GLYNDA M. RT 4 BOX 17 PROCTORVILLE, OHIO 45669 PARCEL-ID 18-006-0700.222 CLARK, LECNARD W. & MARILYN J RT. 4 BOX 15 PROCTORVILLE, OHIC 45669 PARCEL-ID 18-006-0800.000 PERRY, EMORY GENE & ESTHER C/O PERRY, ESTHER RT. 2 PROCTORVILLE, OHIO 45669 PARCEL-ID 18-006-1000.000	LAWRENCE TAX DISTRICT 18-RDME TWP-FAIRLAND DESCRIPTION LAND IMPROVEMENTS TOTAL VALUE HOMESITE VALUE LISTED BELOW 2,780 9,600 12,380 -00-00 15 FAIR PLACE SUBDIV. 0000.00A RES USE CODE 500 2,780 00 2,780 -00-00 16 FAIR PLACE SUBDIV. 0000.00A RES USE CODE 510 2,780 17,420 20,200 UNION ROME SUB SEWER ASSESSMEN T RES USE CODE 500 00 00 00 -00-00 17 FAIR PLACE SUBDIV. 0000.00A RES USE CODE 500 00 00 00 -00-00 17 FAIR PLACE SUBDIV. 0000.00A RES USE CODE 510 2,780 15,330 18,110 HOMESITE VALUE LISTED BELOW 2,780 15,330 18,110 15-01-22 28-720 721 PT W END P TW OF LITTLE PADDY ROAD 0012.61A AGR USE CODE 101 3,470 7,150 10,620 HOMESITE VALUE LISTED BELOW 2,120 7,150 9,270 J15-01-22 28-720 721 W END PT 100' ON RD.X400 0000.92A RES USE CODE 510	AL ESTATE TAXES AND SPE	DECEMBER	01/20/8	INTEREST RATE PAGE NO	2473 C.D. 41540
A/R RED FACTOR 04.0546 OTH RED FACTOR 05.2538 OWNER'S NAME MAILING ADDRESS CLARK, LECNARD W. AND MARILYN J. RT. 4 BOX 15 PROCTORVILLE, OHIO 45669 PARCEL-ID 18-006-0600.000 REICH, CYRIL W. AND GLYNDA M. RT. 4, BOX 17 PROCTORVILLE, OHIO 45669 PARCEL-ID 18-006-0700.000 REICH, CYRIL W. & GLYNDA M. RT 4 BOX 17 PROCTORVILLE, OHIO 45669 PARCEL-ID 18-006-0700.222 CLARK, LECNARD W. & MARILYN J RT. 4 BOX 15 PROCTORVILLE, OHIC 45669 PARCEL-ID 18-006-0800.000 PERRY, EMCRY GENE & ESTHER C/O PERRY, ESTHER RT. 2 PROCTORVILLE, OHIC 45669 PARCEL-ID 18-006-1000.000 HOOSER, CHARLES E. & BARBARA PROCTORVILLE, OHIO 45669 Y PARCEL-ID 18-006-1100.000	LAWRENCE TAX DISTRICT         COUNTY RE 18-RDME TWP-FAIRLAND           DESCRIPTION           LAND         IMPROVEMENTS         TOTAL VALUE           HOMESITE VALUE LISTED BELOW 2,780         9,600         12,380           -00-00 15 FAIR PLACE SUBDIV. 0000.00A         RES USE CODE         500           2,780         00         2,780           -00-00 16 FAIR PLACE SUBDIV. 0000.00A         RES USE CODE         510           2,780         17,420         20,200           UNION ROME SUB SEWER ASSESSMEN T         RES USE CODE         500           00         00         00         00           000         00         00         00           000         00         00         00           000         00         00         00           000         00         00         00           000         00         00         00           000         00         00         00           000         00         00         00           000         00         00         00           000         00         00         00           10,5330         18,110         10           15-01-22	AL ESTATE TAXES AND SPE	DECEMBER	01/20/8	INTEREST RATE PAGE NO	2473 C.D. 41540
A/R RED FACTOR 04.0546 OTH RED FACTOR 05.2538 OWNER'S NAME MAILING ADDRESS CLARK, LECNARD W. AND MARILYN J. RT. 4 BOX 15 PROCTORVILLE, OHIO 45669 PARCEL-ID 18-006-0600.000 REICH, CYRIL W. AND GLYNDA M. RT. 4, BOX 17 PROCTORVILLE, OHIO 45669 PARCEL-ID 18-006-0700.000 REICH, CYRIL W. & GLYNDA M. RT 4 BOX 17 PROCTORVILLE, OHIO 45669 PARCEL-ID 18-006-0700.222 CLARK, LECNARD W. & MARILYN J RT. 4 BOX 15 PROCTORVILLE, OHIC 45669 PARCEL-ID 18-006-0800.000 PERRY, EMORY GENE & ESTHER C/O PERRY, ESTHER RI. 2 PROCTORVILLE, OHIO 45669 PARCEL-ID 18-006-1000.000 HODSER, CHARLES E. & BARBARA 'PROCTORVILLE, OHIO 45669 PARCEL-ID 18-006-1100.000 OG-01-88 TRNSF FROM 18-006-11	LAWRENCE TAX DISTRICT 18-ROME TWP-FAIRLAND DESCRIPTION LAND IMPROVEMENTS TOTAL VALUE HOMESITE VALUE LISTED BELOW 2,780 9,600 12,380 -00-00 15 FAIR PLACE SUBDIV. 0000.00A RES USE CODE 500 2,780 00 2,780 -00-00 16 FAIR PLACE SUBDIV. 0000.00A RES USE CODE 510 2,780 17,420 20,200 UNION ROME SUB SEWER ASSESSMEN T RES USE CODE 500 00 00 00 -00-00 17 FAIR PLACE SUBDIV. 0000.00A RES USE CODE 500 00 00 00 -00-00 17 FAIR PLACE SUBDIV. 0000.00A RES USE CODE 500 00 00 00 -00-00 17 FAIR PLACE SUBDIV. 0000.00A RES USE CODE 510 2,780 15,330 18,110 HOMESITE VALUE LISTED BELOW 2,780 15,330 18,110 15-01-22 28-720 721 PT W END P TW OF LITTLE PADDY ROAD 0012.61A AGR USE CODE 101 3,470 7,150 10,620 HOMESITE VALUE LISTED BELOW 2,120 7,150 9,270 J15-01-22 28-720 721 W END PT 100' ON RD.X400 0000.92A RES USE CODE 510 3,540 11,340 14,880 HOMESITE VALUE LISTED BELOW 3,540 11,340 14,880 HOMESITE VALUE LISTED BELOW 3,540 11,340 14,880 HOMESITE VALUE LISTED BELOW	AL ESTATE TAXES AND SPE	DECEMBER	01/20/8	INTEREST RATE PAGE NO	2473
A/R RED FACTOR 04.0546 OTH RED FACTOR 05.2538 OWNER'S NAME MAILING ADDRESS CLARK, LECNARD W. AND MARILYN J. RT. 4 BOX 15 PROCTORVILLE, OHIO 45669 PARCEL-ID 18-006-0600.000 REICH, CYRIL W. AND GLYNDA M. RT. 4, BOX 17 PROCTORVILLE, OHIO 45669 PARCEL-ID 18-006-0700.000 REICH, CYRIL W. & GLYNDA M. RT 4 BOX 17 PROCTORVILLE, OHIO 45669 PARCEL-ID 18-006-0700.222 CLARK, LECNARD W. & MARILYN J RT. 4 BOX 15 PROCTORVILLE, OHIC 45669 PARCEL-ID 18-006-0800.000 PERRY, EMORY GENE & ESTHER C/O PERRY, ESTHER RT. 2 PROCTORVILLE, OHIC 45669 PARCEL-ID 18-006-1000.000 HODSER, CHARLES E. & BARBARA PROCTORVILLE, OHIO 45669 PARCEL-ID 18-006-1100.000 OG-01-88 TRNSF FROM 18-006-11 FARMERS HOME ADMIMISTRATION 529 JACKSON PIKE	LAWRENCE TAX DISTRICT         COUNTY RE 18-RDME TWP-FAIRLAND           DESCRIPTION           LAND         IMPROVEMENTS         TOTAL VALUE           HOMESITE VALUE LISTED BELOW 2,780         9,600         12,380           -00-00 15 FAIR PLACE SUBDIV. 0000.00A         RES USE CODE         500           2,780         00         2,780           -00-00 16 FAIR PLACE SUBDIV. 0000.00A         RES USE CODE         510           2,780         17,420         20,200           UNION ROME SUB SEWER ASSESSMEN T         RES USE CODE         500           00         00         00         00           000         00         00         00           000         00         00         00           000         00         00         00           000         00         00         00           000         00         00         00           000         00         00         00           000         00         00         00           000         00         00         00           000         00         00         00           10,5330         18,110         10           15-01-22	AL ESTATE TAXES AND SPE	DECEMBER	01/20/8	INTEREST RATE PAGE NO	2473 C.D. HENO
A/R RED FACTOR 04.0546 OTH RED FACTOR 05.2538 OWNER'S NAME MAILING ADDRESS ARCEL-ID 18-006-0600.000 REICH, CYRIL W. AND GLYNDA M. RT. 4 BOX 15 PROCTORVILLE, OHIO 45669 PARCEL-ID 18-006-0700.000 REICH, CYRIL W. & GLYNDA M. RT. 4 BOX 17 PROCICRVILLE, OHIO 45669 PARCEL-ID 18-006-0700.222 CLARK, LECNARD W. & MARILYN J RT. 4 BOX 15 PROCTORVILLE, OHIO 45669 PARCEL-ID 18-006-0700.222 CLARK, LECNARD W. & MARILYN J RT. 4 BOX 15 PROCTORVILLE, OHIC PARCEL-ID 18-006-0800.000 PERRY, EMORY GENE & ESTHER RT. 2 PROCTORVILLE, OHIC PARCEL-ID 18-006-1000.000 HODSER, CHARLES E. & BARBARA PROCTORVILLE, OHIO 45669 PARCEL-ID 18-006-1100.000 MODSER, CHARLES E. & BARBARA PROCTORVILLE, OHIO 45669 Y PARCEL-ID 18-006-1100.000	LAWRENCE TAX DISTRICT 18-RDME TWP-FAIRLAND DESCRIPTION LAND IMPROVEMENTS TOTAL VALUE HOMESITE VALUE LISTED BELOW 2,780 9,600 12,380 -00-00 15 FAIR PLACE SUBDIV. 0000.00A RES USE CODE 500 2,780 00 2,780 -00-00 16 FAIR PLACE SUBDIV. 0000.00A RES USE CODE 510 2,780 17,420 20,200 UNION ROME SUB SEWER ASSESSMEN T RES USE CODE 500 00 00 00 -00-00 17 FAIR PLACE SUBDIV. 0000.00A RES USE CODE 500 00 00 00 -00-00 17 FAIR PLACE SUBDIV. 0000.00A RES USE CODE 510 2,780 15,330 18,110 HOMESITE VALUE LISTED BELOW 2,780 15,330 18,110 15-01-22 28-720 721 PT W END P TW OF LITTLE PADDY ROAD 0012.61A AGR USE CODE 101 3,470 7,150 10,620 HOMESITE VALUE LISTED BELOW 2,120 7,150 9,270 J15-01-22 28-720 721 W END PT 100' ON RD.X400 000.92A RES USE CODE 510 3,540 11,340 14,880 HOMESITE VALUE LISTED BELOW 3,540 11,340 14,880 HOME	AL ESTATE TAXES AND SPE	DECEMBER	01/20/8	INTEREST RATE PAGE NO	2473 C.D. HEHO
A/R RED FACTOR 04.0546 OTH RED FACTOR 05.2538 OWNER'S NAME MAILING ADDRESS CLARK, LECNARD W. AND MARILYN RT. 4 BOX 15 PROCTORVILLE, OHIO 45669 PARCEL-ID 18-006-0600.000 REICH, CYRIL W. AND GLYNDA M. RT. 4, BOX 17 PROCICRVILLE, OHIO 45669 PARCEL-ID 18-006-0700.000 REICH, CYRIL W. & GLYNDA M. RT 4 BOX 17 PROCTORVILLE, OHIO 45669 PARCEL-ID 18-006-0700.222 CLARK, LECNARD W. & MARILYN J RT. 4 BOX 15 PROCTORVILLE, OHIC 45669 PARCEL-ID 18-006-0800.000 PERRY, EMORY GENE & ESTHER C/O PERRY, ESTHER RT. 2 PROCTORVILLE, OHIC 45669 PARCEL-ID 18-006-1000.000 HOOSER, CHARLES E. & BARBARA PROCTORVILLE, OHIO 45669 PARCEL-ID 18-006-1100.000 06-01-88 TRNSF FROM 18-006-11 FARMERS HOME ADMIMISTRATION 529 JACKSON PIKE GALLIPOLIS, OHIO 45669 Y PARCEL-ID 18-006-1100.000 06-01-88 TRNSF FROM 18-006-11	LAWRENCE TAX DISTRICT 18-RDME TWP-FAIRLAND DESCRIPTION LAND IMPROVEMENTS TOTAL VALUE HUMESITE VALUE LISTED BELOW 2,780 9,600 12,380 -00-00 15 FAIR PLACE SUBDIV. 0000.00A RES USE CODE 500 2,780 00 2,780 -00-00 16 FAIR PLACE SUBDIV. 0000.00A RES USE CODE 510 2,780 17,420 20,200 UNION ROME SUB SEWER ASSESSMEN T RES USE CODE 500 00 00 00 -00-00 17 FAIR PLACE SUBDIV. 0000.00A RES USE CODE 500 00 00 00 -00-00 17 FAIR PLACE SUBDIV. 0000.00A RES USE CODE 500 00 00 00 -00-00 17 FAIR PLACE SUBDIV. 0000.00A RES USE CODE 510 2,780 15,330 18,110 HOMESITE VALUE LISTED BELOW 2,780 15,330 18,110 15-01-22 28-720 721 PT W END P TW OF LITTLE PADDY ROAD 0012.61A AGR USE CODE 101 3,470 7,150 10,620 HOMESITE VALUE LISTED BELOW 2,120 7,150 9,270 J15-01-22 28-720 721 W END PT 100' ON RD.X400 0000.92A RES USE CODE 510 3,540 11,340 14,880 HOMESITE VALUE LISTED BELOW 3,540 11,340 14,880 00.000 FARMERS HOME ADMINISTRAT 15-01-22 28-720 721 W END PT 100' ON RD.X400 0000.92A RES USE CODE 510 3,540 11,340 14,880 00.000 FARMERS HOME ADMINISTRAT 15-01-22 28-720 721 W END PT 100' ON RD.X400 0000.92A RES USE CODE 510 3,540 11,340 14,880 00.000 FARMERS HOME ADMINISTRAT	AL ESTATE TAXES AND SPE S.D. TAXES CHARGED	DECEMBER	01/20/8	INTEREST RATE PAGE NO	2473 C.D. HEHO
A/R RED FACTOR 04.0546 OTH RED FACTOR 05.2538 OWNER'S NAME MAILING ADDRESS CLARK, LECNARD W. AND MARILYN J. RT. 4 BOX 15 PROCTORVILLE, OHIO 45669 PARCEL-ID 18-006-0600.000 REICH, CYRIL W. AND GLYNDA M. RT. 4, BOX 17 PROCICRVILLE, OHIO 45669 PARCEL-ID 18-006-0700.000 REICH, CYRIL W. & GLYNDA M. RT 4 BOX 17 PROCTORVILLE, OHIO 45669 PARCEL-ID 18-006-0700.222 CLARK, LECNARD W. & MARILYN J RT. 4 BOX 15 PROCTORVILLE, OHIC 45669 PARCEL-ID 18-006-0800.000 PERRY, EMORY GENE & ESTHER C/O PERRY, ESTHER RT. 2 PROCTORVILLE, OHIC 45669 PARCEL-ID 18-006-1000.000 HODSER, CHARLES E. & BARBARA PROCTORVILLE, OHIO 45669 Y PARCEL-ID 18-006-1100.000 06-01-88 TRNSF FROM 18-006-11 FARMERS HOME ADMIMISTRATION 529 JACKSON PIKE GALLIPOLIS, OHIO 45669 Y PARCEL-ID 18-006-1100.000 06-01-88 TRNSF TO 18-006-11 MODRE, JAMES W. & ADA RT. 2 BOX 224 PARCEL-ID 18-006-1100.000	LAWRENCE TAX DISTRICT 18-ROME TWP-FAIRLAND DESCRIPTION LAND IMPROVEMENTS TOTAL VALUE HOMESITE VALUE LISTED BELOW 2,780 9,600 12,380 -00-00 15 FAIR PLACE SUBDIV. 0000.00A RES USE CODE 500 2,780 00 2,780 -00-00 16 FAIR PLACE SUBDIV. 0000.00A RES USE CODE 510 2,780 17,420 20,200 UNION ROME SUB SEWER ASSESSMEN T RES USE CODE 500 00 00 00 00 00 00 -00-00 17 FAIR PLACE SUBDIV. 0000.00A RES USE CODE 500 00 00 00 -00-00 17 FAIR PLACE SUBDIV. 0000.00A RES USE CODE 510 2,780 15,330 18,110 HOMESITE VALUE LISTED BELOW 2,780 15,330 18,110 15-01-22 28-720 721 PT W END P TW OF LITTLE PADDY ROAD 0012.61A AGR USE CODE 101 3,470 7,150 10,620 HOMESITE VALUE LISTED BELOW 2,120 7,150 9,270 J15-01-22 28-720 721 W END PT 100' ON RD.X400 0000.92A RES USE CODE 510 3,540 11,340 14,880 HOMESITE VALUE LISTED BELOW 2,120 7,150 9,270 J15-01-22 28-720 721 W END PT 100' ON RD.X400 0000.92A RES USE CODE 510 3,540 11,340 14,880 HOMESITE VALUE LISTED BELOW 3,540 11,340 14,880	AL ESTATE TAXES AND SPE	DECEMBER	01/20/8	INTEREST RATE PAGE NO	2473 C.D. NEWO
A/R RED FACTOR 04.0546 OTH RED FACTOR 05.2538 OWNER'S NAME MAILING ADDRESS CLARK, LECNARD W. AND MARILYN J. RT. 4 BOX 15 PROCTORVILLE, OHIO 45669 PARCEL-ID 18-006-0600.000 REICH, CYRIL W. AND GLYNDA M. RT. 4, BOX 17 PROCICRVILLE, OHIO 45669 PARCEL-ID 18-006-0700.000 REICH, CYRIL W. & GLYNDA M. RT 4 BOX 17 PROCTORVILLE, OHIO 45669 PARCEL-ID 18-006-0700.222 CLARK, LECNARD W. & MARILYN J RT. 4 BOX 15 PROCTORVILLE, OHIC 45669 PARCEL-ID 18-006-0800.000 PERRY, EMCRY GENE & ESTHER C/O PERRY, ESTHER RT. 2 PROCTORVILLE, OHIO 45669 PARCEL-ID 18-006-1000.000 HODSER, CHARLES E. & BARBARA PROCTORVILLE, OHIO 45669 PARCEL-ID 18-006-1100.000 06-01-88 TRNSF FROM 18-006-11 FARMERS HOME ADMIMISTRATION 529 JACKSON PIKE GALLIPOLIS, OHIO 45669 Y PARCEL-ID 18-006-1100.000 06-01-88 TRNSF FROM 18-006-11 MODRE, JAMES W. & ADA	LAWRENCE TAX DISTRICT 18-ROME TWP-FAIRLAND DESCRIPTION LAND IMPROVEMENTS TOTAL VALUE HOMESITE VALUE LISTED BELOW 2,780 9,600 12,380 -00-00 15 FAIR PLACE SUBDIV. 0000.00A RES USE CODE 500 2,780 00 2,780 -00-00 16 FAIR PLACE SUBDIV. 0000.00A RES USE CODE 510 2,780 17,420 20,200 UNION ROME SUB SEWER ASSESSMEN T RES USE CODE 500 00 00 00 00 00 00 -00-00 17 FAIR PLACE SUBDIV. 0000.00A RES USE CODE 500 00 00 00 -00-00 17 FAIR PLACE SUBDIV. 0000.00A RES USE CODE 510 2,780 15,330 18,110 HOMESITE VALUE LISTED BELOW 2,780 15,330 18,110 15-01-22 28-720 721 PT W END P TW OF LITTLE PADDY ROAD 0012.61A AGR USE CODE 101 3,470 7,150 10,620 HOMESITE VALUE LISTED BELOW 2,120 7,150 9,270 J15-01-22 28-720 721 W END PT 100' ON RD.X400 0000.92A RES USE CODE 510 3,540 11,340 14,880 HOMESITE VALUE LISTED BELOW 2,120 7,150 9,270 J15-01-22 28-720 721 W END PT 100' ON RD.X400 0000.92A RES USE CODE 510 3,540 11,340 14,880 HOMESITE VALUE LISTED BELOW 3,540 11,340 14,880	AL ESTATE TAXES AND SPE	DECEMBER	01/20/8	INTEREST RATE PAGE NO	2473 C.D. NEWO

OWNER'S NAME MAILING ADDRESS	14 CH 105 - 1 CS	8-ROME TWP-FAIRLAND	TAXES CHARGED	DECEMBER	01/20	THERE	
	LAND IMP	PROVEMENTS TOTAL VALUE	CRANTUR RES.	TAXES	PENALTY JUNE TAXES	PENALTY TOTAL DELINQUENT	C.D. DATE MEMO
RRY, LYMAN T. & JEAN B. T 1. BOX 3	15-1-22 & 28 LESS 0.914-	720, 722 MID W1/2 BAL.49.59ACS.	a second s	A CONTRACT OF A CONTRACT	and the second sec		
ROCTORVILLE, OHIO 45669 RCEL-ID 18-006-1300.000		COM USE CODE 41	Hymax T. BER	PRILIPA	lungh de	WA WA	
	24,150	00 24,150	orginal i Dek	KY, UK+	Cucuti ) Oto	a nove	
RRY, LYMAN T., JR.	15-1-22 & 28	720, 721, 722 MID	•••••••••••••••••••••••••••••••••••••••	•••••••••••	••••••	••••••	
T. 1 BOX 7 ROCTORVILLE, OHIO 45669	W1/2 PT. 0.	91ACS. RES USE CODE 51	1			CONTRACTOR OF	
RCEL-ID 18-006-1300.001	2,140	25,540 27,680	0		CON DECEMBER	A A A A A A A A A A A A A A A A A A A	
RRY, LYMAN T, JR.	BUILDING VALU						
T. 1 BOX 7 ROCTORVILLE, CHIC 45669		RES USE CODE 500	0				
RCEL-ID 18-006-1300.002	00	00 00	0				
LLER, BETTY RUTH & ERNEST, .			•••••••••••••••••••••••••••••••••••••••	•••••••••••	••••••	••••••	•••••
T. 2 BOX 191	0015.30A	AGR USE CODE 10					
ROCTORVILLE, OHIO 45669 RCEL-ID 18-006-1400.000	3,770	00 3,77	0				
RBY RAYMOND FULLER & CAROL A T. 1 BOX 36	-00-00			•••••••••••	•••••••	••••••	
	P 0002.37A	RES USE CODE 51	1				
	2,660 HOMESITE VAL	14,200 16,860 UE LISTED BELOW	0				
	2,220	14,200 16,42	0				
LKER, ALMA • 1 BOX 30		AGR USE CODE 10	1				
RCEL-ID 18-006-1600.000	3,500	90 3,59	0				
	15-01-22 -20	21 E OF PADDY LES			••••••		
	S.50A	RES USE CODE 51	1				
RCEL-ID 18-006-1700.000	1,630						
-30-88 TRNSF FROM 18-006-170				a la stati			
WMAN, CHESTER & ALICE T. 1, BOX 33	5.50A						
RCEL-ID 18-006-1700.000	0002.72A		1	-			
-30-88 TRNSF TO 18-006-170							
WMAN, LESTER	15-01-22 28-	21 PT E OF PADDY			••••••	•••••••	• • • • • • •
T. 3 PROCTORVILLE, OH. 45669-000	0000.50A	RES USE CODE 50	1				
RCEL-ID 18-006-1800.000	260	00 26	.0	-			
							•
	A DECEMBER OF THE OWNER		-				•
							-
A/R RED FACTOR 04.0546	LAWRENCE	COUNTY	REAL ESTATE TAXES AND		ESSMENTS	TAX YEAR INTEREST RATE	-
OTH RED FACTOR 05-2538	TAX DISTRICT	18-ROME TWP-FAIRLAN	ID S.D.		01/2		
OWNER'S NAME MAILING ADDRESS	LAND IN	DESCRIPTION IPROVEMENTS TOTAL VALUE	TAXES CHARGED	DECEMBER	PENALTY JUNE TAXES	PENALTY TOTAL DELINQUENT	C.D. DATE MEMO
EWMAN, ROBERT		721 W OF PADDY RES USE CODE 51	1				
RT. 1 PROCTORVILLE, OHIO ARCEL-ID 18-007-0100.000		1,330 2,05					
ANGEL-10 10-001-0100.000		LUE LISTED BELOW					

EWMAN, LESTER	15-01-22 28-72 3	22 E PT W1/2 W	1 2/				
PROCTORVILLE, OH. 45669-000 ARCEL-ID 18-007-0300.000	0 0001.37A	AGR USE CODE	E 100				
	120						
	15-01-22 28-72	22 E PT W1/2	5 1/				
PT 1	3			PERSONAL PROPERTY AND INCOME.			
PROCTCRVILLE, OHIO		RES USE CODE	2 501				
ARCEL-ID 18-007-0400.000		00	160				
						••••••	
					1911 191		
RT 1 BOX 32 PROCTORVILLE, OHIO 45669	0000.13A	RES USE CODE					
PROCTORVILLE, UHIU 45669 PARCEL-ID 18-007-0500.000	690	1,030	1,720				
ARCEL ID TO TO TO TOTAL	HOMESITE VALU	UF LISTED BELD	OW				
	690	1,030	1,120			••••••	
NEWMAN, ALICE	15-01-22 $28-12$	22 E PI W1/2 C	C 1/				
ALANT ALIGE	35 PT 86' ON B	BIG PADDY CR.	RD.				
PROCTORVILLE. OHIO	0000.25A	RES USE CODE	2 599				
PARCEL-ID 18-007-0600.000		70					
	ATC: SALES						
	15-01-22 28-72	720 721 PT E1/2	2				
RT. 1 BOX 590	0000.25A	RES USE CODE	DE 501				
PROCTORVILLE, OHIO PARCEL-ID 18-007-0700.000	1,130	00	1,130				
				•••••••••••••••••••••••••••••••••••••••			
THOMPSON, JACK & MARGARET	15 01 22 29-72	720 721 F1/2 LB	ESS				
6325 PEARIDGE RD	6.25A	RES USE CODE	5 501				
HUNTINGTON. W. VA.							
PARCEL-ID 18-007-0800.000		00					
GILLETTE, ROBERT & GERTRUDE	15-01-22 722	EAST PART	- 100				
RT. 1 BOX 595	0039.68A	AGR USE COU	2 100				
PROCIORVILLE, OHIO 45669-00	VUA OD	00	2.680		STATE STORES		
RT. 1 BOX 595 PROCIORVILLE, OHIO 45669-000 PARCEL-ID 18-007-0801.000	2,680	00	2,011	-			
BAILES, WILLIAM H. & ROSALIE	15-01-22 722	EAST PT	_				
SAILLSY HILLING							
			ALCON ST	and the second	14(4)		
							-

-



TAX RATE 3110 AVR RED FACTOR 04.0546	LAWRENCE	GENERAL TAX LIST A	ND DUPLICATE OF REAL	ND PUBLIC U	TILITY PROP	ERTY	TAX YEAR 1988	•
	TAX DISTRICT	DESCRIPTION	AL ESTATE TAXES AND S S.D.	DECEMBER		01/20/89	EREST RATE PAGE NO 2476	
RT. 1 PROCTORVILLE, DH. 45669-00	0000.22A	RES USE CODE 501		TAXES	PENALIY	TAXES PENALTY	TOTAL C.D. DELINQUENT DATE	MEMO
PARCEL-ID 18-007-0802.000	890							
WCRKMAN, CHARLES W. 022 C/D TRANSAMERICA	-00-00 GIL LOT 1 0000.00A	LETTE SUBDIV NO 2 RES USE CODE 510	Hound int.	pt.cli				•
REAL ESTATE TAX SERVICE 6600 BUSCH BLVD, SUITE 221 COLUMBUS. CHIO 43229 PARCEL-ID 18-007-0810.000	3,660 HOMESITE VA 3,660	24,010 27,670 LUE LISTED BELOW 24,010 27,670		and the second se				
HAGER, NANCY L 082	-00-00 GIL	LETTE SUBDIV NO 2	•••••	•••••	••••••	•••••	••••••	•
C/O FIRST NATIONAL BANK OF IRONTON P. G. BOX 707 IRONTON, OHIO 45638-07	2,010 THOMESITE VA							
PARCEL-ID 18-007-0811.000 11-09-88 TRNSF FROM 18-007-08	A SALAR AND	NY AL ADDRESS AND CONTRACTOR						
HAGER ROBERT WAYNE & NANCY L	-00-00 GIL	LETTE SUBDIV NO 2	•••••					
082 C/O FIRST NATIONAL BANK OF IRONTON P. O. BOX 707	LOT 2 0000.00A	RES USE CODE 510						
PARCEL-ID 18-007-0811.000	07	00 00						
11-09-88 TRNSF TO 18-007-08	Contraction of the second							
HAGER, NANCY L ROUTE 1 BOX 629 MOLTER DRIVE PROCTORVILLE, OHIO 45669-00	-00-00 GIL LOT 3 0000.00A	RES USE CODE 500						
	1,370	Construction of the second						
HAGER ROBERT WAYNE & NANCY L RT. 1 BOX 629 PROCTORVILLE, OH. 45669 PARCEL-ID 18-007-0812.000	LOT 3 0000.00A	RES USE CODE 500	and the second second second					
11-09-88 TRNSF TO 18-007-08		ER, NANCY L						
NOTTINGHAM, KEITH & SHIRLEY RT. 1 BOX 613 PRDCTORVILLE, OH. 45669-00	-00-00 GI	RES USE CODE 500			••••••	•••••	•••••	
PARCEL-ID 18-007-0813.000	1,370	00 1,370	the state of the state	FRID		37.3		
NOTTINGHAM, KEITH & SHIRLEY RT. 1 BOX 613 PROCTORVILLE, CH. 45669-00	-00-00 GI	LETTE SUBDIV NO 2 RES USE CODE 500		••••••	•••••	•••••	••••••	••
				·				
					-			
TAX RATE A/R RED FACTOR 04.0546 OTH RED FACTOR 05.2538	LAWRENCE TAX DISTRICT	GENERAL TAX LIST COUNTY RI 18-ROME TWP-FAIRLAND	EAL ESTATE TAXES AND S	AND PUBLIC		DERTY 01/20/89	TAX YEAR 1988 ITEREST RATE PAGE NO 2477	٠
OWNER'S NAME MAILING ADDRESS	e state out she	DESCRIPTION IMPROVEMENTS TOTAL VALUE	TAXES CHARGED	DECEMBER TAXES	PENALTY	JUNE TAXES PENALT	Y TOTAL C.D. DELINQUENT DATE	
PARCEL-ID 18-007-0814.000	1,370	00 1,370						
BAME, ROBERT E. & JCYCE W. RT. 1 BOX 614 PROCTORVILLE, DH. 45669-0 PARCEL-ID 18-007-0815.000	-00-00 GI LOT 6 00 0000.00A				••••••			
BAME, ROBERT E. & JOYCE W.				••••••	••••••			

ane, nebeni er a tarte ne	107 7	and the second sec			
RT. 1 BOX 614 PROCTORVILLE, OHIO	LOT 7 0000.00A RES USE CODE 50	0			
ARCEL-ID 18-007-0816.000					
	1,370 00 1,37	0		1 1 1 1 1 1 1 1 1 1 1 1 1 1 1 1 1 1 1	The second second
AME, ROBERT E. & JOYCE W.	-00-00 GILLETTE SUBDIV NO. 2				
RT. 1 BOX 614	LOT 8				
PROCTORVILLE. OHIO	0000.00A RES USE CODE 50	0			
ARCEL-ID 18-007-0817.000	1,370 00 1,37	0			
	1,510 00	•			
			••••••••••••••••••		
AME, ROBERT E. & JOYCE W.	-00-00 GILLETTE SUBDIV NO. 2				
RT. 1 BOX 614	LOT 9				
PROCTORVILLE, OHIO	0000.00A RES USE CODE 50	0			
ARCEL-ID 18-007-0818.000	1,370 00 1,37	0			
ARVIS, WILMA	-00-00 GILLETTE SUBDIV NO. 2		1.0.1.2.1.1.1.1.1.1		
	LOTS 10 & E1/2 OF 11	0			
PROCTORVILLE, OHIO 45669-000	0000.00A RES 052 0002 00				
ARCEL-ID 18-007-0819.000	2,010 00 2,01	0	1. 1. 1. 1. 1. 1. 1. 1. 1. 1. 1. 1. 1. 1		
	HOMESITE VALUE LISTED BELOW				
	00-00 CILLETTE SUBDLY NO. 2		COLUMN REAL PROPERTY		
ARVIS, WILMA	-00-00 GILLETTE SUBDIV NO. 2 LOTS 12 & W1/2 OF 11 0000.00A RES USE CODE 51		11 1 1 1 1 1 1 1 1 1 1 1 1 1 1 1 1 1 1		
RT. 1 BOX 628	0000.00A RES USE CODE 51	.0			
ARCEL- ID 18-007-0820.000					
ARCEL-10 10 001	2,010 14,880 16,89	0			
	HOMESITE VALUE LISTED BELOW 2,010 14,880 16,89	0			
and the second se					
DICHARD P.	-00-00 GILLETTE SUBDIV NO.2				
1 DOV 627	LUI 15				
PROCTORVILLE. CHIC 45669-000	0000.00A RES USE CODE 51	.0			
PARCEL-ID 18-007-0821.000	1,370 21,250 22,62	20	10. 10 E E E E E E E E		
	UDMESTTE VALUE LISTED BELOW				
	1,370 21,250 22,62	0			
				A TANK A PARTY AND	
CTHART. RICHARD P.	-00-00 GILLETTE SUBDIV NO. 2				
: 007 427	LOT 14 0000.00A RES USE CODE 50	0			
PROCTORVILLE. OHIO 45669-000				and the second s	
PARCEL-ID 18-007-0822.000	1,370 00 1,37	10			
	HOMESITE VALUE LISTED BELOW			CONTRACTOR OF CONTRACT	
			STREET PROPERTY		
			and the second sec		





-

OWNER'S NAME MAILING ADDRESS	DESCRIPTION	TAXES CHARGED DECEMBER	01/20/89 INTE	PAGE NO 2478		
MAILING AUURESS	LAND IMPROVEMENTS TOTAL VALUE	TAXES CHARGED TAXES	PENALTY JUNE PENALTY	TOTAL C.D. MEMO	,	
DRGAN, MCCLELLAN AND JOYCE	-00-00 GILLETTE SUBDIV NO. 2					
RT. 1 BOX 6268 PROCTORVILLE, OHIO 45669-000 ARCEL-ID 18-007-0823.000	LOT 15					
NCEL-10 10-007-0023.000	940 00 940					
CRGAN, MCCLELLAN AND JOYCE	-00-00 GILLETTE SUBDIV NO. 2	•••••••••••••••••••••••••••••••••••••••	•••••••	••••••		
PROCTORVILLE, OHIO 45669-000 ARCEL-ID 18-007-0824.000	LOT 16 0000.00A RES USE CODE 510					
	1,370 14,190 15,560 HOMESITE VALUE LISTED BELOW					
DRGAN, MCCLELLAND AND JOYCE	1,370 14,190 15,560 -00-00 GILLETTE SUBDIV ND. 2	•••••••••••••••••••••••••••••••••••••••				
RT. 1 BOX 6268 PROCTORVILLE, OHIO 45669-000 ARCEL-ID 18-007-0825.000	LOT 17					
NCEL-10 10-001-0025.000	940 00 940					
ANKENSHIP, DREAMA J. RT. 1	-00-00 GILLETTE SUBDIV NO. 2 LOT 18	•••••••••••••••••••••••••••••••••••••••	•••••••	••••••••		
ROCTORVILLE, OHIO ARCEL-ID 18-007-0826.000	0000.00A RES USE CODE 520					
	1,370 14,060 15,430					
ANKENSHIP, DREAMA J. RT. 1	-00-00 GILLETTE SUBDIV NO. 2 LOT 19	•••••••••••••••••••••••••••••••••••••••	•••••••••••••••••••••••••••••••••••••••			
PROCTORVILLE, OHIO 45669 ARCEL-ID 18-007-0827.000	0000.00A RES USE CODE 500					
	1,370 00 1,370 HOMESITE VALUE LISTED BELOW					
ANKENSHIP, KENNETH AND DRE	-00-00 GILLETTE SUBDIV NO. 2 LOT 20	••••••	•••••••••••••••••••••••••••••••••••••••	••••••		
R.R. 1 BOX 378-A MOLTER PROCTCRVILLE, OHIO 45669 ARCEL-ID 18-007-0828.000	0000.00A RES USE CODE 500					
	1,370 00 1,370					
DWE, CHARLES A. AND LYNN 022	-00-00 GILLETTE SUBDIV NO. 2 LOT 21					
C/O TRANSAMERICA REAL ESTATE TAX SERVICE	0000.00A RES USE CODE 510					
6600 BUSCH BLVD,SUITE 221 COLUMBUS. OHIO 43229 ARCEL-ID 18-007-0829.000	1,370 14,730 16,100 HOMESITE VALUE LISTED BELOW 1,370 14,730 16,100					
DWE, CHARLES A. & LYNN	-00-00 GILLETTE SUBDIV NO. 2	•••••••••••••••••••••••••••••••••••••••	•••••••••••••••••••••••••••••••••••••••			
022 C/O TRANSAMERICA REAL ESTATE TAX SERVICE	LOT 22 0000.00A RES USE CODE 500					
5600 BUSCH BLVD, SUITE 221COLUMBUS. OHIO43229	1,370 00 1,370					
ARCEL-ID 18-007-0830.000		•••••••••••••••••••••••••••••••••••••••		••••••		
TAX RATE		AND DUPLICA OF REAL AND PUBLIC		TAX YEAR 1988		
A/R RED FACTOR 04.0546 OTH RED FACTOR 05.2538	LAWRENCE COUNTY RE TAX DISTRICT 18-ROME TWP-FAIRLAND DESCRIPTION	EAL ESTATE TAXES AND SPECIAL ASS	ESSMENTS 01/20/89	TAX YEAR 1988 REST RATE PAGE NO 2479 TOTAL DELINQUENT DATE MEMO	0	
A/R RED FACTOR 04.0546 OTH RED FACTOR 05.2538 OWNER'S NAME MAILING ADDRESS	LAWRENCE COUNTY RE TAX DISTRICT 18-ROME TWP-FAIRLAND DESCRIPTION LAND IMPROVEMENTS TOTAL VALUE	EAL ESTATE TAXES AND SPECIAL ASS S.D. DECEMBER	ESSMENTS 01/20/89	REST RATE PAGE NO 2479	0	
A/R RED FACTOR 04.0546 OTH RED FACTOR 05.2538 OWNER'S NAME MAILING ADDRESS STEP, ROBERT D. & MILDRED A. P.O. BOX 564	LAWRENCE COUNTY RE TAX DISTRICT 18-ROME TWP-FAIRLAND DESCRIPTION	EAL ESTATE TAXES AND SPECIAL ASS S.D. TAXES CHARGED DECEMBER TAXES	ESSMENTS 01/20/89	REST RATE PAGE NO 2479	0	
A/R RED FACTOR 04.0546 OTH RED FACTOR 05.2538 OWNER'S NAME MAILING ADDRESS STEP, ROBERT D. & MILDRED A.	LAWRENCE TAX DISTRICT 18-ROME TWP-FAIRLAND DESCRIPTION LAND IMPROVEMENTS TOTAL VALUE -00-00 GILLETTE SUBDIV NO. 2 LOT 23 0000.00A RES USE CODE 510 1,370 19,250 20,620	EAL ESTATE TAXES AND SPECIAL ASS S.D. TAXES CHARGED DECEMBER TAXES	ESSMENTS 01/20/89	REST RATE PAGE NO 2479	0	
A/R RED FACTOR 04.0546 OTH RED FACTOR 05.2538 OWNER'S NAME MAILING ADDRESS STEP, ROBERT D. & MILDRED A. P.O. BOX 564 PROCTORVILLE, OHIO ARCEL-ID 18-007-0831.000	LAWRENCE TAX DISTRICT 18-ROME TWP-FAIRLAND DESCRIPTION LAND IMPROVEMENTS TOTAL VALUE -00-00 GILLETTE SUBDIV NO. 2 LOT 23 0000.00A RES USE CODE 510 1,370 19,250 20,620 HOMESITE VALUE LISTED BELOW 1,370 19,250 20,620	EAL ESTATE TAXES AND SPECIAL ASS S.D. TAXES CHARGED DECEMBER TAXES	ESSMENTS 01/20/89	REST RATE PAGE NO 2479	0	
A/R RED FACTOR 04.0546 OTH RED FACTOR 05.2538 OWNER'S NAME MAILING ADDRESS STEP, ROBERT D. & MILDRED A. P.O. BOX 564 PROCTORVILLE, OHIO ARCEL-ID 18-007-0831.000 STEP, ROBERT D. & MILDRED A. P.C. BOX 564	LAWRENCE TAX DISTRICT 18-ROME TWP-FAIRLAND DESCRIPTION LAND IMPROVEMENTS TOTAL VALUE -00-00 GILLETTE SUBDIV NO. 2 LOT 23 0000.00A RES USE CODE 510 1,370 19,250 20,620 HOMESITE VALUE LISTED BELOW 1,370 19,250 20,620 -00-00 GILLETTE SUBDIV NO. 2 LOT 24	EAL ESTATE TAXES AND SPECIAL ASS S.D. TAXES CHARGED DECEMBER TAXES	ESSMENTS 01/20/89	REST RATE PAGE NO 2479	0	
A/R RED FACTOR 04.0546 OTH RED FACTOR 05.2538 OWNER'S NAME MAILING ADDRESS STEP, ROBERT D. & MILDRED A. P.O. BOX 564 PROCTORVILLE, OHIO PARCEL-ID 18-007-0831.000	LAWRENCE TAX DISTRICT 18-ROME TWP-FAIRLAND DESCRIPTION LAND IMPROVEMENTS TOTAL VALUE -00-00 GILLETTE SUBDIV ND. 2 LOT 23 0000.00A RES USE CODE 510 1,370 19,250 20,620 HOMESITE VALUE LISTED BELOW 1,370 19,250 20,620 -00-00 GILLETTE SUBDIV NO. 2	EAL ESTATE TAXES AND SPECIAL ASS S.D. TAXES CHARGED DECEMBER TAXES	ESSMENTS 01/20/89	REST RATE PAGE NO 2479	2	
A/R RED FACTOR 04.0546 OTH RED FACTOR 05.2538 OWNER'S NAME MAILING ADDRESS STEP, ROBERT D. & MILDRED A. PROCTORVILLE, OHIO ARCEL-ID 18-007-0831.000 STEP, ROBERT D. & MILDRED A. P.C. BOX 564 PROCTORVILLE, OHIO ARCEL-ID 18-007-0832.000	LAWRENCE TAX DISTRICT 18-ROME TWP-FAIRLAND DESCRIPTION LAND IMPROVEMENTS TOTAL VALUE -00-00 GILLETTE SUBDIV NO. 2 LOT 23 0000.00A RES USE CODE 510 1,370 19,250 20,620 HOMESITE VALUE LISTED BELOW 1,370 19,250 20,620 -00-00 GILLETTE SUBDIV NO. 2 LOT 24 0000.00A RES USE CODE 500 1,370 00 1,370	EAL ESTATE TAXES AND SPECIAL ASS S.D. TAXES CHARGED DECEMBER TAXES	ESSMENTS 01/20/89	REST RATE PAGE NO 2479	2	
A/R RED FACTOR 04.0546 OTH RED FACTOR 05.2538 OWNER'S NAME MAILING ADDRESS STEP, ROBERT D. & MILDRED A. P.O. BOX 564 PROCTORVILLE, OHIO ARCEL-ID 18-007-0831.000 STEP, ROBERT D. & MILDRED A. P.O. BOX 564 PROCTORVILLE, OHIO ARCEL-ID 18-007-0832.000 MARRIS, RAYMOND MCDONALD JR.	LAWRENCE TAX DISTRICT         COUNTY RE 18-ROME TWP-FAIRLAND           DESCRIPTION           LAND         IMPROVEMENTS         TOTAL VALUE           -00-00 GILLETTE SUBDIV NO. 2         10000.000         20,620           LOT 23         0000.000         RES USE CODE         510           1,370         19,250         20,620           HOMESITE VALUE LISTED BELOW         1,370         19,250         20,620           -00-00 GILLETTE SUBDIV NO. 2         20,620         20,620           -00-00 GILLETTE SUBDIV NO. 2         107 24         0000.00A         RES USE CODE         500           1,370         00         1,370         1,370         1,370         20,620           -00-00 GILLETTE SUBDIV NO. 2         20,620         20,620         20,620         20,620           -00-00 GILLETTE SUBDIV NO. 2         20,620         20,620         20,620         20,620           -00-00 GILLETTE SUBDIV NO. 2         20,620         20,620         20,620         20,620           -00-00 GILLETTE SUBDIV NO. 2         20,620         20,620         20,620         20,620           -00-00 GILLETTE SUBDIV NO. 2         20,620         20,620         20,620         20,620           0000.00A         RES USE CODE 500         1,370 <td>EAL ESTATE TAXES AND SPECIAL ASS S.D. TAXES CHARGED DECEMBER TAXES</td> <td>ESSMENTS 01/20/89</td> <td>REST RATE PAGE NO 2479</td> <td>2</td>	EAL ESTATE TAXES AND SPECIAL ASS S.D. TAXES CHARGED DECEMBER TAXES	ESSMENTS 01/20/89	REST RATE PAGE NO 2479	2	
A/R RED FACTOR 04.0546 OTH RED FACTOR 05.2538 OWNER'S NAME MAILING ADDRESS STEP, ROBERT D. & MILDRED A. P.O. BOX 564 PROCTORVILLE, OHIO ARCEL-ID 18-007-0831.000 STEP, ROBERT D. & MILDRED A. P.C. BOX 564 PROCTORVILLE, OHIO ARCEL-ID 18-007-0832.000	LAWRENCE TAX DISTRICT         COUNTY RE 18-ROME TWP-FAIRLAND           DESCRIPTION           LAND         IMPROVEMENTS         TOTAL VALUE           -00-00 GILLETTE SUBDIV NO. 2         10000.000         20,620           LOT 23         0000.000         RES USE CODE         510           1,370         19,250         20,620           HOMESITE VALUE LISTED BELOW         1,370         19,250         20,620           -00-00 GILLETTE SUBDIV NO. 2         20,620         20,620           -00-00 GILLETTE SUBDIV NO. 2         20,620         20,620           -00-00 GILLETTE SUBDIV NO. 2         1,370         19,250         20,620           -00-00 GILLETTE SUBDIV NO. 2         20,620         20,620         20,620           -00-00 GILLETTE SUBDIV NO. 2         20,000         20,620         20,620           1,370         00         1,370         20,620         20,620           0000.00A         RES USE CODE 500         1,370         20,620         20,620	EAL ESTATE TAXES AND SPECIAL ASS S.D. TAXES CHARGED DECEMBER TAXES	ESSMENTS 01/20/89	REST RATE PAGE NO 2479		
A/R RED FACTOR 04.0546 OTH RED FACTOR 05.2538 OWNER'S NAME MAILING ADDRESS STEP, ROBERT D. & MILDRED A. P.O. BOX 564 PROCTORVILLE, OHIO ARCEL-ID 18-007-0831.000 STEP, ROBERT D. & MILDRED A. P.C. BOX 564 PROCTORVILLE, OHIO ARCEL-ID 18-007-0832.000 ARRIS, RAYMOND MCDONALD JR. 6 DOROTHY MAE RT. 1 BOX 622 PROCTORVILLE, OHIO 45669-000 PARCEL-ID 18-007-0833.000	LAWRENCE TAX DISTRICT 18-ROME TWP-FAIRLAND DESCRIPTION LAND IMPROVEMENTS TOTAL VALUE -00-00 GILLETTE SUBDIV NO. 2 LOT 23 0000.00A RES USE CODE 510 1,370 19,250 20,620 HOMESITE VALUE LISTED BELOW 1,370 19,250 20,620 -00-00 GILLETTE SUBDIV NO. 2 LOT 24 0000.00A RES USE CODE 500 1,370 00 1,370 6 -00-00 GILLETTE SUBDIV NO. 2 LOT 25 0000.00A RES USE CODE 510 0 1,370 25,700 27,070 HOMESITE VALUE LISTED BELOW 1,370 25,700 27,070	EAL ESTATE TAXES AND SPECIAL ASS S.D. TAXES CHARGED DECEMBER TAXES	ESSMENTS 01/20/89	REST RATE PAGE NO 2479		
A/R RED FACTOR 04.0546 OTH RED FACTOR 05.2538 OWNER'S NAME MAILING ADDRESS STEP, ROBERT D. & MILDRED A. P.O. BOX 564 PROCTORVILLE, OHIO ARCEL-ID 18-007-0831.000 STEP, ROBERT D. & MILDRED A. P.O. BOX 564 PROCTORVILLE, OHIC ARCEL-ID 18-007-0832.000 ARRIS, RAYMOND MCDONALD JR. PROCTORVILLE, OHIO 45669-001 PARCEL-ID 18-007-0833.000 MARRIS, RAYMOND MCDONALD JR. DOROTHY MAE RT. 1 BOX 622 PROCTORVILLE, OHIO 45669-001 PARCEL-ID 18-007-0833.000	LAWRENCE TAX DISTRICT         COUNTY RE 18-ROME TWP-FAIRLAND           DESCRIPTION           LAND         IMPROVEMENTS         TOTAL VALUE           -00-00 GILLETTE SUBDIV NO. 2         0000.00A         RES USE CODE 510           1,370         19,250         20,620           HOMESITE VALUE LISTED BELOW         1,370         19,250         20,620           -00-00 GILLETTE SUBDIV NO. 2         LOT 24         0000.00A         RES USE CODE 500           1,370         19,250         20,620         -00-00 GILLETTE SUBDIV NO. 2         LOT 24           0000.00A         RES USE CODE 500         1,370         00         1,370           6         -00-00 GILLETTE SUBDIV NO. 2         LOT 25         0000.00A         RES USE CODE 510           00         1,370         25,700         27,070         HOMESITE VALUE LISTED BELOW           1,370         25,700         27,070         1,070         27,070           6         -00-00 GILLETTE SUBDIV NO. 2         20,070         27,070           6         -00-00 GILLETTE SUBDIV NO. 2         2         000         27,070           6         -00-00 GILLETTE SUBDIV NO. 2         2         0         27,070	EAL ESTATE TAXES AND SPECIAL ASS S.D. TAXES CHARGED DECEMBER TAXES	ESSMENTS 01/20/89	REST RATE PAGE NO 2479		
A/R RED FACTOR 04.0546 OTH RED FACTOR 05.2538 OWNER'S NAME MAILING ADDRESS STEP, ROBERT D. & MILDRED A. P.O. BOX 564 PROCTORVILLE, OHIO ARCEL-ID 18-007-0831.000 STEP, ROBERT D. & MILDRED A. P.C. BOX 564 PROCTORVILLE, OHIO ARCEL-ID 18-007-0832.000 ARREIS, RAYMOND MCDONALD JR. DOROTHY MAE RT. 1 BCX 622 PROCTORVILLE, OHIO 45669-000 ARCEL-ID 18-007-0833.000 HARRIS, RAYMOND MCDONALD JR. DOROTHY MAE RT. 1 BOX 622 PROCTORVILLE, OHIO 45669-000 ARCEL-ID 18-007-0833.000	LAWRENCE TAX DISTRICT         COUNTY RE 18-ROME TWP-FAIRLAND           DESCRIPTION           LAND         IMPROVEMENTS         TOTAL VALUE           -00-00 GILLETTE SUBDIV NO. 2         0000.00A         RES USE CODE 510           1,370         19,250         20,620           HOMESITE VALUE LISTED BELOW         1,370         19,250         20,620           -00-00 GILLETTE SUBDIV NO. 2         LOT 24         0000.00A         RES USE CODE 500           1,370         19,250         20,620         -00-00 GILLETTE SUBDIV NO. 2         LOT 24           0000.00A         RES USE CODE 500         1,370         00         1,370           6         -00-00 GILLETTE SUBDIV NO. 2         LOT 25         0000.00A         RES USE CODE 510           00         1,370         25,700         27,070         HOMESITE VALUE LISTED BELOW           1,370         25,700         27,070         1,070         27,070           6         -00-00 GILLETTE SUBDIV NO. 2         20,070         27,070           6         -00-00 GILLETTE SUBDIV NO. 2         2         000         27,070           6         -00-00 GILLETTE SUBDIV NO. 2         2         0         27,070	EAL ESTATE TAXES AND SPECIAL ASS S.D. TAXES CHARGED DECEMBER TAXES	ESSMENTS 01/20/89	REST RATE PAGE NO 2479		
A/R RED FACTOR 04.0546 OTH RED FACTOR 05.2538 OWNER'S NAME MAILING ADDRESS STEP, ROBERT D. & MILDRED A. P.O. BOX 564 PROCTORVILLE, OHIO ARCEL-ID 18-007-0831.000 STEP, ROBERT D. & MILDRED A. P.O. BOX 564 PROCTORVILLE, OHIO ARCEL-ID 18-007-0832.000 ARRIS, RAYMOND MCDONALD JR. DOROTHY MAE RT. 1 BOX 622 PROCTORVILLE, OHIO 45669-000 PARCEL-ID 18-007-0833.000 HARRIS, RAYMOND MCDONALD JR. BOX 622 PROCTORVILLE, OHIO 45669-000 PARCEL-ID 18-007-0833.000	LAWRENCE TAX DISTRICT         COUNTY RE 18-ROME TWP-FAIRLAND           DESCRIPTION           LAND           LAND           DESCRIPTION           LAND           LAND           IMPROVEMENTS         TOTAL VALUE           LAND           LOT 23           0000.00A           RES USE CODE           LOT 24           0000.00A           RES USE CODE           LOT 25           0000.00A           LAND           LOT 25,700           27,070           LOT 26           0000.00A <td cols<="" td=""><td>EAL ESTATE TAXES AND SPECIAL ASS S.D. TAXES CHARGED DECEMBER TAXES</td><td>ESSMENTS 01/20/89</td><td>REST RATE PAGE NO 2479</td><td></td></td>	<td>EAL ESTATE TAXES AND SPECIAL ASS S.D. TAXES CHARGED DECEMBER TAXES</td> <td>ESSMENTS 01/20/89</td> <td>REST RATE PAGE NO 2479</td> <td></td>	EAL ESTATE TAXES AND SPECIAL ASS S.D. TAXES CHARGED DECEMBER TAXES	ESSMENTS 01/20/89	REST RATE PAGE NO 2479	
A/R RED FACTOR 04.0546 OTH RED FACTOR 05.2538 OWNER'S NAME MAILING ADDRESS STEP, ROBERT D. & MILDRED A. P.O. BOX 564 PROCTORVILLE, OHIO ARCEL-ID 18-007-0831.000 STEP, ROBERT D. & MILDRED A. P.C. BOX 564 PROCTORVILLE, OHIO PARCEL-ID 18-007-0832.000 ARREIS, RAYMOND MCDONALD JR. DOROTHY MAE RT. 1 BOX 622 PROCTORVILLE, OHIO 45669-000 PARCEL-ID 18-007-0833.000 MARRIS, RAYMOND MCDONALD JR. MARRIS, RAYMOND MCDONALD JR. DOROTHY MAE RT. 1 BOX 622 PROCTORVILLE, OHIO 45669-000 PARCEL-ID 18-007-0833.000 MARRIS, RAYMOND MCDONALD JR. DOROTHY MAE RT. 1 BOX 622 PROCTORVILLE, OHIO 45669-000 PARCEL-ID 18-007-0834.000	LAWRENCE TAX DISTRICT         COUNTY RE 18-ROME TWP-FAIRLAND           DESCRIPTION           LAND         IMPROVEMENTS         TOTAL VALUE           -00-00 GILLETTE SUBDIV NO. 2         10000.00A         RES USE CODE         510           1,370         19,250         20,620         20,620           HOMESITE VALUE LISTED BELOW         1,370         19,250         20,620           -00-00 GILLETTE SUBDIV NO. 2         20,070           -00-00 GILLETTE SUBDIV NO. 2         2000           -00-00 GILLETTE SUBDIV NO. 2	EAL ESTATE TAXES AND SPECIAL ASS S.D. TAXES CHARGED DECEMBER TAXES	ESSMENTS 01/20/89	REST RATE PAGE NO 2479		
A/R RED FACTOR 04.0546 OTH RED FACTOR 05.2538 OWNER'S NAME MAILING ADDRESS STEP, ROBERT D. & MILDRED A. P.O. BOX 564 PROCTORVILLE, OHIO ARCEL-ID 18-007-0831.000 STEP, ROBERT D. & MILDRED A. P.C. BOX 564 PROCTORVILLE, OHIC ARCEL-ID 18-007-0832.000 MARRIS, RAYMOND MCDONALD JR. DOROTHY MAE RT. 1 BOX 622 PROCTORVILLE, OHIO 45669-000 DARCEL-ID 18-007-0833.000 MARRIS, RAYMOND MCDONALD JR. ARCEL-ID 18-007-0833.000 MARRIS, RAYMOND MCDONALD JR. DOROTHY MAE RT. 1 BOX 622 PROCTORVILLE, OHIO 45669-000 DARCEL-ID 18-007-0835.000	LAWRENCE TAX DISTRICT         COUNTY RE 18-ROME TWP-FAIRLAND           DESCRIPTION           LAND         IMPROVEMENTS         TOTAL VALUE           -00-00         GILLETTE SUBDIV NO. 2           LOT 23         0000.00A         RES USE CODE 510           1,370         19,250         20,620           HOMES ITE VALUE LISTED BELOW           1,370         19,250         20,620           -00-00         GILLETTE SUBDIV NO. 2         2           LOT 24         0000.00A         RES USE CODE 500           1,370         00         1,370           6         -00-00         GILLETTE SUBDIV NO. 2           LOT 25         0000.00A         RES USE CODE 510           00         1,370         27,070           HOMESITE VALUE LISTED BELOW         1,370         27,070           1,370         25,700         27,070           CO-00 GILLETTE SUBDIV NO. 2         2         2           00         1,370         00         1,370           G         -00-00 GILLETTE SUBDIV NO. 2         2         000           G         -00-00 GILLETTE SUBDIV NO. 2         2         000	EAL ESTATE TAXES AND SPECIAL ASS S.D. TAXES CHARGED DECEMBER TAXES	ESSMENTS 01/20/89	REST RATE PAGE NO 2479		
A/R RED FACTOR 04.0546 OTH RED FACTOR 05.2538 OWNER'S NAME MAILING ADDRESS STEP, ROBERT D. & MILDRED A. P.O. BOX 564 PROCTORVILLE, OHIO ARCEL-ID 18-007-0831.000 STEP, ROBERT D. & MILDRED A. P.C. BOX 564 PROCTORVILLE, OHIC ARCEL-ID 18-007-0832.000 CARRIS, RAYMOND MCDONALD JR. ARRIS, RAYMOND MCDONALD JR. DOROTHY MAE RT. 1 BCX 622 PROCTORVILLE, OHIO 45669-000 ARCEL-ID 18-007-0833.000 MARRIS, RAYMOND MCDONALD JR. DOROTHY MAE RT. 1 BOX 622 PROCTORVILLE, OHIO 45669-000 MARRIS, RAYMOND MCDONALD JR. DOROTHY MAE RT. 1 BOX 622 PROCTORVILLE, OHIO 45669-000 MARRIS, RAYMOND MCDONALD JR. DOROTHY MAE RT. 1 BOX 622 PROCTORVILLE, OHIO 45669-000 MARRIS, RAYMOND MCDONALD JR. MARRIS, RAYMOND MCDONALD JR. MARRIS, RAYMOND MCDONALD JR. MARRIS, RAYMOND MCDONALD JR. ELLIS, RONALD LEE & VERNA V.	LAWRENCE TAX DISTRICT         COUNTY RE 18-ROME TWP-FAIRLAND           DESCRIPTION           LAND         IMPROVEMENTS         TOTAL VALUE           -00-00 GILLETTE SUBDIV ND. 2         107 23         0000.00A         RES USE CODE 510           1,370         19,250         20,620         0.620           HOMESITE VALUE LISTED BELOW         1,370         19,250         20,620           -00-00 GILLETTE SUBDIV NO. 2         LOT 24         0000.00A         RES USE CODE 500           1,370         19,250         20,620         -00-00 GILLETTE SUBDIV NO. 2         2           LOT 24         0000.00A         RES USE CODE 500         1,370         2           000         1,370         00         1,370         2           LOT 25         0000.00A         RES USE CODE 510         00           1,370         25,700         27,070         27,070           C         -00-00 GILLETTE SUBDIV NO. 2         2         00         2           LOT 26         0000.00A         RES USE CODE 500         00           1,370         00         1,370         1,370         2           LOT 27         0000.00A         RES USE CODE 500         00         1,370           000         1,	EAL ESTATE TAXES AND SPECIAL ASS S.D. TAXES CHARGED DECEMBER TAXES	ESSMENTS 01/20/89	REST RATE PAGE NO 2479		
A/R RED FACTOR 04.0546 OTH RED FACTOR 05.2538 OWNER'S NAME MAILING ADDRESS STEP, ROBERT D. & MILDRED A. P.O. BOX 564 PROCTORVILLE, OHIO ARCEL-ID 18-007-0831.000 STEP, ROBERT D. & MILDRED A. P.C. BOX 564 PROCTORVILLE, OHIC ARCEL-ID 18-007-0832.000 MARRIS, RAYMOND MCDONALD JR. DOROTHY MAE RT. 1 BOX 622 PROCTORVILLE, OHIO 45669-000 ARCEL-ID 18-007-0833.000 MARRIS, RAYMOND MCDONALD JR. DOROTHY MAE RT. 1 BOX 622 PROCTORVILLE, OHIO 45669-000 ARCEL-ID 18-007-0834.000 MARRIS, RAYMOND MCDONALD JR. DOROTHY MAE RT. 1 BOX 622 PROCTORVILLE, OHIO 45669-000 ARCEL-ID 18-007-0834.000 MARRIS, RAYMOND MCDONALD JR. DOROTHY MAE RT. 1 BOX 622 PROCTORVILLE, OHIO 45669-000 PARCEL-ID 18-007-0835.000	LAWRENCE TAX DISTRICT         COUNTY RE 18-ROME TWP-FAIRLAND           DESCRIPTION         DESCRIPTION           LAND         IMPROVEMENTS         TOTAL VALUE           -00-00 GILLETTE SUBDIV NO. 2         10000.00A         RES USE CODE 510           1,370         19,250         20,620           HOMES ITE VALUE LISTED BELOW         1,370         19,250         20,620           -00-00 GILLETTE SUBDIV NO. 2         LOT 24         0000.00A         RES USE CODE 500           1,370         19,250         20,620         -00-00 GILLETTE SUBDIV NO. 2         LOT 24           0000.00A         RES USE CODE 500         1,370         19,700         27,070           6         -00-00 GILLETTE SUBDIV NO. 2         LOT 25,000         27,070           0000.00A         RES USE CODE 510         000         1,370         27,070           6         -00-00 GILLETTE SUBDIV NO. 2         LOT 26,000         27,070         27,070           6         -00-00 GILLETTE SUBDIV NO. 2         LOT 26,000         00         1,370         00         1,370           6         -00-00 GILLETTE SUBDIV NO. 2         LOT 27,000         1,370         00         1,370           6         -00-00 GILLETTE SUBDIV NO. 2         LOT 27,000         00         <	EAL ESTATE TAXES AND SPECIAL ASS S.D. TAXES CHARGED DECEMBER TAXES	ESSMENTS 01/20/89	REST RATE PAGE NO 2479		
A/R RED FACTOR 04.0546 OTH RED FACTOR 05.2538 STEP, ROBERT D. & MILDRED A. P.O. BOX 564 PROCTORVILLE, OHIO ARCEL-ID 18-007-0831.000 STEP, ROBERT D. & MILDRED A. P.C. BOX 564 PROCTORVILLE, OHIO ARCEL-ID 18-007-0832.000 ARRIS, RAYMOND MCDONALD JR. ARCEL-ID 18-007-0833.000 MARRIS, RAYMOND MCDONALD JR. ARCEL-ID 18-007-0833.000 MARRIS, RAYMOND MCDONALD JR. ARCEL-ID 18-007-0833.000 MARRIS, RAYMOND MCDONALD JR. ARCEL-ID 18-007-0833.000 MARRIS, RAYMOND MCDONALD JR. ARCEL-ID 18-007-0835.000 MARRIS, RAYMOND MCDONALD JR.	LAWRENCE TAX DISTRICT         COUNTY RE 18-ROME TWP-FAIRLAND           DESCRIPTION           LAND         IMPROVEMENTS         TOTAL VALUE           -00-00         GILLETTE SUBDIV NO. 2           LOT 23         0000.00A         RES USE CODE 510           1,370         19,250         20,620           HOMES ITE VALUE LISTED BELOW           1,370         19,250         20,620           -00-00         GILLETTE SUBDIV NO. 2         2           LOT 24         0000.00A         RES USE CODE 500           1,370         19,250         20,620           -00-00         GILLETTE SUBDIV NO. 2         2           LOT 24         0000.00A         RES USE CODE 500           1,370         00         1,370           6         -00-00         GILLETTE SUBDIV NO. 2           LOT 25         0000.00A         RES USE CODE 500           00         1,370         00         1,370           6         -00-00         GILLETTE SUBDIV NO. 2         2           LOT 26         0000.00A         RES USE CODE 500         00           1,370         00         1,370         0         1,370	EAL ESTATE TAXES AND SPECIAL ASS S.D. TAXES CHARGED DECEMBER TAXES 	ESSMENTS 01/20/89	REST RATE PAGE NO 2479		
A/R RED FACTOR 04.0546 OTH RED FACTOR 05.2538 STEP, ROBERT D. & MILDRED A. P.O. BOX 564 PROCTORVILLE, OHIO ARCEL-ID 18-007-0831.000 STEP, ROBERT D. & MILDRED A. P.C. BOX 564 PROCTORVILLE, OHIC ARCEL-ID 18-007-0832.000 ARRIS, RAYMOND MCDONALD JR. ARCEL-ID 18-007-0833.000 ARRIS, RAYMOND MCDONALD JR. ARCEL-ID 18-007-0833.000	LAWRENCE TAX DISTRICT         COUNTY RE 18-ROME TWP-FAIRLAND           DESCRIPTION           LAND         IMPROVEMENTS         TOTAL VALUE           -00-00         GILLETTE SUBDIV NO. 2           LOT 23         0000.00A         RES USE CODE 510           1,370         19,250         20,620           HOMESITE         VALUE LISTED BELOW         1,370         19,250         20,620           -00-00         GILLETTE SUBDIV NO. 2         LOT 24         0000.00A         RES USE CODE         500           0000.00A         RES USE CODE         500         1,370         00         1,370           Corr 24         0000.00A         RES USE CODE         510           000         1,370         00         1,370           Corr 25         0000.00A         RES USE CODE         510           00         1,370         27,070         27,070           Corr 00         GILLETTE         SUBDIV NO. 2         2           LOT 26         0000.00A         RES USE CODE         500           00         1,370         00         1,370           Corr 27         0000.00A         RES USE CODE         500           00	EAL ESTATE TAXES AND SPECIAL ASS S.D. TAXES CHARGED DECEMBER TAXES 	ESSMENTS 01/20/89	REST RATE PAGE NO 2479		
A/R RED FACTOR 04.0546 OTH RED FACTOR 05.2538 STEP, ROBERT D. & MILDRED A. P.O. BOX 564 PROCTORVILLE, OHIO ARCEL-ID 18-007-0831.000 STEP, ROBERT D. & MILDRED A. P.O. BOX 564 PROCTORVILLE, OHIC ARCEL-ID 18-007-0832.000 ARR IS, RAYMOND MCDONALD JR. DROTHY MAE RT. 1 BOX 622 PROCTORVILLE, OHIO 45669-000 ARCEL-ID 18-007-0833.000 MARRIS, RAYMOND MCDONALD JR. DROTHY MAE RT. 1 BOX 622 PROCTORVILLE, OHIO 45669-000 ARCEL-ID 18-007-0833.000 MARRIS, RAYMOND MCDONALD JR. DROTHY MAE RT. 1 BOX 622 PROCTORVILLE, OHIO 45669-000 ARCEL-ID 18-007-0835.000 MARRIS, RAYMOND MCDONALD JR. DOROTHY MAE RT. 1 BOX 622 PROCTORVILLE, OHIO 45669-00 PARCEL-ID 18-007-0835.000 MARRIS, RONALD LEE & VERNA V. RT. 1 BOX 619 HIGHLAND PROCTORVILLE, OHIO 45669-00 PARCEL-ID 18-007-0835.000	LAWRENCE TAX DISTRICT         COUNTY RE 18-ROME TWP-FAIRLAND           DESCRIPTION           LAND         IMPROVEMENTS         TOTAL VALUE           -00-00 GILLETTE SUBDIV NO. 2           LOT 23           0000.00A         RES USE CODE         510           1,370         19,250         20,620           HOMESITE VALUE LISTED BELOW         1,370         19,250         20,620           -00-00 GILLETTE SUBDIV NO. 2         20,620           1,370         19,250         20,620           -00-00 GILLETTE SUBDIV NO. 2         20,620           1,370         00         1,370           000.00A         RES USE CODE         500           1,370         00         1,370           0         1,370         00         1,370           0         1,370         00         1,370           0         1,370         00         1,370	EAL ESTATE TAXES AND SPECIAL ASS S.D. TAXES CHARGED DECEMBER TAXES 	ESSMENTS 01/20/89	REST RATE PAGE NO 2479		
A/R RED FACTOR 04.0546 OTH RED FACTOR 05.2538 STEP, ROBERT D. & MILDRED A. P.O. BOX 564 PROCTORVILLE, OHIO ARCEL-ID 18-007-0831.000 STEP, ROBERT D. & MILDRED A. P.O. BOX 564 PROCTORVILLE, OHIO ARCEL-ID 18-007-0832.000 ARRIS, RAYMOND MCDONALD JR. DROTHY MAE RT. 1 BOX 622 PROCTORVILLE, OHIO 45669-000 ARCEL-ID 18-007-0833.000 MARRIS, RAYMOND MCDONALD JR. DROTHY MAE RT. 1 BOX 622 PROCTORVILLE, OHIO 45669-000 ARCEL-ID 18-007-0833.000 MARRIS, RAYMOND MCDONALD JR. DOROTHY MAE RT. 1 BOX 622 PROCTORVILLE, OHIO 45669-000 DARCEL-ID 18-007-0835.000 MARRIS, RAYMOND MCDONALD JR. DOROTHY MAE RT. 1 BOX 622 PROCTORVILLE, OHIO 45669-00 DARCEL-ID 18-007-0835.000 MARRIS, RONALD LEE & VERNA V. RT. 1 BOX 619 HIGHLAND PROCTORVILLE, OHIO 45669-00 DARCEL-ID 18-007-0835.000	LAWRENCE TAX DISTRICT         COUNTY RE 18-ROME TWP-FAIRLAND           DESCRIPTION           LAND         IMPROVEMENTS         TOTAL VALUE           -00-00         GILLETTE SUBDIV NO. 2           LOT 23         OOOO.OOA         RES USE CODE 510           1,370         19,250         20,620           HOMESITE VALUE LISTED BELOW         1,370         19,250         20,620           -00-00         GILLETTE SUBDIV NO. 2         2         20,620           -00-00         GILLETTE SUBDIV NO. 2         2         0           COUD 24         0000.00A         RES USE CODE 500         1,370           COUD 25,700         27,070         1,370         27,070           COUD 1,370         25,700         27,070         27,070           COUD 1,370         25,700         27,070         27,070           COUD 0,00A         RES USE CODE         500           COUD 1,370         00         1,370         00         1,370           COUD 0,00A         RES U	EAL ESTATE TAXES AND SPECIAL ASS S.D. TAXES CHARGED DECEMBER TAXES 	ESSMENTS 01/20/89	REST RATE PAGE NO 2479		
A/R RED FACTOR 04.0546 OTH RED FACTOR 05.2538 STEP, ROBERT D. & MILDRED A. P.O. BOX 564 PROCTORVILLE, OHIO ARCEL-ID 18-007-0831.000 STEP, ROBERT D. & MILDRED A. P.O. BOX 564 PROCTORVILLE, OHIO ARCEL-ID 18-007-0832.000 ARRIS, RAYMOND MCDONALD JR. OROTHY MAE RT. 1 BOX 622 PROCTORVILLE, OHIO 45669-000 ARCEL-ID 18-007-0833.000 MARRIS, RAYMOND MCDONALD JR. OROTHY MAE RT. 1 BOX 622 PROCTORVILLE, OHIO 45669-000 ARCEL-ID 18-007-0834.000 MARRIS, RAYMOND MCDONALD JR. OROTHY MAE RT. 1 BOX 622 PROCTORVILLE, OHIO 45669-00 ARCEL-ID 18-007-0834.000 MARRIS, RAYMOND MCDONALD JR. OROTHY MAE RT. 1 BOX 622 PROCTORVILLE, OHIO 45669-00 ARCEL-ID 18-007-0835.000 MARRIS, RONALD LEE & VERNA V. RT. 1 BOX 619 HIGHLAND PROCTORVILLE, OHIO 45669-00 PARCEL-ID 18-007-0835.000 SINGER, JANICE I. RT. 1 BOX 623 PROCTORVILLE, OHIO 45669-00 PARCEL-ID 18-007-0835.000	LAWRENCE TAX DISTRICT         COUNTY RE 18-ROME TWP-FAIRLAND           DESCRIPTION           LAND         IMPROVEMENTS         TOTAL VALUE           -00-00         GILLETTE SUBDIV NO. 2           LOT 23         0000.00A         RES USE CODE 510           1,370         19,250         20,620           HOMESITE VALUE LISTED BELOW         1,370         19,250         20,620           -00-00         GILLETTE SUBDIV NO. 2         LOT 24         0000.00A         RES USE CODE         500           1,370         19,250         20,620         -00-00         GILLETTE SUBDIV NO. 2         LOT 24           0000.00A         RES USE CODE         500         1,370         00         1,370           6         -00-00         GILLETTE SUBDIV NO. 2         LOT 25         0000         27,070           00         1,370         25,700         27,070         27,070           6         -00-00         GILLETTE SUBDIV NO. 2         CODE         500           00         1,370         00         1,370         27,070           6         -00-00         GILLETTE SUBDIV NO. 2         CODE         500           00         1,370	EAL ESTATE TAXES AND SPECIAL ASS S.D. TAXES CHARGED DECEMBER TAXES 	ESSMENTS 01/20/89	REST RATE PAGE NO 2479		
A/R RED FACTOR 04.0546 OTH RED FACTOR 05.2538 STEP, ROBERT D. & MILDRED A. P.O. BOX 564 PROCTCRVILLE, OHIO ARCEL-ID 18-007-0831.000 STEP, ROBERT D. & MILDRED A. P.O. BOX 564 PROCTORVILLE, OHIC ARCEL-ID 18-007-0832.000 ARR IS, RAYMOND MCDONALD JR. DROTHY MAE RT. 1 BOX 622 PROCTCRVILLE, OHIO 45669-000 ARCEL-ID 18-007-0833.000 MARRIS, RAYMOND MCDONALD JR. DROTHY MAE RT. 1 BOX 622 PROCTCRVILLE, OHIO 45669-000 ARCEL-ID 18-007-0833.000 MARRIS, RAYMOND MCDONALD JR. DOROTHY MAE RT. 1 BOX 622 PROCTCRVILLE, OHIO 45669-000 DARCEL-ID 18-007-0834.000 MARRIS, RAYMOND MCDONALD JR. DOROTHY MAE RT. 1 BOX 622 PROCTCRVILLE, OHIO 45669-00 DARCEL-ID 18-007-0835.000 MARRIS, RONALD LEE & VERNA V. RT. 1 BOX 619 HIGHLAND PROCTORVILLE, OHIO 45669-00 DARCEL-ID 18-007-0835.000	LAWRENCE TAX DISTRICT         COUNTY RE 18-ROME TWP-FAIRLAND           DESCRIPTION           LAND         IMPROVEMENTS         TOTAL VALUE           -00-00         GILLETTE SUBDIV ND. 2           LOT 23         0000.00A         RES USE CODE 510           1,370         19,250         20,620           HOMESITE VALUE LISTED BELOW         1,370         19,250         20,620           -00-00         GILLETTE SUBDIV NO. 2         CODE 500           1,370         19,250         20,620           -00-00         GILLETTE SUBDIV NO. 2         20,070           000         .000         .000         1,370           1,370         25,700         27,070           6         -00-00         GILLETTE SUBDIV NO. 2         2000           1,370         00         1,370         0         1,370           0000.00A         RES         USE	EAL ESTATE TAXES AND SPECIAL ASS S.D. TAXES CHARGED DECEMBER TAXES CONTRACTOR CONTRACTON	ESSMENTS 01/20/89	REST RATE PAGE NO 2479		
A/R RED FACTOR 04.0546 OTH RED FACTOR 05.2538 STEP, ROBERT D. & MILDRED A. P.O. BOX 564 PROCTORVILLE, OHIO ARCEL-ID 18-007-0831.000 STEP, ROBERT D. & MILDRED A. P.O. BOX 564 PROCTORVILLE, OHIO ARCEL-ID 18-007-0832.000 ARRIS, RAYMOND MCDONALD JR. DROTHY MAE RT. 1 BOX 622 PROCTORVILLE, OHIO 45669-000 ARCEL-ID 18-007-0833.000 MARRIS, RAYMOND MCDONALD JR. DOROTHY MAE RT. 1 BOX 622 PROCTORVILLE, OHIO 45669-000 ARCEL-ID 18-007-0833.000 MARRIS, RAYMOND MCDONALD JR. DOROTHY MAE RT. 1 BOX 622 PROCTORVILLE, OHIO 45669-000 DARCEL-ID 18-007-0835.000 MARRIS, RONALD LEE & VERNA V. RT. 1 BOX 622 PROCTORVILLE, OHIO 45669-00 DARCEL-ID 18-007-0835.000 ELLIS, RONALD LEE & VERNA V. RT. 1 BOX 619 HIGHLAND PROCTORVILLE, OHIO 45669-00 DARCEL-ID 18-007-0835.000 ELLIS, RONALD LEE & VERNA V. RT. 1 BOX 619 HIGHLAND PROCTORVILLE, OHIO 45669-00 DARCEL-ID 18-007-0835.000 ELLIS, RONALD LEE & VERNA V. RT. 1 BOX 619 HIGHLAND PROCTORVILLE, OHIO 45669-00 DARCEL-ID 18-007-0835.000 ELLIS, RONALD LEE & VERNA V. RT. 1 BOX 619 HIGHLAND PROCTORVILLE, OHIO 45669-00 DARCEL-ID 18-007-0835.000	LAWRENCE TAX DISTRICT         COUNTY RE 18-ROME TWP-FAIRLAND           DESCRIPTION           LAND         IMPROVEMENTS         TOTAL VALUE           -00-00 GILLETTE SUBDIV NO. 2         0000.00A         RES USE CODE         510           1,370         19,250         20,620         620           -00-00 GILLETTE SUBDIV NO. 2         20,620           0000.00A         RES USE CODE 500           1,370         25,700         27,070           Correstite VALUE LISTED BELOW         1,370           1,370         25,700         27,070           Correstite VALUE LISTED BELOW         1,370           000.00A         RES USE CODE 500           1,370         00         1,370           00         1,370         0         1,370           000         1,370         0         1,370	EAL ESTATE TAXES AND SPECIAL ASS         TAXES CHARGED       DECEMBER         A	ESSMENTS 01/20/89	REST RATE PAGE NO 2479		
A/R RED FACTOR 04.0546 OTH RED FACTOR 05.2538 STEP, ROBERT D. & MILDRED A. P.O. BOX 564 PROCTORVILLE, OHIO ARCEL-ID 18-007-0831.000 STEP, ROBERT D. & MILDRED A. P.O. BOX 564 PROCTORVILLE, OHIO ARCEL-ID 18-007-0832.000 ARR IS, RAYMOND MCDONALD JR. OROTHY MAE RT. 1 BOX 622 PROCTORVILLE, OHIO 45669-000 ARCEL-ID 18-007-0833.000 ARR IS, RAYMOND MCDONALD JR. OROTHY MAE RT. 1 BOX 622 PROCTORVILLE, OHIO 45669-000 ARCEL-ID 18-007-0834.000 ARR IS, RAYMOND MCDONALD JR. OROTHY MAE RT. 1 BOX 622 PROCTORVILLE, OHIO 45669-00 ARCEL-ID 18-007-0834.000 ARR IS, RAYMOND MCDONALD JR. OROTHY MAE RT. 1 BOX 622 PROCTORVILLE, OHIO 45669-00 ARCEL-ID 18-007-0835.000 CLLIS, RONALD LEE & VERNA V. RT. 1 BOX 619 HIGHLAND PROCTORVILLE, OHIO 45669-00 ARCEL-ID 18-007-0835.000 CLLIS, RONALD LEE & VERNA V. RT. 1 BOX 619 HIGHLAND PROCTORVILLE, OHIO 45669-00 ARCEL-ID 18-007-0835.000	LAWRENCE TAX DISTRICT         COUNTY RE 18-ROME TWP-FAIRLAND           DESCRIPTION           LAND         IMPROVEMENTS         TOTAL VALUE           -00-00 GILLETTE SUBDIV ND. 2 LOT 23 0000.00A         RES USE CODE 510           1,370         19,250         20,620           HOMESITE VALUE LISTED BELOW 1,370         19,250         20,620           -00-00 GILLETTE SUBDIV NO. 2 LOT 24         20000.00A         RES USE CODE 500           1,370         00         1,370           6         -00-00 GILLETTE SUBDIV NO. 2         20000.00A           LOT 25         0000.00A         RES USE CODE 510           00         1,370         25,700         27.070           Corroo GILLETTE SUBDIV NO. 2         2         20700           1,370         25,700         27.070           Corroo GILLETTE SUBDIV NO. 2         2         2070           000         .000         RES USE CODE 500           00         1,370         0         1,370           00         1,370         0         1,370           00         1,370         0         1,370           00         1,370         0         1,370           00         1,370         0         1,370	EAL ESTATE TAXES AND SPECIAL ASS         TAXES CHARGED       DECEMBER         A	ESSMENTS 01/20/89	REST RATE PAGE NO 2479		

-							a state of the sta						
3	TAX RATE 37.10 A/R RED FACTOR 04.0546 OTH RED FACTOR 05.2538				DUPLICATE OF REAL	AND PUBLIC	UTILITY PR	OPERTY	In case	TAX YEAR	1988		G
	OWNER'S NAME	TAX DISTRICT	18-ROME TWP-FAIR	LAND S.				01/20	/89	PAGE NO	2480		e
	MAILING ADDRESS	LAND	IMPROVEMENTS TOTAL V	ALUE	TAXES CHARGED	DECEMBER	PENALTY	JUNE TAXES	PENALTY	TOTAL	C.D. DATE	МЕМО	
	PARCEL-ID 18-007-0839.000	1.370	14,860 16	220		California and							6
			14,800 16	,230									
	LITTLEPAGE, STEPHEN C. P.O. BOX 15	LOT 32	LLETTE SUBDIV NO.	100340				••••••	••••••	•••••	•••••		
	PT. PLESANT, W. V. 25550 \$67,500 SALE DN 5/02/84 PARCEL-ID 18-007-0840.000	0000.00A	RES USE CODE 18,750 20										
													6
	LITTLEPAGE, STEPHEN P.O. BOX 15 PT. PLESANT, W. V. 02550	LOT 33	LLETTE SUBDIV NO.	11/201						••••••	•••••		
	\$67,500 SALE ON 5/02/84 PARCEL-ID 18-007-0841.000	0000.00A	RES USE CODE	,370					-				
	BROWN, FREDERICK & MARGARET R. 1 MOLTER DR. PROCTORVILLE, OHIO	LOT 34	LLETTE SUBDIV NO.										(-
	PARCEL-ID 18-007-0842.000	0000.00A 1,370	RES USE CODE										
			ALUE LISTED BELOW										
	BROWN, FREDERICK & MARGARET	-00-00 GI	LLETTE SUBDIV NO.	2			••••••	••••••					
	R. 1 MOLTER DR. PROCTORVILLE, OHIO PARCEL-ID 18-007-0843.000	LOT 35 0000.00A	RES USE CODE	510					1				-
		1,370	16,030 17	,400									6
	BROWN, FREDERICK E. & MARGARET		LLETTE SUBDIV NO.	2	•••••••	•••••••••		••••••	••••••	•••••			6
	RT. 1 BOX 623B PROCTORVILLE, OH. 45669-000 PARCEL-ID 18-007-0844.000	LOT 36 0000.00A	RES USE CODE	500		a second							6
		1,370	00 1	,370									
	CCOK, DEWEY & CELINA		LLETTE SUBDIV NO.	2	••••••		••••••	•••••	••••••	•••••	•••••		6
	3738 16TH ST. RD. HUNTINGTON, W. VA. PARCEL-ID 18-007-0845.000	LOT 37 0000.00A	RES USE CODE	500									6
	PARCEL-10 10-001-0049-000	1,370	00 1	,370		Sec. 11			10.00				(
	CCOK, DEWEY & CELINA	-00-00 GI	LLETTE SUBDIV NO.	2	••••••	•••	•••••	••••••	••••••	•••••	• • • • • • • •		6
	3738 16TH ST. RD. HUNTINGTON, W. VA. PARCEL-ID 18-007-0846.000	LOT 38 0000.00A	RES USE CODE	500					1				
	FARCEL-10 10-001 0040.000	1,370	00 1	,370			1		1				
	ERWIN, ROGER W.	-00-00 GI	LLETTE SUBDIV NO.	2	••••••	••••	••••••	•••••		•••••			
	3952 GREEN VALLEY RD. HUNTINGTON, WV 25701	LOT 39 0000.00A	RES USE CODE	500		The state	1		1				
	PARCEL-ID 18-007-0847.000	1,370	00 1	.370									
	ERWIN, ROGER W.	-00-00 GI	LLETTE SUBDIV NO.	2			••••••	•••••			• • • • • • •		
													6
•													
-	TAX RATE		GENERAL TAX	LIST AN		AL AND PUBLIC		ROPERTY		TAX YEAR	1988		•
÷	A/R RED FACTOR 04.0546	LAWR ENCE TAX DISTRICT	18-ROME TWP-FAIR	NTY REAL	L ESTATE TAXES AND	SPECIAL ASS	ESSMENTS	01/20	INT	EREST RATE PAGE NO	and a second		•
	OWNER'S NAME MAILING ADDRESS		DESCRIPTION	Carles 1	TAXES CHARGED	DECEMBER	PENALTY	JUNE	PENALTY		C.D. DATE	мемо	-
	MAILING ADDRESS	LAND	IMPROVEMENTS TOTAL	VALUE									
•	3952 GREEN VALLEY RD. HUNTINGTON, WV 25701	LOT 40 0000.00A	RES USE CODE	500									- ,
•	PARCEL-ID 18-007-0848.000	1,370	00 1	1,370									-
•	ERWIN, ROGER W.	-00-00 G	ILLETTE SUBDIV NO	. 2			••••••						
	3952 GREEN VALLEY RD. HUNTINGTON, WV 25701	LOT 41 0000.00A											-
	PARCEL-ID 18-007-0849.000	1,370	00 1	1,370									
-													

\*\* C-20982

RWIN, ROGER W.	-00-00 GIL	LETTE SUBDIV N	0.2					
3952 GREEN VALLEY RD.	LOT 42	RES USE COD	E 500				Shanna harring	
HUNTINGTON, WV 25701 ARCEL-ID 18-007-0850.000	TRUE WITH THE COLOR				17.5 5. 6			
ARCEL-10 18-001-0050.000	1,370	00	1,370			1.51		
BULLY BOOLD I	-00-00 GIL	LETTE SUBDIV N	0.2					
3952 GREEN VALLEY RD.	LOT 43		5 500					
HUNTINGTON, WV 25701 ARCEL-ID 18-007-0851.000		RES USE COD				_		
	1,370	00	1,370					
				•••••	• • • • • • • • • • • • • • • • • • • •			
RWIN. ROGER W.	-00-00 GIL	LETTE SUBDIV N	0.2			Contraction of the local division of the loc	-	
3952 GREEN VALLEY RD. HUNTINGTON, WV 25701	LOT 44 0000.00A	RES USE COD	E 500			. St. ( 1981) 7		
ARCEL-ID 18-007-0852.000		00						
	OTAL VARIAN							
	·····	LETTE SUBDIV N	0. 2					
PERDUE, HOWARD W. JR.	101 45							
RT. 1. BOX 83 CHESAPEAKE, OHIO 45619	0000.00A	RES USE COD	E 500					
ARCEL-ID 18-007-0853.000					-			
		00						
PERDUE. HOWARD W. JR.	-00-00 012	LETTE SUBDIV N	10. 2					
OT 1 BOX 83	LOT 46	RES USE COD	E 500					
CHESAPEAKE, OHIO 45619 PARCEL-ID 18-007-0854.000					CONTRACT OF			
PARCEL-ID 18-001-0054.000	1,010	00	1,010					
					• • • • • • • • • • • • • • • • • • • •			
PERDUE, FOWARD W. JR.	-00-00 GIL	LETTE SUBDIV N	10.2					
007 03	LOT 47	RES USE CO	E 500					
CHESAPEAKE. OHIO 45619								
PARCEL-ID 18-007-0855.000	1,370	00	1,370				3 98 B S S S S S	
							••••••	
	-00-00 GI	LETTE SUBDIV	10.2				-	
PERDUE, HOWARD W. JR.	LOT (O					12 1 1 1 2 1 2	1 10 10 10 10 10	
RT.1. BOX 83 CHESAPEAKE, OHIO 45619	A00.0000	RES USE CO					100	
PARCEL-ID 18-007-0856.000	1,370	00	1,370				a hard hard	
and the second se	A DESCRIPTION OF THE PARTY OF							
	Res Presto		A second second		-	and the state of the	THE OWNER OF THE	
	CONTRACTOR DUNCTION							
	A CARLER CONTRACTOR							

	TAX RATE 37:10	CENERAL TAX LIST A							-	
	A/R RED FACTOR 04.0546	LAWRENCE COUNTY REA TAX DISTRICT 18-ROME TWP-FAIRLAND	ND DUPLICATE OF REAL AND AL ESTATE TAXES AND SPEC S.D.	D PUBLIC UT	ILITY PRO	01/20/8	INTERE	AX YEAR 19 ST RATE PAGE NO 24		
•	OWNER'S NAME MAILING ADDRESS	DESCRIPTION LAND IMPROVEMENTS TOTAL VALUE	TAXES CHARGED	DECEMBER TAXES	PENALTY	JUNE TAXES		TOTAL	C.D. DATE	МЕМО -
•	PERDUE, HOWARD W. JR.& RUTH R. RT.1. BOX 83 CHESAPEAKE, OHIO 45619-000	-00-00 GILLETTE SUBDIV NO. 2	ED ALL DU TO AN A							
	PARCEL-ID 18-007-0857.000	0000.00A RES USE CODE 500 1,010 00 1,010		-						
	PERDUE, HOWARD W. JR.& RUTH R. RT.1. BOX 83	-00-00 GILLETTE SUBDIV NO. 2 LOT 50	•••••••••••••••••••••••••••••••••••••••	••••••	••••••	••••••	•••••	••••••	••••	
	CHESAPEAKE, DHIO 45619-000 PARCEL-ID 18-007-0858.000	0000.00A RES USE CODE 500 1,010 00 1,010								-
•	MACRI, DON T. AND BETTY R. 3242 CHASE STREET	15-01-22 28-720 721 PT. 0000.40A RES USE CODE 500	•••••••••••••••••••••••••••••••••••••••							
	HUNTINGTON, W. VA. 25704 PARCEL-ID 18-007-0900.000	1,450 00 1,450						1		
	MACRI, DON T. & BETTY R.	15-01-22 28-720 721 PT. 0000.20A RES USE CODE 511	•••••••••••••••••••••••••••••••••••••••	••••••	••••••	••••••		•••••••	• • • • •	-
•	PARCEL-ID 18-007-1000.000	720 00 720								
6	MACRI, DON T. & BETTY R. 3242 CHASE ST. HUNTINGTON, W. VA.	15-02-22 28-720 721 PT. 0000.20A RES USE CODE 500						•••••••	•••••	•
-	PARCEL-ID 18-007-1100.000	720 00 720								-
		EX 100' 0000.23A RES USE CODE 500								-
		1,730 00 1,730								
e	THOMPSON, JACK & MARGARET 6325 PEARIDGE HUNTINGTON, W. VA. PARCEL-ID 18-007-1300.000	15-01-22 28-720 721 PT 50AC & PT. 50 AC. 0001.00A RES USE CODE 500								
e		2,220 00 2,220								6
e		15-01-22 28-720 E OF BD. OF ED .6.00 AC. TR. 0003.39A USE CODE 681								4
e		11,870 474,150 486,020			1					4
6	GREENLEE, O. C. & DOROTHY D. 1331 PALM AVE. WINTER PARK, FLA. 32789-000	0000.85A RES USE CODE 501	0,21 (1500.001) AC (1500.001)	(2)	0.		••••••		••••	
e	PARCEL-ID 18-007-1500.000	2,050 00 2,050	Don T. & Betty K. 10	ACRI						· A LAND CONTRACT
•	RUGGIERO, JCHN L & ANNETTE M. 022 C/O TRANSAMERICA	15-01-22 28-720 721 PT. 0000.33A RES USE CODE 501			1		19310			C. Statistics
000								1		
5										
			-							
			•							
•					, ,	OPERTY	•		988	
•	TAX RATE A/R RED FACTOR 04.0546 OTH RED FACTOR 05.2538		ND DUPLICA OF REAL AN AL ESTATE TAXES AND SPE S.D.			01/20/	INTER	TAX YEAR 1' EST RATE PAGE NO 2	483	
• • •	A/R RED FACTOR 04.0546	LAWRENCE COUNTY RE	AL ESTATE TAXES AND SPE S.D.	CIAL ASSES		01/20/	INTER	EST RATE PAGE NO 2		мемо
• • • • •	A/R RED FACTOR 04.0546 OTH RED FACTOR 05.2538 OWNER'S NAME MAILING ADDRESS REAL ESTATE TAX SERVICE 6600 BUSCH BLVD,SUITE 221	LAWRENCE TAX DISTRICT 18-ROME TWP-FAIRLAND DESCRIPTION	AL ESTATE TAXES AND SPE S.D.	DECEMBER	SMENTS	01/20/	INTER	EST RATE PAGE NO 2	483 C.D.	мемо
	A/R RED FACTOR 04.0546 OTH RED FACTOR 05.2538 OWNER'S NAME MAILING ADDRESS REAL ESTATE TAX SERVICE 6600 BUSCH BLVD,SUITE 221 COLUMBUS. OHIO 43229 PARCEL-ID 18-007-1600.000 GILLETTE, DONALD 0. & WANDA L	LAWRENCE TAX DISTRICT 18-ROME TWP-FAIRLAND DESCRIPTION LAND IMPROVEMENTS TOTAL VALUE 1,290 00 1,290 .15-01-22 28-721 PT.	AL ESTATE TAXES AND SPE S.D.	DECEMBER	SMENTS	01/20/	INTER	EST RATE PAGE NO 2	483 C.D.	мемо
	A/R RED FACTOR 04.0546 OTH RED FACTOR 05.2538 OWNER'S NAME MAILING ADDRESS REAL ESTATE TAX SERVICE 6600 BUSCH BLVD,SUITE 221 COLUMBUS. OHIO 43229 PARCEL-ID 18-007-1600.000	LAWRENCE TAX DISTRICT 18-ROME TWP-FAIRLAND DESCRIPTION LAND IMPROVEMENTS TOTAL VALUE 1,290 00 1,290 15-01-22 28-721 PT. 0000.20A RES USE CODE 501	AL ESTATE TAXES AND SPE S.D.	DECEMBER	SMENTS	01/20/	INTER	EST RATE PAGE NO 2	483 C.D.	MEMO
	A/R RED FACTOR 04.0546 OTH RED FACTOR 05.2538 OWNER'S NAME MAILING ADDRESS REAL ESTATE TAX SERVICE 6600 BUSCH BLVD,SUITE 221 COLUMBUS. OHIO 43229 PARCEL-ID 18-007-1600.000 GILLETTE, DONALD 0. & WANDA L. RT. 1 BOX 594 PROCTCRVILLE, OHIO 45669-000 PARCEL-ID 18-007-1700.000 GILLETTE, DONALD 0. & WANDA L RT. 1 BOX 594	LAWRENCE TAX DISTRICT         COUNTY RE 18-ROME TWP-FAIRLAND           DESCRIPTION         DESCRIPTION           1.290         00         1,290           1.290         00         1,290           1.290         00         1,290           1.290         00         1,290           1.290         00         1,290           1.290         00         1,290           1.290         00         1,290           1.290         00         1,290           1.290         00         1,290           1.290         00         1,290           1.290         00         1,290           1.290         00         1,290           1.290         00         690           690         00         690           15-01-22         28-720         721         E1/2           0000.25A         RES         USE         CODE         511	AL ESTATE TAXES AND SPE S.D.	DECEMBER	SMENTS	01/20/	INTER	EST RATE PAGE NO 2	483 C.D.	MEMO
	A/R RED FACTOR 04.0546 OTH RED FACTOR 05.2538 OWNER'S NAME MAILING ADDRESS REAL ESTATE TAX SERVICE 6600 BUSCH BLVD,SUITE 221 COLUMBUS. OHIO 43229 PARCEL-ID 18-007-1600.000 GILLETTE, DONALD 0. & WANDA L RT. 1 BCX 594 PROCTCRVILLE, OHIO 45669-000 PARCEL-ID 18-007-1700.000 GILLETTE, DONALD 0. & WANDA L	LAWRENCE TAX DISTRICT         COUNTY RE 18-ROME TWP-FAIRLAND           DESCRIPTION           LAND         IMPROVEMENTS         TOTAL VALUE           1,290         00         1,290           15-01-22         28-721         PT. 0000.20A         RES           000         690         00         690           15-01-22         28-720         721         E1/2 000.25A         RES         USE         CODE         511           00         850         10,310         11,160         HOMES ITE         VALUE         LISTED         BELOW	AL ESTATE TAXES AND SPE S.D.	DECEMBER	SMENTS	01/20/	INTER	EST RATE PAGE NO 2	483 C.D.	MEMO
	A/R RED FACTOR 04.0546 OTH RED FACTOR 05.2538 OWNER'S NAME MAILING ADDRESS REAL ESTATE TAX SERVICE 6600 BUSCH BLVD,SUITE 221 COLUMBUS. OHIO 43229 PARCEL-1D 18-007-1600.000 GILLETTE, DONALD 0. & WANDA L. RT. 1 BOX 594 PROCTORVILLE, OHIO 45669-000 PARCEL-1D 18-007-1700.000 GILLETTE, DONALD 0. & WANDA L RT. 1 BOX 594 PROCTORVILLE, OHIO 45669-000 PARCEL-1D 18-007-1800.000	LAWRENCE TAX DISTRICT 18-ROME TWP-FAIRLAND DESCRIPTION LAND IMPROVEMENTS TOTAL VALUE 1,290 00 1,290 1,290 00 1,290 15-01-22 28-721 PT. 0000.20A RES USE CODE 501 00 690 00 690 15-01-22 28-720 721 E1/2 0000.25A RES USE CODE 511 00 850 10,310 11,160 HOMES ITE VALUE LISTED BELOW 850 10,310 11,160 E15-01-22 720, 721 E 1/2 LESS 6.5 ACRES	AL ESTATE TAXES AND SPE S.D.	DECEMBER	SMENTS	01/20/	INTER	EST RATE PAGE NO 2	483 C.D.	MEMO
	A/R RED FACTOR 04.0546 OTH RED FACTOR 05.2538 OWNER'S NAME MAILING ADDRESS REAL ESTATE TAX SERVICE 6600 BUSCH BLVD,SUITE 221 COLUMBUS. OHIO 43229 PARCEL-ID 18-007-1600.000 GILLETTE, DONALD 0. & WANDA L. RT. 1 BOX 594 PROCTCRVILLE, OHIO 45669-000 PARCEL-ID 18-007-1700.000 GILLETTE, DONALD 0. & WANDA L RT. 1 BOX 594 PROCTORVILLE, OHIO 45669-000 PARCEL-ID 18-007-1800.000	LAWRENCE TAX DISTRICT 18-ROME TWP-FAIRLAND DESCRIPTION LAND IMPROVEMENTS TOTAL VALUE 1,290 00 1,290 1,290 00 1,290 15-01-22 28-721 PT. 0000.20A RES USE CODE 501 0 690 00 690 15-01-22 28-720 721 E1/2 0000.25A RES USE CODE 511 0 850 10,310 11,160 HOMES ITE VALUE LISTED BELOW 850 10,310 11,160 HOMES ITE VALUE LISTED BELOW 850 10,310 11,160 E15-01-22 720, 721 E 1/2 LESS 6.5 ACRES 0 0085.88A AGR USE CODE 101 AUV 6,760 6,520 13,280	AL ESTATE TAXES AND SPE S.D.	DECEMBER	SMENTS	01/20/	INTER	EST RATE PAGE NO 2	483 C.D.	
	A/R RED FACTOR 04.0546 OTH RED FACTOR 05.2538 OWNER'S NAME MAILING ADDRESS REAL ESTATE TAX SERVICE 6600 BUSCH BLVD,SUITE 221 COLUMBUS. OHIO 43229 PARCEL-1D 18-007-1600.000 GILLETTE, DONALD 0. & WANDA L. RT. 1 BOX 594 PROCTCRVILLE, OHIO 45669-000 PARCEL-1D 18-007-1700.000 GILLETTE, ROBERT P. & GERTRUDD RT. 1 BOX 594 PROCTORVILLE, OHIO 45669-000 PARCEL-1D 18-007-1800.000 GILLETTE, ROBERT P. & GERTRUDD RT. 1 BOX 595 PROCTORVILLE, OHIO 45669-000 PARCEL-1D 18-008-0210.000	LAWRENCE TAX DISTRICT 18-ROME TWP-FAIRLAND DESCRIPTION LAND IMPROVEMENTS TOTAL VALUE 1,290 00 1,290 1,290 00 1,290 1,290 00 1,290 15-01-22 28-721 PT. 0000.20A RES USE CODE 501 00 690 00 690 15-01-22 28-720 721 E1/2 0000.25A RES USE CODE 511 0 850 10,310 11,160 HOMESITE VALUE LISTED BELOW 850 10,310 11,160 HOMESITE VALUE LISTED BELOW 850 10,310 11,160 E15-01-22 720, 721 E 1/2 LESS 6.5 ACRES 0 0085.88A AGR USE CODE 101 AUV 6,760 6,520 13,280 HOMESITE VALUE LISTED BELOW 2,120 6,520 8,640	AL ESTATE TAXES AND SPE S.D.	DECEMBER	SMENTS	01/20/	INTER	EST RATE PAGE NO 2	483 C.D.	
	A/R RED FACTOR 04.0546 OTH RED FACTOR 05.2538 OWNER'S NAME MAILING ADDRESS REAL ESTATE TAX SERVICE 6600 BUSCH BLVD,SUITE 221 COLUMBUS. OHIO 43229 PARCEL-ID 18-007-1600.000 GILLETTE, DONALD 0. & WANDA L. RT. 1 BOX 594 PROCTCRVILLE, OHIO 45669-000 PARCEL-ID 18-007-1700.000 GILLETTE, ROBERT P. & GERTRUDD RT. 1 BOX 594 PROCTORVILLE, OHIO 45669-000 PARCEL-ID 18-007-1800.000 GILLETTE, ROBERT P. & GERTRUDD RT. 1 BOX 595 PROCTORVILLE, OHIO 45669-000 PARCEL-ID 18-008-0210.000 CALLICOAT, KENNETH L. & BETTY J. RT. 1 BOX 566 PROCTORVILLE, OHIO	LAWRENCE TAX DISTRICT         COUNTY RE 18-ROME TWP-FAIRLAND           DESCRIPTION           LAND         IMPROVEMENTS         TOTAL VALUE           1,290         00         1,290           1,290         00         1,290           1,290         00         1,290           1,290         00         1,290           1,290         00         1,290           1,290         00         1,290           1,290         00         1,290           1,290         00         1,290           1,290         00         1,290           1,290         00         1,290           1,290         00         1,290           1,290         00         1,290           1,290         00         1,290           1,290         00         6,90           690         00         690           15-01-22         28-720         721 E1/2           00         850         10,310         11,160           HOMESITE VALUE LISTED BELOW         850         10,310         11,260           6,760         6,520         13,280         13,280           HOMESITE VALUE LISTED BELOW	AL ESTATE TAXES AND SPE S.D.	DECEMBER	SMENTS	01/20/	INTER	EST RATE PAGE NO 2	483 C.D.	
	A/R RED FACTOR 04.0546 OTH RED FACTOR 05.2538	LAWRENCE TAX DISTRICT         COUNTY RE 18-ROME TWP-FAIRLAND           DESCRIPTION         DESCRIPTION           1,290         00         1,290           1,290         00         1,290           1,290         00         1,290           1,290         00         1,290           1,290         00         1,290           1,290         00         1,290           1,290         00         1,290           1,290         00         1,290           1,290         00         1,290           1,290         00         1,290           1,290         00         1,290           1,290         00         1,290           1,290         00         1,290           1,290         00         6,90           690         00         690           15-01-22         28-720         721 E1/2           000         850         10,310         11,160           HOMES ITE VALUE LISTED BELOW         850         10,3280           HOMES ITE VALUE LISTED BELOW         2,120         6,520         8,640           15-01-22         720,721 E 1/2 LESS 6.         5ACRES         0000.32A         RES US	AL ESTATE TAXES AND SPE S.D.	DECEMBER	SMENTS	01/20/	INTER	EST RATE PAGE NO 2	483 C.D.	
	A/R RED FACTOR 04.0546 OTH RED FACTOR 05.2538 OWNER'S NAME MAILING ADDRESS REAL ESTATE TAX SERVICE 6600 BUSCH BLVD,SUITE 221 COLUMBUS. OHIO 43229 PARCEL-ID 18-007-1600.000 GILLETTE, CONALD 0. & WANDA L. RT. 1 BOX 594 PROCTORVILLE, OHIO 45669-000 PARCEL-ID 18-007-1700.000 GILLETTE, ROBERT P. & GERTRUD RT. 1 BOX 594 PROCTORVILLE, OHIO 45669-000 PARCEL-ID 18-007-1800.000 GILLETTE, ROBERT P. & GERTRUD RT. 1 BOX 595 PROCTORVILLE, OHIO 45669-000 PARCEL-ID 18-008-0210.000 CALLICOAT, KENNETH L. & BETTY J. RT. 1 BOX 566 PROCTORVILLE, OHIO PARCEL-ID 18-008-0211.000 CILLETTE, ROBERT P. & GERTRUD RT. 1 BOX 595 PARCEL-ID 18-008-0211.000	LAWRENCE TAX DISTRICT         COUNTY RE 18-ROME TWP-FAIRLAND           DESCRIPTION         DESCRIPTION           LAND         IMPROVEMENTS         TOTAL VALUE           1,290         00         1,290           1,290         00         1,290           1,290         00         1,290           1,290         00         1,290           1,290         00         1,290           1,290         00         1,290           1,290         00         1,290           1,290         00         1,290           0000.20A         RES USE CODE         501           000         690         00         690           000.25A         RES USE CODE         511           00         850         10,310         11,160           HOMES ITE VALUE LISTED BELOW         850         10,310         11,160           850         10,310         11,160         0085.88A         AGR USE CODE         101           AUV         6,760         6,520         13,280         1000         2,120         6,520         13,280           HOMES ITE VALUE LISTED BELOW         2,120         6,520         8,640         15-01-22         720,721 E 1/2 LES	AL ESTATE TAXES AND SPE S.D.	DECEMBER	SMENTS	01/20/	INTER	EST RATE PAGE NO 2	483 C.D.	
	A/R RED FACTOR 04.0546 OTH RED FACTOR 05.2538 REAL ESTATE TAX SERVICE 6600 BUSCH BLVD,SUITE 221 COLUMBUS. OHIO 43229 PARCEL-ID 18-007-1600.000 GILLETTE, DONALD 0. & WANDA L. RT. 1 BOX 594 PROCTORVILLE, OHIO 45669-000 PARCEL-ID 18-007-1700.000 GILLETTE, DONALD 0. & WANDA L RT. 1 BOX 594 PROCTORVILLE, OHIO 45669-000 PARCEL-ID 18-007-1800.000 GILLETTE, ROBERT P. & GERTRUDD RT. 1 BOX 595 PROCTORVILLE, OHIO 45669-00 PARCEL-ID 18-008-0210.000 CALLICOAT, KENNETH L. & BETTY J. RT. 1 BOX 566 PROCTORVILLE, OHIO 45669-00 PARCEL-ID 18-008-0211.000 GILLETTE, ROBERT P. & GERTRUDD RT. 1 BOX 595 PROCTORVILLE, OHIO 45669-00 PARCEL-ID 18-008-0211.000	LAWRENCE TAX DISTRICT         COUNTY RE 18-ROME TWP-FAIRLAND           DESCRIPTION           LAND         IMPROVEMENTS         TOTAL VALUE           1,290         00         1,290           1,290         00         1,290           1,290         00         1,290           15-01-22         28-721         PT. 0000.20A         RES           000         690         00         690           15-01-22         28-720         721         E1/2 000.25A         RES           000         25A         RES         USE         CODE           00         850         10,310         11,160           HOMESITE         VALUE         LISTED         BELOW           2,120         6,520         13,280           HOMESITE         VALUE         LISTED         BELOW	AL ESTATE TAXES AND SPE S.D.	DECEMBER	SMENTS	01/20/	INTER	EST RATE PAGE NO 2	483 C.D.	
	A/R RED FACTOR 04.0546 OTH RED FACTOR 05.2538 REAL ESTATE TAX SERVICE 6600 BUSCH BLVD,SUITE 221 COLUMBUS. OHIO 43229 PARCEL-ID 18-007-1600.000 GILLETTE, DONALD 0. & WANDA L. RT. 1 BOX 594 PROCTCRVILLE, OHIO 45669-000 PARCEL-ID 18-007-1700.000 GILLETTE, ROBERT P. & GERTRUDD RT. 1 BOX 594 PROCTORVILLE, OHIO 45669-000 PARCEL-ID 18-007-1800.000 GILLETTE, ROBERT P. & GERTRUDD RT. 1 BOX 595 PROCTORVILLE, OHIO 45669-00 PARCEL-ID 18-008-0210.000	LAWRENCE TAX DISTRICT         COUNTY RE 18-ROME TWP-FAIRLAND           DESCRIPTION           LAND         IMPROVEMENTS         TOTAL VALUE           1,290         00         1,290           1,290         00         1,290           1,290         00         1,290           15-01-22         28-721         PT. 0000.20A         RES           15-01-22         28-720         721         E1/2 000.25A           000         690         00         690           15-01-22         28-720         721         E1/2 0000.25A         RES           0000.25A         RES         USE         CODE         511           00         850         10,310         11,160           HOMESITE         VALUE         LISTED         BELOW           850         10,310         11,160           E15-01-22         720,721         E 1/2         LESS           6.5         ACRES         0085.88A         AGR         USE         CODE           0085.88A         AGR         USE         CODE         101           AUV         6,760         6,520         13,280           HOMESITE         VALUE <listed< td="">         BELOW</listed<>	AL ESTATE TAXES AND SPE S.D.	DECEMBER	SMENTS	01/20/	INTER	EST RATE PAGE NO 2	483 C.D.	
	A/R RED FACTOR 04.0546 OTH RED FACTOR 05.2538 REAL ESTATE TAX SERVICE 6600 BUSCH BLVD,SUITE 221 COLUMBUS. OHIO 43229 PARCEL-1D 18-007-1600.000 GILLETTE, DONALD 0. & WANDA L. RT. 1 BOX 594 PROCTORVILLE, OHIO 45669-000 PARCEL-1D 18-007-1700.000 GILLETTE, DONALD 0. & WANDA L RT. 1 BOX 594 PROCTORVILLE, OHIO 45669-000 PARCEL-1D 18-007-1800.000 GILLETTE, ROBERT P. & GERTRUDD RT. 1 BOX 595 PROCTORVILLE, OHIO 45669-00 PARCEL-1D 18-008-0210.000 CALLICOAT, KENNETH L. & BETTY J. RT. 1 BOX 566 PROCTORVILLE, OHIO 45669-00 PARCEL-1D 18-008-0210.000 GILLETTE, ROBERT P. & GERTRUDD RT. 1 BOX 566 PROCTORVILLE, OHIO 45669-00 PARCEL-1D 18-008-0211.000 GILLETTE, ROBERT P. & GERTRUDD RT. 1 BOX 595 PROCTORVILLE, OHIO 45669-00 PARCEL-1D 18-008-0211.000 GORBY, JOHN & EDNA RT. 2 BOX 219 PROCTORVILLE, OHIO PARCEL-1D 18-008-0300.000	LAWRENCE TAX DISTRICT         COUNTY RE 18-ROME TWP-FAIRLAND           DESCRIPTION           LAND         IMPROVEMENTS         TOTAL VALUE           1,290         00         1,290           1,290         00         1,290           1,290         00         1,290           1,290         00         1,290           1,290         00         1,290           1,290         00         1,290           1,290         00         1,290           1,290         00         1,290           0000.20A         RES USE CODE         501           000         690         00         690           000.25A         RES USE CODE         511           00         850         10,310         11,160           HOMES ITE VALUE LISTED BELOW         850         10,310         11,160           E15-01-22 720,721 E 1/2 LESS         6.54         54         54           0085.88A         AGR USE CODE         101         AUV           6,760         6,520         13,280           HOMES ITE VALUE LISTED BELOW         2,120         6,520         8,640           15-01-22 720,721 E 1/2 LESS         6.54         500	AL ESTATE TAXES AND SPE S.D.	DECEMBER	SMENTS	01/20/	INTER	EST RATE PAGE NO 2	483 C.D.	
	A/R RED FACTOR 04.0546 OTH RED FACTOR 05.2538	LAWRENCE TAX DISTRICT         COUNTY RE 18-ROME TWP-FAIRLAND           DESCRIPTION         DESCRIPTION           LAND         IMPROVEMENTS         TOTAL VALUE           1,290         00         1,290           1,290         00         1,290           1,290         00         1,290           15-01-22         28-721         PT. 0000.20A         RES           000         690         00         690           15-01-22         28-720         721         E1/2 0000.25A         RES           000         25A         RES         USE         CODE           000         850         10,310         11,160           HOMES ITE         VALUE         LISTED         BELOW           850         10,310         11,160           HOMES ITE         VALUE         LISTED         BELOW           850         10,310         11,160           HOMES ITE         VALUE         LISTED         BELOW           2,120         6,520         13,280           HOMES ITE         VALUE         LISTED         BELOW           2,120         6,520         13,280           HOMES ITE VALUE         LISTED         BELOW	AL ESTATE TAXES AND SPE S.D.	DECEMBER	SMENTS	01/20/	INTER	EST RATE PAGE NO 2	483 C.D.	
	A/R RED FACTOR 04.0546 OTH RED FACTOR 05.2538 REAL ESTATE TAX SERVICE 6600 BUSCH BLVD,SUITE 221 COLUMBUS. OHIO 43229 PARCEL-ID 18-007-1600.000 GILLETTE, DONALD 0. & WANDA L. RT. 1 BOX 594 PROCTORVILLE, OHIO 45669-000 PARCEL-ID 18-007-1700.000 GILLETTE, ROBERT P. & GERTRUDD RT. 1 BOX 594 PROCTORVILLE, OHIO 45669-000 PARCEL-ID 18-007-1800.000 GILLETTE, ROBERT P. & GERTRUDD RT. 1 BOX 595 PROCTORVILLE, OHIO 45669-000 PARCEL-ID 18-008-0210.000	LAWRENCE TAX DISTRICT 18-ROME TWP-FAIRLAND DESCRIPTION LAND IMPROVEMENTS TOTAL VALUE 1,290 00 1,290 1,290 00 1,290 1,290 00 1,290 1,290 00 1,290 1,290 00 1,290 1,290 00 690 0,000,20A RES USE CODE 501 0,000,20A RES USE CODE 511 0,000,25A RES USE CODE 101 1,050 10,310 11,160 15-01-22 720,721 E 1/2 LESS 6,5 ACRES 0,000,32A RES USE CODE 101 AUV 6,760 6,520 13,280 HOMES ITE VALUE LISTED BELOW 2,120 6,520 8,640 15-01-22 720,721 E 1/2 LESS 6. 5ACRES 0,000,32A RES USE CODE 501 1,050 00 1,050 E 15-01-22 28-722 E PT. 0,000,50A RES USE CODE 501 1,050 00 1,050 E 15-01-22 28-723 CN S LINE E OF RD. 0,001,00A AGR USE CODE 100 AUV 100 00 100 15-01-22 28-723 W END 0,010,63A AGR USE CODE 100 AUV 2,170 00 2,170	AL ESTATE TAXES AND SPE S.D.	DECEMBER	SMENTS	01/20/	INTER	EST RATE PAGE NO 2	483 C.D.	
3 3 3	A/R RED FACTOR 04.0546 OTH RED FACTOR 05.2538 REAL ESTATE TAX SERVICE 6600 BUSCH BLVD,SUITE 221 COLUMBUS. OHIO 43229 PARCEL-ID 18-007-1600.000 GILLETTE, CONALD 0. & WANDA L. RT. 1 BOX 594 PROCTORVILLE, OHIO 45669-000 PARCEL-ID 18-007-1700.000 GILLETTE, ROBERT P. & GERTRUDD RT. 1 BOX 594 PROCTORVILLE, OHIO 45669-000 PARCEL-ID 18-007-1800.000 GILLETTE, ROBERT P. & GERTRUDD RT. 1 BOX 595 PROCTORVILLE, OHIO 45669-000 PARCEL-ID 18-008-0210.000 CALLICOAT, KENNETH L. & BETTY J. RT. 1 BOX 566 PROCTORVILLE, OHIO 45669-000 PARCEL-ID 18-008-0211.000	LAWRENCE TAX DISTRICT 18-ROME TWP-FAIRLAND DESCRIPTION LAND IMPROVEMENTS TOTAL VALUE 1,290 00 1,290 1,290 00 1,290 1,290 00 1,290 15-01-22 28-721 PT. 0000.20A RES USE CODE 501 0 690 00 690 15-01-22 28-720 721 E1/2 0000.25A RES USE CODE 511 0 850 10,310 11,160 HOMES ITE VALUE LISTED BELOW 850 10,310 11,160 HOMES ITE VALUE LISTED BELOW 850 10,310 11,160 E15-01-22 720, 721 E 1/2 LESS 6.5 ACRES 0 0085.88A AGR USE CODE 101 AUV 6,760 6,520 13,280 HOMES ITE VALUE LISTED BELOW 2,120 6,520 8,640 15-01-22 720,721 E 1/2 LESS 6. 5ACRES 0000.32A RES USE CODE 501 1,050 00 1,050 E15-01-22 28-722 E PT. 0000.50A RES USE CODE 500 1,050 00 1,050 E15-01-22 28-723 ON S LINE E OF RD. 0001.00A AGR USE CODE 100 AUV 100 00 100 15-01-22 28-723 W END 001.00A AGR USE CODE 100 AUV 100 00 100 15-01-22 28-723 E PT. 0000.30A RES USE CODE 501 1,050 00 1,050 15-01-22 28-723 CN S LINE E OF RD. 001.00A AGR USE CODE 100 AUV 100 00 100 15-01-22 28-723 W END 001.00A AGR USE CODE 100 AUV 100 00 100 15-01-22 28-723 W END 001.00A AGR USE CODE 100 AUV 100 00 100 15-01-22 28-723 E PT. 0000.30A RES USE CODE 501 1,050 00 1,050 15-01-22 28-723 W END 001.00A AGR USE CODE 501 1,050 00 100 15-01-22 28-723 W END 001.00A AGR USE CODE 501 1,050 00 100 15-01-22 28-723 W END 001.00A AGR USE CODE 501 1,050 00 100 15-01-22 720,7350 8,600 HOMESITE VALUE LISTED BELOW	AL ESTATE TAXES AND SPE TAXES CHARGED		SMENTS			EST RATE PAGE NO 2 TOTAL ELINOUENT 4	483 C.D.	
	A/R RED FACTOR 04.0546 OTH RED FACTOR 05.2538 REAL ESTATE TAX SERVICE 6600 BUSCH BLVD,SUITE 221 COLUMBUS. OHIO 43229 PARCEL-ID 18-007-1600.000 GILLETTE, DONALD 0. & WANDA L. RT. 1 BOX 594 PROCTORVILLE, OHIO 45669-000 PARCEL-ID 18-007-1700.000 GILLETTE, ROBERT P. & GERTRUD RT. 1 BOX 594 PROCTORVILLE, OHIO 45669-000 PARCEL-ID 18-007-1800.000 GILLETTE, ROBERT P. & GERTRUD RT. 1 BOX 595 PROCTORVILLE, OHIO 45669-00 PARCEL-ID 18-008-0210.000 CALLICOAT, KENNETH L. & BETTY J. RT. 1 BOX 566 PROCTORVILLE, OHIO 45669-00 PARCEL-ID 18-008-0210.000 CALLICOAT, KENNETH L. & BETTY J. RT. 1 BOX 566 PROCTORVILLE, OHIO 45669-00 PARCEL-ID 18-008-0211.000 CALLICOAT, KENNETH L. & BETTY J. RT. 1 BOX 566 PROCTORVILLE, OHIO 45669-00 PARCEL-ID 18-008-0210.000 CORBY, JOHN & EDNA RT. 2 BOX 219 PROCTORVILLE, OHIO 45669-00 PARCEL-ID 18-008-0300.000 CORBY, JOHN & EDNA RT. 2 BOX 219 PROCTORVILLE, OHIO PARCEL-ID 18-008-0400.000 CORBY, JOHN & EDNA RT. 2 BOX 219 PROCTORVILLE, OHIO PARCEL-ID 18-008-0500.000 CORBY, JOHN & EDNA RT. 2 BOX 219 PROCTORVILLE, OHIO PARCEL-ID 18-008-0500.000	LAWRENCE TAX DISTRICT 18-ROME TWP-FAIRLAND DESCRIPTION LAND IMPROVEMENTS TOTAL VALUE 1,290 00 1,290 1,290 00 1,290 1,290 00 1,290 15-01-22 28-721 PT. 0000.20A RES USE CODE 501 0 690 00 690 15-01-22 28-720 721 E1/2 0000.25A RES USE CODE 511 0 850 10,310 11,160 HOMES ITE VALUE LISTED BELOW 850 10,310 11,160 HOMES ITE VALUE LISTED BELOW 850 10,310 11,160 E15-01-22 720, 721 E 1/2 LESS 6.5 ACRES 0 0085.88A AGR USE CODE 101 AUV 6,760 6,520 13,280 HOMES ITE VALUE LISTED BELOW 2,120 6,520 8,640 15-01-22 720,721 E 1/2 LESS 6. 5ACRES 0000.32A RES USE CODE 501 1,050 00 1,050 E15-01-22 28-722 E PT. 0000.50A RES USE CODE 500 1,050 00 1,050 E15-01-22 28-723 ON S LINE E OF RD. 0001.00A AGR USE CODE 100 AUV 100 00 100 15-01-22 28-723 W END 001.00A AGR USE CODE 100 AUV 100 00 100 15-01-22 28-723 E PT. 0000.30A RES USE CODE 501 1,050 00 1,050 15-01-22 28-723 CN S LINE E OF RD. 001.00A AGR USE CODE 100 AUV 100 00 100 15-01-22 28-723 W END 001.00A AGR USE CODE 100 AUV 100 00 100 15-01-22 28-723 W END 001.00A AGR USE CODE 100 AUV 100 00 100 15-01-22 28-723 E PT. 0000.30A RES USE CODE 501 1,050 00 1,050 15-01-22 28-723 W END 001.00A AGR USE CODE 501 1,050 00 100 15-01-22 28-723 W END 001.00A AGR USE CODE 501 1,050 00 100 15-01-22 28-723 W END 001.00A AGR USE CODE 501 1,050 00 100 15-01-22 720,7350 8,600 HOMESITE VALUE LISTED BELOW	AL ESTATE TAXES AND SPE TAXES CHARGED		SMENTS			EST RATE PAGE NO 2 TOTAL ELINOUENT 4	483 C.D.	
	A/R RED FACTOR 04.0546 OTH RED FACTOR 05.2538 REAL ESTATE TAX SERVICE 6600 BUSCH BLVD,SUITE 221 COLUMBUS. OHIO 43229 PARCEL-ID 18-007-1600.000 GILLETTE, DONALD 0. & WANDA L. RT. 1 BOX 594 PROCTORVILLE, OHIO 45669-000 PARCEL-ID 18-007-1700.000 GILLETTE, ROBERT P. & GERTRUDI RT. 1 BOX 594 PROCTORVILLE, OHIO 45669-000 PARCEL-ID 18-007-1800.000 GILLETTE, ROBERT P. & GERTRUDI RT. 1 BOX 595 PROCTORVILLE, OHIO 45669-00 PARCEL-ID 18-008-0210.000 CALLICOAT, KENNETH L. & BETTY J. RT. 1 BOX 566 PROCTORVILLE, OHIO 45669-00 PARCEL-ID 18-008-0211.000 CILLETTE, ROBERT P. & GERTRUD RT. 1 BOX 566 PROCTORVILLE, OHIO 45669-00 PARCEL-ID 18-008-0211.000 CILLETTE, ROBERT P. & GERTRUD RT. 1 BOX 566 PROCTORVILLE, OHIO 45669-00 PARCEL-ID 18-008-0300.000 CORBY, JOHN & EDNA RT. 2 BOX 219 PROCTORVILLE, OHIO 45669-00 PARCEL-ID 18-008-0300.000 GORBY, JOHN & EDNA RT. 2 BOX 219 PROCTORVILLE, OHIO PARCEL-ID 18-008-0300.000 GORBY, JOHN & EDNA RT. 2 BOX 219 PROCTORVILLE, OHIO PARCEL-ID 18-008-0500.000 GORBY, JOHN & EDNA RT. 2 BOX 219 PROCTORVILLE, OHIO PARCEL-ID 18-008-0500.000	LAWRENCE TAX DISTRICT 18-ROME TWP-FAIRLAND DESCRIPTION LAND IMPROVEMENTS TOTAL VALUE 1,290 00 1,290 1,290 00 1,290 1,290 00 1,290 15-01-22 28-721 PT. 0000.20A RES USE CODE 501 0 690 00 690 15-01-22 28-720 721 E1/2 0000.25A RES USE CODE 511 0 850 10,310 11,160 HOMES ITE VALUE LISTED BELOW 850 10,310 11,160 HOMES ITE VALUE LISTED BELOW 850 10,310 11,160 E15-01-22 720, 721 E 1/2 LESS 6.5 ACRES 0 0085.88A AGR USE CODE 101 AUV 6,760 6,520 13,280 HOMES ITE VALUE LISTED BELOW 2,120 6,520 8,640 15-01-22 720,721 E 1/2 LESS 6. 5ACRES 0000.32A RES USE CODE 501 1,050 00 1,050 E15-01-22 28-722 E PT. 0000.50A RES USE CODE 500 1,050 00 1,050 E15-01-22 28-723 ON S LINE E OF RD. 0001.00A AGR USE CODE 100 AUV 100 00 100 15-01-22 28-723 W END 001.00A AGR USE CODE 100 AUV 100 00 100 15-01-22 28-723 E PT. 0000.30A RES USE CODE 501 1,050 00 1,050 15-01-22 28-723 CN S LINE E OF RD. 001.00A AGR USE CODE 100 AUV 100 00 100 15-01-22 28-723 W END 001.00A AGR USE CODE 100 AUV 100 00 100 15-01-22 28-723 W END 001.00A AGR USE CODE 100 AUV 100 00 100 15-01-22 28-723 E PT. 0000.30A RES USE CODE 501 1,050 00 1,050 15-01-22 28-723 W END 001.00A AGR USE CODE 501 1,050 00 100 15-01-22 28-723 W END 001.00A AGR USE CODE 501 1,050 00 100 15-01-22 28-723 W END 001.00A AGR USE CODE 501 1,050 00 100 15-01-22 720,7350 8,600 HOMESITE VALUE LISTED BELOW	AL ESTATE TAXES AND SPE TAXES CHARGED		SMENTS			EST RATE PAGE NO 2 TOTAL ELINOUENT 4	483 C.D.	
3 3 3 3	A/R RED FACTOR 04.0546 OTH RED FACTOR 05.2538 REAL ESTATE TAX SERVICE 6600 BUSCH BLVD,SUITE 221 COLUMBUS. OHIO 43229 PARCEL-ID 18-007-1600.000 GILLETTE, DONALD 0. & WANDA L. RT. 1 BOX 594 PROCTORVILLE, OHIO 45669-000 PARCEL-ID 18-007-1700.000 GILLETTE, DONALD 0. & WANDA L. RT. 1 BOX 594 PROCTORVILLE, OHIO 45669-000 PARCEL-ID 18-007-1800.000 GILLETTE, ROBERT P. & GERTRUDD RT. 1 BOX 595 PROCTORVILLE, OHIO 45669-00 PARCEL-ID 18-008-0210.000 CALLICOAT, KENNETH L. & BETTY J. RT. 1 BOX 566 PROCTORVILLE, OHIO 45669-00 PARCEL-ID 18-008-0211.000 CALLICOAT, KENNETH L. & BETTY J. RT. 1 BOX 566 PROCTORVILLE, OHIO 45669-00 PARCEL-ID 18-008-0211.000 CORBY, JOHN & EDNA RT. 2 BOX 219 PROCTORVILLE, OHIO 45669-00 PARCEL-ID 18-008-0300.000 CORBY, JOHN & EDNA RT. 2 BOX 219 PROCTORVILLE, OHIO PARCEL-ID 18-008-0400.000 CORBY, JCHN & EDNA RT. 2 BOX 219 PROCTORVILLE, OHIO PARCEL-ID 18-008-0500.000 CORBY, JCHN & EDNA RT. 2 BOX 219 PROCTORVILE, OHIO PARCEL-ID 18-008-0500.000 CORBY, JCHN & EDNA RT. 2 BOX 219 PROCTORVILE, OHIO PARCEL-ID 18-008-0500.000 CORBY CORBY CORBY CORBY CORBY CORBY CORBY CORB	LAWRENCE TAX DISTRICT 18-ROME TWP-FAIRLAND DESCRIPTION LAND IMPROVEMENTS TOTAL VALUE 1,290 00 1,290 1,290 00 1,290 1,290 00 1,290 15-01-22 28-721 PT. 0000.20A RES USE CODE 501 0 690 00 690 15-01-22 28-720 721 E1/2 0000.25A RES USE CODE 511 0 850 10,310 11,160 HOMES ITE VALUE LISTED BELOW 850 10,310 11,160 HOMES ITE VALUE LISTED BELOW 850 10,310 11,160 E15-01-22 720, 721 E 1/2 LESS 6.5 ACRES 0 0085.88A AGR USE CODE 101 AUV 6,760 6,520 13,280 HOMES ITE VALUE LISTED BELOW 2,120 6,520 8,640 15-01-22 720,721 E 1/2 LESS 6. 5ACRES 0000.32A RES USE CODE 501 1,050 00 1,050 E15-01-22 28-722 E PT. 0000.50A RES USE CODE 500 1,050 00 1,050 E15-01-22 28-723 ON S LINE E OF RD. 0001.00A AGR USE CODE 100 AUV 100 00 100 15-01-22 28-723 W END 001.00A AGR USE CODE 100 AUV 100 00 100 15-01-22 28-723 E PT. 0000.30A RES USE CODE 501 1,050 00 1,050 15-01-22 28-723 CN S LINE E OF RD. 001.00A AGR USE CODE 100 AUV 100 00 100 15-01-22 28-723 W END 001.00A AGR USE CODE 100 AUV 100 00 100 15-01-22 28-723 W END 001.00A AGR USE CODE 100 AUV 100 00 100 15-01-22 28-723 E PT. 0000.30A RES USE CODE 501 1,050 00 1,050 15-01-22 28-723 W END 001.00A AGR USE CODE 501 1,050 00 100 15-01-22 28-723 W END 001.00A AGR USE CODE 501 1,050 00 100 15-01-22 28-723 W END 001.00A AGR USE CODE 501 1,050 00 100 15-01-22 720,7350 8,600 HOMESITE VALUE LISTED BELOW	AL ESTATE TAXES AND SPE TAXES CHARGED		SMENTS			EST RATE PAGE NO 2 TOTAL ELINOUENT 4	483 C.D.	



OWNER'S NAME		DESCRIPTION	A REAL PROPERTY.	THE REAL PROPERTY OF THE REAL PROPERTY.				PAGE NO		
MAILING ADDRESS	LAND		TOTAL VALUE	TAXES CHARGED	DECEMBER TAXES	PENALTY	JUNE TAXES PENA	TOTAL DELINQUENT	C.D. DATE	MEMO
ARCEL-ID 18-008-0700.000	5,600	00	5,600		1					
ULLER, SALEM, JR. & DONNA SU	E15-01-22 28	-725.726 W E								
PROCTORVILLE, OHIO 45669-00	PADDY		CODE 510							
ARCEL-ID 18-008-0800.000	2,460	4,720	7,180							
INGERY, RCNNIE G. & JANET BOX 500 PROCTORVILLE, OHIO	PADDY	725 726 W E	and the state						••••••	
ARCEL-ID 18-008-0801.000	0007.72A	AGR USE	CODE 101				1277 6 10			
			1,040							
INGERY, REX E. & MARGARET 3757 FOUR POLE RD.	FPADDY	725 726 W	END W C				••••••	••••	•••••	
HUNTINGTON, W. VA. ARCEL-ID 18-008-0802.000	0018.83A		CODE 100				2 1. V. 1			
	2,280	110	2,390							
URCHAN, VIRGIL	15-01-22 28	-725,726 W E	ND 10'	••••••		•••••••	••••••			
RT. 2 BOX 172 PROCTORVILLE, OHIO ARCEL-ID 18-008-0900.000	x150• STRIP 0000.03A	S OF LOT 17 RES USE	CODE 500							
	280	00	280							
AUNDERS, LENORE D.	15-01-22 28	-725,726 W E	ND 10'		• • • • • • • • • • • • • • • • • • • •					
013 C/O CITYFED MORTGAGE COMPANY	X150' STRIP	S OF LOT 18 RES USE	CODE 500			u.D.				
ATTM TAX DEPARTMENT 30 WARDER STREET	280		280	DAVID G. + Chery	1J. Wall	ker		-		
SPRINGFIELD, OHIO 45501								E Links		
ARCEL-ID 18-008-1000.000										
IELD, ZOLA 141 NIGHBERT AVE. LOGAN, W.VA. 25601		-723 724 725 2 A & 1A &		, 004 1.00						
LOGAN, W.VA. 25601 ARCEL-ID 18-008-1100.000	9,190	ACK USE		Thomas L + N	1 100	A Bur	IND IND			
4-20-88 SPLIT FROM 18-008-11					andu	C. aut	nam			
IELD, ZOLA		-723 724 725			• • • • • • • • • • • • • • • • • • • •					
IELD, ZOLA 141 NIGHBERT AVE. LOGAN, W.VA. 25601 ARCEL-ID 18-008-1100.000	DPT LESS 2A 0025.61A	AGR USE								
4-20-88 SPLIT TO 18-008-11 4-20-88 SPLIT TO 18-008-11	00.000 FIE	LD, ZOLA	D E AND KA							
THY L 4-20-88 SPLIT TO 18-008-11	.00.003 STA	RCHER, RONAL	D E AND KA							
OOTEN, RONALD E. & MICHELLE				••••••	••••••		•••••		•••••	
					-					
										*
				•						
TAX RATE A/R RED FACTOR 04.0546	LAWRENCE		COUNTY RE	ND DUPLICA OF REAL	AND PUBLIC	UTILITY PRO	01/20/89	TAX YEAR INTEREST RATE PAGE NO	-	
OTH RED FACTOR 05.2538	TAX DISTRICT	18-ROME TWP	-FAIKLAND	Non-transmission of the second states of the second	DECEMBER			Form	C.D.	мемо
OWNER'S NAME MAILING ADDRESS	LAND	IMPROVEMENTS	TOTAL VALUE	TAXES CHARGED	TAXES	PENALTY	TAXES PENA	LTY DELINQUENT		MEMO
	PT. PT. 1.	00 ACS.						-		
ROUTE 4 BOX 543 PROCTCRVILLE, OHIO 45669		RES USE	CODE 500							
Y PARCEL-ID 18-008-1100.001	2,220	00	2,220					in and the second		
STARCHER, RONALD E AND KATHY	L15-01-22 28	3-723 724 72	5 726 MI	•••••	••••••					
ROUTE 4 BOX 277 PROCTORVILLE, OHIO 45669	D PT PT 1.0	O ACRE	CODE 500				21111			
PARCEL-ID 18-008-1100.002	2,220	00	2,220							

14-20-88 SPLIT FRUM 18-008-110	10.000 FIELD, ZOCA
TARCHER, RONALD E AND KATHY L ROUTE 4 BOX 277	L15-01-22 28-723 724 725 726 MI D PT PT 1.00 ACRE RES USE CODE 500
PROCTORVILLE, OHIO 45669 ARCEL-ID 18-008-1100.003	2,220 00 2,220
04-20-88 SPLIT FROM 18-008-110	00.000 FIELD, ZOLA
TARCHER, RONALD E. & KATHY L.	15-01-22 28-723 724 725 726
RT. 4 BOX 277 PROCTORVILLE, OHIO 45669-000 PARCEL-ID 18-008-1101.000	MID PT
	4,430 00 4,430
BUCKNER, CLARENCE & FREDA LIFE	E15-1-22/28 725, 726 W END 0.50 AC (VOL 483 P 233)
R. 2 BOX 151 PROCTORVILLE, OHIO 45669	RES USE CODE 510
PARCEL-ID 18-008-1200.000	1,650 13,530 15,180 HOMESITE VALUE LISTED BELOW 1,650 13,530 15,180
FERGUSEN, MARY LEE	15-01-22 28-723,724,725,726 MI DPT.
RT. 1 BOX 26 PROCTORVILLE, OHIO PARCEL-ID 18-008-1300.000	0000.69A RES USE CODE 511
ARCEL-10 10 000	2,010 5,820 7,830 HOMESITE VALUE LISTED BELOW 2,010 5,820 7,830
FERGUSON, ELLEN RT. 1	15-01-22 28-723,724,725,726 MI DPT. 0000.69A RES USE CODE 511 RHI BOX 35 Det Date D
PROCTORVILLE, OHIO PARCEL-ID 18-008-1400.000	0000.69A RES USE CODE 511 2,010 3,520 5,530 HOMESITE VALUE LISTED BELOW 2,010 3,520 5,530 Julian Ferguson Life Est Mary Lee Ferguson & Sharon G. Spangler Rem C
BLACK, RCSEMMA F. RT. 1 BOX 20 PROCTORVILLE, OHIO 45669	15-1-22/28 723,724,725 MID PT LESS 4.91A. BAL=5.04ACS. AGR USE CODE 101
PARCEL-ID 18-008-1500.000	00 00 00 500-000 BLACK, ROSEMMA F.
02-03-88 SPLIT TO 18-008-15	500.003 BLACK, CHARLES F. & RHOND



-

	TO NONE THE FAIRCANE	S.D.			ST RATE PAGE NO 2486
OWNER'S NAME MAILING ADDRESS	DESCRIPTION LAND IMPROVEMENTS TOTAL VALUE	TAXES CHARGED	DECEMBER TAXES PENALTY	JUNE DEMALTY	TOTAL C.D.
					INQUENT DATE MEMO
ACK, ROSEMMA F.					
T. 1 BCX 20	15-1-22/28 723,724,725 MID PT LESS 5.01 BAL=6.28A				
RCEL-ID 18-008-1500.000	AGR USE CODE 101	a contract of the second	1.00	The second second	
	3,350 14,360 17,710 HOMESITE VALUE LISTED BELOW				
-03-88 SPLIT FROM 18-008-150	2,120 14,360 16,480 0.000 BLACK, ROSEMMA F.	0			
T. 1 BOX 19A	15-1-22/28 723,724,725 MID PT. 1.34ACS.		States States		
ROCTCRVILLE, OHIO 45669 X. SALE 12-18-84	RES USE CODE 51				
	2,330 17,220 19,55	0			
	15-1-22/28 723,724,725 MID PT		•••••••••••••••••••••••••••••••••••••••	•••••••••••••••••••	•••••
/O BANCOHIO MORTGAGE COM.					
1 NORTH HIGH STREET OLUMBUS, OHIO 43251	3,060 17,390 20,450	0			
RCEL-ID 18-008-1500.002					
	0.002 BLACK, ROBERT CRAIG & SI				
ACK, ROBERT CRAIG & SUSAN DE	15-1-22/28 723,724,725 MID PT	•••••••••••••••••••••••••••••••••••••••	•••••••••••••••••••••••••••••••••••••••	••••••	••••••
010	3.57ACS. RES USE CODE 50	1			
1 NORTH HIGH STREET	00 00 00	0			
OLUMBUS, OHIO 43251 RCEL-ID 18-008-1500.002					
-01-88 TRNSF TO 18-008-150	0.002 BLACK, SUSAN DENISE	- Andrew Martin			
	15-1-22/20 202 204 205 07 07				
T. 1 BOX 19-A	15-1-22/28 723,724,725 PT MID PT 0.10 A				
ROCTORVILLE, OHIO 45669 RCEL-ID 18-008-1500.003	AGR USE CODE 10				
	00 00 0	0	and the second second		
-03-88 SPLIT FROM 18-008-150	0.000 BLACK, ROSEMMA F.				
RTER, KENNY RAY AND KAREN G		•••••••••••••••••••••••••••••••••••••••	•••••••••••••••••••••••••••••••••••••••	••••••••••••••••	••••••
T. 1 BOX 21AA ROCTORVILLE, OHIO 45669	0000.49A RES USE CODE 59	9			
RCEL-ID 18-008-1501.000	1,610 1,120 2,73	0	10.00		
RRIS, PAUL V. & GOLDIE M.	15-01-22 28-723 724 725 MID PT		•••••••••••••••••••••••••••••••••••••••	••••••	
.C. BOX 331	LESS .65A & .59A .65A 0000.47A RES USE CODE 50				
RCEL-ID 18-008-1503.000	1,570 00 1,57				
		S ANY I HAVE AN ANY			
					-
				OPERTY	AX YEAR 1988
A/R RED FACTOR 04.0546	LAWRENCE COUNTY I	REAL ESTATE TAXES AND	SPECIAL ASSESSMENTS	INTERE	ST RATE PAGE NO 2487
	TAX DISTRICT 18-ROME TWP-FAIRLAN	and the second		IIINE '	
OWNER'S NAME MAILING ADDRESS	DESCRIPTION LAND IMPROVEMENTS TOTAL VALUE	TAXES CHARGED	TAXES PENALTY	JUNE TAXES PENALTY DE	LINQUENT C.D. MEMO
		S. S. Marson			
ORTER, KENNY RAY AND KAREN G RT. 1 BOX 21AA	PT MID PT				
PROCIORVILLE, OHIO 45669 ARCEL-ID 18-008-1504.000	0000.65A RES USE CODE 50				
	2,170 00 2,17	0			
	15-01-22 28-723 724 725 MID PT		•••••••••••••••••••••••••••••••••••••••	•••••	
CCUMAS, JENNIE H. LIFE ESI.	13 01 22 20 123 121 125 120				
AMLIN, DAVID A. LIFE EST. RT 1 BOX 28 A	0000.59A RES USE CODE 50 1,850 1,620 3,47	1			

ORTER, KENNY RAY AND KAREN	G.15-01-22 28-7.	23 724 725 PT				
RT. 1 BOX 21AA	0000.65A	RES USE CODE	501			
PROCTORVILLE, OHIO						11
45669	2,010	00 2	,010			
v						
ARCEL-ID 18-008-1506.000						
				•••••••••••••••••		
OSTER, RUSSELL L.	15-01-22 28-7	23,724,725 MID.	P			
AT 2 DOV 1/2	T					
PROCTORVILLE, OH. 45669-0	00 0001.60A	RES USE CODE	501			
ARCEL-ID 18-008-1600.000						
ANGLE ID IS SOU FORTE	1,020	00 1	,020			
				••••••		
LANKENSHIP, CARL R. & OTTIE	15-01-22 28-7	23,724,725 MID.	• P			
PROCTORVILLE, OHIO 45669	0001.03A	RES USE CODE	511			
ARCEL-ID 18-008-1700.000						
	00		00			
0-19-88 TRNSF TO 18-008-1	700.000 BLANK	ENSHIP, CARL R				
				••••••••••••••••••		
BLANKENSHIP, CARL R	15-01-22 28-7	23,724,725 MID.	• P			
RT. 1 BOX 22	T					
PROCTORVILLE, OHIO 45669	0001.03A	RES USE CODE	511			
ARCEL-ID 18-008-1700.000					and the second sec	
ARCEL-10 18-008-1100.000	2,300	5,290	7,590			
10-19-88 TRNSF FROM 18-008-1	700.000 BLANK	ENSHIP, CARL R.	. & OT			
BOSTER, RUSSELL L.	15-01-22 28-7	23,724,725 MID	• P			
BOSTER, RUSSELL L. RT. 2 BOX 143 PROCTORVILLE, OH. 45669-0	T		100			
PROCTORVILLE. OH. 45669-0	000 0010.20A	AGR USE CODE	100			
PARCEL-ID 18-008-1800.000		STATES AND STATES				111
PARCEL ID TO COO LOOSE	540	00	540			
INVESTORS ACCEPTANCE CORP	15-01-22 28-7	23,724,725 MID				
RT. 1 BOX 23	T		511			
PROCTORVILLE. OHIO	0001.30A	RES USE CODE	511			
PARCEL-ID 18-009-0100.000			7.360	and the second se		
ANOLE ID IS IN A	2,900	4,460	11500			
	1 1 1 1 1 1 1 1					
			0			
BOSTER, DCNALD & PATSY	15-01-22 28-7	23,724,725 MID	• •	THE REAL PROPERTY AND INCOME.		
P. C. BOX 65	T					
PROCTORVILLE, OHIO	0001.05A	RES USE CODE	500	Contraction of the second s		
PRODIONTICE POINTS						
				and the second se		
	The second s			The second second second		
				the second se		
			the first sector of the sector			





	AX DISTRICT		WP-FAIRLAND	EAL ESTATE TAXES AN	D OI LOIAL AUGE	SSMENTS	01/20/	89 INTE	REST RATE PAGE NO	2488	
OWNER'S NAME MAILING ADDRESS	LAND	DESCRIPTION	TOTAL VALUE	TAXES CHARGED	DECEMBER TAXES	PENALTY	JUNE TAXES	PENALTY	TOTAL DELINQUENT	C.D. DATE	мемо
ARCEL-ID 18-009-0200.000											
	110		110			No. 19	12. 13				
	15-01-22 28	3-725 PT.	E CODE 100		••••	••••••••	•••••	••••••	•••••		
LOGAN, W. VA. 25601	3,930		3,930				1				A CONTRACT
											No. March
RT. 1, BOX 29	0.45A 7 0000.46A	-723 PT MI	D PT LESS SURV 19 E CODE 511								
ARCEL-ID 18-009-0400.000	2,220	4.390	6,610		1.1.1.25.25						
1	2,220	ALUE LISTE	6,610								
HEPPARD, MARINDA MARIE RT. 1 BOX 29	15-01-22 28	B-PT 723 PT	MID PT E CODE 511		••••	••••••	•••••	•••••			•
PROCTORVILLE, OH. 45669-000 ARCEL-ID 18-009-0401.000	0	3,360	4,490	The second second second		10000					
ARDNER, CLARENCE C. ETAL RT. 1 BOX 631 PROCTORVILLE, OHIO 45669-000	0000.21A	8-723 PT 60 RES US	E CODE 511					1			
ARCEL-ID 18-009-0500.000	810	8,080	8,890 D BELOW								
	810										
	130' ON RI	D X 330'	LESS 0. E CODE 51								
CRDWN CITY, OH. ARCEL-ID 18-009-0600.000	0000.374		00								
3-10-88 TRNSF TO 18-009-060	0.000 BR	OWN, MERRIL	L & HAZEL			1					
ROWN, MERRILL & HAZEL	15-01-22 2	8-724 PT W	SIDE PD								
RT. 1 BOX 633	130' ON RI	D X 330"		1				1			
ARCEL-ID 18-009-0600.000		11,540	13,27	0		-		-			
		VALUE LISTE 11,540	13,27	D							
RT. 1 BOX 633	DS&WPT	8 PT 724 PT									
PROCTORVILLE, OHIO 45669 ARCEL-ID 18-009-0601.000	0000.55A 1,450		SE CODE 50								
3-10-88 TRNSF FROM 18-009-060					-						
											••
	DS & W PT	8 PT 724 P	SE CODE 50	1		-			0.501		
CROWN CITT, ON: 49025-000					*				1		
						10			Carlos and		
											•
~											
TAX RATE		GENE	BAL TAX LIST				OPERTY		TAX YEAR	1988	
A/R RED FACTOR 04.0546	LAWRENCE TAX DISTRICT			REAL ESTATE TAXES AN			01/20		EREST RATE PAGE NO		
OWNER'S NAME MAILING ADDRESS	1 4 4 1 1	DESCRIPTION		TAXES CHARGED	DECEMBER TAXES	PENALTY	JUNE TAXES	PENALTY		C.D. DATE	МЕМО
MAILING ADDRESS	LAND	IMPROVEMENTS	TOTAL VALUE								
PARCEL-ID 18-009-0601.000	00	00	o	0							
C3-10-88 TRNSF TO 18-009-06											
BUTCHER, RUSSELL E. & PEGGY J RT. 1 BOX 635	.15-01-22 2	28-724 PT.	SE CODE 51	1							
PROCTORVILLE, OHIO 45669-00								-		11	1

ARDNER, CLARENCE C.	OF RD LESS 4.88 ACRES BAL-98.					11
RI. I BUX 031	87 ACRES AGR USE CODE 101					
PRUCIURVILLE, UR. 49009-000	of ACRES How our our tot					
VOL 536 PG 592	20 990 4.980 34.860					111
ARCEL-ID 18-009-0800.000	29,880 4,980 34,860					
	HOMESITE VALUE LISTED BELOW					
7-05-88 SPLIT FROM 18-009-080	0.000 GARDNER, CLARENCE C.					
				The second second	and a state of the second	and all all all all all all all all all al
	·····					
CLADENCE C	15-01-22 28-723,724 PT. E1/2 W		1.000			
RT. 1 BOX 631	OF PD. 103.75 ACS.					
RT. 1 BOX 631	AGR USE CODE 101	And the second se				
PROCTORVILLE, OH. 45669-000	AOR OSE CODE TOT	10. P				
ARCEL-ID 18-009-0800.000	00 00 00					
07-05-88 SPLIT TO 18-009-080	0.000 GARDNER, CLARENCE C.					
07-05-88 SPLIT TO 18-009-080	0.001 GARDNER, CLARENCE C.	1				
07-05-88 SPLIT TO 18-009-080	0.002 GARDNER, CLARENCE C.					
0 00 01211 10 -	A A A A A A A A A A A A A A A A A A A					
0 00 01 21						
07-05-88 SPLIT TO 18-009-080			2			
07-05-88 SPLIT TO 18-009-080						
07-05-88 SPLIT TO 18-009-080						
07-05-88 SPLIT TO 18-009-080	0.009 GARDNER, CLARENCE C.		1.			
07-05-88 SPLIT TO 18-009-080	0.010 GARDNER, CLARENCE C.	and the second s				
07-05-88 SPLIT TO 18-009-080	0.011 GARDNER, CLARENCE C.					
07-05-88 SPLIT TO 18-009-080	0.012 GARDNER, CLARENCE C.					
	0.013 180090800013					
	GARDNER. CLARENCE C.		1. 1. 1. 1. 1. 1. 1. 1. 1. 1. 1. 1. 1. 1			
	0.015 GARDNER. CLARENCE C.					
	0.016 GARDNER, CLARENCE C.					11
07-05-88 SPLIT TO 18-009-080					C. Constant	
	LOT 1 GARDNER ESTATES RES USE CODE 500					
	TATES					
GARDNER, CLARENCE C.	LOT I GARDNER ESTATES			u, v.		
ROUTE 1 BOX 631	RES USE CODE 500					
PROCTORVILLE, OHIO 45669	2,830 00 2,830	0 1.01 11	Not ophis	m		
DADCEL-10 18-009-0800.001	2,830 00 2,830	Revice H. + Khondal	NOTICIAN	(m		
		Please that is a				
07-05-88 SPLIT FROM 18-009-08	GARDNER, CLARENCE C.					
07-05-88 SPLIT FROM 10 005 00.			in a second second			
	LOT 2 GARDNER ESTATES					
	LOT 2 CARONER ESTATES			UD.		
GARDNER, CLARENCE C.	LOT 2 GARDNER ESTATES AGR USE CODE 101 2,830 00 2,830					
ROUTE 1 BOX 631	AON OSE COSE	2-1-115 d Joyle	I.J. BAMS	2	- 1.40	
PROCTORVILLE, OHIO 45669	00 2.830	KODEF' C. TSOTU	w. Uning			
PARCEL-ID 18-009-0800.002	2,830 00 2,050	RT BOXGIN				
		0.00	1-2-2			
07-05-88 SPLIT FROM 18-009-08	0.000 GARDNER, CLARENCE C.	Proc		100000000000000000000000000000000000000		a la la la la
01-09-00 512111100 25 555						
				Constant of the state of the		
			Sec. 1			
	and the second sec					

• +	TAX RATE 37.10 A/R RED FACTOR 04.0546		ND DUPLICATE OF REAL AN	ID PUBLIC UT	TILITY PROPERTY	TAX YEAR	1988
	OTH RED FACTOR 05.2538 OWNER'S NAME MAILING ADDRESS	DESCRIPTION	S.D.	DECEMBER .	01/2	10/89 INTEREST RATE PAGE NO	2490
	GARDNER, CLARENCE C.	LAND IMPROVEMENTS TOTAL VALUE	TARES CHANGED	TAXES	PENALTY JUNE TAXES	PENALTY DELINQUENT	C.D. DATE MEMO
-		RES USE CODE 500	Roberts + Jours	U. Pome	<u>).</u>		
•	07-05-88 SPLIT FROM 18-009-08	00.000 GARDNER, CLARENCE C.	Robert E. + Joyce U RT I Box 614 Proc.	ame	122 1200		
•	GARDNER, CLARENCE C. ROUTE 1 BCX 631 PROCTORVILLE, OHIO 45669	LOT 4 GARDNER ESTATE RES USE CODE 500	R#2 Box 389 Proc. OH.	•••••••	•••••	••••••••	••••••
•	PARCEL-ID 18-009-0800.004 07-05-88 SPLIT FROM 18-009-08	2,830 00 2,830	Ralph J. + Bever	ly J. Th	iacKer -		
			Livita later to		at Na		
	PROCTORVILLE, OHIO 45669 PARCEL-ID 18-009-0800.005	LOT 5 GARDNER ESTATES RES USE CODE 500 2,830 00 2,830 00.000 GARDNER, CLARENCE C.	·012 0,050 xg t	#apore	Na. 25530		
	07-05-88 SPLIT FROM 18-009-08	0.000 GARDNER, CLARENCE C.	William N & M	ARY N.	Sein-	-	
	GARDNER, CLARENCE C. ROUTE 1 BOX 631 PROCTORVILLE, OHIO 45669	LOT 6 GARDNER ESTATES RES USE CODE 500 00 00 00					
		00 00 00 00.000 GARDNER, CLARENCE C. 00.006 GRIM, WILLIAM H. & MARY M					
4	GRIM, WILLIAM H. & MARY M.	LOT 6 GARDNER ESTATES					•••••
•	# 9 PINE CT. KENOVA W. VA. 25530 PARCEL-ID 18-009-0800.006						
e	07-15-88 TRNSF FROM 18-009-08						
	GARDNER, CLARENCE C. ROUTE 1 BOX 631 PROCTORVILLE, OHIO 45669	RES USE CODE 500					
9	PARCEL-ID 18-009-0800.007 07-05-88 SPLIT FROM 18-009-08						
	GARDNER, CLARENCE C.	LOT 8 GARDNER ESTATES RES USE CODE 500		••••••			•••••
	PARCEL-ID 18-009-0800.008						
	07-05-88 SPLIT FROM 18-009-08 GARDNER, CLARENCE C.						·····
•	ROUTE 1 BOX 631 PROCTCRVILLE, OHIO 45669	RES USE CODE 500 2,830 00 2,830					
5 G 5 G							
•			•			·	•
•							
\$	TAX RATE A/R RED FACTOR 04.0546 OTH RED FACTOR 05.2538	GENERAL TAX LIST A LAWRENCE COUNTY RE TAX DISTRICT 18-ROME TWP-FAIRLAND	AND DUPLICA OF REAL AN	ND PUBLIC UT	SMENTS	TAX YEAR INTEREST RATE 20/89 PAGE NO	
6	OWNER'S NAME MAILING ADDRESS	DESCRIPTION LAND IMPROVEMENTS TOTAL VALUE	TAXES CHARGED	DECEMBER TAXES	PENALTY JUNE TAXES	PENALTY TOTAL DELINQUENT	C.D. UEUO
0	07-05-88 SPLIT FROM 18-009-08	00.000 GARDNER, CLARENCE C.					
-	GARDNER, CLARENCE C. ROUTE 1 BOX 631	LOT 10 GARDNER ESTATES RES USE CODE 500	••••••••	••••••	•••••	•••••••	
•	PROCTORVILLE, OHIO 45669 PARCEL-ID 18-009-0800.010	2,830 00 2,830					
•		GO.000 GARDNER, CLARENCE C.					
•	ROUTE 1 BOX 631 PROCTORVILLE, OHIO 45669 PARCEL-ID 18-009-0800.011	RES USE CODE 500					
6	07-05-88 SPLIT FROM 18-009-08	GO.000 GARDNER, CLARENCE C.					
4	GARDNER, CLARENCE C. ROUTE 1 BCX 631 PROCTORVILLE. OHIO 45669	LOT 12 GARDNER ESTATES RES USE CODE 500 2,830 00 2,830					4
4	07-05-88 SPLIT FROM 18-009-04	GARDNER, CLARENCE C.					
4	GARDNER, CLARENCE C. ROUTE 1 BOX 631	LOT 13 GARDNER ESTATES AGR USE CODE 101	•••••••••	•••••••	•••••		
9	PROCTORVILLE, OHIO 45669 PARCEL-ID 18-009-0800.013	LUT 13 GARDNER ESTATES AGR USE CODE 101 2,830 00 2,830		1.4			
	07-05-88 TRNSF FROM 18-009-0				•••••	••••••	
5 5	ROUTE 1 BOX 631 PROCTORVILLE, OHIO 45669 PARCEL-ID 18-009-0800.013	LOT 13 GARDNER ESTATES AGR USE CODE 101 00 00 00					
•	07-05-88 SPLIT FROM 18-009-0 07-05-88 TRNSF TO 18-009-0	BOD.000 GARDNER, CLARENCE C. BOD.013 GARDNER, CLARENCE C.					
4	GARDNER, CLARENCE C. ROUTE 1 BOX 631	LOT 14 GARDNER ESTATES RES USE CODE 500 2,830 00 2,830					
4	PROCTORVILLE, OHIO 45669 PARCEL-ID 18-009-0800.014	2,830 00 2,830 800.000 GARDNER, CLARENCE C.	-				
					up,	•••••••	
•	PARCEL-ID 18-009-0800.015	2,830 00 2,830	STEPHEN E. + Sh	eila B. K	ORATI		
4	07-05-88 SPLIT FROM 18-009-0	800.000 GARDNER, CLARENCE C. LOT 16 GARDENER ESTATES RES USE CODE 500	and the second second				
6	GARDNER, CLARENCE C. ROUTE 1 BOX 631	LOT 16 GARDENER ESTATES RES USE CODE 500					
86960	THE PARTY OF THE P						
0							

•

OWNER'S NAME MAILING ADDRESS	DESCRIPTION	TAXES CHARGED	DECEMBER PENALTY	JUNE	TOTAL C.D.	A. C. Law
	LAND IMPROVEMENTS TOTAL VALUE		TAXES PENALTY	TAXES	TOTAL C.D. DELINQUENT DATE	мемо
	2,830 00 2,830					
-05-88 SPLIT FROM 18-009-0800						
H, JULIA 1 DX 630 RT. 1	5-01-22 28-723,724 PT E1/2 W OF RD. NE COR. W SIDE ROAD 0000.46A RES USE CODE 511				•••••	
RCEL-ID 18-009-1000.000	00 00 00					
18-88 TRNSF TO 18-009-1000	.000 HOOVER, LARRY L AND JULIA					
	OF RD. NE COR. W SIDE ROAD				••••••	
ILLERSPORT, OHIO 43046 RCEL-ID 18-009-1000.000	0000.46A RES USE CODE 511 1,210 9,240 10,450					
-18-88 TRNSF FROM 18-009-1000	HOMESITE VALUE LISTED BELOW 1,210 9,240 10,450					
	5-01-22 28-725 W END E OF RD PT. 0000.50A RES USE CODE 501					
ROCTORVILLE, OHIO 45669 RCEL-ID 18-009-1100.000				12 2 2		
ULAH BAPTIST CHURCH, INC. 1						
DOCTORVILLE, ONIO	0001.00A USE CODE 685 1,750 14,630 16,380					
	L5-01-22 28- 727 179.62' ON BEULAH X 485' 0002.00A RES USE CODE 501					
RCEL-1D 18-009-1300.000	00 00 00					
	15-01-22 28-727 E PT. 89.8' ON		•••••			
	BEULAH X 485" 0001.00A RES USE CODE 511					
	00 00 00					
VISAY & WEST, INC.	15-01-22 28-726,727 MID. E1/2 LESS 0.07AC. BAL. 2.47				•••••••••••••••••••••••••••••••••••••••	
ROWN CITY, OHIO 45623 RCEL-ID 18-C09-1500.000	RES USE CODE 501					
	1,010 00 1,010					
WRENCE COUNTY /O LAW. CO. COMMISSONERS	15-01-22 & 28 PT. 726,727 MID E1/2 PT 0.07ACS. COM USE CODE 400					
AWRENCE CO. COURTHOUSE RONTON, OHIO						
		And the second second second				
		•				
TAX RATE		ND DUPLICA OF REAL A			TAX YEAR 1988	
A/R RED FACTOR 04.0546 OTH RED FACTOR 05.2538	LAWRENCE TAX DISTRICT 18-ROME TWP-FAIRLAND	AL ESTATE TAXES AND SP	ECIAL ASSESSMENTS	01/20/89 IN	TEREST RATE PAGE NO 2493	
A/R RED FACTOR 04.0546	LAWRENCE COUNTY REA	AL ESTATE TAXES AND SP		01/20/89 IN	TEREST RATE	мемо
A/R RED FACTOR 04-0546 OTH RED FACTOR 05-2538	LAWRENCE COUNTY REA TAX DISTRICT 18-ROME TWP-FAIRLAND DESCRIPTION	AL ESTATE TAXES AND SP S.D.	ECIAL ASSESSMENTS	01/20/89 IN	TEREST RATE PAGE NO 2493	мемо
A/R RED FACTOR 04.0546 OTH RED FACTOR 05.2538 OWNER'S NAME MAILING ADDRESS ARCEL- ID 18-009-1500.001 TATE CF CHIO	LAWRENCE TAX DISTRICT 18-ROME TWP-FAIRLAND DESCRIPTION LAND IMPROVEMENTS TOTAL VALUE 290 00 290 15-01-22 28 PT 726 727 MID E1/	AL ESTATE TAXES AND SP S.D.	ECIAL ASSESSMENTS	01/20/89 IN	TEREST RATE PAGE NO 2493	мемо
A/R RED FACTOR 04.0546 OTH RED FACTOR 05.2538 OWNER'S NAME MAILING ADDRESS ARCEL- ID 18-009-1500.001 TATE OF CHIO COLUMBUS, DHIO	LAWRENCE TAX DISTRICT 18-ROME TWP-FAIRLAND DESCRIPTION LAND IMPROVEMENTS TOTAL VALUE 290 00 290 15-01-22 28 PT 726 727 MID E1/ 2PARCEL 370 WL 0012.10A USE CODE 600	AL ESTATE TAXES AND SP S.D.	ECIAL ASSESSMENTS	01/20/89 IN	TEREST RATE PAGE NO 2493	мемо
A/R RED FACTOR 04.0546 OTH RED FACTOR 05.2538 OWNER'S NAME MAILING ADDRESS ARCEL- ID 18-009-1500.001 TATE CF CHIO COLUMBUS, OHIO	LAWRENCE TAX DISTRICT 18-ROME TWP-FAIRLAND OESCRIPTION LAND IMPROVEMENTS TOTAL VALUE 290 00 290 15-01-22 28 PT 726 727 MID E1/ 2PARCEL 370 WL	AL ESTATE TAXES AND SP S.D.	ECIAL ASSESSMENTS	01/20/89 IN	TEREST RATE PAGE NO 2493	мемо
A/R RED FACTOR 04.0546 OTH RED FACTOR 05.2538 OWNER'S NAME MAILING ADDRESS ARCEL- ID 18-009-1500.001 TATE OF CHIO COLUMBUS, OHIO ARCEL- ID 18-009-1501.000	LAWRENCE TAX DISTRICT 18-ROME TWP-FAIRLAND DESCRIPTION LAND IMPROVEMENTS TOTAL VALUE 290 00 290 15-01-22 28 PT 726 727 MID E1/ 2PARCEL 370 WL 0012.10A USE CODE 600 4,240 00 4,240 15-01-22 28 726 727 MID E1/2 PARCEL 370-WD	AL ESTATE TAXES AND SP S.D.	ECIAL ASSESSMENTS	01/20/89 IN	TEREST RATE PAGE NO 2493	мемо
A/R RED FACTOR 04.0546 OTH RED FACTOR 05.2538 OWNER'S NAME MAILING ADDRESS ARCEL- ID 18-009-1500.001 TATE OF CHIO COLUMBUS, OHIO ARCEL- ID 18-009-1501.000	LAWRENCE TAX DISTRICT         COUNTY RE/ 18-ROME TWP-FAIRLAND           DESCRIPTION           LAND         IMPROVEMENTS         TOTAL VALUE           290         00         290           15-01-22         28         PT         726         727         MID         E1/ 2PARCEL         370         WL 0012.10A         USE         CODE         600           4,240         00         4,240         15-01-22         28         726         727         MID         E1/2	AL ESTATE TAXES AND SP S.D.	ECIAL ASSESSMENTS	01/20/89 IN	TEREST RATE PAGE NO 2493	мемо
A/R RED FACTOR 04.0546 OTH RED FACTOR 05.2538 WWNER'S NAME MAILING ADDRESS ARCEL- ID 18-009-1500.001 TATE CF CHIO COLUMBUS, OHIO ARCEL- ID 18-009-1501.000 TATE CF OHIO COLUMBUS, OHIO ARCEL- ID 18-009-1502.000	LAWRENCE TAX DISTRICT         COUNTY RE/ 18-ROME TWP-FAIRLAND           OBSCRIPTION           LAND         IMPROVEMENTS         TOTAL VALUE           290         00         290           15-01-22         28         PT 726         727         M ID         E1/           2PARCEL         370         WL         00         4,240           012.10A         USE         CODE         600           4,240         00         4,240           15-01-22         28         726         727         MID         E1/2           PARCEL         370-WL         00         4,240         00         4,240           15-01-22         28         726         727         MID         E1/2           PARCEL         370-WD         0000         4,240         00         4,240           15-01-22         28         726         727         MID         E1/2           PARCEL         370-WD         0000         400         200         200	AL ESTATE TAXES AND SP S.D.	ECIAL ASSESSMENTS	01/20/89 IN	TEREST RATE PAGE NO 2493	мемо
A/R RED FACTOR 04.0546 OTH RED FACTOR 05.2538 OWNER'S NAME MAILING ADDRESS ARCEL- ID 18-009-1500.001 TATE OF CHIO COLUMBUS, OHIO ARCEL- ID 18-009-1501.000 TATE OF OHIO COLUMBUS, OHIO ARCEL- ID 18-009-1502.000	LAWRENCE TAX DISTRICT         COUNTY RE/ 18-ROME TWP-FAIRLAND           DESCRIPTION           LAND         IMPROVEMENTS         TOTAL VALUE           290         00         290           15-01-22         28         PT         726         727         MID         E1/ 2PARCEL         370         WL           0012.10A         USE         CODE         600         4,240         00         4,240           15-01-22         28         726         727         MID         E1/2           PARCEL         370-WD         00         4,240         00         4,240           15-01-22         28         726         727         MID         E1/2           PARCEL         370-WD         0000.4,7A         USE         CODE         610           200         00         200         200         200         15-01-22         0000.78A         RES         USE         CODE         511         00         16-01-00         16-01         16-01         16-01         16-01         16-01         16-01         16-01         16-01         16-01         16-01         16-01         16-01         16-01         16-01         16-01         16-01         16-01	AL ESTATE TAXES AND SP S.D.	ECIAL ASSESSMENTS	01/20/89 IN	TEREST RATE PAGE NO 2493	мемо
A/R RED FACTOR 04.0546 OTH RED FACTOR 05.2538 WILLING ADDRESS ARCEL- ID 18-009-1500.001 TATE OF CHIO COLUMBUS, OHIO ARCEL- ID 18-009-1501.000 TATE OF OHIO COLUMBUS, OHIO ARCEL- ID 18-009-1502.000 CONES, BILLY JOE & SANDRA LEA RT. 4 BOX 293 PROCTORVILLE, OHIO 45669-000 ARCEL- ID 18-009-1503.000	LAWRENCE TAX DISTRICT         COUNTY RE/ 18-ROME TWP-FAIRLAND           DESCRIPTION           DESCRIPTION           LAND         IMPROVEMENTS         TOTAL VALUE           290         00         290           15-01-22         28         PT         726         727         MID         E1/ 290           290         00         290         00         290           IS-01-22         28         PT         726         727         MID         E1/ 200           2012.10A         USE         CODE         600         4,240         00         4,240           15-01-22         28         726         727         MID         E1/2           PARCEL         370-WD         000         4,240           0000.47A         USE         CODE         610           200         00         200         200         200           15-01-22         0000.78A         RES         USE         CODE         511           0         1,970         16,790         18,760         18,760	AL ESTATE TAXES AND SP S.D.	ECIAL ASSESSMENTS	01/20/89 IN	TEREST RATE PAGE NO 2493	мемо
A/R RED FACTOR 04.0546 OTH RED FACTOR 05.2538 WILLING ADDRESS ARCEL- ID 18-009-1500.001 TATE CF CHID COLUMBUS, DHID ARCEL- ID 18-009-1501.000 TATE OF OHID COLUMBUS, OHID ARCEL- ID 18-009-1502.000 OCNES, BILLY JOE & SANDRA LEA RT. 4 BOX 293 PROCTORVILLE, OHIO 45669-000 ARCEL- ID 18-009-1503.000	LAWRENCE TAX DISTRICT         COUNTY RE/ 18-ROME TWP-FAIRLAND           OBSCRIPTION           LAND         IMPROVEMENTS         TOTAL VALUE           290         00         290           15-01-22         28         PT 726         727         M ID         E1/           2PARCEL         370         WL         00         4,240           0012.10A         USE         CODE         600           4,240         00         4,240           15-01-22         28         726         727         M ID         E1/2           PARCEL         370-WD         000         4,240         00         4,240           15-01-22         28         726         727         M ID         E1/2           PARCEL         370-WD         0000.47A         USE         CODE         610           200         00         200         200         15-01-22         0000.78A         RES         USE         CODE         511           0         1,970         16,790         18,760         15-01-22         28-726,727         PT         PARC.1-A	AL ESTATE TAXES AND SP S.D.	ECIAL ASSESSMENTS	01/20/89 IN	TEREST RATE PAGE NO 2493	мемо
A/R RED FACTOR 04.0546 OTH RED FACTOR 05.2538 WWNER'S NAME MAILING ADDRESS ARCEL- ID 18-009-1500.001 TATE CF CHID COLUMBUS, OHIO ARCEL- ID 18-009-1501.000 TATE OF OHIO COLUMBUS, OHIO ARCEL- ID 18-009-1502.000 VCNES, BILLY JOE & SANDRA LEA RT. 4 BOX 293 PROCTORVILLE, OHIO 45669-000 PARCEL- ID 18-009-1503.000	LAWRENCE TAX DISTRICT         COUNTY RE/ 18-ROME TWP-FAIRLAND           DESCRIPTION           LAND         IMPROVEMENTS         TOTAL VALUE           290         00         290           15-01-22         28 PT         726         727 MID         E1/ 2PARCEL           290         00         290           15-01-22         28 PT         726         727 MID         E1/ 2PARCEL           290         00         4,240         00         4,240           15-01-22         28 726         727 MID         E1/2 PARCEL         370-WD           0000.47A         USE         CODE         610           200         00         200         200           15-01-22         0000.78A         RES         USE         CODE         511           0         1,970         16,790         18,760         15-01-22         28-726,727         PT         PARC.1-A           0         000.27A         RES         USE         CODE         511           1,130         20,520         21,650         21,650	AL ESTATE TAXES AND SP S.D.	ECIAL ASSESSMENTS	01/20/89 IN	TEREST RATE PAGE NO 2493	мемо
A/R RED FACTOR 04.0546 OTH RED FACTOR 05.2538 WILLING ADDRESS ARCEL- ID 18-009-1500.001 TATE OF CHIO COLUMBUS, OHIO ARCEL- ID 18-009-1501.000 TATE OF OHIO COLUMBUS, OHIO ARCEL- ID 18-009-1502.000 COLUMBUS, OHIO ARCEL- ID 18-009-1502.000 CONES, BILLY JOE & SANDRA LEA RT. 4 BOX 293 PROCTORVILLE, OHIO 45669-000 CARCEL- ID 18-009-1503.000 COCOMAS, JAMES F. & GENEIVE RT 4 BOX 290 PROCTORVILLE, OHIO 45669 ARCEL- ID 18-009-1600.000	LAWRENCE TAX DISTRICT         COUNTY RE/ 18-ROME TWP-FAIRLAND           OBSCRIPTION           LAND         IMPROVEMENTS         TOTAL VALUE           290         00         290           15-01-22         28 PT 726 727 MID E1/ 2PARCEL 370 WL 0012.10A         USE CODE 600           4,240         00         4,240           15-01-22         28 726 727 MID E1/2 PARCEL 370-WD 0000.47A         USE CODE 610           200         00         200           15-01-22         000.78A         RES USE CODE 511           0000.78A         RES USE CODE 511           15-01-22         28-726,727 PT PARC.1-A           0000.27A         RES USE CODE 511           1,130         20,520         21,650           HOMESITE VALUE LISTED BELOW 1,130         21,650	AL ESTATE TAXES AND SP S.D.	ECIAL ASSESSMENTS	01/20/89 IN	TEREST RATE PAGE NO 2493	MEMO
A/R RED FACTOR 04.0546 OTH RED FACTOR 05.2538 OWNER'S NAME MAILING ADDRESS ARCEL- ID 18-009-1500.001 TATE OF CHIO COLUMBUS, OHIO ARCEL- ID 18-009-1501.000 TATE OF OHIO COLUMBUS, OHIO ARCEL- ID 18-009-1502.000 COLUMBUS, OHIO ARCEL- ID 18-009-1502.000 COLOMAS, JAMES F. & GENEIVE RT 4 BOX 290 PROCTORVILLE, OHIO 45669 PARCEL- ID 18-009-1600.000 ARCEL- ID 18-009-1600.000	LAWRENCE TAX DISTRICT         COUNTY RE/ 18-ROME TWP-FAIRLAND           DESCRIPTION           LAND           LAND           DESCRIPTION           DESCRIPTION           LAND           DESCRIPTION           DESCRIPTION           COUNTY RE/ TWP-FAIRLAND           DESCRIPTION           DESCRIPTION           COUNTY RE/ TWP-FAIRLAND           OTAL VALUE           290         OTAL VALUE           OTA         USE CODE         6000           15-01-22         28-726,727 PT PARC.1-A           0000.27A         RES USE CODE         5111           1,130	AL ESTATE TAXES AND SP S.D.	ECIAL ASSESSMENTS	01/20/89 IN	TEREST RATE PAGE NO 2493	MEMO
A/R RED FACTOR 04.0546 OTH RED FACTOR 05.2538 WILLING ADDRESS ARCEL- ID 18-009-1500.001 TATE OF CHIO COLUMBUS, OHIO ARCEL- ID 18-009-1501.000 TATE OF OHIO COLUMBUS, OHIO ARCEL- ID 18-009-1502.000 COLUMBUS, OHIO ARCEL- ID 18-009-1502.000 CONES, BILLY JOE & SANDRA LEA RT. 4 BOX 293 PROCTORVILLE, OHIO 45669-000 CARCEL- ID 18-009-1503.000 COCOMAS, JAMES F. & GENEIVE RT 4 BOX 290 PROCTORVILLE, OHIO 45669 ARCEL- ID 18-009-1600.000	LAWRENCE TAX DISTRICT         COUNTY RE/ 18-ROME TWP-FAIRLAND           OBSCRIPTION           LAND           LAND           DESCRIPTION           OBSCRIPTION           LAND           LAND           DESCRIPTION           DESCRIPTION           COUNTY RE/ TWP-FAIRLAND           COUNTY RE/ TWP-FAIRLAND           COUNTY RE/ TWP-FAIRLAND           COUNTY RE/ TWP-FAIRLAND           COUNTY RE/ TWP-FAIRLAND           COUNTY RE/ TOTAL VALUE           290         OO           290         OO           15-01-22 28 PT 726 727 MID E1/2 PARCEL 370-WD 0000.47A         USE CODE 610           200         OO         2000           15-01-22         28 726 727 MID E1/2 PARCEL 370-WD 0000.78A         RES USE CODE 511           15-01-22         28-726,727 PT PARC.1-A 0000.27A         RES USE CODE 511           1,130         20,520         21,650           1,22         28-726,727 PT PARC.2-A 0000.13A	AL ESTATE TAXES AND SP S.D.	ECIAL ASSESSMENTS	01/20/89 IN	TEREST RATE PAGE NO 2493	MEMO
A/R RED FACTOR 04.0546 OTH RED FACTOR 05.2538 ARCEL- ID 18-009-1500.001 TATE CF CHIO COLUMBUS, OHIO ARCEL- ID 18-009-1501.000 TATE OF OHIO COLUMBUS, OHIO ARCEL- ID 18-009-1502.000 COLUMBUS, OHIO ARCEL- ID 18-009-1502.000 COLUMBUS, OHIO ARCEL- ID 18-009-1502.000 COLUMBUS, JAMES F. & GENEIVE RI 4 BOX 293 PROCTORVILLE, OHIO 45669 PARCEL- ID 18-009-1600.000 COMAS, JAMES F. & GENEIVE RI 4 BOX 290 PROCTORVILLE, OHIO 45669 PARCEL- ID 18-009-1600.000 COMAS, JAMES F. & GENIEVE RI 4 BOX 290 PROCTORVILLE, OHIO 45669 PARCEL- ID 18-009-1700.000	LAWRENCE TAX DISTRICT         COUNTY RE/ 18-ROME TWP-FAIRLAND           OESCRIPTION           LAND         IMPROVEMENTS         TOTAL VALUE           290         00         290           15-01-22         28 PT 726 727 MID E1/ 2PARCEL 370 WL 0012.10A         USE CODE 600           4,240         00         4,240           012.10A         USE CODE 610           4,240         00         4,240           15-01-22         28 726 727 MID E1/2           PARCEL 370-WD         0000.47A         USE CODE 610           200         00         200           15-01-22         0000.78A         RES USE CODE 511           0000.78A         RES USE CODE 511           1.970         16,790         18,760           15-01-22         28-726,727 PT PARC.1-A           0000.27A         RES USE CODE 511           1,130         20,520         21,650           HDMESITE VALUE LISTED BELOW         1,130         20,520         21,650           15-01-22         28-726,727 PT PARC.2-A         0000.13A         RES USE CODE 501           280         00         280         280         280	AL ESTATE TAXES AND SP S.D.	ECIAL ASSESSMENTS	01/20/89 IN	TEREST RATE PAGE NO 2493	MEMO
A/R RED FACTOR 04.0546 OTH RED FACTOR 05.2538 ARCEL- ID 18-009-1500.001 TATE CF CHIO COLUMBUS, OHIO ARCEL- ID 18-009-1501.000 TATE OF OHIO COLUMBUS, OHIO ARCEL- ID 18-009-1501.000 TATE OF OHIO COLUMBUS, OHIO ARCEL- ID 18-009-1502.000 COLUMBUS, OHIO ARCEL- ID 18-009-1502.000 COLUMBUS, JAMES F. & GENEIVE RT 4 BOX 293 PROCTORVILLE, OHIO 45669-000 ARCEL- ID 18-009-1503.000 COCOMAS, JAMES F. & GENEIVE RT 4 BOX 290 PROCTORVILLE, OHIO 45669 ARCEL- ID 18-009-1600.000 COCOMAS, JAMES F. & GENIEVE RT 4 BOX 290 PROCTORVILLE, OHIO 45669 ARCEL- ID 18-009-1700.000	LAWRENCE TAX DISTRICT         COUNTY RE/ 18-ROME TWP-FAIRLAND           OESCRIPTION           LAND         IMPROVEMENTS         TOTAL VALUE           290         00         290           15-01-22         28         PT         726         727         M ID         E1/           2PARCEL         370         WL         000         4,240           0012.10A         USE         CODE         600           4,240         00         4,240           15-01-22         28         726         727         MID         E1/2           PARCEL         370-WL         USE         CODE         600           4,240         00         4,240         00         4,240           15-01-22         28         726         727         MID         E1/2           PARCEL         370-WD         000         200         200         200           15-01-22         0000.78A         RES         USE         CODE         511           1,970         16,790         18,760         15-01-22         28-726,727         PT         PARC.1-A           0000.27A         RES         USE         CODE         511	AL ESTATE TAXES AND SP S.D.	ECIAL ASSESSMENTS	01/20/89 IN	TEREST RATE PAGE NO 2493	MEMO
A/R RED FACTOR 04.0546 OTH RED FACTOR 05.2538 ARCEL- ID 18-009-1500.001 TATE CF CHIO COLUMBUS, OHIO ARCEL- ID 18-009-1501.000 TATE OF OHIO COLUMBUS, OHIO ARCEL- ID 18-009-1501.000 TATE OF OHIO COLUMBUS, OHIO ARCEL- ID 18-009-1502.000 COLUMBUS, OHIO ARCEL- ID 18-009-1502.000 COLUMBUS, JAMES F. & GENEIVE RT 4 BOX 293 PROCTORVILLE, OHIO 45669-000 ARCEL- ID 18-009-1503.000 COCOMAS, JAMES F. & GENEIVE RT 4 BOX 290 PROCTORVILLE, OHIO 45669 ARCEL- ID 18-009-1600.000 COCOMAS, JAMES F. & GENIEVE RT 4 BOX 290 PROCTORVILLE, OHIO 45669 ARCEL- ID 18-009-1700.000	LAWRENCE TAX DISTRICT         COUNTY RE/ 18-ROME TWP-FAIRLAND           OESCRIPTION           LAND         IMPROVEMENTS         TOTAL VALUE           290         00         290           15-01-22         28 PT 726 727 MID E1/ 2PARCEL 370 WL 0012.10A         USE CODE 600           4,240         00         4,240           012.10A         USE CODE 610           4,240         00         4,240           15-01-22         28 726 727 MID E1/2           PARCEL 370-WD         0000.47A         USE CODE 610           200         00         200           15-01-22         0000.78A         RES USE CODE 511           0000.78A         RES USE CODE 511           1.970         16,790         18,760           15-01-22         28-726,727 PT PARC.1-A           0000.27A         RES USE CODE 511           1,130         20,520         21,650           HDMESITE VALUE LISTED BELOW         1,130         20,520         21,650           15-01-22         28-726,727 PT PARC.2-A         0000.13A         RES USE CODE 501           280         00         280         280         280	AL ESTATE TAXES AND SP S.D.	ECIAL ASSESSMENTS	01/20/89 IN	TEREST RATE PAGE NO 2493	MEMO
A/R RED FACTOR 04.0546 OTH RED FACTOR 05.2538 ARCEL-ID 18-009-1500.001 TATE CF CHID COLUMBUS, OHIO ARCEL-ID 18-009-1501.000 TATE OF OHIO COLUMBUS, OHIO ARCEL-ID 18-009-1501.000 TATE OF OHIO COLUMBUS, OHIO ARCEL-ID 18-009-1502.000 OCNES, BILLY JOE & SANDRA LEA RT. 4 BOX 293 PROCTORVILLE, OHIO 45669-000 ARCEL-ID 18-009-1503.000 MCCOMAS, JAMES F. & GENEIVE RT 4 BOX 290 PROCTORVILLE, OHIO 45669 ARCEL-ID 18-009-1600.000 MCCOMAS, JAMES F. & GENIEVE RT 4 BOX 290 PROCTORVILLE, OHIO 45669 ARCEL-ID 18-009-1700.000 MCCOMAS, JAMES F. & GENIEVE RT 4 BOX 290 PROCTORVILLE, OHIO 45669 ARCEL-ID 18-009-1700.000	LAWRENCE TAX DISTRICT         18-ROME TWP-FAIRLAND           DESCRIPTION           LAND         IMPROVEMENTS         TOTAL VALUE           290         00         290           15-01-22         28 PT 726 727 MID E1/ 2PARCEL 370 WL 0012.10A         USE CODE 600           4,240         00         4,240           000         4,240         00         4,240           15-01-22         28 726 727 MID E1/2 PARCEL 370-WD         0000.472         USE CODE 610           200         00         200         200         200           15-01-22         0000.78A         RES USE CODE 511         0000.200           15-01-22         28-726,727 PT PARC.1-A         0000.27A         RES USE CODE 511           1,970         16,790         18,760         15-01-22 28-726,727 PT PARC.1-A           0000.27A         RES USE CODE 511         1,130         20,520         21,650           HOMES ITE VALUE LISTED BELOW         1,130         20,520         21,650           15-01-22         28-726,727 PT PARC.2-A         0000.13A         RES USE CODE 501           280         00         280         280         280           -00-00         40 ON WILLIAMS ST 48         0000.14A         RES USE CODE 501	AL ESTATE TAXES AND SP S.D.	ECIAL ASSESSMENTS	01/20/89 IN	TEREST RATE PAGE NO 2493	MEMO
A/R RED FACTOR 04.0546 OTH RED FACTOR 05.2538 ARCEL- ID 18-009-1500.001 TATE CF CHID COLUMBUS, OHIO ARCEL- ID 18-009-1501.000 TATE OF OHIO COLUMBUS, OHIO ARCEL- ID 18-009-1501.000 TATE OF OHIO COLUMBUS, OHIO ARCEL- ID 18-009-1502.000 ARCEL- ID 18-009-1503.000 ARCEL- ID 18-009-1503.000 ARCEL- ID 18-009-1503.000 ARCEL- ID 18-009-1503.000 ARCEL- ID 18-009-1600.000 ARCEL- ID 18-009-1600.000 ARCEL- ID 18-009-1600.000 ARCEL- ID 18-009-1600.000 ARCEL- ID 18-009-1700.000 ARCEL- ID 18-009-1700.000 ARCEL- ID 18-009-1700.000 ARCEL- ID 18-009-1701.000 ARCEL- ID 18-009-1701.000	LAWRENCE TAX DISTRICT         18-ROME TWP-FAIRLAND           DESCRIPTION           LAND         IMPROVEMENTS         TOTAL VALUE           290         00         290           15-01-22         28 PT 726 727 MID E1/ 2PARCEL 370 WL 0012.10A         USE CODE 600           4,240         00         4,240           000         290         00         290           15-01-22         28 726 727 MID E1/2 PARCEL 370-WD 0000.47A         USE CODE 610           200         00         200           15-01-22         0000.78A         RES USE CODE 511           0         1,970         16,790         18,760           15-01-22         28-726,727 PT PARC.1-A         0000.27A           0000.27A         RES USE CODE 511         1,130           1,130         20,520         21,650           HOMES ITE VALUE LISTED BELOW         1,130         20,520           15-01-22         28-726,727 PT PARC.2-A         0000.13A           0000.13A         RES USE CODE 501           280         00         280           -00-00         40 ON WILLIAMS ST 48           0000.14A         RES USE CODE 501           15-01-22         28-726,727 PT PARC 3-A	AL ESTATE TAXES AND SP S.D.	ECIAL ASSESSMENTS	01/20/89 IN	TEREST RATE PAGE NO 2493	MEMO
A/R RED FACTOR 04.0546 OTH RED FACTOR 05.2538 ARCEL- ID 18-009-1500.001 TATE OF CHID COLUMBUS, OHIO ARCEL- ID 18-009-1501.000 TATE OF OHIO COLUMBUS, OHIO ARCEL- ID 18-009-1502.000 COLUMBUS, OHIO ARCEL- ID 18-009-1502.000 COLUMBUS, OHIO ARCEL- ID 18-009-1503.000 COMAS, JAMES F. & GENEIVE RT 4 BOX 290 PROCTORVILLE, OHIO 45669 PARCEL- ID 18-009-1600.000 CCOMAS, JAMES F. & GENIEVE RT 4 BOX 290 PROCTORVILLE, OHIO 45669 PARCEL- ID 18-009-1600.000 CCOMAS, JAMES F. & GENIEVE RT 4 BOX 290 PROCTORVILLE, OHIO 45669 PARCEL- ID 18-009-1700.000 CCOMAS, JAMES F. & GENIEVE RT 4 BOX 290 PROCTORVILLE, OHIO 45669 PARCEL- ID 18-009-1700.000 CCOMAS, JAMES F. & GENIEVE RT 4 BOX 287 PROCTORVILLE, OHIO 45669 PARCEL- ID 18-009-1701.000	LAWRENCE TAX DISTRICT         18-ROME TWP-FAIRLAND           DESCRIPTION           LAND         IMPROVEMENTS         TOTAL VALUE           290         00         290           15-01-22         28         PT 726         727         MID         E1/           2PARCEL         370         WL         002         4,240         00         4,240           15-01-22         28         726         727         MID         E1/2           PARCEL         370         WL         000         4,240           0012.10A         USE         CODE         600           4,240         00         4,240         15-01-22         28           0000.47A         USE         CODE         610           200         00         200         200           15-01-22         28-726,727         PT         PARC.1-A           0000.27A         RES         USE         CODE         511           1,130         20,520         21,650         15-01-22         28-726,727         PT         PARC.2-A           0000.13A         RES         USE         CODE         501         280         00         280           -0	AL ESTATE TAXES AND SP S.D.	ECIAL ASSESSMENTS	01/20/89 IN	TEREST RATE PAGE NO 2493	MEMO
A/R RED FACTOR 04.0546 OTH RED FACTOR 05.2538 ARCEL-ID 18-009-1500.001 TATE CF CHID COLUMBUS, OHID ARCEL-ID 18-009-1501.000 TATE OF OHID COLUMBUS, OHID ARCEL-ID 18-009-1501.000 TATE OF OHID COLUMBUS, OHID ARCEL-ID 18-009-1502.000 OCNES, BILLY JOE & SANDRA LEA RT. 4 BOX 293 PROCTORVILLE, OHIO 45669-000 ARCEL-ID 18-009-1503.000 ARCEL-ID 18-009-1503.000 ARCEL-ID 18-009-1600.000 ARCEL-ID 18-009-1600.000 ARCEL-ID 18-009-1600.000 ARCEL-ID 18-009-1700.000 ARCEL-ID 18-009-1700.000 ARCEL-ID 18-009-1701.000 ARCEL-ID 18-009-1701.000 ARCEL-ID 18-009-1701.000 ARCEL-ID 18-009-1701.000	LAWRENCE TAX DISTRICT         18-ROME TWP-FAIRLAND           DESCRIPTION           LAND         IMPROVEMENTS         TOTAL VALUE           290         00         290           15-01-22         28 PT 726 727 MID E1/ 2PARCEL 370 WL 0012.10A         USE CODE 600           4,240         00         4,240           000         200         00         200           15-01-22         28 726 727 MID E1/2 PARCEL 370-WD 0000.47A         USE CODE 610           200         00         200           15-01-22         0000.78A         RES USE CODE 511           0         1,970         16,790         18,760           15-01-22         28-726,727 PT PARC.1-A         0000.21,650           15-01-22         28-726,727 PT PARC.1-A         0000.21,650           15-01-22         28-726,727 PT PARC.2-A         0000.13A         RES USE CODE 501           1,130         20,520         21,650         15-01-22         28-726,727 PT PARC.2-A           0000.13A         RES USE CODE 501         280         00         280           -00-00         40 ON WILLIAMS ST 48         0000.280         280           -00-00         40 ON WILLIAMS ST 48         0000.27A         RES USE CODE 501	AL ESTATE TAXES AND SP S.D.	ECIAL ASSESSMENTS	01/20/89 IN	TEREST RATE PAGE NO 2493	MEMO
A/R RED FACTOR 04.0546 OTH RED FACTOR 05.2538	LAWRENCE TAX DISTRICT         COUNTY RE/ 18-ROME TWP-FAIRLAND           OESCRIPTION           LAND           LAND           LAND           DESCRIPTION           COUNTY RE/ TWP-FAIRLAND           LAND           LAND           LAND           DESCRIPTION           COUNTY RE/ TAX DISTRICT           COUNTY RE/ TAX DISTRICT           COUNTY RE/ TAX DISTRICT           TOTAL VALUE           290         000         290           OTAL VALUE           290         OO         290           OTAL VALUE           OTAL VALUE           OTAL VALUE           OTAL VALUE           OTAL VALUE           OTAL VALUE           TWD           OTAL VALUE           OTAL VALUE           OTAL VALUE           OTAL VALUE           OTAL VALUE           OTAL VALUE           OTA	AL ESTATE TAXES AND SP S.D.	ECIAL ASSESSMENTS	01/20/89 IN	TEREST RATE PAGE NO 2493	MEMO
A/R RED FACTOR 04.0546 OTH RED FACTOR 05.2538 ARCEL- ID 18-009-1500.001 TATE CF CHID COLUMBUS, 0HIO ARCEL- ID 18-009-1501.000 TATE OF OHIO COLUMBUS, 0HIO ARCEL- ID 18-009-1502.000 TATE OF OHIO COLUMBUS, 0HIO ARCEL- ID 18-009-1502.000 TORES, BILLY JOE & SANDRA LEA RT. 4 BOX 293 PROCTORVILLE, 0HIO 45669-000 PARCEL- ID 18-009-1503.000 ARCEL- ID 18-009-1503.000 ARCEL- ID 18-009-1600.000 ARCEL- ID 18-009-1600.000 ARCEL- ID 18-009-1600.000 ARCEL- ID 18-009-1700.000 ARCEL- ID 18-009-1700.000 ARCEL- ID 18-009-1700.000 ARCEL- ID 18-009-1701.000 ARCEL- ID 18-009-1701.000 ARCEL- ID 18-009-1701.000 ARCEL- ID 18-009-1701.000 ARCEL- ID 18-009-1701.000 ARCEL- ID 18-009-1800.000 ARCEL- ID 18-009-1800.000	LAWRENCE TAX DISTRICT         18-ROME         TWP-FAIRLAND           DESCRIPTION           LAND         IMPROVEMENTS         TOTAL VALUE           290         00         290           15-01-22         28         PI         726         727         MID         E1//           2PARCEL         370         WL         USE         CODE         600           4,240         00         4,240         04,240         4,240           15-01-22         28         726         727         MID         E1//2           PARCEL         370-WD         USE         CODE         610           200         00         200         200         200           15-01-22         28-726,727         PT         PARC.1-A           0000.78A         RES         USE         CODE         511           1,30         20,520         21,650         15-01-22         28-726,727         PT         PARC.1-A           0000.27A         RES         USE         CODE         511         1,130         20,520         21,650           15-01-22         28-726,727         PT         PARC.2-A         0000.13A         RES         USE         CODE </td <td>AL ESTATE TAXES AND SP S.D.</td> <td>ECIAL ASSESSMENTS</td> <td>01/20/89 IN</td> <td>TEREST RATE PAGE NO 2493</td> <td>MEMO</td>	AL ESTATE TAXES AND SP S.D.	ECIAL ASSESSMENTS	01/20/89 IN	TEREST RATE PAGE NO 2493	MEMO
A/R RED FACTOR 04.0546 OTH RED FACTOR 05.2538	LAWRENCE TAX DISTRICT         18-ROME         TWP-FAIRLAND           DESCRIPTION           LAND         IMPROVEMENTS         TOTAL VALUE           290         00         290           15-01-22         28         PI         726         727         MID         E1// 2PARCEL           290         00         4,240         00         4,240           15-01-22         28         726         727         MID         E1/2           PARCEL         370         WL         USE         CODE         600           15-01-22         28         726         727         MID         E1/2           PARCEL         370-WD         USE         CODE         610           200         00         200         200         200           15-01-22         28-726,727         PT         PARC.1           A         0000.78A         RES         USE         CODE         511           1,970         16,790         18,760         15-01-22         28-726,727         PT         PARC.1           A         0000.27A         RES         USE         CODE         511           1,130         20,520         21,650 <td>AL ESTATE TAXES AND SP S.D.</td> <td>ECIAL ASSESSMENTS</td> <td>01/20/89 IN</td> <td>TEREST RATE PAGE NO 2493</td> <td></td>	AL ESTATE TAXES AND SP S.D.	ECIAL ASSESSMENTS	01/20/89 IN	TEREST RATE PAGE NO 2493	

A/R RED FACTOR 04.0546 OTH RED FACTOR 05.2538	LAWRENCE TAX DISTRICT	18-ROME TWP		ND DUPLICATE OF RE AL ESTATE TAXES AN S.D.	ID SPECIAL ASSI	ESSMENTS	01/20/	INTE	TAX YEAR REST RATE		1 1 1 1 1 1
OWNER'S NAME MAILING ADDRESS	LAND	DESCRIPTION	TOTAL VALUE	TAXES CHARGED	DECEMBER	PENALTY	JUNE		PAGE NO	2494 C.D.	
			TOTAL VALUE		TAXES		TAXES	PENALIT	TOTAL DELINQUENT	DATE	МЕМО
ROCTORVILLE, OHIO 45669	2LESS 0.17AC 0000.83A		CODE 511					· ·			
RCEL-ID 18-010-0200.000	2,140 HOMESITE VA	13,730	15,870								
	2,140		15,870					1910			
HART, JACK & DANITA D LUTHER ARDEN	15-01-22 28- E 1/2 PT	726 727 PT	MID		••••		••••••	••••••	••••••	•••••	
728 BEULAH LN. ROCTORVILLE, OHIO 45669-000			CODE 511								
RCEL-ID 18-010-0201.000	HOMESITE VA 850	10,210 LUE LISTED 10,210	11,060 BELOW 11,060		-						
AKE, LARRY FRANKLIN & LOIS J	15-01-22 28-	727 PT MID	E1/2 ON	•••••	••••	•••••••	•••••	••••••			
N F. 4 BOX 167	RD. LESS 2. CS.	12ACS. BAL	. 0.56A CODE 511	1.19							
ROCTORVILLE, OHIO 45669 30,000 SALE ON 3/6/86 RCEL-ID 18-010-0300.000	5,390	5,550	10,940								
TON, JCHN P. SR.	15-1-22 & 28	727 PT MID	E1/2 0	•••••	•••••	••••••	••••••	••••••			
T. 4 ROCTORVILLE, OHIO 45669 RCEL-ID 18-010-0300.001	N RD 0.55AC		CODE 501		-						
	1,770	00	1,770								
YNTER, WILLIAM DAVID & BARBA	15-01-22 & 2		T MID E	•••••	•••••	••••••		••••••	•••••		
T. 4 KELLI COURT ROCTORVILLE, OHIO 45669	1/2 ON RD	0.80ACS. RES USE	CODE 511								
78,000 SALE ON 11/04/85 RCEL-ID 18-010-0300.002	1,860	22,720	24,580								
RBOUR, EARL E. AND JOANNE			E 1/2 0	••••••	••••	••••••	•••••	••••••	•••••		
.0. BOX 645 ROCTORVILLE, OHIO 45669 RCEL-ID 18-010-0300.003	N RD. PT.		CODE 501								
	1,330	20,370	21,700	1.1.1							
MLINSON, MERRILL E. ND VIRGI			E1/2 CN	••••••	•••••	••••••	•••••	••••••		• • • • • • •	
A MAXINE T. 4, BOX 177-H	RD PT. 0.		CODE 501					-			
ROCTORVILLE, OHIO 45669 RCEL-ID 18-010-0300.004	1,310	23,040	24,350								
LLIS, LARRY E. AND BEVERLY A	-00-00 KEL	LI COURT SE	••••••		•••••		•••••	•••••	•••••		
T 1 BOX 131	PARCEL 1 0000.00A	RES USE	CODE 500					-			
HESAPEAKE, OHIO 45619 RCEL-ID 18-010-0302.000	2,660	00	2,660								
INE, JOHN W. AND BRENDA P.		LI COURT SU		• • • • • • • • • • • • • • • • • • • •				•••••		•••••	
OUTE 4 BOX 179 ROCTORVILLE, OHIO 45669	PARCEL 2 0000.00A		CODE 510				1.				
RCEL-ID 18-010-0303.000	2,580	17,360	19,940		0.0			1975			
	1. 1.							104.1			
							-		1		
				•							
TAX RATE		GENER	TAXLIST		EAL AND PUBLIC		OPERTY		TAX YEAR	1988	
A/R RED FACTOR 04-0546	LAWRENCE TAX DISTRICT		COUNTY BI	AL ESTATE TAXES A	ND SPECIAL ASS	ESSMENTS	01/20		PAGE NO	2495	
OWNER'S NAME MAILING ADDRESS	LAND	DESCRIPTION	TOTAL VALUE	TAXES CHARGED	DECEMBER TAXES	PENALTY	JUNE TAXES	PENALTY	TOTAL DELINQUENT	C.D. DATE	МЕМО
			REIOH								
	HUMESTIE V. 2,580	ALUE LISTED 17,360	19,940								
GREEN, CPAL E. (AKA OPAL ALLEN)	E -00-00 KE PARCEL 3	LLI COURT S	JBDIV								
RT. 4 BCX 181 PROCTCRVILLE, OHIO 45669	0000.00A		CODE 510								
ARCEL-ID 18-010-0304.000	2,580	19,620	22,200								

RT. 4 BOX 182 PROCTORVILLE, OHIO 45669	4 RES USE CODE 510	
PARCEL-ID 18-010-0305.000	2,580 15,000 17,580 HOMESITE VALUE LISTED BELOW 2,580 15,000 17,580	
CLAYTCR, WILLIAM H. & HELEN D. RT. 4 BOX 184	PARCEL 5	
PROCTORVILLE, OHIO PARCEL-ID 18-010-0306.000	0000.00A RES USE CODE 500 2,580 00 2,580	
	AND AN AFLIT COURT SUBDLY.	
CLAYTOR, WILLIAM H. & HELEN D.	PARCEL 6	
RT. 4 BOX 184 PROCTORVILLE, OHIO	0000.00A RES USE CODE 510	
PARCEL-ID 18-010-0307.000	2,580 17,910 20,490	
	HOMESITE VALUE LISTED BELOW	
	2,580 17,910 20,490	
TALIAFERRO, CARL & SHERRI	-00-00 KELLI COURT SUBDIV.	
PT. 3 BOX 538	PARCEL 7	
PROCTORVILLE, OHIO 45669	0000.00A RES USE CODE 510	
PARCEL-ID 18-010-0308.000	2,220 23,710 25,930	
PLYBON, ROBERT & MARY	-00-00 KELLI COURT SUBDIV. Rt 4 Boy 1M A-3 Proctorville, Dk.0	
P.C. BOX 246		
CHESAPEAKE, OHIO	0000.00A KES OSE COSE THE	
PARCEL- ID 18-010-0309.000	2,220 00 2,220 MARK and BEVERLY Bailey	
MCCONNELL, JERRY & MICHELLE	-00-00 KELLI COURT SUBDIV. PARCEL 9	
RT. 4 BOX 177A PROCTCRVILLE, DH. 45669-000	0 0000.00A RES USE CODE 500	
PROCTORVILLE, OH. 45889-000 PARCEL-ID 18-010-0310.000		
PARCEL-ID IS SIS	2,220 00 2,220	
	· · · · · · · · · · · · · · · · · · ·	
MCCONNELL, JERRY L. & MICHELLE	E -00-00 KELLI COORT SOBDIV	
DROCTCRVILLE. OH. 45669-000	0 0000.00A RES USE CODE 510	
PARCEL-ID 18-010-0311.000	2,220 21,230 23,450	
	HOMESITE VALUE LISTED BELOW	
	2,220 21,230 23,450	
A REAL PROPERTY OF THE REAL PR		





OWNER'S NAME MAILING ADDRESS	DESCRIPTION LAND IMPROVEMENTS TOTAL VALUE		CEMBER TAXES PENALTY	JUNE TAXES PENALTY	TOTAL C. DELINQUENT DA	
RFORD, JCHN W. &	-00-00 KELLI COURT SUBDIV					
TRICIA LEE T. 4 BOX 177 ROCTORVILLE, DHIO	PARCEL LI 0000.30A RES USE CODE 500					
RCEL-ID 18-010-0312.000	2,220 00 2,220					
RFORD, JCHN W. JR. & PATRICI RT. 4 BOX 177	PARCEL 12		••••••	•••••	••••••••••	
RCEL-ID 18-010-0313.000	0000.00A RES USE CODE 510 2,300 21,320 23,620					
	HOMESITE VALUE LISTED BELOW 2,300 21,320 23,620					
JTCHINSON, WENDELL WAYNE & DROTHY J. RT.4 P.O. BOX 177 E. KELL	-00-00 KELLI COURT SUBDIV. PARCEL 13 0000.00A RES USE CODE 510					
PROCTORVILLE, CHIO 45669 ARCEL-ID 18-010-0314,000	2,380 18,720 21,100 HOMESITE VALUE LISTED BELOW					
AULKNER, JACK F. & FLEETA	2,380 18,720 21,100					
TO JACK FAULKNER	PARCEL 14 0000.00A RES USE CODE 510	RAY 4 BOXIT PROC.C. JEFFREY M. 4 DaRlaM.				
PROCTORVILLE, OHIO ARCEL-ID 18-010-0315.000	HOMESITE VALUE LISTED BELOW	JEthey M. & Dakiam.	LYON	Same Int	10220	
ADE, LARRY O. AND CYNTHIA G.	2,380 15,180 17,560 -00-00 KELLI COURT SUBDIV.	•••••••••••••••••••••••••••••••••••••••	••••••	•••••		••••
RT. 4 BOX 177C PROCTORVILLE, OHIO 45669 ARCEL-ID 18-010-0316.000	PARCEL 15 0000.00A RES USE CODE 510					
	2,380 17,720 20,100 HOMESITE VALUE LISTED BELOW 2,380 17,720 20,100					
ULL, EILEEN 192 NEEDLEWOCD LANE	-00-00 KELLI COURT SUBDIV PARCEL 16		•••••	•••••		
192         NEEDLEWBOD LANE           REYNGLDS BURG, OHIO         43068           ARCEL-ID         18-010-0317.000	1,850 14,670 16,520					
MITH, FOBERT M. & BRENDA W. R. 4 BOX 1778 PROCTORVILLE, DHIO 45669-00	-00-00 KELLI COURT SUBDIV PARCEL 17 0 0000.00A RES USE CODE 510		IN REPORT			
ARCEL-ID 18-010-0318.000	1,850 16,390 18,240 HOMESITE VALUE LISTED BELOW					
AILEY, MARK A. & BEVERLY	1,850 16,390 18,240 -00-00 KELLI COURT SUBDIV		••••••	•••••	••••••••	••••
RT. 4 KELLI COURT PROCTORVILLE, OHIO 45669 ARCEL-ID 18-010-0319.000	PARCEL 18 0000.00A RES USE CODE 510					
	2,300 18,350 20,650					
Ţ						
TAX RATE A/R RED FACIO 04 - 0546	LAWRENCE COUNTY R	AND DUPLICA OF REAL AND		5	TAX YEAR 19 NTEREST RATE	
TAX RATE A/R RED FACTON 04.0546 OTH RED FACTOR 05.2538 OWNER'S NAME MAILING ADDRESS	GENERAL TAX LIST	EAL ESTATE TAXES AND SPEC			NTEREST RATE PAGE NO 24	
A/R RED FACTOR 04.0546 OTH RED FACTOR 05.2538 OWNER'S NAME MAILING ADDRESS	GENERAL TAX LIST LAWRENCE TAX DISTRICT 18-ROME TWP-FAIRLAND DESCRIPTION LAND IMPROVEMENTS TOTAL VALUE	EAL ESTATE TAXES AND SPEC	DECEMBER DENALTY	01/20/89	NTEREST RATE PAGE NO 24	97
A/R RED FACTOR 04.0546 OTH RED FACTOR 05.2538 OWNER'S NAME MAILING ADDRESS STILLPASS, MARTY J. & DEBORAH & COAL SYSTEMS INC. RI. 3 BOX 4 PROCTORVILLE, OHIO 45669	GENERAL TAX LIST LAWRENCE TAX DISTRICT 18-ROME TWP-FAIRLAND DESCRIPTION LAND IMPROVEMENTS TOTAL VALUE	EAL ESTATE TAXES AND SPEC	DECEMBER DENALTY	01/20/89	NTEREST RATE PAGE NO 24	97
A/R RED FACTOR 04.0546 OTH RED FACTOR 05.2538 OWNER'S NAME MAILING ADDRESS STILLPASS, MARTY J. & DEBORAH & COAL SYSTEMS INC. RI. 3 BOX 4 PROCTORVILLE, OHIO 45669 PARCEL-ID 18-010-0500.000	GENERAL TAX LIST COUNTY R TAX DISTRICT 18-ROME TWP-FAIRLAND DESCRIPTION LAND IMPROVEMENTS TOTAL VALUE 15-1-2/28 726, 727 E PT W OF R D LESS 2.25ACS BAL=8.06 RES USE CODE 500 00 00 00	EAL ESTATE TAXES AND SPEC	DECEMBER DENALTY	01/20/89	NTEREST RATE PAGE NO 24	97
A/R RED FACTOR 04.0546 OTH RED FACTOR 05.2538 OWNER'S NAME MAILING ADDRESS STILLPASS, MARTY J. & DEBORAN & COAL SYSTEMS INC. RI. 3 BOX 4 PROCTCRVILLE, OHIO 45669 PARCEL-ID 18-010-0500.000 05-05-88 SPLIT TO 18-010-01 ORAH & COAL 05-05-88 SPLIT TO 18-010-01 ORAH & COAL	GENERAL TAX LIST COUNTY R TAX DISTRICT 18-ROME TWP-FAIRLAND DESCRIPTION LAND IMPROVEMENTS TOTAL VALUE 15-1-2/28 726, 727 E PT W OF R D LESS 2.25ACS BAL=8.06 RES USE CODE 500 00 00 00 500.000 STILLPASS, MARTY J. & DE L SYSTEMS INC. 500.009 STILLPASS, MARTY J. & DE	EAL ESTATE TAXES AND SPEC	DECEMBER DENALTY	01/20/89	NTEREST RATE PAGE NO 24	97
A/R RED FACTOR 04.0546 OTH RED FACTOR 05.2538 OWNER'S NAME MAILING ADDRESS STILLPASS, MARTY J. & DEBORAN & COAL SYSTEMS INC. RI. 3 BOX 4 PROCTORVILLE, OHIO 45669 PARCEL-ID 18-010-0500.000 05-05-88 SPLIT TO 18-010-00 ORAH & COA 05-05-88 SPLIT TO 18-010-00 ORAH L. 05-05-88 SPLIT TO 18-010-00	GENERAL TAX LIST COUNTY R TAX DISTRICT 18-ROME TWP-FAIRLAND DESCRIPTION LAND IMPROVEMENTS TOTAL VALUE 15-1-2/28 726, 727 E PT W OF R D LESS 2.25ACS BAL=8.06 RES USE CODE 500 00 00 00 500.000 STILLPASS, MARTY J. & DE STOLLPASS, MARTY J. & DE 500.010 STILLPASS, MARTY J. & DE	EAL ESTATE TAXES AND SPEC	DECEMBER DENALTY	01/20/89	NTEREST RATE PAGE NO 24	97
A/R RED FACTOR 04.0546 OTH RED FACTOR 05.2538 OWNER'S NAME MAILING ADDRESS STILLPASS, MARTY J. & DEBORAN & COAL SYSTEMS INC. RI. 3 BOX 4 PROCTORVILLE, OHIO 45669 PARCEL-ID 18-010-0500.000 05-05-88 SPLIT TO 18-010-00 ORAH & COA 05-05-88 SPLIT TO 18-010-00 ORAH L. 05-05-88 SPLIT TO 18-010-00 ORAH L. 05-05-88 SPLIT TO 18-010-00 STILLPASS, MARTY J. & DEBORA & COAL SYSTEMS INC.	GENERAL TAX LIST COUNTY R TAX DISTRICT 18-ROME TWP-FAIRLAND DESCRIPTION LAND IMPROVEMENTS TOTAL VALUE 15-1-2/28 726, 727 E PT W OF R D LESS 2.25ACS BAL=8.06 RES USE CODE 500 00 00 00 500.000 STILLPASS, MARTY J. & DE SYSTEMS INC. 500.009 STILLPASS, MARTY J. & DE 500.010 STILLPASS, MARTY J. & DE 500.010 STILLPASS, MARTY J. & DE	EAL ESTATE TAXES AND SPEC	DECEMBER DENALTY	01/20/89	NTEREST RATE PAGE NO 24	97
A/R RED FACTOR 04.0546 OTH RED FACTOR 05.2538 OWNER'S NAME MAILING ADDRESS STILLPASS, MARTY J. & DEBORAN & COAL SYSTEMS INC. RI. 3 BOX 4 PROCTORVILLE, OHIO 45669 PARCEL-ID 18-010-0500.000 05-05-88 SPLIT TO 18-010-00 ORAH & COA 05-05-88 SPLIT TO 18-010-00 ORAH & COA 05-05-88 SPLIT TO 18-010-00 ORAH & COA STILLPASS, MARTY J. & DEBORA & COAL SYSTEMS INC. RT. 3 BOX 4 PROCTORVILLE, OHIO 45669 PARCEL-ID 18-010-0500.000	GENERAL TAX LIST COUNTY R TAX DISTRICT 18-ROME TWP-FAIRLAND DESCRIPTION LAND IMPROVEMENTS TOTAL VALUE 15-1-2/28 726, 727 E PT W OF R D LESS 2.25ACS BAL=8.06 RES USE CODE 500 00 00 00 500.000 STILLPASS, MARTY J. & DE L SYSTEMS INC. 500.009 STILLPASS, MARTY J. & DE S00.010 STILLPASS, MARTY J. & DE S00.010 STILLPASS, MARTY J. & DE H 15-1-22 28 726, 727 E PT W OF RD UND 2/3 LESS 1.40 BALANCE=8 .91 ACS RES USE CODE 500 00 00 00	EAL ESTATE TAXES AND SPEC	DECEMBER DENALTY	01/20/89	NTEREST RATE PAGE NO 24	97
A/R RED FACTOR 04.0546 OTH RED FACTOR 05.2538 OWNER'S NAME MAILING ADDRESS STILLPASS, MARTY J. & DEBORAN & COAL SYSTEMS INC. RI. 3 BOX 4 PROCTORVILLE, OHIO 45669 PARCEL-ID 18-010-0500.000 05-05-88 SPLIT TO 18-010-0 ORAH & COA 05-05-88 SPLIT TO 18-010-0 ORAH L. 05-05-88 SPLIT TO 18-010-0 ORAH & COA	GENERAL TAX LIST COUNTY R TAX DISTRICT 18-ROME TWP-FAIRLAND DESCRIPTION LAND IMPROVEMENTS TOTAL VALUE 15-1-2/28 726, 727 E PT W OF R D LESS 2.25ACS BAL=8.06 RES USE CODE 500 00 00 00 500.000 STILLPASS, MARTY J. & DE L SYSTEMS INC. 500.009 STILLPASS, MARTY J. & DE 500.010 STILLPASS, MARTY J. & DE H 15-1-22 28 726, 727 E PT W OF RD UND 2/3 LESS 1.40 BALANCE=8 .91 ACS RES USE CODE 500 00 00 00 500.000 STILLPASS, MARTY J. & DE L SYSTEMS INC. 500.000 STILLPASS, MARTY J. & DE COD 00 00 00 00 500.000 STILLPASS, MARTY J. & DE L SYSTEMS INC.	EAL ESTATE TAXES AND SPEC	DECEMBER DENALTY	01/20/89	NTEREST RATE PAGE NO 24	97
A/R RED FACTOR 04.0546 OTH RED FACTOR 05.2538 OWNER'S NAME MAILING ADDRESS STILLPASS, MARTY J. & DEBORAN & COAL SYSTEMS INC. RI. 3 BOX 4 PROCTCRVILLE, OHIO 45669 PARCEL-ID 18-010-0500.000 05-05-88 SPLIT TO 18-010-0 ORAH & COA 05-05-88 SPLIT TO 18-010-0 ORAH L. 05-05-88 SPLIT TO 18-010-0  STILLPASS, MARTY J. & DEBORA & COAL SYSTEMS INC. RT. 3 BOX 4 PROCTORVILLE, OHIO 45669 PARCEL-ID 18-010-0500.000 03-24-88 SPLIT TO 18-010-0 ORAH & COA 03-24-88 SPLIT TO 18-010-0	GENERAL TAX LIST COUNTY R TAX DISTRICT 18-ROME TWP-FAIRLAND DESCRIPTION LAND IMPROVEMENTS TOTAL VALUE 15-1-2/28 726, 727 E PT W OF R D LESS 2.25ACS BAL=8.06 RES USE CODE 500 00 00 00 500.000 STILLPASS, MARTY J. & DE SYSTEMS INC. 500.010 STILLPASS, MARTY J. & DE RD UND 2/3 LESS 1.40 BALANCE=8 .91 ACS RES USE CODE 500 00 00 00 500.000 STILLPASS, MARTY J. & DE SYSTEMS INC. 500.000 STILLPASS, MARTY J. & DE RD UND 2/3 LESS 1.40 BALANCE=8 .91 ACS RES USE CODE 500 00 00 00 500.000 STILLPASS, MARTY J. & DE SYSTEMS INC. 500.000 STILLPASS, MARTY J. & DE	EAL ESTATE TAXES AND SPEC	DECEMBER DENALTY	01/20/89	NTEREST RATE PAGE NO 24	97
A/R RED FACTOR 04.0546 OTH RED FACTOR 05.2538 OWNER'S NAME MAILING ADDRESS STILLPASS, MARTY J. & DEBORAN & COAL SYSTEMS INC. RI. 3 BOX 4 PROCTCRVILLE, OHIO 45669 PARCEL-ID 18-010-0500.000 05-05-88 SPLIT TO 18-010-0 ORAH & COA 05-05-88 SPLIT TO 18-010-0 ORAH L. 05-05-88 SPLIT TO 18-010-0 ORAH L. 05-05-88 SPLIT TO 18-010-0 ORAH L. 05-05-88 SPLIT TO 18-010-0 ORAH L. 05-05-88 SPLIT TO 18-010-0 ORAH & COA 03-24-88 SPLIT TO 18-010-0 ORAH & COA	GENERAL TAX LIST COUNTY R TAX DISTRICT 18-ROME TWP-FAIRLAND DESCRIPTION LAND IMPROVEMENTS TOTAL VALUE 15-1-2/28 726, 727 E PT W OF R D LESS 2.25ACS BAL=8.06 RES USE CODE 500 00 00 00 500.000 STILLPASS, MARTY J. & DE SYSTEMS INC. 500.010 STILLPASS, MARTY J. & DE S500.010 STILLPASS, MARTY J. & DE H 15-1-22 28 726, 727 E PT W OF RD UND 2/3 LESS 1.40 BALANCE=8 .91 ACS RES USE CODE 500 00 00 00 500.000 STILLPASS, MARTY J. & DE SYSTEMS INC. 500.000 STILLPASS, MARTY J. & DE SUSE CODE 500 00 00 00	EAL ESTATE TAXES AND SPEC	DECEMBER DENALTY	01/20/89	NTEREST RATE PAGE NO 24	97
A/R RED FACTOR 04.0546 OTH RED FACTOR 05.2538 OWNER'S NAME MAILING ADDRESS STILLPASS, MARTY J. & DEBORAN & COAL SYSTEMS INC. RI. 3 BOX 4 PROCTORVILLE, OHIO 45669 PARCEL-ID 18-010-0500.000 05-05-88 SPLIT TO 18-010-00 ORAH & COA 05-05-88 SPLIT TO 18-010-00 ORAH L. 05-05-88 SPLIT TO 18-010-00 ORAH L. 05-05-88 SPLIT TO 18-010-00 ORAH L. 05-05-88 SPLIT TO 18-010-00 ORAH & COA STILLPASS, MARTY J. & DEBORA & COAL SYSTEMS INC. RT. 3 BOX 4 PROCTORVILLE, OHIO 45669 PARCEL-ID 18-010-0500.000 03-24-88 SPLIT TO 18-010-0 OGAH & COA 03-24-88 SPLIT TO 18-010-0 OGAH & COA STILLPASS, MARTY J. & DEBORA & COAL SYSTEMS INC. RT. 3 BOX 4 PROCTORVILLE, OHIO 45669 PARCEL-ID 18-010-0500.000	GENERAL TAX LIST COUNTY R COUNTY R 18-ROME TWP-FAIRLAND           DESCRIPTION           LAND         IMPROVEMENTS         TOTAL VALUE           1         15-1-2/28         726, 727 E PT W OF R D LESS 2.25ACS BAL=8.06 RES USE CODE 500           00         00         00           500.000         STILLPASS, MARTY J. & DE SYSTEMS INC.           500.009         STILLPASS, MARTY J. & DE SOO.010           500.010         STILLPASS, MARTY J. & DE SOO.000           60         00         00           60         00         00           60         00         00           600.010         STILLPASS, MARTY J. & DE SOO.010         STILLPASS, MARTY J. & DE SOO.000           60         00         00           60         00         00           60         00         00           600.000         STILLPASS, MARTY J. & DE SOO.000         STILLPASS, MARTY J. & DE SOO.000           60         00         00           60         00         00           71         15-1-22         28           72         72         PT W OF RD UND 2/3 LESS 1:40           74         14CS         RES USE CODE 500           70         00         00	EAL ESTATE TAXES AND SPEC	DECEMBER DENALTY	01/20/89	NTEREST RATE PAGE NO 24	97
A/R RED FACTOR 04.0546 OTH RED FACTOR 05.2538 OWNER'S NAME MAILING ADDRESS STILLPASS, MARTY J. & DEBORAN & COAL SYSTEMS INC. RI. 3 BOX 4 PROCTORVILLE, OHIO 45669 PARCEL-ID 18-010-0500.000 05-05-88 SPLIT TO 18-010-00 ORAH & COA 05-05-88 SPLIT TO 18-010-00 ORAH L. 05-05-88 SPLIT TO 18-010-00 ORAH L. 05-05-88 SPLIT TO 18-010-00 STILLPASS, MARTY J. & DEBORA & COAL SYSTEMS INC. RT. 3 BCX 4 PROCTORVILLE, OHIO 45669 PARCEL-ID 18-010-0500.000 03-24-88 SPLIT TO 18-010-0 OGRAH & COA 03-24-88 SPLIT TO 18-010-0 STILLPASS, MARTY J. & DEBORA & COAL SYSTEMS INC. RT. 3 BOX 4 PROCTORVILLE, OHIO 45669 PARCEL-ID 18-010-0500.000 03-24-88 SPLIT TO 18-010-0 ORAH & COA	GENERAL TAX LIST COUNTY R TAX DISTRICT 18-ROME TWP-FAIRLAND DESCRIPTION LAND IMPROVEMENTS TOTAL VALUE 15-1-2/28 726, 727 E PT W OF R D LESS 2.25ACS BAL=8.06 RES USE CODE 500 00 00 00 500.000 STILLPASS, MARTY J. & DE STILLPASS, MARTY J. & DE STILL	EAL ESTATE TAXES AND SPEC	DECEMBER DENALTY	01/20/89	NTEREST RATE PAGE NO 24	N97
A/R RED FACTOR 04.0546 OTH RED FACTOR 05.2538 OWNER'S NAME MAILING ADDRESS STILLPASS, MARTY J. & DEBORAN & COAL SYSTEMS INC. RI. 3 BOX 4 PROCTCRVILLE, OHIO 45669 PARCEL-ID 18-010-0500.000 05-05-88 SPLIT TO 18-010-0 ORAH & COA 05-05-88 SPLIT TO 18-010-0 ORAH L. 05-05-88 SPLIT TO 18-010-0 ORAH L. 05-05-88 SPLIT TO 18-010-0 ORAH L. 05-05-88 SPLIT TO 18-010-0 ORAH L. 05-05-88 SPLIT TO 18-010-0 ORAH & COA 03-24-88 SPLIT TO 18-010-0 ORAH & COA 03-24-88 SPLIT TO 18-010-0 ORAH & COA STILLPASS, MARTY J. & DEBORA & COAL SYSTEMS INC. RT. 3 BOX 4 PROCTCRVILLE, OHIO 45669 PARCEL-ID 18-010-0500.000 OS-24-88 SPLIT TO 18-010-0 ORAH & COA STILLPASS, MARTY J. & DEBORA & COAL SYSTEMS INC. RT. 3 BOX 4 PROCTCRVILLE, OHIO 45669 PARCEL-ID 18-010-0500.000 O3-24-88 SPLIT TO 18-010-0 ORAH & COA	GENERAL TAX LIST COUNTY R COUNTY R COUNTY R 18-ROME TWP-FAIRLAND           DESCRIPTION           LAND         IMPROVEMENTS         TOTAL VALUE           15-1-2/28         726, 727 E PT W OF R D LESS 2.25ACS BAL=8.06 RES USE CODE 500 00 00 00         TOTAL VALUE           15-1-2/28         726, 727 E PT W OF R D LESS 2.25ACS BAL=8.06 RES USE CODE 500 00 00 00         SOC           500.000         STILLPASS, MARTY J. & DE SOC.009         STILLPASS, MARTY J. & DE SOC.010         STILLPASS, MARTY J. & DE SOC.010           H         15-1-22         28         726, 727 E PT W OF RD UND 2/3 LESS 1.40 BALANCE=8 .91 ACS         RES USE CODE 500 00 00           SOC0.000         STILLPASS, MARTY J. & DE L SYSTEMS INC. 500.006         COAL SYSTEMS CORP. 500.007         STILLPASS, MARTY J. & DE SOCO.000           H         15-1-22         28         726, 727 E PT W OF RD UND 2/3 LESS 1.40 BALANCE=8 .91 ACS         RES USE CODE 500 00           H         15-1-22         28         726, 727 E PT W OF RD UND 2/3 LESS 1.40 BALANCE=8 .91 ACS         RES USE CODE 500 00           SOC0.000         STILLPASS, MARTY J. & DI RD UND 2/3 LESS 1.40 BALANCE=8 .91 ACS         RES USE CODE 500 00           SOC0.000         STILLPASS, MARTY J. & DI L SYSTEMS INC. 500.007         STILLPASS, MARTY J. & DI H           SOC0.000         STILLPASS, MARTY J. & DI L SYSTEMS INC. 500.007         STILLPASS, MARTY J. & DI H	EAL ESTATE TAXES AND SPEC         S.D.         TAXES CHARGED         Image: Second	CIAL ASSESSMENTS		NTEREST RATE PAGE NO 24	
A/R RED FACTOR 04.0546 OTH RED FACTOR 05.2538 OWNER'S NAME MAILING ADDRESS STILLPASS, MARTY J. & DEBORAN & COAL SYSTEMS INC. RI. 3 BOX 4 PROCTORVILLE, OHIO 45669 PARCEL-ID 18-010-0500.000 05-05-88 SPLIT TO 18-010-00 ORAH & COA 05-05-88 SPLIT TO 18-010-00 ORAH L. 05-05-88 SPLIT TO 18-010-00 ORAH L. 05-05-88 SPLIT TO 18-010-00 ORAH L. 05-05-88 SPLIT TO 18-010-00 ORAH L. 05-05-88 SPLIT TO 18-010-00 ORAH L. 03-24-88 SPLIT TO 18-010-00 ORAH & COA 03-24-88 SPLIT TO 18-010-00 ORAH & COA	GENERAL TAX LIST COUNTY R TAX DISTRICT         GENERAL TAX LIST COUNTY R 18-ROME TWP-FAIRLAND           UND         IMPROVEMENTS         TOTAL VALUE           1         15-1-2/28 726, 727 E PT W OF R D LESS 2.25ACS BAL=8.06 RES USE CODE 500 00 00 00         TOTAL VALUE           1         15-1-2/28 726, 727 E PT W OF R D LESS 2.25ACS MARTY J. & DE SUSE CODE 500 00 00 00         SOC           500.000         STILLPASS, MARTY J. & DE SUSTEMS INC.         SOC           500.010         STILLPASS, MARTY J. & DE RD UND 2/3 LESS 1.40 BALANCE=8 .91 ACS         SOC           600         00         00           600.000         STILLPASS, MARTY J. & DE RD UND 2/3 LESS 1.40 BALANCE=8 .91 ACS         SOC           600         00         00           600.000         STILLPASS, MARTY J. & DE SOC.006         COAL SYSTEMS CORP.           500.001         STILLPASS, MARTY J. & DE SOC.003         STILLPASS, MARTY J. & DE SOC.004           H         15-1-22 28 726, 727 E PT W OF RD UND 2/3 LESS 1.40 BALANCE=8 .91 ACS         RES USE CODE 500           00         00         00           00         00         00           00         00         00           00         00         00           00         00         00           00         00         00	EAL ESTATE TAXES AND SPEC TAXES CHARGED TAXES CHARGED TA	CIAL ASSESSMENTS	OI/20/89	TY TOTAL DELINOUENT	NOTE MEMO
A/R RED FACTOR 04.0546 OTH RED FACTOR 05.2538 STILLPASS, MARTY J. & DEBORAN & COAL SYSTEMS INC. RT. 3 BOX 4 PROCTCRVILLE, OHIO 45669 PARCEL-ID 18-010-0500.000 05-05-88 SPLIT TO 18-010-00 ORAH & COA 05-05-88 SPLIT TO 18-010-00 ORAH L. 05-05-88 SPLIT TO 18-010-00 ORAH L. 03-24-88 SPLIT TO 18-010-00 ORAH & COA 03-24-88 SPLIT TO 18-010-00 ORAH & COA 03-24-80 SPLIT TO 18-010-00 ORAH & COA 03-24-80 SPLIT TO 18-000-00 ORAH & COA 03-24-80 SPLIT TO 18-000-00 ORA	LAWRENCE TAX DISTRICT         GENERAL TAX LIST COUNTY R 18-RDME TWP-FAIRLAND           OESCRIPTION         OESCRIPTION           LAND         IMPROVEMENTS         TOTAL VALUE           1         15-1-2/2 8 726, 727 E PT W OF R D LESS 2.25ACS BAL=8.06 RES USE CODE 500 00 00 00         SOC           500.000         STILLPASS, MARTY J. & DESCODE 500 00 00         SOC           500.000         STILLPASS, MARTY J. & DESCODE 500 00 00         SOC           500.000         STILLPASS, MARTY J. & DESCODE 500 00 00         SOC           500.010         STILLPASS, MARTY J. & DESCODE 500 00 00         SOC           500.010         STILLPASS, MARTY J. & DESCODE 500 00 00         SOC           500.000         STILLPASS, MARTY J. & DESCODE 500 00 00         SOC           500.000         STILLPASS, MARTY J. & DESCODE 500 00 00         SOC           500.001         STILLPASS, MARTY J. & DESCODE 500 00 00         SOC           500.007         STILLPASS, MARTY J. & DESCODE 500 00         SOC           60         00         OC           500.000         STILLPASS, MARTY J. & DESCODE 500 00           500.000         STILLPASS, MARTY J. & DESCODE 500 00           60         OO         STILLPASS, MARTY J. & DESCODE 500 00           60         STILLPASS, MARTY J. & DESCODE 500 00         STILLPASS	EAL ESTATE TAXES AND SPEC TAXES CHARGED TAXES CHARGED TA	CIAL ASSESSMENTS	OI/20/89	TY TOTAL DELINOUENT	NOTE MEMO
A/R RED FACTOR 04.0546 OTH RED FACTOR 05.2538 STILLPASS, MARTY J. & DEBORAN & COAL SYSTEMS INC. RT. 3 BOX 4 PROCTCRVILLE, OHIO 45669 PARCEL-ID 18-010-0500.000 05-05-88 SPLIT TO 18-010-00 ORAH & COA 05-05-88 SPLIT TO 18-010-0 ORAH L. 05-05-88 SPLIT TO 18-010-0 ORAH L. 05-05-88 SPLIT TO 18-010-0 ORAH L. 05-05-88 SPLIT TO 18-010-0 ORAH L. 05-05-88 SPLIT TO 18-010-0 ORAH L. 03-04 SYSTEMS INC. RT. 3 BOX 4 PROCTORVILLE, OHIO 45669 PARCEL-ID 18-010-0500.000 03-24-88 SPLIT TO 18-010-0 ORAH & COA 03-24-88 SPLIT TO 18-010-0 ORAH & COA 03-24-88 SPLIT TO 18-010-0 OGAH & COA 03-24-88 SPLIT TO 18-010-0 OGAH & COA 03-24-88 SPLIT TO 18-010-0 OCAH & COA STILLPASS, MARTY J. & DEBORA & COAL SYSTEMS INC. RT. 3 BOX 4 PROCTCRVILLE, OHIO 45669 PARCEL-ID 18-010-0500.000 03-24-88 SPLIT TO 18-010-0 OCAH & COA 03-24-88 SPLIT TO 18-010-0 OCAH &	GENERAL TAX LIST COUNTY R TAX DISTRICT         GENERAL TAX LIST COUNTY R 18-ROME TWP-FAIRLAND           DESCRIPTION         MPROVEMENTS         TOTAL VALUE           15-1-2/28         726, 727 E PT W OF R D LESS 2.25ACS BAL=8.06 RES USE CODE 500 00         00           00         00         00           00         00         00           500.000         STILLPASS, MARTY J. & DE STILLPASS, MARTY J. & DE STILLPASS, MARTY J. & DE RO UND 2/3 LESS 1.40 BALANCE=8 .91 ACS           15-1-22         28         726, 727 E PT W OF RO UND 2/3 LESS 1.40 BALANCE=8 .91 ACS           500.000         STILLPASS, MARTY J. & DE STILLPASS, MARTY J. & DE STILLPAS	EAL ESTATE TAXES AND SPEC TAXES CHARGED TAXES CHARGED TA	CIAL ASSESSMENTS DECEMBER TAXES PENALTY PENALTY I Systems Fint. QTK H L Stillonss Doint S. J. C.	01/20/89 JUNE PENAL JUNE PENAL 	NTEREST RATE PAGE NO 24 TY TOTAL DELINOUENT DELINOUENT	NOTE MEMO
A/R RED FACTOR 04.0546 OTH RED FACTOR 05.2538 STILLPASS, MARTY J. & DEBORAN & COAL SYSTEMS INC. RT. 3 BOX 4 PROCTCRVILLE, OHIO 45669 PARCEL-ID 18-010-0500.000 05-05-88 SPLIT TO 18-010-0 ORAH & COA 05-05-88 SPLIT TO 18-010-0 ORAH L. 05-05-88 SPLIT TO 18-010-0 ORAH L. 05-05-88 SPLIT TO 18-010-0 ORAH L. 05-05-88 SPLIT TO 18-010-0 ORAH L. 05-05-88 SPLIT TO 18-010-0 ORAH & COA COAL SYSTEMS INC. RT. 3 BOX 4 PROCTORVILLE, OHIO 45669 PARCEL-ID 18-010-0500.000 03-24-88 SPLIT TO 18-010-0 ORAH & COA 03-24-88 SPLIT TO 18-010-0 ORAH & COA 03-24-88 SPLIT TO 18-010-0 03-24-88 SPLIT TO 18-010-0 03-24-88 SPLIT TO 18-010-0 ORAH & COA 03-24-88 SPLIT	LAWRENCE TAX DISTRICT         GENERAL TAX LIST COUNTY P 18-ROME TWP-FAIRLANC           DESCRIPTION         DESCRIPTION           LAND         IMPROVEMENTS         TOTAL VALUE           1         15-1-2/28         726, 727 E PT W OF R D LESS 2.25ACS BAL=8.06 RES USE CODE 500 00         OO           500.000         STILLPASS, MARTY J. & DE L SYSTEMS INC.         STORE           500.000         STILLPASS, MARTY J. & DE SOO.000         STILLPASS, MARTY J. & DE SOO.000           H 15-1-22         28         726, 727 E PT W OF RD UND 2/3 LESS 1.40 BALANCE=8 .91 ACS         RES USE CODE         SOO OO           S00.000         STILLPASS, MARTY J. & DE L SYSTEMS INC.         SOO OO         OO         OO           H 15-1-22         28         726, 727 E PT W OF RD UND 2/3 LESS 1.40 BALANCE=8 .91 ACS         RES USE CODE         SOO OO           H 15-1-22         28         726, 727 E PT W OF RD UND 2/3 LESS 1.40 BALANCE=8 .91 ACS         RES USE CODE         SOO OO           H 15-1-22         28         726, 727 E PT W OF RD UND 2/3 LESS 1.40 BALANCE=8 .91 ACS         RES USE CODE         SOO OO           H 15-1-2/28         726, 727 E PT W OF RD UND 2/3 LESS 1.40 BALANCE=8 .91 ACS         SOO OO         OO           H 15-1-2/28         726, 727 E PT W OF RD UND 2/3 LESS 1.40 BALANCE=8 .91 ACS         SOO OO         OO           H 15-1-2/2	EAL ESTATE TAXES AND SPEC TAXES CHARGED TAXES CH	CIAL ASSESSMENTS DECEMBER TAXES PENALTY PENALT	01/20/89 JUNE PENAL JUNE PENAL VIII LOUIC POR LOUIC + DOR DOR DE DLAH S. D.	NTEREST RATE PAGE NO 24 TY TOTAL DELINOUENT DELINOUENT	NOTE MEMO
A/R RED FACTOR 04.0546 OTH RED FACTOR 05.2538 STILLPASS, MARTY J. & DEBORAN & COAL SYSTEMS INC. RT. 3 BOX 4 PROCTCRVILLE, OHIO 45669 PARCEL-ID 18-010-0500.000 05-05-88 SPLIT TO 18-010-0 ORAH & COA 05-05-88 SPLIT TO 18-010-0 ORAH L. 05-05-88 SPLIT TO 18-010-0 ORAH & COA 03-24-88 SPLIT TO 18-010-0 ORAH & COA 03-24-88 SPLIT TO 18-010-0 03-24-88 SPLIT TO 18-010-0 ORAH & COA 03-24-88 SPLIT TO 18-010-0 03-24-88 SPLIT TO 18-010-0 03-24-88 SPLIT TO 18-010-0 ORAH & COA STILLPASS, MARTY J. & DEBORA & COAL SYSTEMS INC. RT. 3 BOX 4 PROCTCRVILLE, OHIO 45669 PARCEL-ID 18-010-0500.000 03-24-88 SPLIT TO 18-010-0 ORAH & COA STILLPASS, MARTY J. & DEBORA & COAL SYSTEMS INC. RT. 3 BOX 4 PROCTCRVILLE, OHIO 45669 PARCEL-ID 18-010-0500.000 03-24-88 SPLIT TO 18-010-0 ORAH & COA 03-24-88 SPLIT TO 18-010-0 ORAH & COA	LAWRENCE TAX DISTRICT         GENERAL TAX LIST COUNTY R 18-ROME TWP-FAIRLAND           DESCRIPTION         DESCRIPTION           LAND         IMPROVEMENTS         TOTAL VALUE           1         15-1-2/28         726, 727 E PT N OF R D LESS 2.25ACS BAL=8.06 RES USE CODE 500 00 00 00 00           500.000         STILLPASS, MARTY J. & DE SYSTEMS INC. S00.009         STILLPASS, MARTY J. & DE SO0.010           500.009         STILLPASS, MARTY J. & DE SO0.000         STILLPASS, MARTY J. & DE SO0.000           600.000         STILLPASS, MARTY J. & DE SO0.000         STILLPASS, MARTY J. & DE SO0.000           15-1-22         28         726, 727 E PT W OF RD UND 2/3 LESS 1.40 BALANCE=8 .91 ACS         SECODE 500 00           500.000         STILLPASS, MARTY J. & DE SO0.006         COAL SYSTEMS CORP. 500.007         STILLPASS, MARTY J. & DE SO0.006           H         15-1-22         28         726, 727 E PT W OF RD UND 2/3 LESS 1.40 BALANCE=8 .91 ACS         RES USE CODE 500 00           600         00         00         00           500.006         COAL SYSTEMS CORP. 500.007         STILLPASS, MARTY J. & DI L SYSTEMS INC. SO0.000         STILLPASS, MARTY J. & DI R           15-1-22/28         726,727 E PT W OF RD L SSS 2.80A BAL = (STA S 68AC RES USE CODE 500 (6.220         T,550         13,770 (ACM	EAL ESTATE TAXES AND SPEC TAXES CHARGED TAXES CH	CIAL ASSESSMENTS DECEMBER TAXES PENALTY PENALT	01/20/89 JUNE PENAL JUNE PENAL VIII LOUIC POR LOUIC + DOR DOR DE DLAH S. D.	NTEREST RATE PAGE NO 24 TY TOTAL DELINOUENT DELINOUENT	MEMO MEMO
A/R RED FACTOR 04.0546 OTH RED FACTOR 05.2538 STILLPASS, MARTY J. & DEBORAN & COAL SYSTEMS INC. RT. 3 BOX 4 PROCTCRVILLE, OHIO 45669 PARCEL-ID 18-010-0500.000 05-05-88 SPLIT TO 18-010-0 ORAH & COA 05-05-88 SPLIT TO 18-010-0 ORAH L. 05-05-88 SPLIT TO 18-010-0 ORAH L. 05-05-88 SPLIT TO 18-010-0 ORAH L. 05-05-88 SPLIT TO 18-010-0 ORAH L. 05-05-88 SPLIT TO 18-010-0 ORAH L. 03-24-88 SPLIT TO 18-010-0 ORAH & COA 03-24-88 SPLIT TO 18-010-0 ORAH & COA 04-19-88 SPLIT TO 18-010-0 ORAH & STOA	GENERAL TAX LIST COUNTYR TAX DISTRICT         IB-ROME TWP-FAIRLAND OESCRIPTION           LAND         IMPROVEMENTS         TOTAL VALUE           15-1-2/28         726, 727 E PT W OF R D LESS 2.25ACS BAL=8.06 RES USE CODE 500 00         00           500.000         STILLPASS, MARTY J. & DE L SYSTEMS INC.           500.009         STILLPASS, MARTY J. & DE S00.010           500.010         STILLPASS, MARTY J. & DE S00.010           500.000         STILLPASS, MARTY J. & DE S00.000           500.000         STILLPASS, MARTY J. & DE S00.007           500.000         STILLPASS, MARTY J. & DE S00.007           500.001         STILLPASS, MARTY J. & DE S00.007           500.000         STILLPASS, MARTY J. & DE S00.001           500.000         STILLPASS, MARTY J. & DE S00.001           500.000         STILLPASS, MARTY J. & DE S00.001           500.001         STILLPASS, MARTY J. & DE S00.001           500.001         STILLPASS, MARTY J. & DE S00.001           500.002         STILLPASS, MARTY J. & DE S00.003           6.220         7.550         13.770 ACR AG T ACK AGA           6.220         7.550	EAL ESTATE TAXES AND SPEC TAXES CHARGED TAXES CH	CIAL ASSESSMENTS DECEMBER TAXES PENALTY PENALT	01/20/89 JUNE PENAL JUNE PENAL VIII LOUIC POR LOUIC + DOR DOR DE DLAH S. D.	NTEREST RATE PAGE NO 24 TY TOTAL DELINOUENT DELINOUENT	NOTE MEMO
A/R RED FACTOR 04.0546 OTH RED FACTOR 05.2538 STILLPASS, MARTY J. & DEBORAN & COAL SYSTEMS INC. RT. 3 BOX 4 PROCTCRVILLE, OHIO 45669 PARCEL-ID 18-010-0500.000 05-05-88 SPLIT TO 18-010-01 ORAH & COA 05-05-88 SPLIT TO 18-010-01 ORAH L. 05-05-88 SPLIT TO 18-010-01 ORAH L. 05-05-88 SPLIT TO 18-010-01 ORAH L. 05-05-88 SPLIT TO 18-010-01 ORAH L. 05-05-88 SPLIT TO 18-010-01 ORAH & COA 03-24-88 SPLIT TO 18-010-01 ORAH & COA 04-19-88 SPLIT TO 18-010-01 ORAH & COA 04-19-88 SPLIT TO 18-010-01 ORAH & COA	LAWRENCE TAX DISTRICT         GENERAL TAX LIST COUNTYR IB-ROME TWP-FAIRLAND DESCRIPTION           UNPROVEMENTS         TOTAL VALUE           15-1-2/28         726, 727 E PT W OF R D LESS 2.25ACS BAL=8.06 RES USE CODE 500 00 00 00           500.000         STILLPASS, MARTY J. & DE SYSTEMS INC.           500.009         STILLPASS, MARTY J. & DE SO0.010           500.009         STILLPASS, MARTY J. & DE SO0.010           500.000         STILLPASS, MARTY J. & DE SO0.000           6.00         00           00         00           00         00           01         STILLPASS, MARTY J. & DE SO0.000           500.000         STILLPASS, MARTY J. & DE SO0.000           14         S-1-22/28         726,727 E PT W OF RD LESS 2.80A BAL = CSIA S.68AC RES USE CODE 500           00         00         00           000         00         00	EAL ESTATE TAXES AND SPEC TAXES CHARGED TAXES CHARGED TA	ISTORER DECEMBER TAXES PENALTY PENALTY PENALTY PENALTY PENALTY POINT STOLES PAGE FOR T	UNE PENAL JUNE PENAL PENAL PENAL PENAL Louis PENAL Louis PENAL Louis PENAL PENAL Louis PENAL PEN	NTEREST RATE PAGE NO 24 TY TOTAL DELINOUENT DELINOUENT	NOTE MEMO
A/R RED FACTOR 04.0546 OTH RED FACTOR 05.2538 STILLPASS, MARTY J. & DEBORAN & COAL SYSTEMS INC. RT. 3 BOX 4 PROCTORVILLE, OHIO 45669 PARCEL-ID 18-010-0500.000 05-05-88 SPLIT TO 18-010-01 ORAH & COA 05-05-88 SPLIT TO 18-010-01 ORAH L. 05-05-88 SPLIT TO 18-010-01 ORAH L. 05-05-88 SPLIT TO 18-010-01 ORAH L. 05-05-88 SPLIT TO 18-010-01 ORAH L. 05-05-88 SPLIT TO 18-010-01 ORAH & COA 03-24-88 SPLIT TO 18-010-01 ORAH & COA 04-19-88 SPLIT TO 18-010-01 ORAH & COA	LAWRENCE TAX DISTRICT         GENERAL TAX LIST COUNTYR IB-ROME TWP-FAIRLAND DESCRIPTION           UNPROVEMENTS         TOTAL VALUE           15-1-2/28         726, 727 E PT W OF R D LESS 2.25ACS BAL=8.06 RES USE CODE 500 00 00 00           500.000         STILLPASS, MARTY J. & DE SYSTEMS INC.           500.009         STILLPASS, MARTY J. & DE SO0.010           500.009         STILLPASS, MARTY J. & DE SO0.010           500.000         STILLPASS, MARTY J. & DE SO0.000           6.00         00           00         00           00         00           01         STILLPASS, MARTY J. & DE SO0.000           500.000         STILLPASS, MARTY J. & DE SO0.000           14         S-1-22/28         726,727 E PT W OF RD LESS 2.80A BAL = CSIA S.68AC RES USE CODE 500           00         00         00           000         00         00	EAL ESTATE TAXES AND SPEC TAXES CHARGED TAXES CH	ISTORER DECEMBER TAXES PENALTY PENALTY PENALTY PENALTY PENALTY POINT STOLES PAGE FOR T	UNE PENAL JUNE PENAL PENAL PENAL PENAL Louis PENAL Louis PENAL Louis PENAL PENAL Louis PENAL PEN	NTEREST RATE PAGE NO 24	NOTE MEMO

•	<b>.</b>		• •
C	- 1 ( c'u) 0 0 - 1 - 1 1	HUNTERS POINt S.D	
0	MARTY STILLASS ETAL	LOT 5 DIDTAL.	
-	18-010-0500.000	per a c	•
C-		HUNTERS POINT S.D.	
E	MARTY Stillpass ETAL	Lot 7 0.20 Ac	
e	18-010-0500.012		Construction of the second
	MARTY Still pass ETAL	HUNTERS POINT S.P.	-
C		LOT 9 0,28 AL.	
0	18-010-0500.013		
	18-010-0500.013 Maety Stillpass 2 tal	HUNTERS POINTS.D.	WD. WD
C	The second second	LOT. 11 DI28 AL.	COALSYSTEMS CORPAN JOHN M. + HESTER ANNI BIAS
-	18-010-0500.014		
1	Marty Stillpass ETAL	HUNTERS POINT S.D.	
9	A State of States and	20112 0128 AC	-same - same
5	18-010-0500.015		
	Marty Still pass stal	HUNTERS POINT S.D.	
C		LOT 13 0.30 AC.	
e	18-010-0500.016		
	Narty Stillpass Etal	HUNTERS POINTS.D.	
E		LOT 14 0140 Ac.	
E	18-010-0500.017		
	Marty Stillpass ETAL	HUNTERS POINT SID.	
E		LOT 15 0127 AC.	
-	18-010-0500.018	HUNTERS POINT SID,	
~	Marty Stillpass EtAL		
C		10T19 0127 AL.	
0	18-010-0500.019	HUNTERS POINTS, P.	
	MARTY Stillpass ETAL	HUNTERS FORT SIF.	
C		1 - 20 0:27 AC	
e	18-010-0500.020	LOT 20 DIZTAL HUNTERS POINT S.D.	
•	Marty Stillpass STAL	LOTAL O.26 AC.	
	18-010-0500.021	2010	
0	18 010-030000	COLUMN STREET	
F			
		State of the second second	
۴	A Start A Chair		
e			Contraction of the second s
-			•
-			
٠			
			•
•			
		HUNTERS POINT S.D.	
٠	MARTY Stillpass ETHL	Lor 22 . 0.26 AC.	•
6	18-010-0500.022		
23.1	Marty Stillpass STAL	HUNTERS POINT SID,	
		LOT 23 0:25 AC.	

- 18-010- OST. 223		-
18-010-0500.023 MARty StillpassetAL	HUNTERS POINT S.D.	
e	LOT 24 0,28 AL.	e
618-010-0500.024		
-18-010-0500.034 MARTY Stillpase ETAL	HUNTERS POINT S.D.	-
•	LOT 25 0,25 AC.	
18-010-0500.025		
MARTY Stillpass ETAL	HUNTERS POINT S.D. LOT 28 0135 AC.	•
18-010-0500.026		C
MARTY Stillpass Etal	HUNTERS POINTSID. LOTZG 0,37 AL	•
(	Loroquistic	
18-010-0500.027		
		•
•	And a second state of the second s	
•		-
•		•
		e
e		e
•		-
A Company of the second		
•		. •
*		

۲

C					1							
¢		LAWRENCE TAX DISTRICT	GENERAL TAX COU 18-ROME TWP-FAI	NTY REAL	D DUPLICATE OF REAL AN L ESTATE TAXES AND SPE .D.	ID PUBLIC UT	ILITY PRO	PERTY 01/20/8	INTERES	X YEAR 1988 T RATE AGE NO 2498		
C	OWNER'S NAME MAILING ADDRESS	LAND	DESCRIPTION MPROVEMENTS TOTAL	VALUE	TAXES CHARGED	DECEMBER TAXES	ENALTY	HINE		OTAL C.D. INQUENT DATE	мемо	
(	PARCEL-10 18-010-0500.001	270	00	270								3
1000	STILLPASS, MARTY J. & DEBORAH			PT								0
	L. ROUTE 3 BOX 453 PROCTORVILLE, OHIO 45669 PARCEL-ID 18-010-0500.002	W OF RD LOT	RES USE CODE	500					310 N.	Sec.		4
1	03-23-88 TRNSF TO 18-010-050	0.002 ADKI	NS. DAVID & DOM	ANA			-					
	THACKER, WILLIAM JR. & OCTOVEN		26,727 PT OF E	PT			••••••			•••••	•	3
c	RT. 4 GARDNER LANE PROCTORVILE, OHIO 45669 PARCEL-ID 18-010-0500.002	230	RES USE CODI	*	Platted as Hunter	o Points	5.D.					5 3
0	11-18-88 TRNSF FROM 18-010-050	0.002 ADK1	INS, DAVID & DO									
C		15-1-22/28 W OF RD LOT	726,727 PT OF E #6 0.27ACS RES USE COD					••••••	•••••	•••••		9
C	03-23-88 TRNSF FROM 18-010-050 DRAH L.	00.002 STI	DO LEPASS, MARTY J	. & DEB								œ
Ċ	11-18-88 TRNSF TO 18-010-050	00.002 THAC	CKER, WILLIAM J	R. & OC							and a strength	-
0	STILLPASS, MARTY J. & DEBORAH L. ROUTE 3 BOX 453 PROCTORVILLE, OHIO 45669	W OF RD LOT	3 0.27ACS	35								
C	PARCEL-ID 18-010-0500.003 C3-30-88 TRNSF TO 18-010-050	00		00 ROL								E
-	STILLPASS, MARTY J. & DEBORAH										••	
C	ROUTE 3 BOX 453 PROCTORVILLE, OHIO 45669	W OF RD LOT	3 0.27ACS RES USE COD									6
C	PARCEL-ID 18-010-0500.003 03-30-88 TRNSF TO 18-010-05	00	00									4
C			726,727 PT OF E								••	
C	SEVY, WILLIAM & CAROL GARDENER LANE PROCTORVILLE, OHIO 45669 PARCEL-ID 18-010-0500.003	W OF RD LOT	3 0.27ACS RES USE COD	E 500	Plattedas H.	untersp	oint &	S.D.				
	03-30-88 TRNSF FROM 18-010-05	230 00.003 STI	00 LLPASS, MARTY J	230 (	Lot.3		_					e
	LEWIS. RICHARD K. & JUDY ANN	15-1-22/28	726 727 PT OF E				i et	S D	•••••	•••••		e
	2969 WINTERS ROAD HUNTINGTON, W.VA. 25702	W OF RD LOT	6 0.27ACS RES USE COD	4	5 phitied up A	unters	ourn	0.2.				•
020						-			1			•
o O												•
	٢				۲						•	e
					•					W VELD 1000	0	•
\$	TAX RATE A/R RED FACTOR 04.0546 OTH RED FACTOR 05.2538	LAWRENCE TAX DISTRICT	18-ROME TWP-F	<b>DUNTY RE</b>	AL ESTATE TAXES AND SI			01/20/	89	AX YEAR 1988 EST RATE PAGE NO 2499		•
3582 AIP	OWNER'S NAME MAILING ADDRESS	LAND	DESCRIPTION IMPROVEMENTS TO	TAL VALUE	TAXES CHARGED	DECEMBER TAXES	PENALTY	JUNE TAXES	PENALTY	TOTAL C.D. LINQUENT DATE		
491 C-23	PARCEL-ID 18-010-0500.004	230	00	230	5							• •
	GILLILAN, DAVID B AND S. JEA ROUTE 2 BOX 772		28ACS		) )	•••••			•••••			•
6	TOWER ESTATES PROCTORVILLE, OHIO 45669 PARCEL-ID 18-010-0500.005		RES USE CO	DE 500 240	Water US NI	inters Por	ints.	D.				•
	09-26-88 TRNSF FROM 18-010-0		ILLPASS, MARTY	J. & DEE	Lot 10							

TILLPASS, MARTY J. & DEBORAH	15-1-22/28 PT OF 726,727 E	PT			
ROUTE 3 BOX 453	W OF RD 0.28ACS				
PROCTORVILLE, OHIO 45669	RES USE CODE	£ 500			1 1
ARCEL-ID 18-010-0500.005					1 1
	00 00	00			
9-26-88 TRNSF TO 18-010-05	00.005 GILLILAN, DAVID B A	AND S.			
OAL SYSTEMS CORP.	15-1-22 28,726,727 E PT W C	JF R		1	
P.O. BOX 284	D PT 0.27A	E E00			
PROCTORVILLE, OHIO 45669	RES USE CODE	2 300			
ARCEL-ID 18-010-0500.006		00			
	00 00	00			
	CORRY, L ARTHUR &	ADRIEN			11
3-24-88 TRNSF TO 18-010-05	00.006 GURDT, J. ARTION 4	ADRIEL			
					••••
		OF R			
ORBY, J. ARTHUR & ADRIENNE	15-1-22 20,120,121 2 11 1	DO TT Las II	ANTOD		
P.O. BOX 284	D PT 0.27A RES USE CODE	E 500/ Plalled as the	intusport s. r		
PROCTORVILLE, OHIO 45669	NES OSE SOS.				
ARCEL-ID 18-010-0500.006	230 00	E 500 Platted as the 230 Lot 4			
	250			1	
3-24-88 TRNSF FROM 18-010-05	00.006 COAL SYSTEMS CORP.				
13-24-88 IKNSF FRUH 18 010 05	00.000				
STILLPASS, MARTY J. & DEBORAH	15-1-22 28,726,727 E PT W I	OF R			
TILLPASS, MARIT S. & BEEL					
P.O. BOX 1817	RES USE CODE	E 500			
HUNTINGTON, WVA 25719					
PARCEL-ID 18-010-0500.007	00 00	00			
ARCEL-ID IS SIS SPEE					
	DAVID 5 DO	NINI A			
03-24-88 TRNSF TO 18-010-05	00.007 ADKINS, DAVID & DO	NNA			
				0.	
		OF R		- / .	1 011
ANSELL, TIMOTHY E. & CHRISTA	15-1-22 28,120,121 2 11 1		1 11-11 11 11	1 Pout 1 no the	intra format S. L
P.O. BOX 1817	D PT 0.28A RES USE CODI	E 500 DAVIDIAL NOUGHTON	HUNETED. Kenknight	> raula as in	unu or or -
HUNTINGTON, WVA 25719	NED COL CIT	DATIDY		( lor 18	
PARCEL-ID 18-010-0500.007	240 00	240	1+ Lynette J. Kenknight	1 00 10	
	240 00				
03-24-88 TRNSF FROM 18-010-05	STILLPASS. MARTY J	. ε DEB		-	
03-24-88 TRNSF FROM 18-010-05	100.007 STLLFASS				
·····	15-1-22/28 726, 727, E PT	W OF F 500 Platted as H. Lot B	t. Cout ( D		
GILLISPIE, EDDIE & KAREN	RD 0.30ACS	Platted as Hu	unters round S. D.		
P.O. BOX 217 0410 45669	RES USE COD	E 500 . PL D			
PROCTORVILLE, OHIO 45669		2010			
		10-			
PARCEL-ID 18-010-0500.008					
PARCEL-ID 18-010-0500.008					
PARCEL-ID 18-010-0500.008					
PARCEL-ID 18-010-0500.008	Sector Sector				
PARCEL-ID 18-010-0500.008					

P

		CENEDAL	TAVILOTA							6	1.232.00
A/R RED FACTOR 04.0546 OTH RED FACTOR 05.2538	LAWRENCE TAX DISTRICT	18-ROME TWP-		ND DUPLICATE OF REAL A AL ESTATE TAXES AND SP S.D.	ND PUBLIC U	JTILITY PR SSMENTS	OPERTY 01/20/	89 INTE	TAX YEAR EREST RATE PAGE NO		
OWNER'S NAME MAILING ADDRESS	LAND	DESCRIPTION MPROVEMENTS T	OTAL VALUE	TAXES CHARGED	DECEMBER TAXES	PENALTY	JUNE TAXES	PENALTY	TOTAL	C.D. DATE	мемо
	320	00	320								1000
5-05-88 TRNSF FROM 18-010-050	0.008 COAL	SYSTEMS COR	Ρ.								
P.O. BOX 733	15-1-22/28 7 RD 0.30ACS	26, 727, E P	T W OF	••••••	••••••	••••••	••••••	•••••	••••••		
PROCTORVILLE,.OHIO 45669 ARCEL-ID 18-010-0500.008	00	RES USE C	ODE 500 00					1			
5-05-88 TRNSF TO 18-010-050								1			
TILLPASS, MARTY J. & DEBORAH	15-1-2/28 72	6, 727 E PT	W IF R	•••••	14:0						
RT. 3 BOX 453 PROCTORVILLE, OHIG 45669	D LOT 16 HUN	RES USE C	ODE 500	Elmar + EFFie N	11	Platt	id as He	enter	point s.	<b>b</b> .	
ARCEL-ID 18-010-0500.009	230	00	230	CIMER FLIFIEI		20	1 16				
TILLPASS, MARTY J. & DEBORAH	15-1-2/28 72	26,727 E PT W	OF RD			••••••					
RT. 3 BOX 453 PROCTORVILLE, OHIO 45669	LOT 17 HUNT	RES USE C		John & Sally Divon	D. ) Pla	tuda	Hunte	Pa	nt sit		
ARCEL-ID 18-010-0500.010	240	00	240	John & Sally Divon	T	Lo	T17				
	15-01-22 28- EOF RD LESS 0004.67A	725, 726, 727 2.57 ACS AGR USE C	E END	0.92 (0000.001)							
HUNTINGTON, W. VA. 25711-000 PARCEL-ID 18-010-0600.000	8,090	00	8,090	0.92 (0000.001) Fairland Southern Babi	IST Church	-					
				Pairland Southern Dust	Creating						
	15-1-22 & 28				•••••	••••••					
013 C/O CITYFED MORTGAGE COMPANY ATTM TAX DEPARTMENT	ND E OF RD P 0.60ACS.										
30 WARDER STREET SPRINGFIELD, OHIO 45501 PARCEL-ID 18-010-0601.000	2,540	20,950	23,490						1.000		
HITE, WILLIAM A. & NANCY B.					•••••	••••••				•••••	
019 C/O CITYFED MORTGAGE COMPANY ATTM TAX DEPARTMENT	ND E OF RD P	RES USE C									
30 WARDER STREET SPRINGFIELD, OHIO 45501 PARCEL-ID 18-010-0601.001	00	00	00								
05-13-88 TRNSF TO 18-010-060	01.001 BISH	HOP, ARLIE D.	& DONNA						Nº MAR		
BISHOP, ARLIE D. & DONNA JILL				•••••	•••••						
Contra Process a contra offe					-						
										-	
				•						•	
										•	
TAX RATE A/R RED FACTOR 04.0546 OTH RED FACTOR 05.2538	LAWRENCE TAX DISTRICT	GENERAL 18-ROME TWP-	COUNTY RE	AND DUPLICA OF REAL A AL ESTATE TAXES AND SF S.D.	ND PUBLIC	UTILITY PR	OPERTY 01/20/		TAX YEAR EREST RATE PAGE NO		
	TAX DISTRICT	18-ROME TWP- DESCRIPTION	COUNTY RE	AL ESTATE TAXES AND SP	ND PUBLIC PECIAL ASSE DECEMBER TAXES	UTILITY PR SSMENTS PENALTY			EREST RATE		мемо
A/R RED FACTOR 04.0546 OTH RED FACTOR 05.2538 OWNER'S NAME MAILING ADDRESS		18-ROME TWP- DESCRIPTION IMPROVEMENTS	COUNTY RE	AL ESTATE TAXES AND SF S.D.	DECIAL ASSE	SSMENTS	01/20/	89	PAGE NO	2501 C.D.	мемо
A/R RED FACTOR 04.0546 OTH RED FACTOR 05.2538 OWNER'S NAME MAILING ADDRESS C/O RELIABLE MORTAGE CO. P.O. BOX 69003 CHARLESTON W. VA. 25334	LAND I	18-ROME TWP- DESCRIPTION IMPROVEMENTS PT. 0.29ACS RES USE (	COUNTY RE -FAIRLAND TOTAL VALUE	AL ESTATE TAXES AND SF S.D.	DECIAL ASSE	SSMENTS	01/20/	89	PAGE NO	2501 C.D.	мемо
A/R RED FACTOR 04.0546 OTH RED FACTOR 05.2538 OWNER'S NAME MAILING ADDRESS C/O RELIABLE MORTAGE CO. P.C. BOX 69003 CHARLESTON W. VA. 25334 PARCEL-ID 18-010-0601.001	LAND I ND E OF RD F 1,130	18-ROME TWP- DESCRIPTION IMPROVEMENTS PT. 0.29ACS, RES USE ( 20,420	COUNTY RE -FAIRLAND TOTAL VALUE CODE 501 21,550	AL ESTATE TAXES AND SF S.D. TAXES CHARGED	DECIAL ASSE	SSMENTS	01/20/	89	PAGE NO	2501 C.D.	мемо
A/R RED FACTOR 04.0546 OTH RED FACTOR 05.2538 OWNER'S NAME MAILING ADDRESS C/O RELIABLE MORTAGE CO. P.O. BOX 69003 CHARLESTON W. VA. 25334	LAND I ND E OF RD F 1,130 501.001 WHIT	18-ROME TWP- DESCRIPTION IMPROVEMENTS PT. 0.29ACS, RES USE ( 20,420	COUNTY RE -FAIRLAND TOTAL VALUE CODE 501 21,550 A. & NANCY	AL ESTATE TAXES AND SF S.D. TAXES CHARGED	DECIAL ASSE	SSMENTS	01/20/	89	PAGE NO	2501 C.D.	мемо

	1,550 22,	241510		La state and the state			
AYBERRY TOM JR. & SANDRA F	15-01-22 28-725 7	126 727 E END	•••••	••••••	••••••		
RT. 1	E OF RD PT						
PROCTORVILLE, OHIO 45669 ARCEL-ID 18-010-0603.000		ES USE CODE 511					
ARCEL TO TO OTT	1,530 18,	260 19,790					
			•••••		• • • • • • • • • • • • • • • • • • • •		
OALTON, ROBERT L. & JOYCE ANN	E UF KU PI						
C/O STAR BANK		ES USE CODE 511					
P 0 80¥ 1038		,320 22,850			and the second		A State State
CINCINNATI, CHIO 45201-103 ARCEL-ID 18-010-0604.000	,						
ALLEY. DAVID G. & GENIE L.	15-01-22 28-725 7	126 727 E END	OHI BOX671				
022	E OF RD PT 0000.27A RE	ES USE CODE 510	R#1 Box 671 PROC. O. TERESA A. MEIN	.1			
Cro manager		210 24.740	TERESA A. MEIM	Ke —			
6600 BUSCH BLVD, SUITE 221 COLUMBUS, OHIO 43229	1,530 23,	210 240.00					
PARCEL-ID 18-010-0605.000							
CWE. RUBY IRENE	15-01-22 28-725 7 E OF RD PT	126 727 E END					
PROCIERVILLE. OH. 45669-000	0000.27A RF	ES USE CODE 511					
PARCEL-ID 18-010-0606.000	1.530 25.	,720 27,250					
	HOMESITE VALUE L	.720 BELOW					
	15-01-22 725 726						
MC INTYRE, MARY ANN	15-01-22 725 726 0000.33A RE	ES USE CODE 501					
RT. 1, BOX 674-C	1,730	00 1,730			A COLORADO		
PARCEL-ID 18-010-0607.000				•••••	••••••	•••••	
	15-01-22 LOCK NO. 0010.00A	. 27 USE CODE 600					
PARCEL-ID 18-010-0610.000	and the second						
	42,000	00 42,000					
	15-01-22 28-725	726-727 E END		Luina th			
SHARON BAPTIST CHURCH AN OHIO CORP.	OF RD. PT.	USE CODE 685	Foirland Southern (	SabhstChuven			
RT. 3 BOX 75 PROCTORVILLE, OHIO 45669-000	0000.26A	USE CODE					
PROCIORVILLE, SILL							
						11	
							-

6

2

OTH RED FACTOR 05.2538 T	AX DISTRICT	DESCRIPTION	COUNTY REA				01/20/89	INTEREST RATE PAGE NO	
MAILING ADDRESS	LAND	IPROVEMENTS	TOTAL VALUE	TAXES CHARGED	DECEMBER TAXES	PENALTY	JUNE TAXES PE	NALTY TOTAL DELINQUENT	C.D. DATE MEMO
RCEL-ID 18-010-0700.000	1,370	9,940	11,310						
TANLEY DR.	15-01-22 28- NOF ZIMMERMA 0001.79A	N LAND PT.	7 E END CODE 511			•••••••	••••••••	•••••	•••••
RCEL-ID 18-010-0800.000	7,370		33,060						
LLIAMSON, EMMA & BURNIE 1. 1 BOX 665-A	15-01-22 28-	725,726,72	7 E END	•••••	••••	•••••••		•••••	•••••
ROCTORVILLE, OHIO 45669-000 RCEL-ID 18-010-0900.000		RES USE	CODE 511						
	2,330 HOMESITE VA 2,330	2,600 LUE LISTED 2,600	4,930 BELOW 4,930						
HNSON, WILLIAM E. & SHIRLEY T. 3 STANLEY DR. ROCTORVILLE, OHIO	15-01-22 28- NOF ZIMMERMA 0001.25A	N LAND PT.		••••••		••••••	••••••		• •• •• •
RCEL-ID 18-010-1000.000	2,780		13,350						
LLIAMSON, BURNIE & EMMA T. 1 BOX 665-A	15-01-22 28- END N OF ZI	725,726,72 MMERMAN 10	7 PT. E	•••••	••••	••••••	••••••		
ROCTORVILLE, OHIO 45669-000 RCEL-ID 18-010-1100.000	0009.62A 9,180		CODE 511 18,160						
	HOMESITE VA 9,180								
	15-01-22 28- END N OF ZI	MMERMAN LD	).			••••••	•••••	•••••	•••••
RCEL-ID 18-010-1200.000	580	00	580						
LDERBY, MAGGIE LIFE EST. 17 LOCUST ST.	15-01-22 28- END N OF ZI				••••		••••••		•••••
UNTINGTON, W.V. 25705-000 AME CORRECTION 2/24/86 RCEL-ID 18-010-1300.000									
	15-01-22 28								
DLUMBUS, OHIO RCEL-ID 18-010-1401.000	PARCEL 370- 0002.82A	EL-1	CODE 610						
	1,130	00	1,130						
ATE CF CHIO OLUMBUS, CHIO RCEL-ID 18-010-1402.000	15-01-22 28 PARCEL 370- 0000.15A	EL-2	END CODE 610						
RCEL-10 18-010-1402.000	120	00	120						
						*			
				•					•
TAX RATE A/R RED FACTOR 04.0546 OTH RED FACTOR 05.2538	LAWR ENCE		COUNTY REA	ND DUPLICATOOF RE	AL AND PUBLIC	UTILITY PRO	01/20/89	TAX YEAR INTEREST RATE PAGE NO	-
OWNER'S NAME MAILING ADDRESS	LAND	DESCRIPTION MPROVEMENTS	TOTAL VALUE	TAXES CHARGED	DECEMBER TAXES	PENALTY	JUNE TAXES PE	NALTY TOTAL DELINQUENT	C.D. MEMO
TATE CF CHIO COLUMBUS, OHIO ARCEL-ID 18-010-1403.000	15-01-22 28 PARCEL 370 0004.73A	-WL	END E CODE 610						
	1,890	00	1,890		12 780 68				

	440	00				
RAMMER, ROBERT P. & AUGUSTENE	15-01-22 HILL	VIEW SUB DIV		•••••••••••••••••••••••••••••••••••••••		
16 BELLE CT. PROCTORVILLE, OHIO 45669-000	LOTI		E 500			
PARCEL-ID 18-010-1405.000		00	2,030	and the second second second second		
					•••••••	
HENDERSON, RICHARD L. & KAREN	15-1-22 HILLV	RES USE COD	OT 2 E 500			
RT. 2 BOX 172-C PROCTORVILLE, OHIO 45669 \$7,500 SALE ON 6/12/85	2,540	00	2,540			
PARCEL-ID 18-010-1406.000					•••••••	
FLOYD, CARROLL W. & JULIA G.	15-01-22 HILL	VIEW SUB DIV				
006 C/O TICOR REALTY TAX SERVICE	101 3		E 510			
24650 CENTER RIDGE RD. SUITE 245	2,540		21,560			
WESTLAKE, OHIO 44145-562 PARCEL-ID 18-010-1407.000	0					
ALLEN, CHARLES M. & RENA L.	15-01-22 HILL	VIEW SUB DIV				
019 C/D FIREMAN'S FUND MORT. CORP			E 510			
27555 FARMINGTON ROAD		17,490				
FARMINGTON HILLS, M 48018 N PARCEL-ID 18-010-1408.000						
PARCEL-10 10-010 11000000		VIEW SUB DIV				
HOWARD ORVILLE L & E. ROBERTA	LOT 5	LAIGN 200 DIA				
P.O. BOX 824 PROCTORVILLE, OHIO 45669	A00.000	RES USE COD	E 510	ORVIILE L. Howard		
PARCEL-ID 18-010-1409.000	2,540	17,090	19,630			
	The Part of the Part					
				•••••••••••••••••••••••••••••••••••••••		
THURSTON, PAUL E. & LANA P.	LOT /	LVIEW SUB DIV				
013 C/O CITYFED MORTGAGE COMPANY	LOT 6 0000.00A	RES USE COD	E 510			
ATTM TAX DEPARTMENT	2 540		20,800			
30 WARDER STREET SPRINGFIELD, OHIO 45501 PARCEL-ID 18-010-1410.000	HOMESITE VA	LUE LISTED BEL	OW 20,800			
PAROLE ID TO CALL						
	1 3 7 1 3 1 5					





٠

	TAX DISTRICT	18-ROME TWP-FAIRLAND	EAL ESTATE TAXES AND SI	LUIAL ASSES	SMENTS	01/20/89	INTEREST RATE PAGE NO	
OWNER'S NAME MAILING ADDRESS	LAND	DESCRIPTION MPROVEMENTS TOTAL VALUE	TAXES CHARGED	DECEMBER TAXES	PENALTY	JUNE TAXES PENA	ALTY TOTAL DELINQUENT	CO
RNETT, JOSEPH CRAIG AND TERR	15-01-22 HIL LOT 7	LVIEW SUB DIV	11/1	0				
O. BOX 333 ROCTORVILLE, OHIO 45669	A00.0000	RES USE CODE 510	Thomas L. MORRIS					
RCEL-ID 18-010-1411.000		15,530 18,070					ST TRANS	
RNETT, JOSEPH C. & TERRY A. .O. BOX 333	15-01-22 HIL LOT 8	LVIEW SUB DIV						
ROCTORVILLE, OHIO 45669 RCEL-ID 18-010-1412.000	0000.00A	RES USE CODE 500	)					
	00	00 00	)	-				
-17-88 TRNSF TO 18-010-141							1 10 2 2	
DWN, MAURICE & WANDA O. BOX 208 JESADEAKE, DHIO A5449	15-01-22 HIL	LVIEW SUB DIV	DE.	•••••	••••••			
.C. BOX 208 HESAPEAKE, OHIO 45669	LOT 8 0000-00A	RES USE CODE 500	Jul # 8 50 12		125913			
RCEL-ID 18-010-1412.000	2.540	00 000 000	Hilly Proc.					
DWN, MAURICE & WANDA .C. BOX 208 HESAPEAKE, OHIO 45669 RCEL-ID 18-010-1412.000 -17-88 TRNSF FROM 18-010-141	2 000 010	2,540	Maky Ana	Junkin	0			
-17-88 TRNSF FROM 18-010-141	2.000 BARN	CIT, JUSEPH C. & TEP	R					
ODES, BILL W. & SHERRY	15-01-22 HIL	LVIEW SUB DIV	•••••••••••••••••••••••••••••••••••••••	••••••	•••••••			
T. 3 BCX 188	LOT 9	RES USE CODE 500						
RCEL-ID 18-010-1413.000	The second second		and the second se	1.03 manane			-	
-10-88 TRNSF FROM 18-010-141	3.000 LEVI	SAY & WEST, INC.					1 1 1 1 1 1 1 1 1 1 1 1 1 1 1 1 1 1 1	
-01-88 TRNSF TO 18-010-141	3.000 MORR	ISON, CRAIG ALLEN &	A					
VISAY & WEST. INC.	15-01-22 41	IVIEW SUB DIV						
ROWN CITY, OHIO 45623-000 RCEL-ID 18-010-1413.000							AN RIDGES	
-10-88 TRNSF TO 18-010-141	3.000 RHOD	DES, BILL W. & SHERRY				-		
RRISCN, CRAIG ALLEN & ANNETT C.	15-01-22 HIL LOT 9	LVIEW SUB DIV						
T. 2 BOX 630 B		RES USE CODE 500	0					
ROCTORVILLE, OHIO 45669 RCEL-ID 18-010-1413.000	2,540	00 2,540	0					
-01-88 TRNSF FROM 18-010-141	3.000 RHOD	DES, BILL W. & SHERRY	Y	-				
VISAY & WEST, INC.		LVIEW SUB DIV						
ROWN CITY, OHIO 45623-000		RES USE CODE 500	0					
RCEL-ID 18-010-1414.000		00 0						
-10-88 TRNSF TO 18-010-141	4.000 RHOD	DES, BILL W. & SHERR	Y				a dece	
ODES, BILL W. & SHERRY		LVIEW SUB DIV	••••••••••••	••••••	••••••	•••••	••••	•••••
	LOT 10		0	A STATE AND			To be let	
NUCIURVILLE, UNIU 40009	0000.00A	NES 03E CODE 500		and the second se				
				Contraction of			-	
							and the first of	
100 M								
								-
TAX RATE	-		AND DUPLICA OF REAL			PERTY	TAX YEAR	
A/R RED FACTOR 04.0546 OTH RED FACTOR 05.2538	LAWRENCE TAX DISTRICT	18-ROME TWP-FAIRLAN	REAL ESTATE TAXES AND S D S.D.	PECIAL ASSES	SMENTS	01/20/89	PAGE NO	
OWNER'S NAME	THE REAL PROPERTY	DESCRIPTION	TAXES CHARGED	DECEMBER TAXES	PENALTY	JUNE TAXES PEN		C.D. MEMO
MAILING ADDRESS	LAND	IMPROVEMENTS TOTAL VALUE		TAXES		TAMES	DEENGOENT	
ARCEL-ID 18-010-1414.000								
	2,540	00 2,54	0					
2-10-88 TRNSF FROM 18-010-14	14.000 LEV	ISAY & WEST, INC.						
				Contraction of the second second second				1.1
HODES, BILL W AND SHERRY RT 3 BOX 188	15-01-22 HI LOT 11	LLVIEW SUB DIV						
HODES, BILL W AND SHERRY	15-01-22 HI LOT 11	RES USE CODE 50	0					

A REAL PROPERTY OF A REAL PROPER	5.000 LEVISAY, ERNEST L. & SARA	The second se		
EVISAY, ERNEST L. & SARAH L.	15-01-22 HILLVIEW SUB DIV	•••••••••••••••••		
RT. 3 BOX 528 CROWN CITY, OHIO 45623-000 ARCEL-ID 18-010-1415.000				
3-02-88 TRNSF TO 18-010-141	5.000 RHODES, BILL W AND SHERRY			
URCHAM. VIRGIL LEE &	15-01-22 HILLVIEW SUB DIV			
RT. 2, BOX 172	LOT 12 0000.00A RES USE CODE 500			
	2,330 00 2,330			
ENDERSON, RICHARD L. AND KARE	15-01-22 HILLVIEW SUB DIV			
	LOT 13 0000.00A RES USE CODE 510			
PROCTORVILLE, OHIO 45669 PARCEL-ID 18-010-1417.000	2.330 18.260 20,590			
	HOMESITE VALUE LISTED BELOW 2,320 18,260 20,580			
KERR. C. J. & MONA	15-01-22 HILLVIEW SUB DIV			
	LOT 14 0 0000.00A RES USE CODE 510			
	2,330 16,870 19,200 HOMESITE VALUE LISTED BELOW 2,320 16,870 19,190			
BLACK, LARRY & DEBORAH	15-01-22 HILLVIEW SUB DIV			
C/O LARRY G. BLACK	LOT 15 0000.00A RES USE CODE 510			
PROCTORVILLE, OHIO 45669-000 PARCEL-ID 18-010-1419.000	00 2.330 13.720 16.050			
	HOMESITE VALUE LISTED BELOW 2,330 13,720 16,050			
LEVISAT & HEST	15-01-22 HILLVIEW SUB DIV		The state of the state	
P.C. BOX 203 CROWN CITY, OHIO 45623-000	0 0000.00A RES USE CODE 500			
PARCEL-ID 18-010-1420.000	2,330 00 2,330			
BALL, MICHAEL A. & ROMAIN	15-01-22 HILLVIEW SUB DIV			
BALL, MICHAEL A. & Mana				
				1.1

OWNER'S NAME	Contract of the second	DESCRIPTION			017.	20/89 PAGE	NO 2506
MAILING ADDRESS	LAND	MPROVEMENTS TOTAL VALUE	TAXES CHARGED	DECEMBER	PENALTY JUNE TAXES	PENALTY TOTAL	ENT DATE MEMO
T. 4 BOX 152	LOT 17		1				
ROCTORVILLE, DHIO 45669 14,000 SALE-2 PARC-6/23/86	A00.0000	RES USE CODE 500		Ruling			
RCEL-ID 18-010-1421.000	2,330	00 2,330	1				
LL, MICHAEL A. & ROMAIN							
T. 4 BOX 152	LOT 18	LVIEW SUB DIV					
ROCTORVILLE, OHIO 45669 14,000 SALE-2 PARC-6/23/86	0000.00A	RES USE CODE 500			1000		
RCEL-ID 18-010-1422.000	2,900	00 2,900					
RKEL, EMCRY J. & KAREN D.	15-01-22 HI	LVIEW SUB DIV	•••••••••••••••••••••••••••••••••••••••	••••••			
.O. BOX 14 HESAPEAKE, OHIO 45619	LOT 19 0000.00A	RES USE CODE 500		1000			
RCEL-ID 18-010-1423.000	3,220		1	C C C C C C C C C C C C C C C C C C C			
-19-88 54.54	51220	00 3,220					
	15-01-00-00						
NDERSON, RICHARD L. AND KARI	LOT 20						
T 2 BOX 172 C ROCTORVILLE, OHIO 45669	and the second second	RES USE CODE 500					
RCEL-ID 18-010-1424.000	2,450	00 2,450					
NDERSON, RICHARD L. AND KAR	15-01-22 HI	LVIEW SUB DIV			•••••		
S. T 2 BOX 172 C	LOT 21 0000.00A	RES USE CODE 500		ME SER			
ROCTORVILLE, OHIO 45669 RCEL-ID 18-010-1425.000							
CEL-10 18-010-1429.000	2,630	880 3,510					
ND, RAYMOND R. SR. AND IREN			•••••••••••••••••••••••••••••••••••••••	••••••	•••••	••••	••••
T 2 ROCTORVILLE, DHIO	BEULAH LANI				1111	THE STORE GARGE	
RCEL-ID 18-010-1500.000	1,490	5,120 6,610					
		ALUE LISTED BELOW 5,120 6,610	and the second	A THE A	THE REAL	COLUMN CALLER	
MLEY, BILLY JOE		-728,729 W PT. OF	• • • • • • • • • • • • • • • • • • • •	• • • • • • • • • • • • • • • • • • • •	••••••	••••	
T. BOX 169 BELLE CT.	103.1 ON BI	EULAH LANE		C AND		Contractor of the local division of the loca	
ROCTORVILLE, OHIO 45669 RCEL-ID 18-010-1600.000	0001.24A	RES USE CODE 501		-			
	240	00 240	)				
-26-88 TRNSF FROM 18-010-160	0.000 LEMI	LEY, GOLDIE M.		-			
MLEY, GOLDIE M.		-728,729 W PT. OF	••••••••••••••••••	• • • • • • • • • • • • • • • • • • • •	••••••	••••	
T. 2 ROCTORVILLE, OHIO	103.1 ON BI 0001.24A	EULAH LANE					
RCEL-ID 18-010-1600.000							
-26-88 TRNSF TO 18-010-16	00.000 LEM		,	The provest			
ND, RAYMOND R. SR. AND IREN	0N BEULAH I						
						-	
			•				-
-							
TAX RATE	LAWRENCE	GENERAL TAX LIST	AND DUPLICA OF REAL		JTILITY PROPERTY SSMENTS	TAX YE INTEREST RA	EAR 1988
OTH RED FACTOR 05.2538		18-ROME TWP-FAIRLAND			01/3	20/89 PAGE	NO 2507
OWNER'S NAME MAILING ADDRESS	LAND	DESCRIPTION IMPROVEMENTS TOTAL VALUE	TAXES CHARGED	DECEMBER	PENALTY JUNE TAXES	PENALTY DELINQUE	ENT DATE MEMO
MALING ADDIESS	LAND	IMPROVEMENTS TOTAL VALUE					
PROCTORVILLE, OHIO	0000.78A	RES USE CODE 501					
ARCEL-ID 18-010-1700.000	1,730	00 1,730	0				
	15-01-22 28	-728,729 W PT. OF					
EMLEY, GOLDIE M. RT. 2	103.1 ON B	EULAH LANE RES USE CODE 501				1 2 2 4 2 2 2 2	

EMLEY, BILLY JOE RT. 2 BOX 169 BELLE CT	103.1 UN BEULAF LANE				
PROCTORVILLE, OHIO 45669	0001.35A RES USE C	ODE 501			
ARCEL-ID 18-010-1800.000	A CONTRACTOR OF THE OWNER OF THE				
	280 00	280			
2-26-88 TRNSF FROM 18-010-180	0.000 LEMLEY . GOLDIE M				
2-26-88 TRNSF FROM 18-010 100		Contract of the second			
IMMERMAN, R. P. & MILDRED	15-01-22 28-728 138.8' 0	N			
RT. 4, BOX 295-A PROCTORVILLE, OHIO 45669-000	BEULAH LANE				
PROCTORVILLE, 0HI0 45669-000 ARCEL-ID 18-011-0100.000	0003.15A RES 032 0	001 711			
ARCEL-10 18-011-0100.000	3,100 10,370	13,470			
	HOMESITE VALUE LISTED B	ELOW			
Manager I contract the second second	830 10,370	11,200	 		
	15 01-22 29-728-729 130	x604			
CSTER, PAUL E. AND LINDA L.	0000.50A RES USE C	ODE 511			
RT. 4 BOX 2958 PROCTORVILLE, OH. 45669-000	0				
ARCEL-ID 18-011-0200.000	1.650 11.540	13,190			
	HOMESITE VALUE LISTED B	ELUW 13, 190			
	1,650 11,540	15,190	 	•••••	
P.O. BOX 245	0001.00A RES USE C	ODE 501			
F.U. DOA ETS					
PROCTORVILLE, OHIO PARCEL-ID 18-011-0300.000	2,220 00	2,220			
			 ••••••••		
POTLOE, EDWARD N. & FERN H.	15-01-22 18-728, 729 S P	т.			
P. O. BOX 245	30. 140				
PROCTORVILLE. OHIO	0000.50A RES USE C	UDE SUI			
ARCEL-ID 18-011-0400.000	1,130 00	1,130		11	
	and the second state of th				
ALL L G.	15-01-22 28-729 109'X740 0001.00A RES USE C	ODE 501			
CID J.G. & MARGUERITTE BALL	0001.00A RES 032 C	002 902			
RT. 4, BOX 295-D PROCTORVILLE, OHIO 45669-000	0 2.220 00	2,220			
SPOTLOE, EDWARD & FERN	15-01-22 28-729 N 57 0001.00A RES USE C	ODE 511			
P.O. BOX 245	0001.00A RES 032 0				
PROCTORVILLE, OHIC PARCEL-ID 18-011-0600.000	2,220 17,460	19,680			
PARCEL-ID 18-011-0800.000	HOMESITE VALUE LISTED E	ELOW			
	2,220 17,460	19,680			
		and the second s			
				1 1	

AVR RED FACTOR 04.0546 OTH RED FACTOR 05.2538	LAWRENCE GENERAL TAX LIST A COUNTY RE TAX DISTRICT 18-ROME TWP-FAIRLAND	5.0.		SMENTS	01/20/	89	PAGE NO 2	988 508	
OWNER'S NAME MAILING ADDRESS	DESCRIPTION LAND IMPROVEMENTS TOTAL VALUE	TAXES CHARGED	DECEMBER TAXES	PENALTY	JUNE TAXES	PENALTY	TOTAL	C.D. DATE	МЕМО
ALL, J. G. & MARQUERITE RT. 4, BOX 295-D	15-01-22 28-729 96' X 854 0002.00A RES USE CODE 511		•••••						
PROCTORVILLE, OHIO 45669-000 ARCEL-ID 18-011-0700.000	0 2,540 9,350 11,890 HOMESITE VALUE LISTED BELOW								
USGRAVE, CLIFFORD D. & E. MAX	2,220 9,350 11,570								
RT. 4, BOX 295 E. PROCTORVILLE, OHIO 45669 ARCEL-ID 18-011-0800.000	0002.00A RES USE CODE 511 2,540 10,090 12,630								
	HOMESITE VALUE LISTED BELOW 2,540 10,090 12,630								
CTO WARREN, CHERYL RT 4 BOX 296	15-01-22 28-729 80'X1046 0002.00A RES USE CODE 511								•
PROCTORVILLE, OHIO 45669 ARCEL-ID 18-011-0900.000	2,540 4,720 7,260 HOMESITE VALUE LISTED BELOW 2,220 4,720 6,940								and the second second
T. 4 BOX 296A	15-01-22 28-729 80' ON RD. X180	••••••				••••••			•
PROCTORVILLE, OHIO 45669-000 ARCEL-ID 18-011-1000.000	0000.33A RES USE CODE 511 720 4,620 5,340								
	HOMESITE VALUE LISTED BELOW 720 4,620 5,340						_		
ALL, STERNLEY G. & MARVIS J. RT. 4 BOX 296A PROCTORVILLE, OHIO 45669-000	15-01-22 28-729 W PT. 0001.77A RES USE CODE 501						••••••		•
ARCEL-ID 18-011-1100.000	3,910 00 3,910								
RY, CAROLYN & EDWARDS, MICHAE	0000.18A RES USE CODE 511	A: 1-	ar.cl.						
PROCTORVILLE OHIO 45669	890 6,600 7,490 HOMESITE VALUE LISTED BELOW 890 6,600 7,490	Michael EDu	saRds	and the second					
	15-01-22 28-729,730 W PT & 10'	•••••	•••••	•••••••	••••••	••••••	••••••	••••	•
PROCTORVILLE, OHIO 45669-000 ARCEL-ID 18-011-1300.000									
	4,070 00 4,070 15-01-22 28-729,730 NE COR. 70							• • •	
RT. 4 BOX 296A PROCTORVILLE, OHIO 45669-000	•X 180•								
ARCEL-ID 18-011-1400.000	640 00 640								
MITH, CHARLES F. & GLENNA FAY R.R. 4 BOX 296F	BEULAH LANE X 345		•••••	••••••	•••••	••••••			•
PROCTORVILLE, OHIO ARCEL-ID 18-011-1500.000	0000.64A RES USE CODE 511 1,970 7,680 9,650								
		Participant in the second							
								1 1	
TAX RATE	GENERAL TAX LIST			TILITY PRO	OPERTY		TAX YEAR 1	988	
A/R RED FACTOR 04.0546 OTH RED FACTOR 05.2538 OWNER'S NAME	LAWRENCE TAX DISTRICT 18-ROME TWP-FAIRLAND DESCRIPTION	AL ESTATE TAXES AND SE	DECIAL ASSES	TILITY PRO SMENTS	01/20/	INTER	PAGE NO 2	509	<ul> <li>МЕМО</li> </ul>
A/R RED FACTOR 04.0546 OTH RED FACTOR 05.2538	LAWRENCE TAX DISTRICT 18-ROME TWP-FAIRLAND	AL ESTATE TAXES AND SP S.D.	PECIAL ASSES	SMENTS	01/20/	INTER	PAGE NO 2		Ю
A/R RED FACTOR 04.0546 OTH RED FACTOR 05.2538 OWNER'S NAME MAILING ADDRESS	LAWRENCE COUNTY RE TAX DISTRICT 18-RUME TWP-FAIRLAND DESCRIPTION LAND IMPROVEMENTS TOTAL VALUE HOMESITE VALUE LISTED BELOW 1,970 7,680 9,650	AL ESTATE TAXES AND SP S.D.	DECIAL ASSES	SMENTS	01/20/	INTER	PAGE NO 2	509	МЕМО
A/R RED FACTOR 04.0546 OTH RED FACTOR 05.2538 OWNER'S NAME MAILING ADDRESS CLARK, ALFRED S. & ALMA RT. 3 BOX 247 CHESAPEAKE, OHIO 45619-00	LAWRENCE COUNTY RE TAX DISTRICT 18-ROME TWP-FAIRLAND DESCRIPTION LAND IMPROVEMENTS TOTAL VALUE HOMESITE VALUE LISTED BELOW 1,970 7,680 9,650 15-01-22 28-728,729 80'X130' 0000.23A RES USE CODE 501	AL ESTATE TAXES AND SP S.D.	DECIAL ASSES	SMENTS	01/20/	INTER	PAGE NO 2	509	мемо
A/R RED FACTOR 04.0546 OTH RED FACTOR 05.2538 OWNER'S NAME MAILING ADDRESS CLARK, ALFRED S. & ALMA RT. 3 BOX 247 CHESAPEAKE, OHIO 45619-00 PARCEL-ID 18-011-1600.000	LAWRENCE COUNTY RE TAX DISTRICT 18-RUME TWP-FAIRLAND DESCRIPTION LAND IMPROVEMENTS TOTAL VALUE HOMESITE VALUE LISTED BELOW 1,970 7,680 9,650 15-01-22 28-728,729 80'X130' 0000.23A RES USE CODE 501 00 530 00 530	AL ESTATE TAXES AND SP S.D.	DECIAL ASSES	SMENTS	01/20/	INTER	PAGE NO 2	509	мемо
A/R RED FACTOR 04.0546 OTH RED FACTOR 05.2538 OWNER'S NAME MAILING ADDRESS CLARK, ALFRED S. & ALMA RT. 3 BOX 247 CHESAPEAKE, OHIO 45619-00 PARCEL-ID 18-011-1600.000 JOHNSON, GLEN & BERTHA R.F.D. 4 BOX 300 PROCTCRVILLE, OHIO	LAWRENCE TAX DISTRICT         COUNTY RE 18-RUME TWP-FAIRLAND           DESCRIPTION         IMPROVEMENTS         TOTAL VALUE           HOMESITE         VALUE LISTED BELOW 1,970         7,680         9,650           15-01-22         28-728,729         80'X130'         0000.23A         RES         USE CODE         501           00         530         00         530         530         501         501           15-01-22         28-728,729,730         190.5'         0N         BEULAH         LANEX1624.7'         0000.92A         RES         USE CODE         510	AL ESTATE TAXES AND SP S.D.	DECIAL ASSES	SMENTS	01/20/	INTER	PAGE NO 2	509	мемо
A/R RED FACTOR 04.0546 OTH RED FACTOR 05.2538 OWNER'S NAME MAILING ADDRESS CLARK, ALFRED S. & ALMA RT. 3 BOX 247 CHESAPEAKE, OHIO 45619-00 PARCEL-ID 18-011-1600.000 JOHNSON, GLEN & BERTHA R.F.D. 4 BOX 300 PROCTCRVILLE, OHIO	LAWRENCE TAX DISTRICT 18-RUME TWP-FAIRLAND DESCRIPTION LAND IMPROVEMENTS TOTAL VALUE HOMESITE VALUE LISTED BELOW 1,970 7,680 9,650 15-01-22 28-728,729 80'X130' 0000.23A RES USE CODE 501 00 530 00 530 15-01-22 28-728,729,730 190.5' ON BEULAH LANEX1624.7'	AL ESTATE TAXES AND SP S.D.	DECIAL ASSES	SMENTS	01/20/	INTER	PAGE NO 2	509	мемо
A/R RED FACTOR 04.0546 OTH RED FACTOR 05.2538 OWNER'S NAME MAILING ADDRESS CLARK, ALFRED S. & ALMA RT. 3 BOX 247 CHESAPEAKE, OHIO 45619-00 PARCEL-ID 18-011-1600.000 JOHNSON, GLEN & BERTHA R.F.D. 4 BOX 300 PROCTCRVILLE, OHIO PARCEL-ID 18-011-1700.000	LAWRENCE TAX DISTRICT 18-RUME TWP-FAIRLAND DESCRIPTION LAND IMPROVEMENTS TOTAL VALUE HOMESITE VALUE LISTED BELOW 1,970 7,680 9,650 15-01-22 28-728,729 80'X130' 0000.23A RES USE CODE 501 00 530 00 530 15-01-22 28-728,729,730 190.5' DN BEULAH LANEX1624.7' 0000.92A RES USE CODE 510 2,220 3,590 5,810 HOMESITE VALUE LISTED BELOW	AL ESTATE TAXES AND SP S.D.	DECIAL ASSES	SMENTS	01/20/	INTER	PAGE NO 2	509	мемо
A/R RED FACTOR 04.0546 OTH RED FACTOR 05.2538 OWNER'S NAME MAILING ADDRESS CLARK, ALFRED S. & ALMA RT. 3 BOX 247 CHESAPEAKE, OHIO 45619-00 PARCEL-ID 18-011-1600.000 JOHNSON, GLEN & BERTHA R.F.D. 4 BOX 300 PROCTCRVILLE, OHIO PARCEL-ID 18-011-1700.000 HARDY, BILL & VIRGINIA C/O BILL & VIRGINIA HARDY RI. 4, BOX 296-8 PROCTORVILLE, OHIO 45669-00	LAWRENCE TAX DISTRICT 18-RUME TWP-FAIRLAND DESCRIPTION LAND IMPROVEMENTS TOTAL VALUE HOMESITE VALUE LISTED BELOW 1,970 7,680 9,650 15-01-22 28-728,729 80'X130' 0000.23A RES USE CODE 501 00 530 00 530 15-01-22 28-728,729,730 190.5' ON BEULAH LANEX1624.7' 0000.92A RES USE CODE 510 2,220 3,590 5,810 HOMESITE VALUE LISTED BELOW 2,220 3,590 5,810 15-01-22 28-729,730 80'X312.2 0000.56A RES USE CODE 511 00 1,250 4,490 5,740 HOMESITE VALUE LISTED BELOW	AL ESTATE TAXES AND SP S.D.	DECIAL ASSES	SMENTS	01/20/	INTER	PAGE NO 2	509	
A/R RED FACTOR 04.0546 OTH RED FACTOR 05.2538 OWNER'S NAME MAILING ADDRESS CLARK, ALFRED S. & ALMA RT. 3 BOX 247 CHESAPEAKE, OHIO 45619-00 PARCEL-ID 18-011-1600.000 JOHNSON, GLEN & BERTHA R.F.D. 4 BOX 300 PROCTCRVILLE, OHIO PARCEL-ID 18-011-1700.000 HARDY, BILL & VIRGINIA C/O BILL & VIRGINIA HARDY RI. 4, BOX 296-B PROCTORVILLE, OHIO 45669-00 PARCEL-ID 18-011-1800.000	LAWRENCE TAX DISTRICT 18-RUME TWP-FAIRLAND DESCRIPTION LAND IMPROVEMENTS TOTAL VALUE HOMESITE VALUE LISTED BELOW 1,970 7,680 9,650 15-01-22 28-728,729 80'X130' 0000.23A RES USE CODE 501 00 530 00 530 15-01-22 28-728,729,730 190.5' ON BEULAH LANEX1624.7' 0000.92A RES USE CODE 510 2,220 3,590 5,810 HOMESITE VALUE LISTED BELOW 2,220 3,590 5,810 15-01-22 28-729,730 80'X312.2 0000.56A RES USE CODE 511 00 1,250 4,490 5,740 HOMESITE VALUE LISTED BELOW 1,250 4,490 5,740 E15-01-22 28-728,729,730 PT-	AL ESTATE TAXES AND SP S.D.	DECIAL ASSES	SMENTS	01/20/	INTER	PAGE NO 2	509	
A/R RED FACTOR 04.0546 OTH RED FACTOR 05.2538 OWNER'S NAME MAILING ADDRESS CLARK, ALFRED S. & ALMA RT. 3 BOX 247 CHESAPEAKE, OHID 45619-00 PARCEL-ID 18-011-1600.000 JOHNSON, GLEN & BERTHA R.F.D. 4 BOX 300 PROCTCRVILLE, OHID PARCEL-ID 18-011-1700.000 HARDY, BILL & VIRGINIA C/O BILL & VIRGINIA HARDY RI. 4, BOX 296-8 PROCTORVILLE, OHID 45669-00 PARCEL-ID 18-011-1800.000 WORKMAN, WALTER L. & BARBARA RI. 4 BOX 296E PROCTORVILLE, OHID 45669-00	LAWRENCE TAX DISTRICT 18-RUME TWP-FAIRLAND DESCRIPTION LAND IMPROVEMENTS TOTAL VALUE HOMESITE VALUE LISTED BELOW 1,970 7,680 9,650 15-01-22 28-728,729 80'X130' 0000.23A RES USE CODE 501 00 530 00 530 15-01-22 28-728,729,730 190.5' ON BEULAH LANEX1624.7' 0000.92A RES USE CODE 510 2,220 3,590 5,810 HOMESITE VALUE LISTED BELOW 2,220 3,590 5,810 15-01-22 28-729,730 80'X312.2 0000.56A RES USE CODE 511 00 1,250 4,490 5,740 HOMESITE VALUE LISTED BELOW 1,250 4,490 5,740 E15-01-22 28-728,729,730 PT- 0000.36A RES USE CODE 501	AL ESTATE TAXES AND SP S.D. TAXES CHARGED	DECIAL ASSES	SMENTS	01/20/	INTER	PAGE NO 2	509	
A/R RED FACTOR 04.0546 OTH RED FACTOR 05.2538 OWNER'S NAME MAILING ADDRESS CLARK, ALFRED S. & ALMA RT. 3 BOX 247 CHESAPEAKE, OHID 45619-00 PARCEL-ID 18-011-1600.000 JOHNSON, GLEN & BERTHA R.F.D. 4 BOX 300 PROCTORVILLE, OHID PARCEL-ID 18-011-1700.000 HARDY, BILL & VIRGINIA C/O BILL & VIRGINIA HARDY RI. 4, BOX 296-8 PROCTORVILLE, OHID 45669-00 PARCEL-ID 18-011-1800.000 WORKMAN, WALTER L. & BARBARA RI. 4 BOX 296E PROCTORVILLE, OHID 45669-00 PARCEL-ID 18-012-0100.000	LAWRENCE TAX DISTRICT 18-RUME TWP-FAIRLAND DESCRIPTION LAND IMPROVEMENTS TOTAL VALUE HOMESITE VALUE LISTED BELOW 1,970 7,680 9,650 15-01-22 28-728,729 80'X130' 0000.23A RES USE CODE 501 00 530 00 530 15-01-22 28-728,729,730 190.5' ON BEULAH LANEX1624.7' 0000.92A RES USE CODE 510 2,220 3,590 5,810 HOMESITE VALUE LISTED BELOW 2,220 3,590 5,810 15-01-22 28-729,730 80'X312.2 0000.56A RES USE CODE 511 00 1,250 4,490 5,740 HOMESITE VALUE LISTED BELOW 1,250 4,490 5,740 E15-01-22 28-728,729,730 PT. 0000.36A RES USE CODE 501 00 1,050 00 1,050	AL ESTATE TAXES AND SP S.D. TAXES CHARGED	DECEMBER TAXES	SMENTS	01/20/	INTER	PAGE NO 2	509	
A/R RED FACTOR 04.0546 OTH RED FACTOR 05.2538 OWNER'S NAME MAILING ADDRESS CLARK, ALFRED S. & ALMA RT. 3 BOX 247 CHESAPEAKE, OHIO 45619-00 PARCEL-ID 18-011-1600.000 JOHNSON, GLEN & BERTHA R.F.D. 4 BOX 300 PROCTCRVILLE, OHIO PARCEL-ID 18-011-1700.000 HARDY, BILL & VIRGINIA C/O BILL & VIRGINIA HARDY RI. 4, BOX 296-B PROCTORVILLE, OHIO 45669-00 PARCEL-ID 18-011-1800.000 WORKMAN, WALTER L. & BARBARA RI. 4 BOX 296E PROCTORVILLE, OHIO 45669-00 PARCEL-ID 18-012-0100.000 FRY, CAROLYN & ECWARDS, MICHAL L RI. 4 BOX 296-C PROCTORVILLE, OHIO 45669	LAWRENCE TAX DISTRICT 18-RUME TWP-FAIRLAND DESCRIPTION LAND IMPROVEMENTS TOTAL VALUE HOMESITE VALUE LISTED BELOW 1,970 7,680 9,650 15-01-22 28-728,729 80'X130' 0000.23A RES USE CODE 501 00 530 00 530 15-01-22 28-728,729,730 190.5' ON BEULAH LANEX1624.7' 0000.92A RES USE CODE 510 2,220 3,590 5,810 HOMESITE VALUE LISTED BELOW 2,220 3,590 5,810 HOMESITE VALUE LISTED BELOW 2,220 3,590 5,810 15-01-22 28-729,730 80'X312.2 0000.56A RES USE CODE 511 00 1,250 4,490 5,740 HOMESITE VALUE LISTED BELOW 1,250 4,490 5,740 E15-01-22 28-728,729,730 PT- 0000.36A RES USE CODE 501 00 1,050 00 1,050 E15-01-22 28-728,729,730 PT- 100' X 120' 0000.28A RES USE CODE 501	AL ESTATE TAXES AND SP S.D. TAXES CHARGED	DECEMBER TAXES	SMENTS	01/20/	INTER	PAGE NO 2	509	
A/R RED FACTOR 04.0546 OTH RED FACTOR 05.2538 OWNER'S NAME MAILING ADDRESS CLARK, ALFRED S. & ALMA RT. 3 BOX 247 CHESAPEAKE, OHIO 45619-00 PARCEL-ID 18-011-1600.000 JOHNSON, GLEN & BERTHA R.F.D. 4 BOX 300 PROCTCRVILLE, OHIO PARCEL-ID 18-011-1700.000 HARDY, BILL & VIRGINIA HARDY RI. 4, BOX 296-8 PROCTORVILLE, OHIO 45669-00 PARCEL-ID 18-011-1800.000 WORKMAN, WALTER L. & BARBARA RI. 4 BOX 296E PROCTORVILLE, OHIO 45669-00 PARCEL-ID 18-012-0100.000 FRY, CAROLYN & ECWARDS, MICHAL RI. 4 BOX 296-C PROCTORVILLE, OHIO 45669 PARCEL-ID 18-012-0200.000	LAWRENCE TAX DISTRICT 18-RUME TWP-FAIRLAND DESCRIPTION LAND IMPROVEMENTS TOTAL VALUE HOMESITE VALUE LISTED BELOW 1,970 7,680 9,650 15-01-22 28-728,729 80'X130' 0000.23A RES USE CODE 501 00 530 00 530 15-01-22 28-728,729,730 190.5' ON BEULAH LANEX1624.7' 0000.92A RES USE CODE 510 2,220 3,590 5,810 HOMESITE VALUE LISTED BELOW 2,220 3,590 5,810 15-01-22 28-729,730 80'X312.2 0000.56A RES USE CODE 511 00 1,250 4,490 5,740 HOMESITE VALUE LISTED BELOW 1,250 4,490 5,740 HOMESITE VALUE LISTED BELOW 1,250 4,490 5,740 E15-01-22 28-728,729,730 PT. 0000.36A RES USE CODE 501 00 1,050 00 1,050 E15-01-22 28-728,729,730 PT. 100' X 120' 0000.28A RES USE CODE 501 480 00 480	AL ESTATE TAXES AND SP S.D. TAXES CHARGED	DECEMBER TAXES	SMENTS	01/20/	INTER	PAGE NO 2	509	
A/R RED FACTOR 04.0546 OTH RED FACTOR 05.2538 OWNER'S NAME MAILING ADDRESS CLARK, ALFRED S. & ALMA RT. 3 BOX 247 CHESAPEAKE, OHIO 45619-00 PARCEL-ID 18-011-1600.000 JCHNSCN, GLEN & BERTHA R.F.D. 4 BOX 300 PROCTCRVILLE, OHIO PARCEL-ID 18-011-1700.000 HARDY, BILL & VIRGINIA C/O BILL & VIRGINIA HARDY RI. 4, BOX 296-8 PROCTORVILLE, OHIO 45669-00 PARCEL-ID 18-011-1800.000 WORKMAN, WALTER L. & BARBARA RI. 4 BOX 296-8 PROCTORVILLE, OHIO 45669-00 PARCEL-ID 18-012-0100.000 WORKMAN, WALTER L. & BARBARA RI. 4 BOX 296-C PROCTORVILLE, OHIO 45669-00 PARCEL-ID 18-012-0100.000 FRY, CAROLYN & ECWARDS, MICHALL RT. 4 BOX 296-C PROCTORVILLE, OHIO 45669 PARCEL-ID 18-012-0200.000	LAWRENCE TAX DISTRICT 18-RUME TWP-FAIRLAND DESCRIPTION LAND IMPROVEMENTS TOTAL VALUE HOMESITE VALUE LISTED BELOW 1,970 7,680 9,650 15-01-22 28-728,729 80'X130' 0000.23A RES USE CODE 501 00 530 00 530 15-01-22 28-728,729,730 190.5' ON BEULAH LANEX1624.7' 0000.92A RES USE CODE 510 2,220 3,590 5,810 HOMESITE VALUE LISTED BELOW 2,220 3,590 5,810 15-01-22 28-729,730 80'X312.2 0000.56A RES USE CODE 511 00 1,250 4,490 5,740 HOMESITE VALUE LISTED BELOW 1,250 0,1,050 00 1,050 E15-01-22 28-728,729,730 PT. 100' X 120' 0000.28A RES USE CODE 501 480 00 480 E15-01-22 28-728,729,730 PT. 100' X 120'	AL ESTATE TAXES AND SP S.D. TAXES CHARGED	DECEMBER TAXES	SMENTS	01/20/	INTER	PAGE NO 2	509	
A/R RED FACTOR 04.0546 OTH RED FACTOR 05.2538 OWNER'S NAME MAILING ADDRESS CLARK, ALFRED S. & ALMA RT. 3 BOX 247 CHESAPEAKE, OHIO 45619-00 PARCEL-ID 18-011-1600.000 JCHNSCN, GLEN & BERTHA R.F.D. 4 BOX 300 PROCTCRVILLE, OHIO PARCEL-ID 18-011-1700.000 HARDY, BILL & VIRGINIA C/O BILL & VIRGINIA HARDY RI. 4, BOX 296-8 PROCTORVILLE, OHIO 45669-00 PARCEL-ID 18-011-1800.000 WORKMAN, WALTER L. & BARBARA RI. 4 BOX 296-8 PROCTORVILLE, OHIO 45669-00 PARCEL-ID 18-012-0100.000 WORKMAN, WALTER L. & BARBARA RI. 4 BOX 296-C PROCTORVILLE, OHIO 45669-00 PARCEL-ID 18-012-0100.000 FRY, CAROLYN & ECWARDS, MICHALL RT. 4 BOX 296-C PROCTORVILLE, OHIO 45669 PARCEL-ID 18-012-0200.000	LAWRENCE TAX DISTRICT 18-RUME TWP-FAIRLAND DESCRIPTION LAND IMPROVEMENTS TOTAL VALUE HOMESITE VALUE LISTED BELOW 1,970 7,680 9,650 15-01-22 28-728,729 80'X130' 0000.23A RES USE CODE 501 00 530 00 530 15-01-22 28-728,729,730 190.5' ON BEULAH LANEX1624.7' 0000.92A RES USE CODE 510 2,220 3,590 5,810 HOMESITE VALUE LISTED BELOW 2,220 3,590 5,810 15-01-22 28-729,730 80'X312.2 0000.56A RES USE CODE 511 00 1,250 4,490 5,740 HOMESITE VALUE LISTED BELOW 1,250 0,1,050 00 1,050 E15-01-22 28-728,729,730 PT. 100' X 120' 0000.28A RES USE CODE 501 480 00 480 E15-01-22 28-728,729,730 PT. 100' X 120'	AL ESTATE TAXES AND SP S.D. TAXES CHARGED	DECEMBER TAXES	SMENTS	01/20/	INTER	PAGE NO 2	509	
A/R RED FACTOR 04.0546 OTH RED FACTOR 05.2538 OWNER'S NAME MAILING ADDRESS CLARK, ALFRED S. & ALMA RT. 3 BOX 247 CHESAPEAKE, OHID 45619-00 PARCEL-ID 18-011-1600.000 JOHNSON, GLEN & BERTHA R.F.D. 4 BOX 300 PROCTORVILLE, OHIO PARCEL-ID 18-011-1700.000 HARDY, BILL & VIRGINIA C/O BILL & VIRGINIA HARDY RI. 4, BOX 296-B PROCTORVILLE, OHIO 45669-00 PARCEL-ID 18-011-1800.000 WORKMAN, WALTER L. & BARBARA RI. 4 BOX 296E PROCTORVILLE, OHIO 45669-00 PARCEL-ID 18-012-0100.000 FRY, CAROLYN & ECWARDS, MICHAL L RI. 4 BOX 296-C PROCTORVILLE, OHIO 45669-00 PARCEL-ID 18-012-0200.000 WORKMAN, WALTER L. & BARBARA RT. 4 BOX 296-C PROCTORVILLE, OHIO 45669-00 PARCEL-ID 18-012-0200.000	LAWRENCE TAX DISTRICT 18-RUME TWP-FAIRLAND DESCRIPTION LAND IMPROVEMENTS TOTAL VALUE HOMESITE VALUE LISTED BELOW 1,970 7,680 9,650 15-01-22 28-728,729 80'X130' 0000.23A RES USE CODE 501 00 530 00 530 15-01-22 28-728,729,730 190.5' ON BEULAH LANEX1624.7' 0000.92A RES USE CODE 510 2,220 3,590 5,810 HOMESITE VALUE LISTED BELOW 2,220 3,590 5,810 15-01-22 28-729,730 80'X312.2 0000.56A RES USE CODE 511 00 1,250 4,490 5,740 HOMESITE VALUE LISTED BELOW 1,250 0,4490 5,740 HOMESITE VALUE LISTED BELOW 1,250 0,729,730 PT. 100 X 120' 0000.28A RES USE CODE 501 480 00 480 HOMESITE VALUE LISTED VALUE LIS	AL ESTATE TAXES AND SP S.D. TAXES CHARGED	DECEMBER TAXES	SMENTS	01/20/	INTER	PAGE NO 2	509	
A/R RED FACTOR 04.0546 OTH RED FACTOR 05.2538 OWNER'S NAME MAILING ADDRESS CLARK, ALFRED S. & ALMA RT. 3 BOX 247 CHESAPEAKE, OHIO 45619-00 PARCEL-ID 18-011-1600.000 JOHNSON, GLEN & BERTHA R.F.D. 4 BOX 300 PROCTORVILLE, OHIO PARCEL-ID 18-011-1700.000 HARDY, BILL & VIRGINIA C/O BILL & VIRGINIA HARDY RI. 4, BOX 296-B PROCTORVILLE, OHIO 45669-00 PARCEL-ID 18-011-1800.000 WORKMAN, WALTER L. & BARBARA RI. 4 BOX 296E PROCTORVILLE, OHIO 45669-00 PARCEL-ID 18-012-0100.000 FRY, CAROLYN & ECWARDS, MICHAL RI. 4 BOX 296-C PROCTORVILLE, OHIO 45669 PARCEL-ID 18-012-0200.000 WORKMAN, WALTER L. & BARBARA RI. 4 BOX 296-C PROCTORVILLE, OHIO 45669 PARCEL-ID 18-012-0200.000	LAWRENCE TAX DISTRICT 18-RUME TWP-FAIRLAND DESCRIPTION LAND IMPROVEMENTS TOTAL VALUE HOMESITE VALUE LISTED BELOW 1,970 7,680 9,650 15-01-22 28-728,729 80'X130' 0000.23A RES USE CODE 501 00 530 00 530 15-01-22 28-728,729,730 190.5' ON BEULAH LANEX1624.7' 0000.92A RES USE CODE 510 2,220 3,590 5,810 HOMESITE VALUE LISTED BELOW 2,220 3,590 5,810 HOMESITE VALUE LISTED BELOW 2,220 3,590 5,810 15-01-22 28-729,730 80'X312.2 0000.56A RES USE CODE 511 00 1,250 4,490 5,740 HOMESITE VALUE LISTED BELOW 1,250 4,490 5,740 E15-01-22 28-728,729,730 PT- 0000.36A RES USE CODE 501 00 1,050 00 1,050 E15-01-22 28-728,729,730 PT- 0000.28A RES USE CODE 501 00 1,050 00 480 E15-01-22 28-728,729,730 PT- 100' X 120' 0000.28A RES USE CODE 501 480 00 480 E15-01-22 28-728,729,730 PT- 100' X 120' 0000.19A RES USE CODE 501 560 00 560	AL ESTATE TAXES AND SP S.D. TAXES CHARGED Michael Epwar	DECEMBER TAXES	SMENTS	01/20/	INTER	PAGE NO 2	509	
A/R RED FACTOR 04.0546 OTH RED FACTOR 05.2538 OWNER'S NAME MAILING ADDRESS CLARK, ALFRED S. & ALMA RT. 3 BOX 247 CHESAPEAKE, OHIO 45619-00 PARCEL-ID 18-011-1600.000 JOHNSON, GLEN & BERTHA R.F.D. 4 BOX 300 PROCTCRVILLE, OHIO PARCEL-ID 18-011-1700.000 HARDY, BILL & VIRGINIA C/O BILL & VIRGINIA HARDY RI. 4, BOX 296-8 PROCTORVILLE, OHIO 45669-00 PARCEL-ID 18-011-1800.000 WORKMAN, WALTER L. & BARBARA RI. 4 BOX 296E PROCTORVILLE, OHIO 45669-00 PARCEL-ID 18-012-0100.000 FRY, CAROLYN & ECWARDS, MICHA L RI. 4 BOX 296-C PROCTORVILLE, OHIO 45669 PARCEL-ID 18-012-0200.000 FRY, CAROLYN & ECWARDS, MICHA L RI. 4 BOX 296-C PROCTORVILLE, OHIO 45669 PARCEL-ID 18-012-0200.000 WCRKMAN, WALTER L. & BARBARA RT. 4 BOX 296-C PROCTORVILLE, OHIO 45669 PARCEL-ID 18-012-0200.000 WCRKMAN, WALTER L. & BARBARA RT. 4 BOX 296-C PROCTORVILLE, OHIO 45669 PARCEL-ID 18-012-0200.000 WCRKMAN, WALTER L. & BARBARA RT. 4 BOX 296-C PROCTORVILLE, OHIO 45669 PARCEL-ID 18-012-0200.000	LAWRENCE TAX DISTRICT 18-RUME TWP-FAIRLAND DESCRIPTION LAND IMPROVEMENTS TOTAL VALUE HOMESITE VALUE LISTED BELOW 1,970 7,680 9,650 15-01-22 28-728,729 80'X130' 0000.23A RES USE CODE 501 0000.23A RES USE CODE 501 00530 00 530 15-01-22 28-728,729,730 190.5' ON BEULAH LANEX1624.7' 0000.92A RES USE CODE 510 2,220 3,590 5,810 HOMESITE VALUE LISTED BELOW 2,220 3,590 5,810 15-01-22 28-729,730 80'X312.2 0000.56A RES USE CODE 511 00 1,250 4,490 5,740 HOMESITE VALUE LISTED BELOW 1,250 4,490 5,740 E15-01-22 28-728,729,730 PT- 0000.36A RES USE CODE 501 00 1,050 00 1,050 E15-01-22 28-728,729,730 PT- 0000.28A RES USE CODE 501 00 1,050 00 1,050 E15-01-22 28-728,729,730 PT- 100'X 120' 0000.28A RES USE CODE 501 480 00 480 E15-01-22 28-728,729,730 PT- 100'X 120' 0000.19A RES USE CODE 501 560 00 560 15-01-22 28-728,729,730 PT- 120'X 140' 0000.39A RES USE CODE 501 560 00 560 15-01-22 28-728,729,730 PT- 120'X 140' 0000.39A RES USE CODE 501 560 00 560 15-01-22 28-728,729,730 PT- 120'X 140' 0000.39A RES USE CODE 501 560 00 560 15-01-22 28-728,729,730 PT- 120'X 140' 0000.39A RES USE CODE 501 560 00 560 15-01-22 28-728,729,730 PT- 120'X 140' 0000.39A RES USE CODE 501 560 00 560 15-01-22 28-728,729,730 PT- 120'X 140' 0000.39A RES USE CODE 501 560 00 560 15-01-22 28-728,729,730 PT- 120'X 140' 0000.39A RES USE CODE 501 560 00 560 15-01-22 28-728,729,730 PT- 120'X 140' 0000.39A RES USE CODE 501 560 00 560 15-01-22 28-728,729,730 PT- 120'X 140' 0000.39A RES USE CODE 501 560 00 560 15-01-22 28-728,729,730 PT- 120'X 140' 0000.39A RES USE CODE 501 560 00 560 15-01-22 28-728,729,730 PT- 120'X 140' 0000.39A RES USE CODE 501 15-01-22 28-728,729,730 PT- 15-01-22 28-728,729,730 PT- 15-	AL ESTATE TAXES AND SP S.D. TAXES CHARGED Michael Epwar	DECEMBER TAXES	SMENTS	01/20/	INTER	PAGE NO 2	509	
A/R RED FACTOR 04.0546 OTH RED FACTOR 05.2538 OWNER'S NAME MAILING ADDRESS CLARK, ALFRED S. & ALMA RT. 3 BOX 247 CHESAPEAKE, OHIO 45619-00 PARCEL-ID 18-011-1600.000 JOHNSON, GLEN & BERIHA R.F.D. 4 BOX 300 PROCTCRVILLE, OHIO PARCEL-ID 18-011-1700.000 HARDY, BILL & VIRGINIA HARDY RI. 4, BOX 296-B PROCTORVILLE, OHIO 45669-00 PARCEL-ID 18-011-1800.000 WORKMAN, WALTER L. & BARBARA RI. 4 BOX 296E PROCTORVILLE, OHIO 45669-00 PARCEL-ID 18-012-0100.000 FRY, CAROLYN & ECWARDS, MICHAL RI. 4 BOX 296C PROCTORVILLE, OHIO 45669-00 PARCEL-ID 18-012-0100.000 MUCRKMAN, WALTER L. & BARBARA RI. 4 BOX 296C PROCTORVILLE, OHIO 45669-00 PARCEL-ID 18-012-0200.000 WORKMAN, WALTER L. & BARBARA RI. 4 BOX 296C PROCTORVILLE, OHIO 45669-00 PARCEL-ID 18-012-0200.000	LAWRENCE TAX DISTRICT 18-RUME TWP-FAIRLAND DESCRIPTION LAND IMPROVEMENTS TOTAL VALUE HOMESITE VALUE LISTED BELOW 1,970 7,680 9,650 15-01-22 28-728,729 80'X130' 0000.23A RES USE CODE 501 0000.23A RES USE CODE 501 0000.92A RES USE CODE 510 2,220 3,590 5,810 HOMESITE VALUE LISTED BELOW 2,220 3,590 5,810 HOMESITE VALUE LISTED BELOW 2,220 3,590 5,810 HOMESITE VALUE LISTED BELOW 2,220 3,590 5,810 HOMESITE VALUE LISTED BELOW 1,250 4,490 5,740 HOMESITE VALUE LISTED BELOW 1,250 4,490 5,740 E15-01-22 28-728,729,730 PT. 0000.36A RES USE CODE 501 00 1,050 00 1,050 E15-01-22 28-728,729,730 PT. 100' X 120' 0000.28A RES USE CODE 501 480 00 480 	AL ESTATE TAXES AND SP S.D. TAXES CHARGED	DECEMBER TAXES	PENALTY			REST RATE PAGE NO 2	509 DATE	
A/R RED FACTOR 04.0546 OTH RED FACTOR 05.2538 OWNER'S NAME MAILING ADDRESS CLARK, ALFRED S. & ALMA RT. 3 BOX 247 CHESAPEAKE, OHIO 45619-00 PARCEL-ID 18-011-1600.000 JOHNSON, GLEN & BERTHA R.F.D. 4 BOX 300 PROCTORVILLE, OHIO PARCEL-ID 18-011-1700.000 HARDY, BILL & VIRGINIA HARDY RT. 4, BOX 296-B PROCTORVILLE, OHIO 45669-00 PARCEL-ID 18-011-1800.000 WORKMAN, WALTER L. & BARBARA RT. 4 BOX 296E PROCTORVILLE, OHIO 45669-00 PARCEL-ID 18-012-0100.000 FRY, CAROLYN & ECWARDS, MICHAL RT. 4 BOX 296E PROCTORVILLE, OHIO 45669-00 PARCEL-ID 18-012-0100.000 FRY, CAROLYN & ECWARDS, MICHAL RT. 4 BOX 296C PROCTORVILLE, OHIO 45669-00 PARCEL-ID 18-012-0200.000 WORKMAN, WALTER L. & BARBARA RT. 4 BOX 296E PROCTORVILLE, OHIO 45669-00 PARCEL-ID 18-012-0200.000 WORKMAN, WALTER L. & BARBARA RT. 4 BOX 296E PROCTORVILLE, OHIO 45669-00 PARCEL-ID 18-012-0300.000 WORKMAN, BILL & VIRGINIA RT. 4 BOX 296D PROCTORVILLE, OHIO 45669-00 PARCEL-ID 18-012-0300.000 WORKMAN, BILL & VIRGINIA RT. 4 BOX 296D PROCTORVILLE, OHIO 45669-00 PARCEL-ID 18-012-0300.000	LAWRENCE TAX DISTRICT 18-RUME TWP-FAIRLAND DESCRIPTION LAND IMPROVEMENTS TOTAL VALUE HOMESITE VALUE LISTED BELOW 1,970 7,680 9,650 15-01-22 28-728,729 80'X130' 0000.23A RES USE CODE 501 0000.23A RES USE CODE 501 0000.92A RES USE CODE 510 2,220 3,590 5,810 HOMESITE VALUE LISTED BELOW 2,220 3,590 5,810 HOMESITE VALUE LISTED BELOW 2,220 3,590 5,810 HOMESITE VALUE LISTED BELOW 2,220 3,590 5,810 HOMESITE VALUE LISTED BELOW 1,250 4,490 5,740 HOMESITE VALUE LISTED BELOW 1,250 4,490 5,740 E15-01-22 28-728,729,730 PT. 0000.36A RES USE CODE 501 00 1,050 00 1,050 E15-01-22 28-728,729,730 PT. 100' X 120' 0000.28A RES USE CODE 501 480 00 480 	AL ESTATE TAXES AND SP S.D. TAXES CHARGED	DECEMBER TAXES	PENALTY			REST RATE PAGE NO 2	509 DATE	
A/R RED FACTOR 04.0546 OTH RED FACTOR 05.2538 OWNER'S NAME MAILING ADDRESS CLARK, ALFRED S. & ALMA RT. 3 BOX 247 CHESAPEAKE, OHIO 45619-00 PARCEL-ID 18-011-1600.000 JOHNSON, GLEN & BERTHA R.F.D. 4 BOX 300 PROCTCRVILLE, OHIO PARCEL-ID 18-011-1700.000 HARDY, BILL & VIRGINIA HARDY RI. 4, BOX 296-8 PROCTORVILLE, OHIO 45669-00 PARCEL-ID 18-011-1800.000 WORKMAN, WALTER L. & BARBARA RI. 4 BOX 296E PROCTORVILLE, OHIO 45669-00 PARCEL-ID 18-012-0100.000 FRY, CAROLYN & ECWARDS, MICHA L RT. 4 BOX 296E PROCTORVILLE, OHIO 45669-00 PARCEL-ID 18-012-0100.000 FRY, CAROLYN & ECWARDS, MICHA L RT. 4 BOX 296-C PROCTORVILLE, OHIO 45669-00 PARCEL-ID 18-012-0200.000 WCRKMAN, WALTER L. & BARBARA RT. 4 BOX 296-C PROCTORVILLE, OHIO 45669-00 PARCEL-ID 18-012-0200.000 WCRKMAN, WALTER L. & BARBARA RT. 4 BOX 296-C PROCTORVILLE, OHIO 45669-00 PARCEL-ID 18-012-0300.000 WCRKMAN, WALTER L. & BARBARA RT. 4 BOX 296-C PROCTORVILLE, OHIO 45669-00 PARCEL-ID 18-012-0300.000 WCRKMAN, WALTER L. & BARBARA RT. 4 BOX 296-C PROCTORVILLE, OHIO 45669-00 PARCEL-ID 18-012-0300.000 WCRKMAN, WALTER L. & BARBARA RT. 4 BOX 296-C PROCTORVILLE, OHIO 45669-00 PARCEL-ID 18-012-0300.000 WCRKMAN, WALTER L. & BARBARA RT. 4 BOX 296-C PROCTORVILLE, OHIO 45669-00 PARCEL-ID 18-012-0300.000	LAWRENCE TAX DISTRICT 18-RUME TWP-FAIRLAND DESCRIPTION LAND IMPROVEMENTS TOTAL VALUE HOMESITE VALUE LISTED BELOW 1,970 7,680 9,650 15-01-22 28-728,729 80'X130' 0000.23A RES USE CODE 501 0000.23A RES USE CODE 501 0000.92A RES USE CODE 510 2,220 3,590 5,810 HOMESITE VALUE LISTED BELOW 2,220 3,590 5,810 HOMESITE VALUE LISTED BELOW 2,220 3,590 5,810 HOMESITE VALUE LISTED BELOW 2,220 3,590 5,810 HOMESITE VALUE LISTED BELOW 1,250 4,490 5,740 HOMESITE VALUE LISTED BELOW 1,250 4,490 5,740 E15-01-22 28-728,729,730 PT. 0000.36A RES USE CODE 501 00 1,050 00 1,050 E15-01-22 28-728,729,730 PT. 100' X 120' 0000.28A RES USE CODE 501 480 00 480 	AL ESTATE TAXES AND SP S.D. TAXES CHARGED	DECEMBER TAXES	PENALTY			REST RATE PAGE NO 2	509 DATE	
A/R RED FACTOR 04.0546 OTH RED FACTOR 05.2538 OWNER'S NAME MAILING ADDRESS CLARK, ALFRED S. & ALMA RT. 3 BOX 247 CHESAPEAKE, OHIO 45619-00 PARCEL-ID 18-011-1600.000 JOHNSON, GLEN & BERTHA R.F.D. 4 BOX 300 PROCTCRVILLE, OHIO PARCEL-ID 18-011-1700.000 HARDY, BILL & VIRGINIA HARDY RI. 4, BOX 296-8 PROCTORVILLE, OHIO 45669-000 PARCEL-ID 18-011-1800.000 WORKMAN, WALTER L. & BARBARA RI. 4 BOX 296-8 PROCTORVILLE, OHIO 45669-000 PARCEL-ID 18-011-1800.000 FRY, CAROLYN & EDWARDS, MICHAL L RT. 4 BOX 296-C PROCTORVILLE, OHIO 45669-000 PARCEL-ID 18-012-0100.000 FRY, CAROLYN & EDWARDS, MICHAL L RT. 4 BOX 296-C PROCTORVILLE, OHIO 45669-000 PARCEL-ID 18-012-0200.000 CHARCEL-ID 18-012-0200.000 CHARCEL-ID 18-012-0300.000 CHARCEL-ID 18-012-0300.000 CHARCEL-ID 18-012-0300.000 CHARCEL-ID 18-012-0300.000 CHARCEL-ID 18-012-0400.000 CHARCEL-ID 18-012-0400.000 CHARCEL-ID 18-012-0500.000 CHARCEL-ID 18-012-0500.000	LAWRENCE TAX DISTRICT 18-RUME TWP-FAIRLAND DESCRIPTION LAND IMPROVEMENTS TOTAL VALUE HOMESITE VALUE LISTED BELOW 1,970 7,680 9,650 15-01-22 28-728,729 80'X130' 0000.23A RES USE CODE 501 0000.23A RES USE CODE 501 0000.92A RES USE CODE 510 2,220 3,590 5,810 HOMESITE VALUE LISTED BELOW 2,220 3,590 5,810 HOMESITE VALUE LISTED BELOW 2,220 3,590 5,810 HOMESITE VALUE LISTED BELOW 2,220 3,590 5,810 HOMESITE VALUE LISTED BELOW 1,250 4,490 5,740 HOMESITE VALUE LISTED BELOW 1,250 4,490 5,740 E15-01-22 28-728,729,730 PT. 0000.36A RES USE CODE 501 00 1,050 00 1,050 E15-01-22 28-728,729,730 PT. 100' X 120' 0000.28A RES USE CODE 501 480 00 480 	AL ESTATE TAXES AND SP S.D. TAXES CHARGED Michael EDwar	DECEMBER TAXES	PENALTY			REST RATE PAGE NO 2	509 DATE	

TAX RATE 37:10 A/R RED FACTOR 04.0546 OTH RED FACTOR 05.2538	LAWRENCE TAX DISTRICT	00011	LIST AND DUPLICATE OF TY REAL ESTATE TAXES AND S.D.	F REAL AND PUBLIC S AND SPECIAL ASS	ESSMENTS	INTERES	AX YEAR 1988 ST RATE PAGE NO 2510	
OWNER'S NAME MAILING ADDRESS	LAND	DESCRIPTION IMPROVEMENTS TOTAL VAL	TAXES CHARG	ED DECEMBER TAXES	PENALTY JUN	NE DENALTY	TOTAL C.D. LINQUENT DATE	MEMO
	HOMESITE	ALUE LISTED BELOW					NOCENT DATE	
AVIS, GARY R. & KAREN S.	15-1-22/28	PT. 728, 729, 730						
RT. 4 PROCTORVILLE, OHIO 45669 ARCEL-ID 18-012-0600.001	0.57ACS.	RES USE CODE	and the second of the					
ARCEL-10 18-012-0600.001	1,850	18,060 19,	,910					
IARS, HERBERT H. & LOLA LOUI	IS15-1-22/28 •47ACS•	PT. 728, 729, 730	c					
RT. 4 MAYNARD DRIVE PROCTCRVILLE, OHIO 45669		RES USE CODE						
ARCEL-ID 18-012-0600.002		19,190 20,						
AVIS, GARY R. & KAREN S. RT 4 BOX 304A MAYNARD LN	15-01-22 28 29 ACS 103		0.			•••••	••••••	
PROCTORVILLE, OHIO 45669 ARCEL-ID 18-012-0600.003		RES USE CODE	A DESCRIPTION OF THE PARTY OF T					
	120							
EWIS, HERBERT & BETTY L. RT. 4 BOX 316 BEULAH LANE	15-01-22 28 7ACS	8 728 729 730 PT 0.	.8					
PROCTORVILLE, OHIO 45669 ARCEL-ID 18-012-0600.004	1,930	RES USE CODE 13,770 15,						
ALLICOAT, DURWARD L. & CORREL RT. 4 BOX 314	EN 15-01-22 28 37ACS	8 728,729, 730 PT 0 RES USE CODE	The state of the s					
PROCTORVILLE, OHIO 45669 ARCEL-ID 18-012-0600.005	120		120					
AUL, MARY ET-AL	15-01-22 2	8-728 729 730 PT						
RT. 4 BOX 318 PROCTORVILLE, OHIO 45669	LESS 0.42A		501					
ARCEL-ID 18-012-0601.000	690	00	690					
AUL, MARY ET-AL		8 728 729 730 PT		••••••				
RT. 4 BOX 318 PROCTORVILLE, OH. 45669 ARCEL-1D 18-012-0602.000	LESS .31 A 0000.17A		501					
	890		890					
AMLIN, FREDA M.	15-01-22 28	8-728 729 730 PT	Contraction of the second second	•••••				
726 JEFFERSON AVE. HUNTINGTON, W. VA. 25704 PARCEL-ID 18-012-0603.000	0000.11A 280		501 280					
HAMLIN, ERECA M.	15-01-22 2	8-728 729 730 PT						
HAMLIN, FREDA M. 726 JEFFERSON AVE. HUNTINGTON, W. VA. 25704	0000.42A	RES USE CODE	A MARY MANAGEMENT AND					
PARCEL-ID 18-012-0604.000		00 1,	,050					
	1000			1000				
3								
		CENERAL TAX	LIST AND DUPLICA	PEAL AND PUBLIC	THE ITY PROPER		AX YEAR 1988	
A/R RED FACTOR 04.0546 OTH RED FACTOR 05.2538	LAWRENCE TAX DISTRICT	GENERAL TAX L COUNT 18-ROME TWP-FAIRL	TY REAL ESTATE TAXE	S AND SPECIAL ASS	ESSMENTS	INTERES	ST RATE PAGE NO 2511	
OWNER'S NAME MAILING ADDRESS	LAND	DESCRIPTION IMPROVEMENTS TOTAL VA	TAXES CHARG	GED DECEMBER TAXES	PENALTY JUI	NE PENALTY DEL	TOTAL C.D. LINQUENT DATE	MEMO
HAMLIN, FREDA M.	15-01-22 2	8-728 729 730 PT				•••••		
726 JEFFERSON AVE. HUNTINGTON, W. VA. 25704	0000.31A	RES USE CODE		and the second				
PARCEL-ID 18-012-0605.000	770		770					
KAUL, MARK DOUGLAS	15-01-22 2 0000.28A	8-728 729 730 PT RES USE CODE	and the second sec					
PROCTORVILLE, DH. 45669-00 PARCEL-ID 18-012-0606.000	0000		00					

INGER, JANICE I. & ANNETTE L. LOCKHART	15-01-22 28-7 0000.28A	28 729 730 PT RES USE COD	E 501		-2 (CR) 1					
RT. 1 BOX 623 PROCTORVILLE, OHIO 45669		00	890							
ARCEL-ID 18-012-0606.000						100		as a constant		
05-31-88 TRNSF FROM 18-012-060	6.000 KAUL	MARK DOUGLAS		10.5						
				R+ 3 Box 693 Pro	CtcRVIII, C	140 450	169			
AUL, MARK DOUGLAS RT. 4 BOX 318	15-01-22 28-7 0000.28A	28 729 730 PT RES USE COD	E 501	AL	1 1/2			1.00		
	0		890	CALAWAY + EV	ELYN NAJ	OIER				
PROCTORVILLE, DH. 45669-000 PARCEL-ID 18-012-0607.000				1 and the second						
	15-01-20 MAY	APD SUBDIVISI	0N		•••••					
ADKINS, DELBERT W. & DORIS RT. 4 BOX 302	LUII			STATISTICS STATIST	1000		and the second second			
PROCTORVILLE, OHIO 45669	A00.0000	RES USE COD	E 501	and the second second second						
PARCEL-ID 18-012-0608.000	1,400	00	1,400				1			
CLARK, BILLY L. & CONNIE L.	15-01-28 MAY	ARD SUBDIVISI	ON		1.11.11.11.11		N 1/17- 1			
CLARK DILLI LI I COMMINI	LOT 2	RES USE COD				and the second second	Contractor -	Land and the second second		
CIO CITYFED MORTGAGE COMPANY	0000.00A	RES USE COD	2 510			1214	State of the second			
ATTM TAX DEPARTMENT 30 WARDER STREET	00	00	00		1. 1. 1. 1. 1. 1. 1.			ALL SO STAT		
SPRINGEIELD, OHIO 45501				California and a second	Marca Salar	1000000	1000	See State		
PARCEL-10 18-012-0609.000	March States			NASS TO STREET	Sector Providence Pro-	NUMBER OF	Story of States			
08-17-88 TRNSF TO 18-012-06	9.000 CLAR	K, CONNIE L		S. C.S. A. S. S. S. S.		- and				
CLARK, CONNIE L		NARD SUBDIVISI	CN				W.D.			
022 C/O TRANSAMERICA	LOT 2 0000.00A	RES USE COD	E 510			-		A DE LE CALLER OF THE OWNER	11	
DEAL ESTATE TAX SERVICE		10 700	21.840	Christopher A. A	NORAC	FRAN	Klin		11	
6600 BUSCH BLVD, SUITE 221	2,140	19,100		chastophet htt						
COLUMBUS. OHIO 43229 PARCEL-ID 18-012-0609.000				and the second se		CLUB SAND			11	
08-17-88 TRNSF FROM 18-012-06	09.000 CLAR	K, BILLY L. &	CONNIE	1						
MAYNARD, CLIFFORD ROUTE 4 BOX 319	15-1-28 MAY OT 3 LESS N1	NARD SUBDIVIS	ION L	Shiriy M. + Opal J.	Adicius					
	No. 1				0000		177 - 2 - 2 - C - C - C - C - C - C - C - C	THE REAL PROPERTY OF		
	The state of the second second			E. S.		1.3	A State of the second second			
	A REAL AND A								11	

OTH RED FACTOR 05.2538	TAX DISTRICT	18-ROME TWP-FAIR	LAND	EAL ESTATE TAXES AND SP			01/20/	/89	PAGE NO		
OWNER'S NAME MAILING ADDRESS	the second se	DESCRIPTION APROVEMENTS TOTAL V	VALUE	TAXES CHARGED	DECEMBER TAXES	PENALTY	JUNE TAXES				мемо
ROCTORVILLE, OHIO 45669 RCEL-ID 18-012-0610.000	1,000	RES USE CODE									
ARK, BILLY L. & CONNIE L. 083	15-1-28 MAYNA T 3 N1/2 ONLY	ARD SUBDIVISION									
/O TRANSAMERICA EAL ESTATE TAX SERVICE 600 BUSCH BLVD, SUITE 221 OLUMBUS. OHIO 43229	00	RES USE CODE	500 00	a state of the second stat							
RCEL-ID 18-012-0610.001 -17-88 TRNSF TO 18-012-061	10.001 CLAR	K. CONNIE L									
ARK, CONNIE L	15-1-28 MAYNA	ARD SUBDIVISION	LO								
/O STANDARD FED. SAV.&LO.ASC EAL ESTATE TAX DEPT OI LAKEFOREST BLVD.	T 3 N1/2 ONLY C 250	RES USE CODE					TWD.				
AITHERSBURG, MD. 20877 RCEL-ID 18-012-0610.001				Christopher A.	t NOTA C	-tran	rlini				
-17-88 TRNSF FROM 18-012-061 YNARD, CLIFFORD		K, BILLY L. & CO NARD SUBDIVISION									
ROCTORVILLE, OHIO 45669 RCEL-ID 18-012-0611.000	LOT 4 0000.00A 1,720	RES USE CODE		Enviriey M. + Opal J.	Adkins						
T. 4 BOX 303A ROCTORVILLE, OHIO 45669	LOT 5	NARD SUBDIVISION RES USE CODE							•••••		
RCEL-ID 18-012-0612.000	HOMESITE VAL	19,690 21 LUE LISTED BELOW 19,690 21									
ITH, CHARLES & ELSIE T. 4 BOX 303A ROCTORVILLE, OHIO 45669 RCEL-ID 18-012-0613.000	LOT 6	NARD SUBDIVISION RES USE CODE 00 1									
YNARD, CLIFFORD T 4 BOX 319 ROCTORVILLE, OHIO 45669 RCEL-1D 18-012-0614.000	15-01-28 MAYN LOT 7 0000.00A	NARD SUBDIVISION RES USE CODE	500	George L. + Linda L. Co michael R. Whirma	1)ins_		•••••		•••••	•••••	
XCEL-10 18-012-0814.000	1,720	00 1	1,720	menuer							
YYNARD, CLIFFORD IT 4 BOX 319 ROCTORVILLE, OHIO 45669 RCEL-ID 18-012-0615.000	15-01-28 MAYN LOT 8 0000.00A 1,720	NARD SUBDIVISION RESUSE CODE 00 1		DAVID A & DONNA Adk MAJAONE DE Prochoruil 10, Bhix	tive. Til	Trothy	R. + Ar	INE. U	EEKI9-	-	
				Proctoruil 19, Ohix							
				•						۲	
TAX RATE AIR RED FACTOR 04.0546 OTH RED FACTOR 05.2538	LAWRENCE TAX DISTRICT	GENERAL TAX COUN 18-ROME TWP-FAIF	INTY RE	EAL ESTATE TAXES AND SP	AND PUBLIC U PECIAL ASSES		01/20/	/89	TAX YEAR FEREST RATE PAGE NO	2513	
OWNER'S NAME MAILING ADDRESS	LAND IM	DESCRIPTION MPROVEMENTS TOTAL	VALUE	TAXES CHARGED	DECEMBER TAXES	PENALTY	JUNE TAXES	PENALTY	TOTAL DELINQUENT	C.D. DATE	мемо
AYNARD, CLIFFORD RT. 4 BOX 319 PROCTORVILLE, OHIO 45669 ARCEL-ID 18-012-0616.000	15-01-28 MAYN LOT 9 0000.00A 1,720	YNARD SUBDIVISION RES USE CODE 00 J		DAJID A. & DONNA,	NJKINS	P. Time	othy Ray	AnnE.	Weekley	wo	
				1 Daniel Ponter	Home						

ARCEL-ID 18-012-0617.000				
1-05-88 TRNSF FROM 18-012-06				
		• • • • • • • • • • • • • • • • • • • •	•••••••••••••••••••••••••••••••••••••••	
LULLED CLIFFORD	115-01-28 MAYNAKU SUBULVI SLUN			
RT 4 BOX 319	LOT 10 0000.00A RES USE CODE 500			
PROCTORVILLE, DHIO 45669	0000.00A RES USE CODE SOU			
ARCEL-ID 18-012-0617.000	00 00 00			
19-012-06	17.000 STAPLETON, CHARLES L AND			
1-05-88 TRNSF TU 18-012-00	TILOUG STRIELION COMPLETE			
AYNARD, CLIFFORD	15-01-28 MAYNARD SUBDIVISION			
	107.11			
PROCTORVILLE, OHIO 45669	0000.00A RES USE CODE 500			
ARCEL-ID 18-012-0618.000				
	1,720 00 1,720			
				•••••
	15-01-28 MAYNARD SUBDIVISION	and the state of the		
AYNARD, CLIFFORD RT 4 BOX 319	1 OT 12			
RT 4 BOX 319 PROCTORVILLE, OHIO 45669	0000.00A RES USE CODE 500			
PROCIORVILLE, UNIC 49889 PARCEL-ID 18-012-0619.000				11
AKCEL-10 18-012-0019.000	1,720 00 1,720			
	15-01-28 MAYNARD SUBDIVISION			
AVNARD, CLIEFORD	13-01-28 HATHARD SOUDTTEET			
	LOT 13 0000.00A RES USE CODE 500			
PROCIORVILLE, OHIO 45669	0000.00A RES OSE CODE SOO			
ARCEL-ID 18-012-0620.000	1,720 00 1,720			
	1,720 00 0.			
	15-01-28 MAYNARD SUBDIVISION			
	15-01-28 MAYNARD SUBDIVISION			
MAYNARD, CLIFFORD RT 4 BOX 319	107.16			
PROCTORVILLE. OHIO 45669	0000.00A RES USE CODE 500			
PARCEL-ID 18-012-0621.000	1 720			
ANGLE ID TO OT	1,720 00 1,720			
	15-01-28 MAYNARD SUBDIVISION			
MAYNARD, CLIFFORD	15-01-20 HATNARD SOUDTITIE			
	LOT 15 0000.00A RES USE CODE 500			
PROCTORVILLE, OHIO 45669				
PARCEL-ID 18-012-0622.000	1,720 00 1,720			
MAYNARD, CLIFFORD	15-01-28 MAYNARD SUBDIVISION			
RT 4 BOX 319	LOT 16			
hi 4 bon ses				
			A CALL THE AND PARTY AND A CALL OF A	
		New york and the second se		

OWNER'S NAME	Section 2.	DESCRIPTION	RLAND		DEOEUDEE	-	01/20/	89	PAGE NO 2	514	
MAILING ADDRESS	LAND	MPROVEMENTS TOTAL	VALUE	TAXES CHARGED	DECEMBER TAXES	PENALTY	JUNE TAXES	PENALTY	TOTAL	C.D. DATE	мемо
OCTORVILLE, OHIO 45669	0000.00A	RES USE CODE	500	0							
CEL-ID 18-012-0623.000	1,720	00	1,720								
EN, BERNARD & LAMINA M.											
9 HONEYSUCKLE LN.	15-01-22 28- 0000.51A	RES USE CODE	501								
CEL-ID 18-012-0624.000	1,690	00	1,690								
LIN, FREDA M.	15-01-22 28-	-728 729 730 PT									
6 JEFFERSON AVE. NTINGTON, W. VA. 25704	0000.34A	RES USE CODE	501	1.50	17						
CEL-ID 18-012-0625.000	1,330	00	1,330								
NSCN, GREGORY LEIGH &	15-01-22 28-	728 729 730 PT	•••••	Ptt 14 Box Sara H		••••••					
• 4 BOX 303H	0000.24A	RES USE CODE			Tohach.	pt.cl.					
OCTORVILLE, OH. 45669-000 CEL-ID 18-012-0626.000	1,050	22,010 2	3,060	Unegory Leigh	Jonnson						
BY, VICTOR & BETTY	15-1-22 & 28	728, 729, 730	PT	•••••	•••••	•••••	•••••••	•••••	•••••		
• 4, BOX 304-B OCTORVILLE, OHIO 45669	0.64ACS.	RES USE CODE									
CEL-ID 18-012-0627.000	890	00	890								
HANAN, WALTER & NAOMI O. BOX 555	15-1-22 & 28 0.04ACS.	3 728, 729, 730									
OCTORVILLE, OHIO 45669 CEL-ID 18-012-0628.000	100	RES USE CODE							100		
	120	00	120	RTY BOXA1-B							
KMAN, RUTH F. 1 BOX 145	15-01-22 28- 0000.59A	-728,729,730 RES USE CODE	511	Bid Brock	•••••		••••••	••••••			
OCTORVILLE, OHIO 45669 CEL-ID 18-012-0700.000	1,890	8.480 1	0.370	CARL& VADADOO	K-				1.1		
S, FRED E. & VIRGINIA . 3 BOX 350		-728,729,730 PT. RES USE CODE		AFF	FT PROLEIM	ŧ	wD/				
OCTORVILLE, OHIO CEL-ID 18-012-0800.000	1,290	00	1,290	FREDE, BIAS	DEANNA	J.WORR	e])	1.3			
SER, STEWART CEL-ID 18-012-0900.000	183 DUPLICA										
		RES USE CODE		a los de la compañía							
	530	00	530			11					
MBERS, EARBARA	-00-00 SW			••••••	•••••	••••••	••••	WD	•••••	•••••	
. 3, BOX 368 DCTCRVILLE, OHIO 45669	0000.34A	RES USE CODE	510	Thomas JACKSON .	BArbar	a choi	nbers Jui	ENER			
CEL-ID 18-012-0901.000	1,330	11,410	2,140								
				10-11-511-51-51-5	17 No 10				-		
						- 11					
-			-				-			-	
				-							
TAX RATE		GENERAL TA	X LIST		ND PUBLIC		ROPERTY		TAX YEAR 1	988	
A/R RED FACTOR 04.0546 OTH RED FACTOR 05.2538	LAWRENCE TAX DISTRICT	18-ROME TWP-FAI	INTY RE	AL ESTATE TAXES AND SP S.D.	PECIAL ASSE	SSMENTS	01/20/		PAGE NO 2	515	
OWNER'S NAME	Charles Sales	DESCRIPTION	992. ZV	TAXES CHARGED	DECEMBER	PENALTY	JUNE TAXES	PENALTY		C.D. DATE	MEMO
MAILING ADDRESS	LAND	IMPROVEMENTS TOTA	LVALUE		TAALS		INALS				1.31
OMAS, HERBERT M.	15-1-22 & 2	8 PT 728, 729, 7 ESS 0.89A. BAL	30			2					
041 GROSMERE OLUMBUS, OHIO 43224	ON BEULAH L BACS .	RES USE CODE	511	Clarence Ward	erum -	a					
N LAND CONTRACT TO THOMAS RCEL-ID 18-012-0902.000	530	00	530	Crance rese							
					and the second se	COLUMN AND A					

UHN, WILLARD & LINDA	15-1-22 728, 729, 730 136' ON BEULAH LN. 1624.5' LESS 0.31A	
P.O. BOX 96 PROCTORVILLE, OHIO 45669 ARCEL-ID 18-012-0904.000	BAL.0.99AC RES USE CODE 501	
ARCEL-10 to VIL TIT	2,900 00 2,900	
UHN, MARTIN & SHARON	15-1-22 PT 728, 729, 730 0.31A	
P.O. BOX 955 PROCTORVILLE, OHIO 45669	CS. RES USE CODE 501	
ARCEL-ID 18-012-0904.001	1,170 00 1,170	
CUHN, WILLARD & LINDA	UNION ROME SUB SEWER ASSESSMEN	
P.C. BOX 96 PROCTORVILLE, OHIO 45669	T RES USE CODE 500	
PROCIORVILLE, 0410 45005 PARCEL-ID 18-012-0904.222	00 00 00	
	······································	
RAMMER, DAVID & SUE C. RT. 4 BOX 297-B	15-1-22/28 PT ON BEULAH LN. LE SS 1.05A. BAL=0.17ACS. RES USE CODE 501	
PROCTORVILLE, OHIO 45669 PARCEL-ID 18-012-0905.000		
DYE, RUBY ROUTE 3 BOX 593	15-1-22/28 PT. ON BEULAH LN. 0 .27ACS.	
PROCICRVILLE, OHIO 45669 PARCEL-ID 18-012-0905.001	15-1-22/28 PT. ON BEULAH LN. 0 27ACS. RES USE CODE 501 1,050 00 1,050 Caey Lewis + Mary Catherine Crant Marjoriz E. Callicoat	
	10 August Mill Duneth Will Co. Mh	
THOMAS, HERBERT M. 3041 GROSMERE	15-1-22/28 PT ON BEULAH LANE, P.O. BOY OII Proctowell, Dr. 0.04ACS. RES USE CODE 501 160 00 160 Claroxel Woodrum	
3041 GRUSMERE COLUMBUS, OHIO 43224 PARCEL-ID 18-012-0905.002	160 00 160 Claroxee Wadrum	
JAMES RICKEY D & BETTY J P.O. BOX 37 PROCTORVILLE, OHIO 45669	15-01-22 28-728 729 730 136 FT ON BEULAH LN PT 1624-5PT 0000-21A COM USE CODE 429	
PARCEL-ID 18-012-0906.000	1,470 4,630 6,100	

OWNER'S NAME MAILING ADDRESS	LAND IN	DESCRIPTION IPROVEMENTS TOTAL		TAXES CHARGED	DECEMBER	PENALTY	JUNE	TOTAL		and the second second second
	CAND IN	IPROVEMENTS TOTAL	VALUE		TAXES	PENALIT	TAXES	DELINQUENT	C.D. DATE	MEMO
JAMES RICKEY D & BETTY J	15-01-22 728	729 730 136' 0		•••••						
P. O. BOX 37 PROCTORVILLE, OHIO 45669	BEULAH LN X 0000.03A	1624.5' PT RES USE CODE	501							
PARCEL-ID 18-012-0907.000	200	00	200			10000	CALL COLOR			
RT 3 BOX 606	0000.31A	728 729 730 PT RES USE CODE	599			- 7980				
PROCTORVILLE, OH. 45669-000 PARCEL-ID 18-012-0908.000	1,290	00	1,290			1.174				
JAMES, RICKEY D. AND BETTY J.	15-01-22 28-	728 729 730 136								
P. C. BOX 37 PROCTORVILLE, OH. 45669	ON BEULAH L	N X1624.5 PART RES USE CODE								
ARCEL-ID 18-012-0909.000	610		6,900							
THOMAS, WILLIAM M. AND SADIE E	15-1-22 & 28 0.22ACS.	PT 728, 729, 7	30							
PO BOX 766 PROCTORVILLE, OHIG 45669		RES USE CODE		- 1 ( IL - 00 - 1	1	AFF				Ct.
SEE 1982 DUPLICATE PARCEL-ID 18-012-0910.000	770	00	770	William M. J.	homas		WEndel	4 Thomas	as -	
THOMAS, WILLIAM M. & SADIE E.		PT. 728, 729,	730	••••••	••••••	•••••••	•••••	•••••••		
PO BOX 766 PROCTORVILLE, OHIO 45669	0.04ACS.	RES USE CODE	501	land						
SEE '82 & '83 DUPLICATES PARCEL-ID 18-012-0911.000	120	00	120	- Vance -	1100		- Var	ne-	Glok	4 Show
THOMAS, WILLIAM M. & SADIE E.	15-1-22 £ 28	PT 728. 729. 7	30	•••••	••••••				Jud	4 Shome
PO BOX 766 PROCTORVILLE, OHIO 45669	0.18ACS.	RES USE CODE		1						
SEE '82 & '83 DUPLICATES PARCEL-ID 18-012-0912.000	610	00	610	- Same -			-1/10	ne-		- Same-
							- QWI	n l		Onne
RT. 4 BOX 297-B	15-1-22 & 28 0.54ACS.	PT 728, 729, 7		No.						
PROCTORVILLE, OHIO 45669 SEE '82 & '83 DUPLICATES		RES USE CODE								
PARCEL-ID 18-012-0913.000	HOMESITE VA	LUE LISTED BELO								
RT. 4 BCX 296E	0000.13A	RES USE CODE								
PROCTORVILLE, OHIO 45669-000 PARCEL-ID 18-012-1000.000	360	8,390 LUE LISTED BELO	8,750							
	360		8,750							
LUSHER, CONALD L. & WANDA J. RT. 4 BOX 296D	15-01-22 28-	729 80'X140' RES USE CODE								
PROCTORVILLE, OHIO 45669 PARCEL-ID 18-012-1100.000	1000		7,740							
		LUE LISTED BELO		Mar 12 State				State and		
									11	
									111	
					1000				9	
				•			AREATY	TAVATAD 1		
TAX RATE A/R RED FACTOR 04.0546	LAWRENCE	COU	INTY RE	AND DUPLICA OF REAL			01/20/89	TAX YEAR 19 TEREST RATE PAGE NO 25		
OTH RED FACTOR 05.2538	TAX DISTRICT	18-ROME TWP-FAI	RLAND		DECEMBER	DENUE			C.D.	мемо
OWNER'S NAME MAILING ADDRESS	LAND	MPROVEMENTS TOTAL	VALUE	TAXES CHARGED	TAXES	PENALTY	JUNE TAXES PENALT		DATE	MENO
	810	6,930	7,740	/						
BUCHANAN, WALTER & NAOMI		-728,729,730 PT.		••••••		••••••	••••••	••••••		
P. C. BOX 555 PROCTORVILLE, OHIC 45669	0000.26A	RES USE CODE	511	-				10000		
TRANSFERRED 1981 PARCEL-ID 18-012-1200.000		11,410 1								
CALLICOAT, DURWARD L.	15-01-22 28	-728 PT.		••••••	•••••••					
RT. 4 BOX 314 PROCTORVILLE, OHIO 45669		RES USE CODE						1.1.1		
PARCEL-ID 18-012-1300.000	2.460	16,090 1	18,550					Conception of the local division of the loca		

	HOMESITE VALUE LISTED BELOW					
	2,460 16,090 18,550					
AVALADO CLIEEDOD	15-01-22 728 729 730 LESS 4A					A REAL PROPERTY AND INCOME.
RT. 4 BOX 319	0000.50A RES USE CODE 511					
OPOCTORVILLE, OHIO				1. 1		
ARCEL-ID 18-012-1400.000	1.650 00 1,650					
ARCEL-10 18-012-1400.000	11050			and the second s		
						•
DKINS, DELBERT W & DORIS G.	00-00 PT LOTS 728 729 730					and a second sec
DKINS, DELBERT W & DURIS G.	0000.50A RES USE CODE 511					
RT. 4 BOX 302	0000.50A RES USE CODE STA					
PROCTORVILLE, OHIO 45669	17 2/0 10 71/		Contraction of the second s	CONTRACTOR OF STREET, ST		COLUMN STATES
ARCEL-ID 18-012-1401.000	1,650 17,060 18,710					
	HOMESITE VALUE LISTED BELOW					
	1,650 17,060 18,710	1				
					And the second se	
ALL HEDMAN I & MARY	15-01-22 28-128,129,130 130 0					
ACC 1004 310	NRELLAH LANE X 1633					
RI. 4 BUX 510	0005.85A AGR USE CODE 10					
PROCTORVILLE, 0HI0 43039-000 ARCEL-ID 18-012-1500.000						
ARCEL-10 18-012-1900.000	3,620 15,240 18,860					Version and
	HOMESITE VALUE LISTED BELOW					
	3,620 15,240 18,860			A state of the state of the		
						•
	15-01-22 28-728,729,730 156' 3			A RESERVANCE OF		
SUPPORT COOPOTHY	15-01-22 28-728,729,730 198- 5					
DT 4 BOX 331	NBEULAH LANE X 1634.2'					
PROCTORVILLE, OHIO 45669	0005.51A AGR USE CODE 10					
ARCEL-ID 18-012-1600.000	5 00					
ARCEL ID TO OIL STOR	3,500 1,580 5,08					
						•
ALE DEBRA T	-00-00 80 CN DAVIS ST X 115			1		
	TR 6					A COMPANY AND A THE
PROCTORVILLE OHIO 45669	0000.21A RES USE CODE 51	1				
PROCTORVILLE ONIO 4900						
PARCEL-ID 18-012-1701.000	00 00 00	)				A CONTRACTOR OF THE
	1.000 USA FARMERS HOME ADMIN					
12-04-88 TRNSF TU 18-012-110	1.000 000 1000					
				/		1 1 1 1 1 1 1 1 1 1 1 1 1 1 1 1 1 1 1
	-00-00 80 ON DAVIS ST X 115	PHI BAY SOA H	octoRUINE LA	00		A DESCRIPTION OF THE OWNER OF THE
USA FARMERS HOME ADMIN	-00-00 00 00 00 000	rei nor	, , , , , , , , , , , , , , , , , , , ,			
WASHINGTON D.C.	TR 6 0000.21A RES USE CODE 51					
PARCEL-ID 18-012-1701.000	0000.21A RES OSE CODE				11	
Allocal and	1.010 9.410 10,42	2		Otel.		and the second se
				pre-		12537912104
	HOMESITE VALUE LISTED BELOW	CliFton A & ShERR	is A. Steular	H		
	1,010 9,410 10,42	CITTON A + SICK	c n c c c			
12-04-88 TRNSF FROM 18-012-170	1.000 HALE DEBRA T					
	WITCH DOME SUR SEWER ASSESSMEN					And a state of the
	UNION ROME SUB SEWER ASSESSMEN					1 1 1 1 1 B
HALE, DEBRA						
	and the second					
	and the second of the second se					
5						

-	
TAX RATE 37.10	
A/R RED FACTOR	04
OTH RED FACTOR	05

.

-

OWNER'S NAME MAILING ADDRESS	DESCRIPTION LAND IMPROVEMENTS	the second s	TAXES CHARGED	DECEMBER TAXES PE	NALTY JUNE TAXES	PENALTY TOTAL		MEMO
						DELINGO	ENT DATE	ILMO
T 4 BOX 341 ROCTORVILLE, OHIO 45669	RES U	SE CODE 500		No. Contraction	C. To Long Star			
RCEL-ID 18-012-1701.222	00 00	00						
VIS, RICHARD M. T. 4 BOX 339	-00-00 80 ON DAVIS	ST X 115					•••••••	
ROCTORVILLE, OHIO 45669 RCEL-ID 18-012-1702.000		SE CODE 510		2001		A COMPANY		
	1,010 10,640 HOMESITE VALUE LIST	ED BELOW						
	1,010 10,640	11,650						
ANLEY, DANNY D. & KAREN T. 4 P. O. BOX 343	-00-00	TR 2						
RCEL-ID 18-012-1703.000		SE CODE 511		2000				
	1,010 100	1,110						
GER, VIOLET FERN &PHILLIP R.	-00-00 TR 3		••••••	•••••••••••	•••••	••••••••••••••••••	••••	
20 27TH ST. UNTINGTON, W. VA.		SE CODE 511						
RCEL-ID 18-012-1704.000	1,010 8,980							
TASICH, CHARLES M. & PATRICI	-00-00 80 FT ON DA	VIS ST X11		•••••••	• • • • • • • • • • • • • • • • • • • •	•••••••	••••	
T. 4 BOX 340 DAVIS ST. ROCTORVILLE, OHIO 45669-000		SE CODE 511						
RCEL-ID 18-012-1705.000	1,010 7,550							
	HOMESITE VALUE LIST 1,010 7,550							
ANLEY, DANNY D. & KAREN L.	15-01-22 28-728,729,	730 TRACT		•••••••••	•••••	•••••••	••••	
T. 4 BOX 343 ROCTORVILLE, OHIO	1 0000.69A RES U	SE CODE 511						
RCEL-ID 18-012-1800.000	2,140 15,660							
	HOMESITE VALUE LIST 2,140 15,660							
	15-1-22 & 28 728,729	,730 LESS	••••••	•••••••••	•••••	•••••••	•••••	
ROCTCRVILLE, OHIO 45669	2.31A. BAL=2.33ACS. RES U	SE CODE 511						
RCEL-ID 18-013-0100.000	2,660 8,640							
		11,300						
LLICCAT, MARJORIE E.	15-1-22 & 28 PT 728,							
ROCTORVILLE, OHIO 45669	21ACS. RES U	ISE CODE 501						
RCEL-ID 18-013-0100.001	850 00	850						
	-00-00 28-728,729	730 1351 0		•••••••				
CKINS, PATRICIA 5683 BURNS RD.	BEULAH LANE X 1637	.5						
NORTH OLMSTED, OHIO 44070 ARCEL-ID 18-013-0101.000	0000.21A RES (	JUL CODE JUL						
		10.00						
AN ANALY IN THE REAL OF								
			a she was					
C.A.						100000	-	
			-					
TAX RATE 3		IERAL TAX LIST AND I	DUPLICA OF REAL	AND PUBLIC UTI	LITY PROPERTY	TAX YE	AR 1988	
A/R RED FACTOR 04.0546 OTH RED FACTOR 05.2538	LAWRENCE TAX DISTRICT 18-ROME	TWP-FAIRLAND S.D	STATE TAXES AND S	FEGIAL ASSESS	01/2		NO 2519	
OWNER'S NAME MAILING ADDRESS			TAXES CHARGED	DECEMBER TAXES PE	NALTY JUNE TAXES		C.D. ENT DATE N	IEMO
MAILING ADDRESS	LAND IMPROVEMENTS	S TOTAL VALUE						
	1,010 0	0 1,010			The service			
	15-01-22 28 - 728 7			••••••		••••••	••••	
RT. 4 BOX 438	D BEULAH LN X 1637 0000.21A RES	.5 PT						
PROCTORVILLE, OHIO PARCEL-ID 18-013-0102.000		0 1,010						

PROCTORVILLE, UHIU	0000.214	NES OSE COL		2					
ARCEL-ID 18-013-0103.000	1,010	00	1,010						
ANIELSCN, JAMES P. & SHARON J	15-01-22 28-	728.729.730 P	ON		1.5.77.21	1212			
ANIELSUN, JAMES P. & SHARON J	BEULAH LANE	PT			1200				
B41 EAST B ST. IRON MOUNTAIN, MICH 00498-000	0000.21A	RES USE COL	DE 501						
ARCEL-ID 18-013-0104.000									
ARCEL-ID IS SIS SISTERS	1,010	00	1,010						
				and the second se					
					••••••		CONTRACTOR OF T		
AWRENCE, GEORGE A. &	15-01-22 28-	728,729,730 P	UN	I STATE IN COLOR					
ATHERYN S.	BEULAH LANE	PI OFF USE CO	501						
4674 NORTH RIVER RD.	0000.21A	RES USE CUI	JE JUI						
AWRENCE, GEORGE A. & ATHERYN S. 4674 NORTH RIVER RD. SPRINGFIELD, OHIO 45502 ARCEL-ID 18-013-0105.000	1 010	00	1.010		1	1			
ARCEL-ID 18-013-0105.000	1,010				A Sector A				
					• • • • • • • • • • • • •	•••••			
ILCOX, CHARLES E. & ELEANOR F	15-01-22 PT	728-729-730 P	T ON				1000		
PT. 3 BOX 499	BEULAH LN								
PROCTORVILLE, OHIO	0000.21A	RES USE CO	DE 511						
ARCEL-ID 18-013-0106.000		17 000	10 000						
	1,010	17,890	10,900			12200			
URGESS, RICHARD L. & MARGIE L	15-01-22 28-	728 729 730 1	35' 0						
URGESS, RICHARD L. & MARGIE L	NBEULAH LANE	PT							
RT. 4, BOX 443 PROCTORVILLE, OHIO 45669-000	0000.21A	RES USE CO	DE 501						
ARCEL-ID 18-013-0107.000				the second second second					
ARCEL-ID IS-OIS OIGHOUS	1,010	00	1,010						
		720-720-730 1	35 0						
CDANIEL, BENJAMIN J. AND MARC	NBEULAH LA X	1637.5 PT						11	
RET R.	NBEULAH LA A	RES USE CO	DE 501			No.			
6199 DIVISION RD.	and the second se			N WHITE SUITE					
HUNGTINGTON, W.VA. 25705	1.010	00	1,010	1 million of the last of the					
ARCEL-ID 18-013-0108.000									
				••••••••••••••••••••••••			Martin Manager (Con		
CDANIEL, BENJAMIN J. AND MAR	315-01-22 28-	728 729 730 1	33. 0						
RFT R.	NBEULAH LA X	RES USE CO	DE 501	1 1 1 1 1 1 1 1 1 1 1 1 1 1 1 1 1 1 1					
6199 DIVISION RD.									
HUNGTINGTON, W. VA. 25705	1 010	00	1,010						
HUNGTINGTON, W. VA. 25705 PARCEL-ID 18-013-0109.000 Jally, Ant. Rugglup, SENNEY, BEVERLY S. RT. 4 BCX 434 RT. 4 BCX 434	1,010		"						
Pally day RIMAL									
DEVEDIN	15-01-22 PT	728 729 739			and the second second				
DENNET, DEVENLI J.	0000.21A	RES USE CO	DE 501			12211			
PROCTORVILLE, DH. 45669-00	00			. 1 1	1		1305 157 1		
PROUTORTICE OF SHE				Gester & BEL	arly Der	All			
				gener and					
					Children Hard				
					100000000				
MA KIL ID OF	21-2-2								
MB 511 49.35								6	

TAX RATE 37:10 A/R RED FACTOR 04.0546 OTH RED FACTOR 05.2538 T	LAWRENCE			D DUPLICATE OF REAL ESTATE TAXES ANI	AL AND PUBLIC	UTILITY PR	OPERTY	INT	TAX YEAR	1988	
OWNER'S NAME MAILING ADDRESS	S. Arter of	18-ROME TWP DESCRIPTION	TAIRLAND	S.D. TAXES CHARGED	DECEMBER		01/20	/89	PAGE NO		
MAILING ADDILSS	LAND	IMPROVEMENTS	TOTAL VALUE	TALS CHARGED	TAXES	PENALTY	JUNE TAXES	PENALTY	TOTAL DELINQUENT	C.D. DATE	МЕМО
RCEL-ID 18-013-0110.000	1,010	00	1,010		The date states	-					
ITH, REUEL	15-1-22/28	728,729,730	2701 00								
T. 4 BOX 348 ROCTORVILLE, OHIO 45669	BEULAH X 1	637.5" LESS	0-18A B		C. C						
RCEL-ID 18-013-0200.000								1	NON SCORE		
	HOMESITE V	ALUE LISTED			C. C			-			
LLER, VICTOR EDWARD & MILLER		10,710									
	18ACS.		and the second second			1					
ROCTORVILLE, OHIO 45669 RCEL-ID 18-013-0200.001	220	RES USE	CODE 500								
	320										
OF COMM. OF LAWRENCE CO.,			ON	•••••••	••••	••••••	••••••	•••••	••••••		
RONTON, OHIO RCEL-ID 18-013-0300.000		E X 1080.5 USE	CODE 610		-						
	3,050	00	3,050					1			
	15-1-22/28 11A.		LESS O. .36ACS.		1.1980						
19 SHERATON PL. ALEM, VIRGINIA 24153		COM USE	CODE 499		-						
RCEL-ID 18-013-0400.000	2,170		26,610								
-25-88 TRNSF FROM 18-013-040	0.000 PRC	CTORVILLE I	NVESTMENTS								
		728 COMMONS									
	11A.	0.	.36ACS.								
RCEL-ID 18-013-0400.000	00	00	00								
-25-88 TRNSF TC 18-013-040											
RBY, VERNA LIFE EST. (PROC.	1501022/20	DT. COMMONS									
VESTMENTS, REM.)			E G . LANGE								
D. #2 ROCTORVILLE, OHIO 45669			CODE 501	in a statistic					K.		
RCEL-ID 18-013-0400.001	00	00	00								
-25-88 TRNSF TO 18-013-040	0.001 GUH	BY, VERNA L	IFE EST. R								
RBY, VERNA LIFE EST. REM (S	1501022/28	PT COMMONS	0	•••••	••••		•••••	••••••	••••••		
19 SHERATON PL.	•11ACS.	RES USE	CODE 501						129825		
ALEM, VIRGINIA 24153 RCEL-ID 18-013-0400.001	480	00	480	- 17 - L							
DME TOWNSHIP TRUSTEES PROCTORVILLE, OHIO 45669	15-1-22/28 0.90A.	728, 729 W 0.12									
	1,53				E Datis		N - 5 m	1 1 1 1			
			121		1					-	
							ODEDTY		TAX YEAR	1988	
A/R RED FACTOR 04.0546	LAWRENCE		COUNTY RE	AL ESTATE TAXES AN					TEREST RATE		
	TAX DISTRICT	18-ROME TW	P-FAIRLAND	S.D.			01/20	/ 89	PAGE NO		-
OWNER'S NAME MAILING ADDRESS	LAND	DESCRIPTION	TOTAL VALUE	TAXES CHARGED	DECEMBER TAXES	PENALTY	JUNE	PENALTY	TOTAL DELINQUENT	C.D. DATE	MEMO
		200 120									
ARCEL- ID 18-013-0500.000	1	USE	CODE 630								
	00	00	00								
SHERATON ASSOCIATES A VIRGINI	A15-1-22/28	728, 729 PT	r w	•••••		•••••••			•••••	••••	
										1 1	
PART. 119 SHERATON PL	0.36	ACS.	E CODE 400								

			in and a start is a			
CONTRACT TANGET HENTS	15-1-22/28 728, 729 PT W	•••••				
ROCTORVILLE INVESTMENTS P.O. BOX 40	0.30AC3.			-		
CHESAPEAKE, DHIO 45619 ARCEL-ID 18-013-0500.001						
	00 00 00 00 0.001 SHERATON ASSOCIATES A VIE	2				
3-25-88 TRNSF TO 18-013-050	0.001 SHERATOR ASSOCIATES A TI					
	·····	••••••				
URNETTE, JIMMIE D. & CAROL E. 6940 COLUMBIA ROAD	0.05ACS.					
OLMSTEAD FALLS, OHI 44136 ARCEL-ID 18-013-0500.002						
ARCEL-10 18-013-0500.002	120 00 120					
		•••••	•••••			
ESER, ROSE	0.49ACS.					
PROCTORVILLE, OHIO 45669	0.49ACS. RES USE CODE 501					
ARCEL-ID 18-013-0500.003	120 00 120					
		•••••	•••••	••••	•••••••••••••••••••••••••••••••••••••••	
URD, LESLIE AND PATRICIA	15-01-22 28-730 15 X 558 LESS 0.04AC					
PROCTORVILLE, OHIO	LESS 0.04AC 0000.15A RES USE CODE 511					
ARCEL ID IS SIS	00 00 00					
1-29-88 TRNSF TO 18-013-060	0.000 MARCUM, EVELYN L TRUSTEE					
		112 And - 13	.001	(1001) Dul Br	1529 Dana M	
ARCUM, EVELYN L TRUSTEE	LESS 0.04AC	the num no		KI4 CO,	real ribe. of	(1)
RT. 4 BOX 444	0000.15A RES USE CODE 511		OHOI.	DLOUK	A Ulin A	L'ENILS ON
PROCTORVILLE, UHIU 45009 PARCEL-ID 18-013-0600.000	810 5,230 6,040	Paterna Bupp	4.0	RODERTE	4 Cynthia n.	near
1-29-88 TRNSF FROM 18-013-060	0.000 MARCOM, EVELIN E INOSTE 15-01-22 28-730 15 X 558 LESS 0.04AC 0000.15A RES USE CODE 511 810 5,230 6,040 0.000 BURD, LESLIE AND PATRICI.	A THIRDY CONS				
				•••••		
AYNTER, SHERRY E.	15-01-22 28-730 15' X 558' PT 0000.02A RES USE CODE 500					
P.C. BOX 716 CHESAPEAKE, CHIC 45619	00001024 120				Tel Martine and	
PARCEL-ID 18-013-0601.000	120 00					•••
LEWIS, ROBERT B. & CYNTHIA A.	15-01-22 28-730 PT					
RT. 4 N. LEE CT. PROCTORVILLE, OHIO	0000.02A RES USE CODE 500					
						STREET STREET





	TAX DISTRICT		-FAIRLAND S.				01/20/89	INTEREST RATE PAGE NO	2522	
OWNER'S NAME MAILING ADDRESS	LAND	DESCRIPTION IMPROVEMENTS	TOTAL VALUE	TAXES CHARGED	DECEMBER TAXES	PENALTY	JUNE TAXES PEN	ALTY TOTAL DELINQUENT	0.0	10
RCEL-ID 18-013-0602.000	120	00	120							
RD, PATRICIA	15-01-22 28	-730 277. 3'	X 558							
T. 4 BOX 444 ROCTORVILLE, OHIO 45669-000 RCEL-ID 18-013-0700.000	0003 554	RES USE	CODE 511 00					R HI KOM		
-29-88 TRNSF TO 18-013-070	and the second									
RCUM, EVELYN L., TRUSTEE	15-01-22 28 0003.55A	-730 277. 3"	X 558	••••••	••••	••••••	•••••	••••	•••••	
CEL-10 18-013-0700.000 -29-88 TRNSF FROM 18-013-070	5,520	11,530	17,050							
010 O BANCOHIO MORTGAGE COM.	0F W PT. 0	.31 ACS	11 1 1 1 1 1 1 1 1 1 1 1 1 1 1 1 1 1 1						•••••	
L NORTH HIGH STREET JLUMBUS, OHIO 43251 RCEL-ID 18-013-0800.001	The second second	00								
Z, HERMAN L.SR. & BELVA J.	-00-00		PT OF W	••••••	••••	••••••	••••••	••••	• • • • • • •	
ROCTORVILLE, OHIO 45669 RCEL-ID 18-013-0801.000	0000.51A 1,690	RES USE 970	CODE 511 2,660							
	15-01-22 PT		CREATE SHARE THE			••••••				
D TONY D. ANGELO T. 4 BCX 390 GARDNER T ROCTORVILLE, OHIO 45669 CCEL-ID 18-013-0802.000		RES USE								
ARK, ART AND BETTY	15-01-22 28 W PT PT	728 729 IN	MID OF			•••••	••••••	••••	•••••	
COCTORVILLE, OHIO CCEL-ID 18-013-0803.000	0000.04A	RES USE	CODE 501							
			280							
LL, G. DEWEY & LIB LIFE EST. F. 4 BOX 365 ROCTORVILLE, OHIO 45669 RCEL-ID 18-013-0900.000	W1/2									
-20-88 TRNSF TO 18-013-090	00.000 HAL	L, LIB E LI	FE ESTATE							
LL, LIE E I. 4 BOX 365	15-01-22 28 W1/2	-728 IN W LI	NE MID.			••••••	••••••			
ROCTORVILLE, OHIO 45669 RCEL-ID 18-013-0900.000	0000.50A	RES USE	18 1 1 1 1 1 1							
-02-88 TRNSF FROM 18-013-090 RALPH HALL -02-88 TRNSF TO 18-013-090	REM	L, LIB E LI	FE ESTATE			1 10	13/2010	NAME OF THE OWNER		
02 00 18831 10 10-013-090	non									
TAX RATES		GENERA	L TAX LIST AN		AL AND PUBLIC U	JTILITY PROP	PERTY	TAX YEAR	1988	
A/R RED FACTOR 04.0546 OTH RED FACTOR 05.2538	LAWRENCE TAX DISTRICT	18-ROME TW	COUNTY REAL	ESTATE TAXES AN	D SPECIAL ASSE	SSMENTS	01/20/89	INTEREST RATE PAGE NO		
OWNER'S NAME MAILING ADDRESS	LAND	DESCRIPTION IMPROVEMENTS	TOTAL VALUE	TAXES CHARGED	DECEMBER	PENALTY	JUNE TAXES PEN	ALTY TOTAL DELINQUENT	C.D. MEM	0
ALL, LIE E LIFE ESTATE RAL	P15=01=22 28	3-728 IN W I	INE MID.							
HALL REM	W1/2					-				
RT. 4 BOX 365 PROCTCRVILLE, OHIO 45669	0000.50A 00		CODE SOI		1.1 3 3 3 3 3	1. 1. 1. 1. 1. 1. 1.		10. 01. 2.		

	15-01-22 29-728 IN W LINE MID.			
CNEYCUIT, EVERETT L. & BEITY	15-01-22 28-728 IN W LINE MID.			
	W1/2			
RT 4 BOX 379	0000.50A RES USE CODE 5	11		
DEACTORVILLE, OHIO 45669				
ARCEL-ID 18-013-0900.000	1,650 00 1,6	0		
ARCEL-10 10-013-0900.000				
9-02-88 TRNSF FROM 18-013-090	0.000 HALL, LIB E			
	-00-00 W1/2 PT			
OLZ, HERMAN L. SR. & BELVA J	-00-00 W1/2 PT			
OLZ, HERMAN L. SR. & DELVA J	0000.50A RES USE CODE 5	1		
RT. 4 BEULAH LANE				
PROCTORVILLE, OHIO 45669				
ARCEL-ID 18-013-0901.000	1,650 15,600 17,2	10		i i
ANGLE ID IS SIS STORES	HOMESITE VALUE LISTED BELOW			
	1 450 15,600 17.2	0		and the second s
DIAN. LAKE JR. &	15-1-22/28 PT 728, 729 LESS 2.			
OLAN. LAKE TIT	15-1-22/28 PT 728, 729 LESS 2. 32A. BAL=19.43ACS. AGR USE CODE 1			
DEANS LAKE III	AGR USE CODE 1	0		
P.C. BOX 637				
HUNTINGTON, W. VA. 25711-00	33,650 00 33,6	50		
ARCEL-ID 18-013-1000.000	33,650 00 55,0			
	729 729 2 3245			
	15-1-22/28 PT 728. 729 2.32ACS			
OLAN, LOUISE D.	15-1-22/28 PT 728, 729 2.32ACS			
RT. 4 BOX 198	RES USE CODE 5	1		
PROCTORVILLE. OHIO 45669	RES USE LUDE S	/1		
ARCEL-ID 18-013-1000.001				
ARCEL-10 18-015 1000000	4,190 00 4,1	10		
	15-01-22 28-728.729 PT			
HINN, VERNON M. & PATSY J.	15-01-22 28-128,129 PT			
		/1		
KI. I BUX 004	00			
PROCTORVILLE, UH. 49009-00	480 00 4	30		
ARCEL-ID 18-013-1001.000	480 00 4			
	15-01-22 PT-28-728, 729 PT			
THAN LOUISE D	15-01-22 PT-28-728, 729 PT 0003.22A RES USE CODE 5		The second se	
PULAN, LUUISE D.	0003.22A RES USE CODE 5	11		
P.O. BOX 637	00			
HUNTINGTON, W. VA. 25717-00	7 120 19.520 26.6	50		
PARCEL-ID 18-013-1002.000	00 7,130 19,520 26,6			
	15-01-22 28-728,729 PT.			
NEIGHBORGALL, CHARLES R., III	15-01-22 28-728.729 PT.		the second se	
NEIGHBORGALL, CHARLES R., III	0000.86A RES USE CODE 5	11		
714 13TH AVE.	0000.004			
HUNTINGTON, W.V. 20101		80		
PARCEL-ID 18-013-1100.000	4,590 4,890 9,4	50		
PARCEL-10 10-015-1100.000				
	15-01-22 28-730 PT N PT E END			
WOOTEN, ELAINE	15-01-22 28-150 11 111 2 210	and the state of t		
	CONTRACTOR OF A			
	The second se			
				111





OTH RED FACTOR 05.2538 TA OWNER'S NAME MAILING ADDRESS	AX DISTRICT 18-ROME TWP-FAIRLAND DESCRIPTION LAND IMPROVEMENTS TOTAL VALUE	AL ESTATE TAXES AND SP S. D. TAXES CHARGED	DECEMBER	PENALTY	01/20/ JUNE TAXES	PENALTY	OTAL	C.D.	
	OF STATE RT		TAXES		TAXES	DELI		ATE	MEMO
PROCTORVILLE, OHIO 45669 ARCEL-ID 18-013-1200.000	0000.42A RES USE CODE 510 2,940 17,360 20,300								
1	HOMESITE VALUE LISTED BELOW 2,940 17,360 20,300						3747 18		
	5-01-22 LOT 1 ANDEL COURT S D 0000.00A RES USE CODE 510		••••••		••••••	•••••	••••••	••••	
ROCTORVILLE, OHIO RCEL-ID 18-013-1201.000	1,890 14,630 16,520								
	HOMESITE VALUE LISTED BELOW 1,890 14,630 16,520								
ROCTORVILLE, OHIO	-00-00 LOT 2 ANDEL COURT S D 0000.00A RES USE CODE 510				MAN				
RCEL-ID 18-013-1202.000		Albert M. JR. +	Pauline	MER	d				
WE, HUBERT & ROSALEE	1,890 31,720 33,610		шP						
T. 4 BOX 58A ROCTORVILLE, OHIO RCEL-ID 18-013-1203.000	ANDEL COURT S D 0000.00A RES USE CODE 500	Albert M. JR. + Paul		_					
	1,890 00 1,890	RT Y BOX 58-A Proc Onio							
	-00-00 LOT 4 ANDEL COURT S D	•••••	•••••		••••••	•••••	••••••	• • • •	
ROCTORVILLE, OHIO 45669 RCEL-ID 18-013-1204.000	0000.00A RES USE CODE 510 1,890 20,720 22,610		10123		Million				
	HOMESITE VALUE LISTED BELOW 1,890 20,720 22,610					1			
063	-00-00 LOT 5 ANDEL COURT S D 0000.00A RES USE CODE 510								
ROCTORVILLE, OHIO RCEL-ID 18-013-1205.000	1,890 15,600 17,490 HOMESITE VALUE LISTED BELOW				- •				
	1,890 15,600 17,490								
ROCTORVILLE, OHIO 45669	-00-00 LOT 6 ANDEL COURT S D 0000.00A RES USE CODE 500								
RCEL-ID 18-013-1206.000	1,890 00 1,890								
SS, ROBERT J. & PATRICIA G.	-00-00 LOT 7 ANDEL COURT S D		•••••	•••••		••••••	•••••	•••••	
T. 4 BOX 66 ROCTCRVILLE, OHIO 45669-0000	0000.00A RES USE CODE 510				-				-
	1,890 19,320 21,210 HOMESITE VALUE LISTED BELOW 1,890 19,320 21,210								
	-00-00 LOT 8			•••••	••••••	••••••		•••••	
								1 1	
					ROPERTY		(YEAR 198		•
TAX RATES A/R RED FACTOR 04.0546 OTH RED FACTOR 05.2538 T	LAWRENCE COUNTY RE. TAX DISTRICT 18-ROME TWP-FAIRLAND	ND DUPLICA OF REAL A AL ESTATE TAXES AND SP S.D.	ECIAL ASSES	TILITY PF	01/20/	INTEREST 89 PA	GE NO 252	25	•
A/R RED FACTOR 04.0546	LAWRENCE COUNTY RE	AL ESTATE TAXES AND SP	ECIAL ASSES	TILITY PF SSMENTS PENALTY		INTEREST 89 PA	GE NO 252		мемо
A/R RED FACTOR 04.0546 OTH RED FACTOR 05.2538 T	LAWRENCE AX DISTRICT 18-ROME TWP-FAIRLAND DESCRIPTION	AL ESTATE TAXES AND SP S•D•	ECIAL ASSES	SMENTS	01/20/	INTEREST 89 PA	GE NO 252	25	MEMO
A/R RED FACTOR 04.0546 OTH RED FACTOR 05.2538 T OWNER'S NAME MAILING ADDRESS R. 4 BOX 68	LAWRENCE AX DISTRICT 18-ROME TWP-FAIRLAND DESCRIPTION LAND IMPROVEMENTS TOTAL VALUE ANDEL COURT S D 0000.00A RES USE CODE 510 1,890 21,620 23,510	AL ESTATE TAXES AND SP S•D•	ECIAL ASSES	SMENTS	01/20/	INTEREST 89 PA	GE NO 252	25	мемо
A/R RED FACTOR 04.0546 OTH RED FACTOR 05.2538 T OWNER'S NAME MAILING ADDRESS R. 4 BOX 68 PROCTORVILLE, OHIO	LAWRENCE COUNTY RE. TAX DISTRICT 18-ROME TWP-FAIRLAND DESCRIPTION LAND IMPROVEMENTS TOTAL VALUE ANDEL COURT S D 0000.00A RES USE CODE 510 1,890 21,620 23,510 -00-00 LOT 9 ANDEL COURT S D	AL ESTATE TAXES AND SP S•D•	ECIAL ASSES	SMENTS	01/20/	INTEREST 89 PA	GE NO 252	25	мемо
A/R RED FACTOR 04.0546 OTH RED FACTOR 05.2538 T OWNER'S NAME MAILING ADDRESS R. 4 BOX 68 PROCTORVILLE, OHIO PARCEL-ID 18-013-1208.000 SHOOK, LILLIAN B.	LAWRENCE AX DISTRICT 18-ROME TWP-FAIRLAND DESCRIPTION LAND IMPROVEMENTS TOTAL VALUE ANDEL COURT S D 0000.00A RES USE CODE 510 1,890 21,620 23,510 -00-00 LOT 9 ANDEL COURT S D 0000.00A RES USE CODE 510 1,890 15,060 16,950	AL ESTATE TAXES AND SP S•D•	ECIAL ASSES	SMENTS	01/20/	INTEREST 89 PA	GE NO 252	25	MEMO
A/R RED FACTOR 04.0546 OTH RED FACTOR 05.2538 T OWNER'S NAME MAILING ADDRESS R. 4 BOX 68 PROCTORVILLE, OHIO PARCEL-ID 18-013-1208.000 SHOOK, LILLIAN B. RT. 4 BCX 68 PROCTORVILLE, OHIO 45669 PARCEL-ID 18-013-1209.000	LAWRENCE AX DISTRICT 18-ROME TWP-FAIRLAND DESCRIPTION LAND IMPROVEMENTS TOTAL VALUE ANDEL COURT S D 0000.00A RES USE CODE 510 1,890 21,620 23,510 -00-00 LOT 9 ANDEL COURT S D 0000.00A RES USE CODE 510 1,890 15,060 16,950 HOMESITE VALUE LISTED BELOW 1,890 15,060 16,950	AL ESTATE TAXES AND SP S•D•	ECIAL ASSES	SMENTS	01/20/	INTEREST 89 PA	GE NO 252	25	мемо
A/R RED FACTOR 04.0546 OTH RED FACTOR 05.2538 T OWNER'S NAME MAILING ADDRESS R. 4 BOX 68 PROCTORVILLE, OHIO PARCEL-ID 18-013-1208.000 SHOOK, LILLIAN B. RI. 4 BCX 68 PROCTORVILLE, OHIO 45669 PARCEL-ID 18-013-1209.000	LAWRENCE COUNTY RE. TAX DISTRICT 18-ROME TWP-FAIRLAND DESCRIPTION LAND IMPROVEMENTS TOTAL VALUE ANDEL COURT S D 0000.00A RES USE CODE 510 1,890 21,620 23,510 -00-00 LOT 9 ANDEL COURT S D 0000.00A RES USE CODE 510 1,890 15,060 16,950 HOMESITE VALUE LISTED BELOW 1,890 15,060 16,950	AL ESTATE TAXES AND SP S•D•	ECIAL ASSES	SMENTS	01/20/	INTEREST 89 PA	GE NO 252	25	MEMO
A/R RED FACTOR 04.0546 OTH RED FACTOR 05.2538 T OWNER'S NAME MAILING ADDRESS R. 4 BOX 68 PROCTORVILLE, OHIO PARCEL-ID 18-013-1208.000 SHOOK, LILLIAN B. RT. 4 BCX 68 PROCTORVILLE, OHIO 45669 PARCEL-ID 18-013-1209.000	LAWRENCE AX DISTRICT 18-ROME TWP-FAIRLAND DESCRIPTION LAND IMPROVEMENTS TOTAL VALUE ANDEL COURT S D 0000.00A RES USE CODE 510 1,890 21,620 23,510 	AL ESTATE TAXES AND SP S•D•	ECIAL ASSES	SMENTS	01/20/	INTEREST 89 PA	GE NO 252	25	MEMO
A/R RED FACTOR 04.0546 OTH RED FACTOR 05.2538 T OWNER'S NAME MAILING ADDRESS R. 4 BOX 68 PROCTORVILLE, OHIO PARCEL-ID 18-013-1208.000 SHOOK, LILLIAN B. RT. 4 BCX 68 PROCTORVILLE, OHIO 45669 PARCEL-ID 18-013-1209.000 WEBB, CHESTER L. 6 EVELYN RT. 4 BCX 71 PROCTORVILLE, OHIO 45669 PARCEL-ID 18-013-1210.000	LAWRENCE AX DISTRICT 18-ROME TWP-FAIRLAND DESCRIPTION LAND IMPROVEMENTS TOTAL VALUE ANDEL COURT S D 0000.00A RES USE CODE 510 1,890 21,620 23,510 -00-00 LOT 9 ANDEL COURT S D 0000.00A RES USE CODE 510 1,890 15,060 16,950 HOMESITE VALUE LISTED BELOW 1,890 15,060 16,950 -00-00 LOT 10 ANDEL COURT S D 0000.00A RES USE CODE 510 1,890 15,060 16,950 -00-00 LOT 10 ANDEL COURT S D 0000.00A RES USE CODE 510 1,890 18,790 20,680 HOMESITE VALUE LISTED BELOW 1,890 18,790 20,680 -00-00 LOT 11	AL ESTATE TAXES AND SP S•D•	ECIAL ASSES	PENALTY	01/20/	INTEREST 89 PA	GE NO 252	25	MEMO
A/R RED FACTOR 04.0546 OTH RED FACTOR 05.2538 T OWNER'S NAME MAILING ADDRESS R. 4 BOX 68 PROCTORVILLE, OHIO PARCEL-ID 18-013-1208.000 SHOOK, LILLIAN B. RI. 4 BCX 68 PROCTORVILLE, OHIO 45669 PARCEL-ID 18-013-1209.000 WEBB, CHESTER L. 6 EVELYN RI. 4 BCX 71 PROCTORVILLE, OHIO 45669 PARCEL-ID 18-013-1210.000 BARKER, AGNES MARY RI. 4 BCX 72 PROCTORVILLE, OHIO 45669	LAWRENCE AX DISTRICT 18-ROME TWP-FAIRLAND DESCRIPTION LAND IMPROVEMENTS TOTAL VALUE ANDEL COURT S D 0000.00A RES USE CODE 510 1,890 21,620 23,510 -00-00 LOT 9 ANDEL COURT S D 0000.00A RES USE CODE 510 1,890 15,060 16,950 HOMESITE VALUE LISTED BELOW 1,890 15,060 16,950 -00-00 LOT 10 ANDEL COURT S D 0000.00A RES USE CODE 510 1,890 18,790 20,680 HOMESITE VALUE LISTED BELOW 1,890 18,790 20,680 HOMESITE VALUE LISTED BELOW	AL ESTATE TAXES AND SP S.D. TAXES CHARGED	ECIAL ASSES	PENALTY	01/20/	INTEREST 89 PA	GE NO 252	25	MEMO
A/R RED FACTOR 04.0546 OTH RED FACTOR 05.2538 T OWNER'S NAME MAILING ADDRESS R. 4 BOX 68 PROCTORVILLE, OHIO PARCEL-ID 18-013-1208.000 SHOOK, LILLIAN B. RT. 4 BCX 68 PROCTORVILLE, OHIO 45669 PARCEL-ID 18-013-1209.000 WEBB, CHESTER L. 6 EVELYN RT. 4 BCX 71 PROCTORVILLE, OHIO 45669 PARCEL-ID 18-013-1210.000 BARKER, AGNES MARY RT. 4 BCX 72 PROCTORVILLE, OHIO 45669 PARCEL-ID 18-013-1211.000	LAWRENCE AX DISTRICT 18-ROME TWP-FAIRLAND DESCRIPTION LAND IMPROVEMENTS TOTAL VALUE ANDEL COURT S D 0000.00A RES USE CODE 510 1.890 21,620 23,510 -00-00 LOT 9 ANDEL COURT S D 0000.00A RES USE CODE 510 1.890 15,060 16,950 HOMESITE VALUE LISTED BELOW 1,890 15,060 16,950 -00-00 LOT 10 ANDEL COURT S D 0000.00A RES USE CODE 510 1.890 18,790 20,680 HOMESITE VALUE LISTED BELOW 1.890 18,790 20,680	James M. + JU	ECIAL ASSES	PENALTY	01/20/	INTEREST 89 PA	GE NO 252	25	MEMO
A/R RED FACTOR 04.0546 OTH RED FACTOR 05.2538 T OWNER'S NAME MAILING ADDRESS R. 4 BOX 68 PROCTORVILLE, OHIO PARCEL-ID 18-013-1208.000 SHOOK, LILLIAN B. RT. 4 BCX 68 PROCTORVILLE, OHIO 45669 PARCEL-ID 18-013-1209.000 NEBB, CHESTER L. 6 EVELYN RT. 4 BCX 71 PROCTORVILLE, OHIO 45669 PARCEL-ID 18-013-1210.000 BARKER, AGNES MARY RT. 4 BCX 72 PROCTORVILLE, OHIO 45669 PARCEL-ID 18-013-1211.000	LAWRENCE COUNTY RE. AX DISTRICT 18-ROME TWP-FAIRLAND DESCRIPTION LAND IMPROVEMENTS TOTAL VALUE ANDEL COURT S D 0000.00A RES USE CODE 510 1,890 21,620 23,510 -00-00 LOT 9 ANDEL COURT S D 0000.00A RES USE CODE 510 1,890 15,060 16,950 HOMESITE VALUE LISTED BELOW 1,890 15,060 16,950 -00-00 LOT 10 ANDEL COURT S D 0000.00A RES USE CODE 510 1,890 18,790 20,680 HOMESITE VALUE LISTED BELOW 1,890 18,790 20,680 -00-00 LOT 11 ANDEL COURT S D 0000.00A RES USE CODE 500 1,810 00 1,810	James M. + JU	ECIAL ASSES	PENALTY	01/20/	INTEREST 89 PA	GE NO 252	25	MEMO
A/R RED FACTOR 04.0546 OTH RED FACTOR 05.2538 T OWNER'S NAME MAILING ADDRESS R. 4 BOX 68 PROCTORVILLE, OHIO PARCEL-ID 18-013-1208.000 SHOOK, LILLIAN B. RT. 4 BCX 68 PROCTORVILLE, OHIO 45669 PARCEL-ID 18-013-1209.000 WEBB, CHESTER L. & EVELYN RT. 4 BCX 71 PROCTORVILLE, OHIO 45669 PARCEL-ID 18-013-1210.000 BARKER, AGNES MARY RT. 4 BCX 72 PROCTORVILLE, OHIO 45669 PARCEL-ID 18-013-1210.000 CAPPER, DONALD R. AND EVELYN 013 C/O CITYFED MORTGAGE COMPANY ATIM TAX DEPARTMENT 30 WARDER STREET	LAWRENCE COUNTY RE. AX DISTRICT 18-ROME TWP-FAIRLAND DESCRIPTION LAND IMPROVEMENTS TOTAL VALUE ANDEL COURT S D 0000.00A RES USE CODE 510 1,890 21,620 23,510 -00-00 LOT 9 ANDEL COURT S D 0000.00A RES USE CODE 510 1,890 15,060 16,950 HOMESITE VALUE LISTED BELOW 1,890 15,060 16,950 -00-00 LOT 10 ANDEL COURT S D 0000.00A RES USE CODE 510 1,890 18,790 20,680 HOMESITE VALUE LISTED BELOW 1,890 18,790 20,680 HOMESITE VALUE LISTED BELOW 1,890 18,790 20,680 -00-00 LOT 11 ANDEL COURT S D 0000.00A RES USE CODE 500 1,810 00 1,810 -00-00 LOT 13 ANDEL COURT SD SOUTHERN 25' ONLY 0000.00A RES USE CODE 500	James M. JJ/1	ECIAL ASSES	PENALTY PENALTY	01/20/	INTEREST 89 PA	GE NO 252	25	NEMO
A/R RED FACTOR 04.0546 OTH RED FACTOR 05.2538 T OWNER'S NAME MAILING ADDRESS R. 4 BOX 68 PROCTORVILLE, OHIO PARCEL-ID 18-013-1208.000 SHOOK, LILLIAN B. RT. 4 BCX 68 PROCTORVILLE, OHIO 45669 PARCEL-ID 18-013-1209.000 NEBB, CHESTER L. & EVELYN RT. 4 BCX 71 PROCTORVILLE, OHIO 45669 PARCEL-ID 18-013-1210.000 BARKER, AGNES MARY RI. 4 BCX 72 PROCTORVILLE, OHIO 45669 PARCEL-ID 18-013-1211.000 CAPPER, DONALD R. AND EVELYN 013 C/O CITYFED MORTGAGE COMPANY ATIM TAX DEPARTMENT 30 WARDER STREET SPRINGFIELD, OHIO 45501 PARCEL-ID 18-013-1213.000	LAWRENCE AX DISTRICT 18-ROME TWP-FAIRLAND DESCRIPTION LAND IMPROVEMENTS TOTAL VALUE ANDEL COURT S D 0000.00A RES USE CODE 510 1,890 21,620 23,510 -00-00 LOT 9 ANDEL COURT S D 0000.00A RES USE CODE 510 1,890 15,060 16,950 HOMESITE VALUE LISTED BELOW 1,890 15,060 16,950 -00-00 LOT 10 ANDEL COURT S D 0000.00A RES USE CODE 510 1,890 18,790 20,680 HOMESITE VALUE LISTED BELOW 1,890 18,790 20,680 -00-00 LOT 11 ANDEL COURT S D 0000.00A RES USE CODE 500 1,810 00 1,810	James M. & Juli R& 4 Doto 9 Proc. Dhi	ECIAL ASSES	PENALTY PENALTY	01/20/	INTEREST 89 PA	GE NO 252	25	NEMO
A/R RED FACTOR 04.0546 OTH RED FACTOR 05.2538 T OWNER'S NAME MAILING ADDRESS R. 4 BOX 68 PROCTORVILLE, OHIO ARCEL-ID 18-013-1208.000 SHOOK, LILLIAN B. RT. 4 BCX 68 PROCTORVILLE, OHIO 45669 PARCEL-ID 18-013-1209.000 SHOOK, LILLIAN B. RT. 4 BCX 68 PROCTORVILLE, OHIO 45669 PARCEL-ID 18-013-1210.000 SHOOK A CHESTER L. 6 EVELYN RT. 4 BCX 71 PROCTORVILLE, OHIO 45669 PARCEL-ID 18-013-1210.000 BARKER, AGNES MARY RT. 4 BCX 72 PROCTORVILLE, OHIO 45669 PARCEL-ID 18-013-1211.000 CAPPER, DONALD R. AND EVELYN 013 C/O CITYFED MORTGAGE COMPANY ATIM TAX DEPARTMENT 30 WARDER STREET SPRINGFIELD, OHIO 45501 PARCEL-ID 18-013-1213.000 CAPPER, DONALD R. AND EVELYN 013 C/O CITYFED MORTGAGE COMPANY ATIM TAX DEPARTMENT 30 WARDER STREET SPRINGFIELD, OHIO 45501 PARCEL-ID 18-013-1213.000	LAWRENCE AX DISTRICT 18-ROME TWP-FAIRLAND DESCRIPTION LAND IMPROVEMENTS TOTAL VALUE ANDEL COURT S D 0000.00A RES USE CODE 510 1.890 21,620 23,510 -00-00 LOT 9 ANDEL COURT S D 0000.00A RES USE CODE 510 1.890 15,060 16,950 HOMESITE VALUE LISTED BELOW 1.890 15,060 16,950 -00-00 LOT 10 ANDEL COURT S D 0000.00A RES USE CODE 510 1.890 18,790 20,680 HOMESITE VALUE LISTED BELOW 1.890 18,790 20,680 -00-00 LOT 11 ANDEL COURT S D 0000.00A RES USE CODE 510 1.890 18,790 20,680 -00-00 LOT 11 ANDEL COURT S D 0000.00A RES USE CODE 500 1.810 00 1.810 -00-00 LOT 13 ANDEL COURT SD SOUTHERN 25' ONLY 0000.00A RES USE CODE 500 1.810 00 1.810 -00-00 LOT 14 ANDEL COURT S D	James M. JJ/1 R& 4 Boton Roger A. 4 Berer	ECIAL ASSES	PENALTY PENALTY	01/20/	INTEREST 89 PA	GE NO 252	25	
A/R RED FACTOR 04.0546 OTH RED FACTOR 05.2538 T OWNER'S NAME MAILING ADDRESS R. 4 BOX 68 PROCTORVILLE, OHIO PARCEL-ID 18-013-1208.000 SHOOK, LILLIAN B. RT. 4 BCX 68 PROCTORVILLE, OHIO 45669 PARCEL-ID 18-013-1209.000 SHOOK, LILLIAN B. RT. 4 BCX 68 PROCTORVILLE, OHIO 45669 PARCEL-ID 18-013-1209.000 SHOOK PROCTORVILLE, OHIO 45669 PARCEL-ID 18-013-1210.000 BARKER, AGNES MARY RT. 4 BCX 72 PROCTORVILLE, OHIO 45669 PARCEL-ID 18-013-1211.000 CAPPER, DONALD R. AND EVELYN 013 C/O CITYFED MORTGAGE COMPANY ATIM TAX DEPARTMENT 30 WARDER STREET SPRINGFIELD, OHIO 45501 PARCEL-ID 18-013-1213.000 CAPPER, DONALD R. AND EVELYN 013 C/O CITYFED MORTGAGE COMPANY ATIM TAX DEPARTMENT 30 WARDER STREET SPRINGFIELD, OHIO 45501 PARCEL-ID 18-013-1213.000	LAWRENCE AX DISTRICT 18-ROME TWP-FAIRLAND DESCRIPTION LAND IMPROVEMENTS TOTAL VALUE ANDEL COURT S D 0000.00A RES USE CODE 510 1.890 21,620 23,510 -00-00 LOT 9 ANDEL COURT S D 0000.00A RES USE CODE 510 1.890 15,060 16,950 HOMESITE VALUE LISTED BELOW 1.890 15,060 16,950 -00-00 LOT 10 ANDEL COURT S D 0000.00A RES USE CODE 510 1.890 18,790 20,680 HOMESITE VALUE LISTED BELOW 1.890 18,790 20,680 HOMESITE VALUE LISTED BELOW 1.890 18,790 20,680 -00-00 LOT 11 ANDEL COURT S D 0000.00A RES USE CODE 510 1.890 18,790 20,680 -00-00 LOT 11 ANDEL COURT S D 0000.00A RES USE CODE 500 1.810 00 1.810 -00-00 LOT 13 ANDEL COURT SD SOUTHERN 25' ONLY 0000.00A RES USE CODE 500 1.810 00 640 -00-00 LOT 14 ANDEL COURT S D 0000.00A RES USE CODE 500 1.810 15,660 17,470 HOMESITE VALUE LISTED BELOW	James M. JJ/1 R& 4 Boton Roger A. 4 Berer	ECIAL ASSES	PENALTY PENALTY	01/20/	INTEREST 89 PA	GE NO 252	25	
A/R RED FACTOR 04.0546 OTH RED FACTOR 05.2538 T OWNER'S NAME MAILING ADDRESS R. 4 BOX 68 PROCTORVILLE, OHIO ARCEL-ID 18-013-1208.000 HOOK, LILLIAN B. RT. 4 BCX 68 PROCTORVILLE, OHIO 45669 PARCEL-ID 18-013-1209.000 HEBB, CHESIER L. 6 EVELYN RT. 4 BOX 71 PROCTORVILLE, OHIO 45669 PARCEL-ID 18-013-1210.000 BARKER, AGNES MARY RT. 4 BOX 72 PROCTORVILLE, OHIO 45669 PARCEL-ID 18-013-1210.000 CAPPER, DONALD R. AND EVELYN 013 C/O CITYFED MORTGAGE COMPANY ATIM TAX DEPARTMENT 30 WARDER STREET SPRINGFIELD, OHIO 45501 PARCEL-ID 18-013-1213.000 CAPPER, DONALD R. AND EVELYN 013 C/O CITYFED MORTGAGE COMPANY ATIM TAX DEPARTMENT 30 WARDER STREET SPRINGFIELD, OHIO 45501 PARCEL-ID 18-013-1213.000 CAPPER, DONALD R. AND EVELYN 013 C/O CITYFED MORTGAGE COMPANY ATIM TAX DEPARTMENT 30 WARDER STREET SPRINGFIELD, OHIO 45501 PARCEL-ID 18-013-1214.000	LAWRENCE AX DISTRICT 18-ROME TWP-FAIRLAND DESCRIPTION LAND IMPROVEMENTS TOTAL VALUE ANDEL COURT S D 0000.00A RES USE CODE 510 1,890 21,620 23,510 -00-00 LOT 9 ANDEL COURT S D 0000.00A RES USE CODE 510 1,890 15,060 16,950 HOMESITE VALUE LISTED BELOW 1,890 15,060 16,950 -00-00 LOT 10 ANDEL COURT S D 0000.00A RES USE CODE 510 1,890 18,790 20,680 HOMESITE VALUE LISTED BELOW 1,890 18,790 20,680 HOMESITE VALUE LISTED BELOW 1,890 18,790 20,680 -00-00 LOT 11 ANDEL COURT S D 0000.00A RES USE CODE 510 1,890 18,790 20,680 -00-00 LOT 11 ANDEL COURT S D 0000.00A RES USE CODE 500 1,810 00 1,810 -00-00 LOT 13 ANDEL COURT SD SOUTHERN 25' ONLY 0000.00A RES USE CODE 500 640 00 640 -00-00 LOT 14 ANDEL COURT S D 0000.00A RES USE CODE 510 1,810 15,660 17,470 HOMESITE VALUE LISTED BELOW 1,810 15,660 17,470 HOMESITE VALUE LISTED BELOW	James M. JJ/1 R& 4 Boton Roger A. 4 Berer	ECIAL ASSES	PENALTY PENALTY	01/20/	INTEREST 89 PA	GE NO 252	25	
A/R RED FACTOR 04.0546 OTH RED FACTOR 05.2538 T	LAWRENCE AX DISTRICT 18-ROME TWP-FAIRLAND DESCRIPTION LAND IMPROVEMENTS TOTAL VALUE ANDEL COURT S D 0000.00A RES USE CODE 510 1,890 21,620 23,510 -00-00 LOT 9 ANDEL COURT S D 0000.00A RES USE CODE 510 1,890 15,060 16,950 HOMESITE VALUE LISTED BELOW 1,890 15,060 16,950 -00-00 LOT 10 ANDEL COURT S D 0000.00A RES USE CODE 510 1,890 18,790 20,680 HOMESITE VALUE LISTED BELOW 1,890 18,790 20,680 -00-00 LOT 11 ANDEL COURT S D 0000.00A RES USE CODE 500 1,810 00 1,810 -00-00 LOT 13 ANDEL COURT SD SOUTHERN 25' ONLY 0000.00A RES USE CODE 500 640 00 640 -00-00 LOT 14 ANDEL COURT S D 0000.00A RES USE CODE 510 1,810 15,660 17,470 HOMESITE VALUE LISTED BELOW 1,810 15,660 17,470 HOMESITE VALUE LISTED BELOW	James M. JJ/1 R& 4 Boton Roger A. 4 Berer	ECIAL ASSES	PENALTY PENALTY	01/20/	INTEREST 89 PA	GE NO 252	25	
A/R RED FACTOR 04.0546 OTH RED FACTOR 05.2538 T OWNER'S NAME MAILING ADDRESS R. 4 BOX 68 PROCTORVILLE, OHIO ARCEL-ID 18-013-1208.000 HOOK, LILLIAN B. RT. 4 BCX 68 PROCTORVILLE, OHIO 45669 ARCEL-ID 18-013-1209.000 HEBB, CHESIER L. & EVELYN RT. 4 BOX 71 PROCTORVILLE, OHIO 45669 ARCEL-ID 18-013-1210.000 BARKER, AGNES MARY RT. 4 BOX 72 PROCTORVILLE, OHIO 45669 ARCEL-ID 18-013-1211.000 CAPPER, DONALD R. AND EVELYN 013 C/O CITYFED MORTGAGE COMPANY ATIM TAX DEPARTMENT 30 WARDER STREET SPRINGF IELD, OHIO 45501 PARCEL-ID 18-013-1213.000 CAPPER, DCNALD R. AND EVELYN 013 C/O CITYFED MORTGAGE COMPANY ATIM TAX DEPARTMENT 30 WARDER STREET SPRINGF IELD, OHIO 45501 PARCEL-ID 18-013-1213.000 CAPPER, DCNALD R. AND EVELYN 013 C/O CITYFED MORTGAGE COMPANY ATIM TAX DEPARTMENT 30 WARDER STREET SPRINGF IELD, OHIO 45501 PARCEL-ID 18-013-1214.000 C/O JACK LEE & SANDRA C/O JACK LEE & SANDRA C/O JACK LEE & SANDRA K. LEWIS 010 C/O BANCCHID MORTGAGE COM. 51 NORTH HIGH STREET COLUMBUS. OHIO 43251	LAWRENCE AX DISTRICT 18-ROME TWP-FAIRLAND DESCRIPTION LAND IMPROVEMENTS TOTAL VALUE ANDEL COURT S D 0000.00A RES USE CODE 510 1,890 21,620 23,510 -00-00 LOT 9 ANDEL COURT S D 0000.00A RES USE CODE 510 1,890 15,060 16,950 HOMESITE VALUE LISTED BELOW 1,890 15,060 16,950 -00-00 LOT 10 ANDEL COURT S D 0000.00A RES USE CODE 510 1,890 18,790 20,680 HOMESITE VALUE LISTED BELOW 1,890 18,790 20,680 HOMESITE VALUE LISTED BELOW 1,890 18,790 20,680 -00-00 LOT 11 ANDEL COURT S D 0000.00A RES USE CODE 510 1,890 18,790 20,680 -00-00 LOT 11 ANDEL COURT S D 0000.00A RES USE CODE 500 1,810 00 1,810 -00-00 LOT 13 ANDEL COURT SD SOUTHERN 25' ONLY 0000.00A RES USE CODE 500 640 00 640 -00-00 LOT 14 ANDEL COURT S D 0000.00A RES USE CODE 510 1,810 15,660 17,470 HOMESITE VALUE LISTED BELOW 1,810 15,660 17,470 HOMESITE VALUE BELOW 1,810 15,660 17,470 HOMESITE VALUE LISTED BELOW	James M. JJ/1 R& 4 Boton Roger A. 4 Berer	ECIAL ASSES	PENALTY PENALTY	01/20/	INTEREST 89 PA	GE NO 252	25	
A/A RED FACTOR 04.0546 OTH RED FACTOR 05.2538 T OWNER'S NAME MAILING ADDRESS R. 4 BOX 68 PROCTORVILLE, OHIO ARCEL-ID 18-013-1208.000 HOOK, LILLIAN B. RI. 4 BOX 68 PROCTORVILLE, OHIO 45669 ARCEL-ID 18-013-1209.000 EBB, CHESTER L. & EVELYN RI. 4 BOX 71 PROCTORVILLE, OHIO 45669 ARCEL-ID 18-013-1210.000 BARKER, AGNES MARY RI. 4 BOX 72 PROCTORVILLE, OHIO 45669 ARCEL-ID 18-013-1211.000 DARKER, AGNES MARY RI. 4 BOX 72 PROCTORVILLE, OHIO 45669 ARCEL-ID 18-013-1211.000 CAPPER, DONALD R. AND EVELYN 013 C/O CITYFED MORTGAGE COMPANY ATIM TAX DEPARTMENT 30 WARDER STREET SPRINGFIELD, OHIO 45501 DARCEL-ID 18-013-1213.000 CAPPER, DONALD R. AND EVELYN 013 C/O CITYFED MORTGAGE COMPANY ATIM TAX DEPARTMENT 30 WARDER STREET SPRINGFIELD, OHIO 45501 DARCEL-ID 18-013-1214.000 CAPPER, DONALD R. AND EVELYN 013 C/O CITYFED MORTGAGE COMPANY ATIM TAX DEPARTMENT 30 WARDER STREET SPRINGFIELD, OHIO 45501 PARCEL-ID 18-013-1214.000 LEWIS, JACK & SANDRA C/O JACK LEE & SANDRA K. LEWIS 010 C/O BANCOHIO MORTGAGE COM. 51 NORTH HIGH STREET COLUMBUS, OHIO 43251 PARCEL-ID 18-013-1215.000 PEMBERTON, JOSEPH & DEBORAH L.	LAWRENCE AX DISTRICT 18-ROME TWP-FAIRLAND DESCRIPTION LAND IMPROVEMENTS TOTAL VALUE ANDEL COURT S D 0000.00A RES USE CODE 510 1,890 21,620 23,510 -00-00 LOT 9 ANDEL COURT S D 0000.00A RES USE CODE 510 1,890 15,060 16,950 HOMESITE VALUE LISTED BELOW 1,890 15,060 16,950 -00-00 LOT 10 ANDEL COURT S D 0000.00A RES USE CODE 510 1,890 18,790 20,680 HOMESITE VALUE LISTED BELOW 1,890 18,790 20,680 -00-00 LOT 11 ANDEL COURT S D 0000.00A RES USE CODE 510 1,890 18,790 20,680 -00-00 LOT 11 ANDEL COURT S D 0000.00A RES USE CODE 500 1,810 00 1,810 -00-00 LOT 13 ANDEL COURT SD SOUTHERN 25' ONLY 0000.00A RES USE CODE 500 1,810 15,660 17,470 HOMESITE VALUE LISTED BELOW 1,810 15,660 17,470 HOMESITE VALUE LISTED BELOW 2,090 16,190 18,280 HOMESITE VALUE LISTED BELOW 2,090 16,190 18,280 HOMESITE VALUE LISTED BELOW	James M. JJUL R& Y DOLOG R& A DOLOG ROGER A. & Berer - SAME	ECIAL ASSES	PENALTY PENALTY	01/20/	INTEREST 89 PA	GE NO 252	25	
A/R RED FACTOR 04.0546 OTH RED FACTOR 05.2538 T OWNER'S NAME MAILING ADDRESS R. 4 BOX 68 PROCTORVILLE, OHIO ARCEL-ID 18-013-1208.000 HOOK, LILLIAN B. RI. 4 BOX 68 PROCTORVILLE, OHIO 45669 ARCEL-ID 18-013-1209.000 EBB, CHESTER L. & EVELYN RI. 4 BOX 71 PROCTORVILLE, OHIO 45669 ARCEL-ID 18-013-1210.000 ARKER, AGNES MARY RI. 4 BOX 72 PROCTORVILLE, OHIO 45669 ARCEL-ID 18-013-1211.000 ARKER, AGNES MARY RI. 4 BOX 72 PROCTORVILLE, OHIO 45669 ARCEL-ID 18-013-1211.000 APPER, DONALD R. AND EVELYN 013 C/O CITYFED MORTGAGE COMPANY ATIM TAX DEPARTMENT 30 WARDER STREET SPRINGFIELD, OHIO 45501 PARCEL-ID 18-013-1213.000 APPER, DONALD R. AND EVELYN 013 C/O CITYFED MORTGAGE COMPANY ATIM TAX DEPARTMENT 30 WARDER STREET SPRINGFIELD, OHIO 45501 PARCEL-ID 18-013-1214.000 CAPPER, DONALD R. AND EVELYN 013 C/O CITYFED MORTGAGE COMPANY ATIM TAX DEPARTMENT 30 WARDER STREET SPRINGFIELD, OHIO 45501 PARCEL-ID 18-013-1214.000 LEWIS, JACK & SANDRA C/O JACK LEE & SANDRA K. LEWIS 010 C/O BANCCHIO MORTGAGE COM. 51 NORTH HIGH STREET COLUMBUS, OHIO 43251 PARCEL-ID 18-013-1215.000	LAWRENCE AX DISTRICT 18-ROME TWP-FAIRLAND DESCRIPTION LAND IMPROVEMENTS TOTAL VALUE ANDEL COURT S D 0000.00A RES USE CODE 510 1,890 21,620 23,510 -00-00 LOT 9 ANDEL COURT S D 0000.00A RES USE CODE 510 1,890 15,060 16,950 HOMESITE VALUE LISTED BELOW 1,890 15,060 16,950 -00-00 LOT 10 ANDEL COURT S D 0000.00A RES USE CODE 510 1,890 18,790 20,680 HOMESITE VALUE LISTED BELOW 1,890 18,790 20,680 -00-00 LOT 11 ANDEL COURT S D 0000.00A RES USE CODE 510 1,890 18,790 20,680 -00-00 LOT 11 ANDEL COURT S D 0000.00A RES USE CODE 500 1,810 00 1,810 -00-00 LOT 13 ANDEL COURT SD SOUTHERN 25' ONLY 0000.00A RES USE CODE 500 1,810 15,660 17,470 HOMESITE VALUE LISTED BELOW 1,810 15,660 17,470 HOMESITE VALUE LISTED BELOW 2,090 16,190 18,280 HOMESITE VALUE LISTED BELOW 2,090 16,190 18,280 HOMESITE VALUE LISTED BELOW	James M. JJUL R& Y DOLOG R& A DOLOG ROGER A. & Berer - SAME	ECIAL ASSES	PENALTY PENALTY	01/20/	INTEREST 89 PA	GE NO 252	25	
A/R RED FACTOR 04.0546 OTH RED FACTOR 05.2538 T OWNER'S NAME MAILING ADDRESS R. 4 BOX 68 PROCTORVILLE, OHIO ARCEL-ID 18-013-1208.000 HOOK, LILLIAN B. RI. 4 BOX 68 PROCTORVILLE, OHIO 45669 ARCEL-ID 18-013-1209.000 EBB, CHESTER L. & EVELYN RI. 4 BOX 71 PROCTORVILLE, OHIO 45669 ARCEL-ID 18-013-1210.000 ARKER, AGNES MARY RI. 4 BOX 72 PROCTORVILLE, OHIO 45669 ARCEL-ID 18-013-1211.000 ARKER, AGNES MARY RI. 4 BOX 72 PROCTORVILLE, OHIO 45669 ARCEL-ID 18-013-1211.000 ARKER, DONALD R. AND EVELYN 013 C/O CITYFED MORTGAGE COMPANY ATTM TAX DEPARTMENT 30 WARDER STREET SPRINGFIELD, OHIO 45501 PARCEL-ID 18-013-1213.000 CAPPER, DONALD R. AND EVELYN 013 C/O CITYFED MORTGAGE COMPANY ATTM TAX DEPARTMENT 30 WARDER STREET SPRINGFIELD, OHIO 45501 PARCEL-ID 18-013-1213.000 CAPPER, DONALD R. AND EVELYN 013 C/O CITYFED MORTGAGE COMPANY ATTM TAX DEPARTMENT 30 WARDER STREET SPRINGFIELD, OHIO 45501 PARCEL-ID 18-013-1214.000 EWIS, JACK & SANDRA C/O JACK LEE & SANDRA K. LEWIS 010 C/O BANCCHIO MORTGAGE COM. 51 NORTH HIGH STREET COLUMBUS, OHIO 43251 PARCEL-ID 18-013-1215.000 PEMBERTON, JOSEPH & DEBORAH L. RT. 4 BOX 67B PROCTORVILLE, OHIO 45669	LAWRENCE COUNTY RE. AX DISTRICT 18-ROME TWP-FAIRLAND DESCRIPTION LAND IMPROVEMENTS TOTAL VALUE ANDEL COURT S D 0000.00A RES USE CODE 510 1.890 21,620 23,510 -00-00 LOT 9 ANDEL COURT S D 0000.00A RES USE CODE 510 1.890 15,060 16,950 HOMESITE VALUE LISTED BELOW 1.890 15,060 16,950 -00-00 LOT 10 ANDEL COURT S D 0000.00A RES USE CODE 510 1.890 18,790 20,680 HOMESITE VALUE LISTED BELOW 1.890 18,790 20,680 -00-00 LOT 11 ANDEL COURT S D 0000.00A RES USE CODE 500 1.810 00 1,810 -00-00 LOT 13 ANDEL COURT SD SOUTHERN 25' ONLY 0000.00A RES USE CODE 500 640 00 640 -00-00 LOT 14 ANDEL COURT S D 0000.00A RES USE CODE 510 1,810 15,660 17,470 HOMESITE VALUE LISTED BELOW 1,810 15,660 17,470 HOMESITE VALUE LISTED BELOW 1,810 15,660 17,470 -00-00 LOT 15 ANDEL COURT S D 0000.00A RES USE CODE 510 2,090 16,190 18,280 HOMESITE VALUE LISTED BELOW 1,810 15,660 17,470 0000.00A RES USE CODE 510 2,090 16,190 18,280 -00-00 LOT 16 ANDEL COURT S D 0000.00A RES USE CODE 510 2,090 16,190 18,280 -00-00 LOT 16 ANDEL COURT S D 0000.00A RES USE CODE 510 2,090 16,190 18,280 -00-00 LOT 16 ANDEL COURT S D 0000.00A RES USE CODE 510 2,090 22,580 24,670	James M. JJ/1 R& 4 Boton Roger A. 4 Berer	ECIAL ASSES	PENALTY PENALTY	01/20/	INTEREST 89 PA	GE NO 252	25	

OWNER'S NAME	AX DISTRICT 18-ROME TWP-FAIRLAND DESCRIPTION			01/20/89	PAGE NO	2526
MAILING ADDRESS	LAND IMPROVEMENTS TOTAL VALUE	TAXES CHARGED	DECEMBER TAXES PENALTY	JUNE TAXES PENAI	LTY TOTAL DELINQUENT	C.D. DATE MEMO
RT. 4 BOX 67	0000.00A RES USE CODE 510					
PROCTORVILLE, OHIO 45669 ARCEL-ID 18-013-1217.000	2,090 14,750 16,840					No. Construction
	HOMESITE VALUE LISTED BELOW					
0-28-88 231.55	2,090 14,750 16,840					
ADE, MILCRED J. RT. 4 BOX 65	-00-00 LOT 18	275 LeNADE De	a jumpus 1			
ROCTORVILLE, OHIO 45669-000	ANDEL COURT S D 0000.00A RES USE CODE 510	one rearrant ser.	Conternation (	a		
RCEL-ID 18-013-1218.000	2,090 17,060 19,150	075 LeNAPPE DR. HELEN UO	Neasterno	CERT		
	HOMESITE VALUE LISTED BELOW 2,090 17,060 19,150		NR CLENG	The second second		
TCHEM, ALBERT E. SR. OR LEOR		• • • • • • • • • • • • • • • • • • • •	•••••			
AND MITCHEM, PAMELA	ANDEL COURT 0000.00A RES USE CODE 510	The second second				
ROCTORVILLE, OHIO 45669 RCEL-ID 18-013-1219.000						~
	HOMESITE VALUE LISTED BELOW					
	2,090 12,960 15,050					
MITCHEM, PAMELA	UNION ROME SUB SEWER ASSESSMEN T					
ROCTORVILLE, OH 45669	RES USE CODE 500					
RCEL-ID 18-013-1219.222	00 00 00					
WEN, CARL E. & DONNA S.	-00-00 LOT 20					
T. 4 BOX 61	ANDEL COURT S D					
ROCTORVILLE, OHIO 45669 RCEL-ID 18-013-1220.000	0000.00A RES USE CODE 510					
	2,090 13,660 15,750 HOMESITE VALUE LISTED BELOW					
	2,090 13,660 15,750					
DD, CHARLES L. & MARJORIE L. T. 4	-00-00 LOT 21 ANDEL COURT S D	Davio + Dana /	(4.0)		R+4	Boy 58B
ROCTORVILLE, OHIO 45669-000 RCEL-ID 18-013-1221.000	0000.00A RES USE CODE 500	Deire	Wind Ma	14	Proc	torville, Ch
	2,090 00 2,090	DAVID + Lonna /	tokins 11(A	thew may	lickis wag	xcn
T 4 BOX 58	-00-00 LOT 22 ANDEL COURT S D					
ROCTORVILLE OHIO 45669 RCEL-ID 18-013-1222.000	0000.00A RES USE CODE 510					
	2,090 22,910 25,000 HOMESITE VALUE LISTED BELOW					
	2,090 22,910 25,000					
NNIN, CTTC W. & MARY JANE	-00-00 LOT 23					
ROCTORVILLE, OHIO 45669-000	ANDEL COURT SD 0000.00A RES USE CODE 510	18				
RCEL-ID 18-013-1223.000	2,090 20,250 22,340					
	HOMESITE VALUE LISTED BELOW 2,090 20,250 22,340					
	LOT 24 ANDEL COURT SD LESS W1/	•••••••••••		••••••	••••	
CONCE D. & CAROL A.	COL 24 MIDLE COURT SD LESS WIT					
					The second	
G					1	
					TAX YEAR 1	988
TAX RATES DO	GENERAL TAX LIST	AND DUPLICA OF REAL	ND PUBLIC UTILITY PE	OPERTY		
A/R RED FACTOR 04.0546	GENERAL TAX LIST LAWRENCE COUNTY RE TAX DISTRICT 18-ROME TWP-FAIRLAND	EAL ESTATE TAXES AND SI	AND PUBLIC UTILITY PF PECIAL ASSESSMENTS	OPERTY 01/20/89	INTEREST RATE PAGE NO 2	
A/R RED FACTOR 04.0546 OTH RED FACTOR 05.2538	LAWRENCE TAX DISTRICT 18-ROME TWP-FAIRLAND DESCRIPTION	EAL ESTATE TAXES AND SI	DECEMBER DENALTY	01/20/89	INTEREST RATE PAGE NO 2	
A/R RED FACTOR 04.0546 OTH RED FACTOR 05.2538	LAWRENCE COUNTY RE TAX DISTRICT 18-ROME TWP-FAIRLAND	EAL ESTATE TAXES AND SI S.D.	PECIAL ASSESSMENTS	01/20/89	INTEREST RATE PAGE NO 2	с.р. исио
A/R RED FACTOR 04.0546 OTH RED FACTOR 05.2538 OWNER'S NAME MAILING ADDRESS	LAWRENCE TAX DISTRICT 18-ROME TWP-FAIRLAND DESCRIPTION	EAL ESTATE TAXES AND SI S.D.	DECEMBER DENALTY	01/20/89	INTEREST RATE PAGE NO 2	с.р. исио
A/R RED FACTOR 04.0546 OTH RED FACTOR 05.2538 OWNER'S NAME MAILING ADDRESS 022 C/D TRANSAMERICA	LAWRENCE TAX DISTRICT 18-ROME TWP-FAIRLAND DESCRIPTION	EAL ESTATE TAXES AND SI S.D. TAXES CHARGED	DECEMBER DENALTY	01/20/89	INTEREST RATE PAGE NO 2	с.р. исио
A/R RED FACTOR 04.0546 OTH RED FACTOR 05.2538 OWNER'S NAME MAILING ADDRESS 022 C/O TRANSAMERICA REAL ESTATE TAX SERVICE 6600 BUSCH BLVD, SUITE 221	LAWRENCE TAX DISTRICT 18-ROME TWP-FAIRLAND DESCRIPTION LAND IMPROVEMENTS TOTAL VALUE	EAL ESTATE TAXES AND SI S.D. Taxes charged	DECEMBER DENALTY	01/20/89	INTEREST RATE PAGE NO 2	с.р. исио
A/R RED FACTOR 04.0546 OTH RED FACTOR 05.2538 OWNER'S NAME MAILING ADDRESS 022 C/O TRANSAMERICA REAL ESTATE TAX SERVICE 6600 BUSCH BLVD,SUITE 221 COLUMBUS. OHIO 43229	LAWRENCE COUNTY RE TAX DISTRICT 18-ROME TWP-FAIRLAND DESCRIPTION LAND IMPROVEMENTS TOTAL VALUE 2 RES USE CODE 500	EAL ESTATE TAXES AND SI S.D. Taxes charged	DECEMBER DENALTY	01/20/89	INTEREST RATE PAGE NO 2	с.р. исио
A/R RED FACTOR 04.0546 OTH RED FACTOR 05.2538 OWNER'S NAME MAILING ADDRESS 022 C/O TRANSAMERICA REAL ESTATE TAX SERVICE 6600 BUSCH BLVD, SUITE 221 COLUMBUS. OHIO 43229 ARCEL-ID 18-013-1224.000	LAWRENCE COUNTY RE TAX DISTRICT 18-ROME TWP-FAIRLAND DESCRIPTION LAND IMPROVEMENTS TOTAL VALUE 2 RES USE CODE 500	EAL ESTATE TAXES AND SI S.D. Taxes charged	DECEMBER DENALTY	01/20/89	INTEREST RATE PAGE NO 2	с.р. исио
A/R RED FACTOR 04.0546 OTH RED FACTOR 05.2538 OWNER'S NAME MAILING ADDRESS 022 C/O TRANSAMERICA REAL ESTATE TAX SERVICE 6600 BUSCH BLVD,SUITE 221 COLUMBUS. OHIO 43229 ARCEL-ID 18-013-1224.000	LAWRENCE TAX DISTRICT 18-ROME TWP-FAIRLAND DESCRIPTION LAND IMPROVEMENTS TOTAL VALUE 2 RES USE CODE 500 2,090 00 2,090	EAL ESTATE TAXES AND SI	DECEMBER DENALTY	01/20/89	INTEREST RATE PAGE NO 2	с.р. исио

6

6

AUDREE, GEORGE D. & CAROL A.	-00-00 LOI 25			
022	ANDEL COURT S D			
JO TRANSAMERICA	0000.00A RES USE CODE 500			
THE FOTATE THE CEDUICE				
5600 BUSCH BLVD, SUITE 221	2,140 00 2,140	/		
COLUMBUS. OHIO 43229				
10001 10 19-013-1225.000				
AUDREE, GEORGE O. & CAROL A.	-00-00 LUI 20			
022	ANDEL COURT S D		the second s	
C/D TRANSAMERICA	0000.00A RES USE CODE 510			
6600 BUSCH BLVD, SUITE 221	2,140 32,750 34,890			
COLUMBUS. OHIO 43229	1		and the second se	
ARCEL-ID 18-013-1226.000				
·····				
ERRY, WILLIAM E. & THELMA L.				
	0000.15A RES USE CODE 501			
PROCTORVILLE, UHIO 49009				
ARCEL-ID 18-013-1227.000	110 00 110	5		
- ITCTED A	15-01-22 28- 730 PT N PT E END			
RT. 1 BOX 685	OF STATE RT LESS .32 = .68 AC			
COCTORVILLE. OHIO 45669-000	RES USE CODE 501	4		
ARCEL-ID 18-013-1228.000	1 50			
ARCEL-10 10 011	1,500 00 1,500	)		
	THE TOTAL A LESTER		and the second	
8-30-88 SPLIT FROM 18-013-122	8.000 BIAS, JOHN M. & HESTER A		and the second se	
0 50 00 1				
	15 01 22 29- 730 PT N PT E END			
IAS, JOHN M. & HESTER A.	15-01-22 28- 730 PT N PT E END OF STATE RT			
RT. 1 BOX 685	OF STATE KI RES USE CODE 50			
OPOCTORVILLE, OHIO 45669-000	0001.00A RES USE CODE 501			
ARCEL-ID 18-013-1228.000	00 00 00	0		
	DO DOD DIAS, JOHN M. & HESTER	A.		
8-30-88 SPLIT TU 18-013-12	28.000 BLAS, SUMMERY & DELORES	J		
18-30-88 SPLIT TO 18-015 12	0.001			
	15-01-22 28- 730 PT N PT E END			
TONY & DELORES JUNE I	15-01-22 28- 730 PT N PT E END			
ARAGON, TONY & DELORES SOME .	OF STATE RT PT 0.32 ACRES			
JPKINS	RES USE CODE SUI	1		
ADDOCTORVILLE, OHIO 45669	71/			
PARCEL-ID 18-013-1228.001	710 00 710	,		
ARCEL-ID IS OIS				
20-88 SPITT FROM 18-013-12	28.000 BIAS, JOHN M. & HESTER			
18-30-00 31211 1111				

Image: A construct of the function of t	NAME         NAME <th< th=""><th>OWNER'S NAME MAILING ADDRESS</th><th>DESC LAND IMPROVE</th><th>RIPTION</th><th>TAXES CHARGED</th><th>DECEMBER</th><th>PENALTY</th><th>01/20/8</th><th>Trice</th><th>NO 2528</th><th>-</th></th<>	OWNER'S NAME MAILING ADDRESS	DESC LAND IMPROVE	RIPTION	TAXES CHARGED	DECEMBER	PENALTY	01/20/8	Trice	NO 2528	-
Rit - & Box 72         and Trible V 59° Lext."         and Trible V 59° Lext."           Middle - Distance - State - Distance - Dis	Rit - 4 Bas 72         Submit Set 72           MicEl-10 11-013-1230.000         11/20		IMPROVI	TOTAL VALUE		TAXES	T ENAL IY	TAXES	DELINQU		MEMO
Rit - & Box 72         and Trible V 59° Lext."         and Trible V 59° Lext."           Middle - Distance - State - Distance - Dis	Rit - 4 Bas 72         Submit Set 72           MicEl-10 11-013-1230.000         11/20				Martin States						
MICLEVISIALS ONLDS .0000       000.000       RES USE CODE 310         MICLEVISIALS ONLDS .0000       MICLES .0000       11.200         MICLEVISIALS .0010       MICLES .0010       MICLES .0010         MICLES .0012       MICLES .0010       MICLES .0010       MICLES .0010         MICLES .0012       MICLES .0010       MICLES .0010       MICLES .0010       MICLES .0010         MICLES .0012       MICLES .0010       MICLES .0010       MICLES .0010       MICLES .0010       MICLES .0010         MICLES .0012       MICLES .0010       SS00       MICLES .0010       MICLES .0010       MICLES .0010       MICLES .0010         MICLES .0010       SS00       MICLES .0010       MICLES .0010       MICLES .0010       MICLES .0010         MICLES .0010       SS00       MICLES .0010       MICLES .0010       MICLES .0010       MICLES .0010         MICLES .0010       MICLES .0010       MICLES .0010       MICLES .0010       MICLES .0010       MICLES .0010         MICLES .0010       MICLES .0010       MICLES .0010       MICLES .0010       MICLES .0010       MICLES .0010         MICLES .0010       MICLES .0010       MICLES .0010       MICLES .0010       MICLES .0010       MICLES .0010         MICLES .0010       MICLES .0010       MICLES .0010	MICH 101 LE, 0110, 136407         0000-004         RES USE CODE 131           IL-220, 1000         IL-220, 1000         IL-220, 1000         IL-220, 1000           IL-220, IL-200, IL		-00-00 LOT 12	ANDEL COURT SD		•••••	•••••••	••••••	•••••		
Implication	Indext 2000										
1.1200       10.000       10.730       10.730       10.730         1.120       1.100       1.100       1.100       1.100       1.100         1.120       1.110       0.1110       1.110       1.100       1.100         1.120       0.000.000       1.110       1.100       1.100       1.100         1.120       0.000.000       1.110       1.100       1.100       1.100         1.120       0.000.000       1.110       1.100       1.100       1.100         1.120       0.000.000       1.110       1.100       1.100       1.100         1.120       0.000.000       1.110       1.100       1.100       1.100         1.120       0.000.000       1.110       1.100       1.100       1.100         1.120       0.000.000       1.110       1.100       1.100       1.100         1.120       0.000.000       1.100       2.100       2.100       1.100       1.100         1.120       1.100       1.100       1.100       1.100       1.100       1.100       1.100         1.120       1.100       1.100       1.100       1.100       1.100       1.100       1.100       1.100       1.1000	ALLER A BLUE SALES AND TO LODGE SO THE SECOND SO	10-013-1250.000									
AREAL ADD STATE AND TO THE ADD THE ADD THE ADD TO THE ADD THE	ARC: 4. DOX 7. ANY MICHTORY BLEE, DUIDS, 45407       Image France	A REAL PROPERTY AND ADDRESS OF ADDRE				1.					
Number 12         Number 12 <t< td=""><td>Number 10         Note 11         Note 11</td><td>ARKER, AGNES MARY</td><td></td><td></td><td></td><td></td><td></td><td></td><td></td><td></td><td></td></t<>	Number 10         Note 11	ARKER, AGNES MARY									
ARCEL-12         L-0-12 (2 + - 0.5 - 123)         Loss         Loss <thloss< th="">         Loss         Loss         <t< td=""><td>ARCEL-10: 14-015-1231.000       11.170       00       11.170         ARCEL-10: 12-1232.000       11.170       00       00       00         MECL-10: 12-1232.000       120       000.03A       RESUSE CODE S00       70.0765 pll, +50116 A, Low Pg1         MECL-10: 12-1232.000       120 × 120 × 100 × 100       120 × 120 × 100 × 100       120 × 120 × 100 × 100       120 × 120 × 100 × 100         MECL-10: 12-1232.000       120 × 120 × 100 × 100 × 100       120 × 120 × 100 × 100 × 100       120 × 120 × 100 × 100 × 100       120 × 120 × 100 × 1</td><td></td><td>NORTHERLY 45' C</td><td>INLY</td><td></td><td></td><td></td><td></td><td></td><td></td><td></td></t<></thloss<>	ARCEL-10: 14-015-1231.000       11.170       00       11.170         ARCEL-10: 12-1232.000       11.170       00       00       00         MECL-10: 12-1232.000       120       000.03A       RESUSE CODE S00       70.0765 pll, +50116 A, Low Pg1         MECL-10: 12-1232.000       120 × 120 × 100 × 100       120 × 120 × 100 × 100       120 × 120 × 100 × 100       120 × 120 × 100 × 100         MECL-10: 12-1232.000       120 × 120 × 100 × 100 × 100       120 × 120 × 100 × 100 × 100       120 × 120 × 100 × 100 × 100       120 × 120 × 100 × 1		NORTHERLY 45' C	INLY							
ARREAL SLOBE MARY	ANALY 2014         Control         Control         Control           Refer, ALMAY 144         Control										
ARCES, ARVS MAY MORE TO ALL ALL ALL ALL ALL ALL ALL ALL ALL AL	ARKER, ARKIS MARY       -00-00 ANDEL COURT 30. DOT 12 10 8.204         MOREL-10 18-01-122,0007       -00-00 ANDEL COURT 30. DOT 12 10 8.204         MOREL-10 18-01-122,0007       -00-00 ANDEL COURT 30. DOT 12 10 8.204         MOREL-10 18-01-122,0007       -00-00 ANDEL COURT 30. DOT 12 10 8.204         MOREL-10 18-01-122,0007       -00-00 ANDEL COURT 30. DOT 12 10 000.404         MOREL-10 18-01-122,0007       -00-00 ANDEL COURT 30. DOT 12 10 000.404         MOREL-10 18-01-122,0007       -00-00 ANDEL COURT 30. DOT 12 10 000.404         MOREL-10 18-01-120,0007       -00-00 ANDEL COURT 30. DOT 12 10 000.404         MOREL-10 18-01-1400.0007       -00-00 ANDEL COURT 30. DOT 14 4,370         MOREL-10 18-01-1400.0007       -00-00 ANDEL COURT 30. DOT 14 4,470         MOREL-10 18-01-1400.0007       -00-00 ANDEL COURT 30. DOT 14 4,470         MOREL-10 18-01-1400.0007       -00-00         MOREL-10 18-01-150.0007       -00-00         MOREL-10 18-01-150.0007       -00-00         MOREL-10 18-01-150.0007       -00-00         MOREL-10 18-000.0000       -00-00		1,170	00 1,170							
No. T. BUN L/2, MILD         MED	Single Shift Age         Plug 30A         RES USE CODE 500         James M. 4 Suite A. Low M.           Sames M. 4 Suite A. Low M.         Sames M. 4 Suite A. Low M.         Modeled           Sames M. 4 Suite A.         Sames M. 4 Suite A. Low M.         Modeled           Sames M. 4 Suite A.         Sames M. 4 Suite A. Low M.         Modeled           Sames M. 4 Suite A.         Sames M. 4 Suite A.         Sames M. 4 Suite A.           PROCINVILLE, OHIO 5560         Sames M. 4 Suite A.         Sames M. 4 Suite A.           PROCINVILLE, OHIO 5560         Sames M. 4 Suite A.         Sames M. 4 Suite A.           PROCINVILLE, OHIO 5560         Sames M. 4 Suite A.         Sames M. 4 Suite A.           PROCINVILLE, OHIO 5560         Sames M. 4 Suite Code Su	ARKER, AGNES MARY	-00-00 ANDEL	OURT SD LOT 12	•••••••••••••••••••••	••••••					
ARCEL-10 18-012-1232.000       500       500       50       50         State       State       State       State       State       State         MISE ST.       State       State       State       State       State       State         MISE ST.       State	AMAGELE-10 18-013-1232.000         SNO 00 050         SNO 00 550           SNO 00 050         SNO 00 550         SNO 00 550           SNO 00 050         SNO 00 550         SNO 00 550           SNO 00 050         SNO 00 550         SNO 00 550           SNO 00 150         SNO 00 550         SNO 00 550           SNO 00 150         SNO 00 550         SNO 00 550           SNO 00 150         SNO 00 550         SNO 00 550           SNO 00 150         SNO 00 550         SNO 00 550           SNO 00 150         SNO 00 544         RESUSE CODE 510           SNO 01 150         SNO 00 544         RESUSE CODE 501           SNO 01 150         SNO 00 540         SNO 00 540           SNO 01 150         SNO 00 540         SNO 00 540           SNO 01 150         SNO 00 540         SNO 00 540           SNO 01 150         SNO 00 540         SNO 00 540           SNO 01 150         SNO 00 540         SNO 00 540           SNO 01 150         SNO 00 540         SNO 00 540           SNO 01 150         SNO 00 540         SNO 00 540           SNO 01 150         SNO 00 540         SNO 00 540           SNO 01 150         SNO 00 540         SNO 00 540           SNO 00 540         SNO 00 540 </td <td>R. 4 BOX 72</td> <td>PT N 20'</td> <td></td> <td></td> <td></td> <td></td> <td></td> <td></td> <td></td> <td></td>	R. 4 BOX 72	PT N 20'								
LUTY: LENNIS N. 'L NEBICA D. NT. 4. 802 103 MACE J. NT. 4. 803 103 MACE J. MACE J. MACE J. MACE J. MACE J. MACE	Litter, etcomest, et a Redecta D.         Los to a         Los to a         Los to a           ATL & BOX 163         Los to a         Los to a         Los to a         Los to a           ARCEL-10 18-013-1500.000         Joso 21,000 24,420         Los to a         Los to a         Los to a           ARCEL-10 18-013-1500.000         Joso 21,000 24,420         Los to a         Los to a         Los to a           RECEL-10 18-013-1500.000         HULLE LISTED BELOW         Joso 24,420         Los to a         Los to a           RECEL-10 18-013-1600.000         HULLE LISTED BELOW         Joso 24,420         Los to a         Los to a           RECEL-10 18-013-1600.000         HULLE LISTED BELOW         Joso 20         Joso 24,420         Los to a         Los to a           HILLEY, CINDLE MAILA E TOW ALS-012/22-729,730 FT         Los to a         Los to a         Los to a         Los to a           KCL         Los to a         Joso 200         Joso 22,220         Los to a         Los to a         Los to a           KCL         Los to a         Joso 21,220         Joso 21,220         Los to a         Los to a         Los to a           KCL         Los to a         Joso 21,220         Joso 21,220         Los to a		FILL FILL		James M. 45011	EALLON	107				
LIFF: GEMIS R. C RESECA D. Gan ALSE 31. MAGENIS R. C RESECA D. JS 00. ALSE 31. MAGENIS R. C RESEARCA D. JS 00. ALSE 31. MAGENIS R. C RESEARCA D. JS 00. ALSE 32. MAGENIS R. C RESEARCA D. JS 00. ALSE 30. MAGENIS R. C RESEARCA D. MAGENIS R. C RESE	LIFF: EXAMIS 5. 6 REACCA D. 19-01-22 28-730 FT N CEN. PT. NACEL-10 18-013-1500.000 ARCEL-10 18-013-1501.000 ARCEL-10 18-013-1502.000 ARCEL-10 18-000-100-100-100-100-100-100-100-100-1		530	00 530		12-10-10-10-10-10-10-10-10-10-10-10-10-10-					
NI - & 803 103 PROCINC NULLE, D. NID - 95607 ARCEL-10 18-013-1300.000 ARCEL-10 18-013-1300.00	Ni + 8: 03: 103       129 × X 168"         PROCIENTLE, UNIO +56.00       3,340 21,000 24,420         ARCEL-10 18-013-1300.000       3,340 21,000 24,420         SH, * 8: 00X 13       15-01-22: 26-720 FT.         OUXI-034 RES USE CODE 501       15-01-22: 26-720 FT.         USI 000-048 RES USE CODE 501       15-01-22: 26-720 FT.         USI 000-048 RES USE CODE 501       15-01-22: 26-720 FT.         USI 000-048 RES USE CODE 501       15-01-22: 26-720 FT.         USI 000-048 RES USE CODE 501       15-01-22: 26-720 FT.         USI 000-048 RES USE CODE 501       15-01-22: 26-720 FT.         USI 000-048 RES USE CODE 501       15-01-22: 26-720 FT.         USI 000-048 RES USE CODE 501       15-01-22: 26-720 FT.         USI 000-048 RES USE CODE 501       2.250         USI 001-048 RES USE CODE 501       2.090         USI 01-013-1500.000       15-01-22: 26-720; 730 PT.         RA ED SA 600       000.067A RES USE CODE 511         PARSE MARCE 01 18-013-1500.000       15-01-22: 26-720; 730 PT. <t< td=""><td>IFF, DENNIS R. &amp; REBECCA D.</td><td>15-01-22 28-730</td><td>PT N CEN. PT.</td><td>••••••</td><td>•••••</td><td>••••••</td><td>•••••</td><td></td><td></td><td></td></t<>	IFF, DENNIS R. & REBECCA D.	15-01-22 28-730	PT N CEN. PT.	••••••	•••••	••••••	•••••			
PROCTORVILLE, OHTO 45660 PROCTORVILLE, OHTO	PROCTORVILLE, OHIO 45669 RRCE-10 18-013-1300.000 3,340 21,080 24,420 HORV, HILLIAM E. 6 THELMA L. 15-01-22 28-730 PT. SACEL-10 18-013-1400.000 RECURSTILE VALUE LISTED BELOW 4,350 2,000 4,470 HORCITEVILLE COUNTY ALLIAM E. 6 THELMA L. 15-01-22 28-730 PT. TACL C. COUNTY ALLIAM E. 6 THELMA L. 15-01-22 28-730 PT. TACL C. COUNTY ALLIAM E. 6 THELMA L. 15-01-22 28-729,730 PT. TACL C. COUNTY ALLIAM E. 6 LINGA 8.1 000.000 HILLY ACK 6 LINGA RES USE CODE 501 2,250 00 2,250 ACCEL-10 18-013-1501.000 RES USE CODE 501 2,250 00 2,250 ACCEL-10 18-013-1501.000 RES USE CODE 511 RES USE CODE	AT. 4 BOX 163 AISER ST.	125' X 168'								
Prode         Prod         Prode         Prode <thp< td=""><td>HOMESTIE VALUE LISTED BELOW         24,420         1         <th1< th=""> <th1< th="">         1         <th< td=""><td>ROCTORVILLE, OHIO 45669</td><td></td><td></td><td></td><td></td><td></td><td></td><td></td><td></td><td></td></th<></th1<></th1<></td></thp<>	HOMESTIE VALUE LISTED BELOW         24,420         1 <th1< th=""> <th1< th="">         1         <th< td=""><td>ROCTORVILLE, OHIO 45669</td><td></td><td></td><td></td><td></td><td></td><td></td><td></td><td></td><td></td></th<></th1<></th1<>	ROCTORVILLE, OHIO 45669									
Non-You Shillsh E.Y. THELMA LL       D-01-22 28-735 JY 20 Sec Cope Sol       D-01-22 28-735 JY 20 Sec Cope Sol         PROCTOVILLE, ONIC 45669       AREA USE COPE Sol       D-01-22 28-735 JY 20 Sec Cope Sol         PROCTOVILLE, ONIC 45669       AREA USE COPE Sol       D-01-22 28-735 JY 20 Sec Cope Sol         COLUMNOS (CHORE COPE)       280 D SEC COPE Sol       D-01-22 28-735 JY 20 Sec Cope Sol         COLUMNOS (CHORE COP)       2250 D SEC COPE Sol       D-01-22 28-735 JY 20 Sec Cope Sol         COLUMNOS (CHORE COP)       22250 D 2 2.250       D-01-22 28-735 JY 20 Sec Cope Sol         COLUMNOS (CHORE COP)       2250 D 2 2.250       D-01-22 28-735 JY 20 Sec Cope Sol         COLUMNOS (CHORE COP)       2250 D 2 2.250       D-01-22 28-735 JY 20 Sec Cope Sol         COLUMNOS (CHORE COP)       2250 D 2 2.250       D-01-22 28-735 JY 20 Sec Cope Sol         COLUMNOS (CHORE COP)       2250 D 2 2.250 JY 10 SPT       TAKET A TAKE JY 20 Sec Cope Sol         COLUMNOS (CHORE COP)       2200 A 7.10 D 0-400       D-01-22 28-735 JY 30 SPT         CORE CHORE COP COP COPE A AREA USE COPE Sol       D-01-22 28-729 JY 30 SPT         CORE CHORE AND PUBLIC UTUTY PROCEDENT TAKE JY 20 Sec Cope Sol       D-01-22 28-729 JY 30 SPT         CORE CHORE AND PUBLIC UTUTY PROCEDENT TAKES AND PUBLIC UTUTY PROCE	NOTE: VILLEND 10: STRELMA L: PROCINCYVILLE, ONIC - 5566 ARECE-10 18-013-100.000       000109X 280 54.670 HURESTE VALUE LISTED BELOW (-,70)         HILEY. CINDLE MARIA L: TONY ALS-01-22 28-729, 730 PT TAGL TO UNCESSING - 2.20 0.0 2,200 HURESTE VALUE LISTED BELOW (-,70)       1000.100X 40.670 HURESTE VALUE LISTED BELOW (-,70)         ANACCHIO NORTGAGE CON- BILOW AND STREET COLUMBYS, CHIO 1000.000, 647 MES USE CODE 501 2,250 0.0 2,250 HURESTE VALUE LISTED BELOW (-,70)       1000.100X 40.670 1000.000         JUL, BILLY MAKE & LINAA NG CEL TO 18-013-1500.000 HURESTE VALUE LISTED BELOW (-, 510 0.000.074 MES USE CODE 511 2,090 6,710 10,600 PROCINCEVILLE, ONID ARECE-10 18-013-1500.000 HURESTE VALUE LISTED BELOW (-, 530 11,970 13,500 HURESTE VALUE LISTED BELOW (-, 530 11,970 13,500		HOMESITE VALUE	LISTED BELOW					1		
Pit. 4. 300.11       ODD.109A       RES USE COE 501         ARCEL:10       14-010-1400.0000       4,700       280       4,670         MILLY, CHOIE MARIA E TUNY       11-01-22 20-729, 730 PI       TAKI E       11-01       11-01         TAK T, 4. 000.000       1000-400 A RES USE COE 501       11-01       11-01       11-01         Store H MER F, 4. 000.000       1000-400 A RES USE COE 501       11-01       11-01       11-01         Store H MER F, 4. 000.000       1000-400 A RES USE COE 501       11-01       11-01       11-01         Store H MER F, 4. 000.000       10-01       11-01-22 20-729, 730 PI       11-01       11-01       11-01         Store H MER F, 4. 000.000       11-01-22 20-729, 730 PI       12-00       11-01       11-01       11-01       11-01         Store H MER F, 4. 000.000       11-01-22 20-729, 730 PI       12-00       11-01 </td <td>AF. 4. BCK 51       MCC 1491111       SOUL 094       RES USE CODE 501         MARCELLED 19-013-1600.000       MCRESTEE VALUE LISTED BELOW       4,670         MARCELLED 19-013-1600.000       MCRESTEE VALUE LISTED BELOW       4,670         MARCELLED 19-013-1600.000       MCRESTEE VALUE LISTED BELOW       4,670         MITLES, CINDLE MARIA &amp; TONY ALSO TAXANG       MCRESTEE VALUE LISTED BELOW       4,670         MOD       MCRESTEE VALUE LISTED BELOW       4,670         MCRESTEE VALUE LISTED BELOW       MCRESTEE VALUE LISTED BELOW       1000         MCRESTEE VALUE LISTED BELOW       10000,490       RES USE CODE 501       1000         MCRESTEE VALUE LISTED BELOW       12-250       000       2,250         MCRESTEE VALUE LISTED BELOW       12-000       2,250       1000         MULL, BILLY MAKK &amp; LINDA       15-01-22 28-729, 730 PT       10,000       10000,710       10,000         MCRESTEE VALUE LISTED BELOW       10000,710       10,000       10000,710       10,000       10000,710       10,000         MARCEL-10 18-013-1500.000       10300       1,5300       11,970       13,500       10000,710       10,000         MARCEL-10 18-013-1500.000       1-530       11,970       13,500       1010,000       17,0000       17,00000       17,00000</td> <td></td>	AF. 4. BCK 51       MCC 1491111       SOUL 094       RES USE CODE 501         MARCELLED 19-013-1600.000       MCRESTEE VALUE LISTED BELOW       4,670         MARCELLED 19-013-1600.000       MCRESTEE VALUE LISTED BELOW       4,670         MARCELLED 19-013-1600.000       MCRESTEE VALUE LISTED BELOW       4,670         MITLES, CINDLE MARIA & TONY ALSO TAXANG       MCRESTEE VALUE LISTED BELOW       4,670         MOD       MCRESTEE VALUE LISTED BELOW       4,670         MCRESTEE VALUE LISTED BELOW       MCRESTEE VALUE LISTED BELOW       1000         MCRESTEE VALUE LISTED BELOW       10000,490       RES USE CODE 501       1000         MCRESTEE VALUE LISTED BELOW       12-250       000       2,250         MCRESTEE VALUE LISTED BELOW       12-000       2,250       1000         MULL, BILLY MAKK & LINDA       15-01-22 28-729, 730 PT       10,000       10000,710       10,000         MCRESTEE VALUE LISTED BELOW       10000,710       10,000       10000,710       10,000       10000,710       10,000         MARCEL-10 18-013-1500.000       10300       1,5300       11,970       13,500       10000,710       10,000         MARCEL-10 18-013-1500.000       1-530       11,970       13,500       1010,000       17,0000       17,00000       17,00000										
PACCENTRICE, DIFLE, 04/CG, 3569 Rec:-10 10-013-1400,000 Rec:-10 10-013-1400,000 Rec:-10 10-012 Rec:-10 10-	PACCIONVILLE, OHIO 45669 RECEL-1D 18-01-1400,000 HULEVILLE, CINDIE MARIA C TONY AIS-01-22 20-729, 730 PT TACT C 100 C/O BARCCHIO MORTAGE CON- SI NORTH HIGE STREET COUMOUS, CHIO 4221 RACEL-1D 18-01-1500,000 RES USE CODE 501 C/O BARCCHIO MORTAGE CON- SI NORTH HIGE STREET COUMOUS, CHIO 4221 RACEL-1D 18-01-1500,000 RES USE CODE 511 HOMESTIFE VALUE LISTED BELOW 002 RACEL-1D 18-013-1500,000 HOMESTIFE VALUE LISTED BELOW 0050, 27,0 9, 0,710 10,600 HOMESTIFE VALUE LISTED BELOW 0050, 27,0 8,710 10,600 HOMESTIFE VALUE LISTED BELOW 1,530 11,970 13,500 HOMESTIFE VALUE LISTED BELOW 0050,27,0 RES USE CODE 511 ARCEL-10 18-013-1502,000 HOMESTIFE VALUE STREET 01,000 COUNTY PEAL ESTATE TAXES AND SPECIAL ASSESSMENTS 01,20,99 NUTEREST RATE 01,20,99 NUTEREST RATE 01,20,99 NUTEREST RATE 01,000 HOMESTIFE VALUE STREET 01,000 HOMESTIFE VAL	T. 4, BCX 51	15-01-22 28-730 0001.09A F	PT. RES USE CODE 501							
Homesite         Yulue Liste De Ecol         Yulue Liste De Ecol           WITLEY, CHOLE MARIA & TONY         10-01-22 30-729, 730 PT         100         10000         10000         1000         1000	HOMESITE VALUE LISTED BELOW         Control of the street										
HILEY, CLADIE MARIA & TONY ALS-01-22 20-729, 730 PT TOTO CO CO CO CO CO CO CO CO CO C	HILEY, CINDLE MARIA & TONY ALS-01-22 20-729, 730 PT         THACT C       000.00         C/D BANCHID MORTGAE COLON-60       RES USE CODE 501         C/D BANCHID MORTGAE COLON-60       2,250         OUL, FILLY ACK & LINDA       2,250         OUL, FILLY ACK & LINDA       15-01-22 20-729, 730 PT         RACEL-10 18-013-1500.000       15-01-22 20-729, 730 PT         RACEL-10 18-013-1500.000       15-01-22 20-729, 730 PT         RACEL-10 18-013-1501.000       8,710         PACTOR VILLE, OHIO       2,990         RACEL-10 18-013-1502.000       8,710         PACTOR VILLE, OHIO       2,990         RACEL-10 18-013-1502.000       8,710         PACTOR VILLE, OHIO       2,990         RACEL-10 18-013-1502.000       15-01-22 20-729, 730 PT.         RTX + B0X 52       0000.27A         PACTOR VILLE, OHIO       0000.27A         RACEL-10 10-013-1502.000       1,950         ARCEL-10 10-013-1502.000       1,950         ARCEL-10 10-013-1502.000       1,970         ARCEL-10 10-013-1502.000       1,970 </td <td></td> <td>HOMESITE VALUE</td> <td>LISTED BELOW</td> <td></td> <td></td> <td></td> <td></td> <td></td> <td></td> <td></td>		HOMESITE VALUE	LISTED BELOW							
LEN	LEN       TACT C       TACT C         010       TOUNTCACE CON.       2,250       00       2,250         ADBATH HICH STREE CON.       2,250       00       2,250       00       2,250         ARCEL-10 18-013-1500.000       15-01-22 28-729, 730 PT       70.00       70.00       70.00       70.00         ARCEL-10 18-013-1500.000       TRACT A       0000.67A       RES USE CODE 511       0000.67A       RES USE CODE 511         ARCEL-10 18-013-1501.000       2,090       8,710       10,800       10,800       10.000         PEARS, MARGUERITE       TACT B       0000.67A       RES USE CODE 511       10       10.000         RECEL-10 18-013-1501.000       2,200       8,710       10,800       10.000       13.500         PEARS, MARGUERITE       TRACT B       0000.27A       RES USE CODE 511       10       10       10         ARCEL-10 18-013-1502.000       1,330       11,970       13,500       10.000       11.970       13,500       10.000         HOMESTER VALUE LISTED BLOW       COUNTY REAL ESTATE TAXE AND DUPLICA OF REAL AND PUBLIC UTLITY PROPERTY       TAX YEAR       108.000         TAX RATES       COUNTY REAL ESTATE TAXES AND SPECIAL ASSESSMENTE       01/20/99       PAGE NO       2229         MOW										
C/O BARCCHIO HORITAGE CON- SI NORTH HIGH STREET       Zi 250       00       2,250         Si NORTH HIGH STREET       Zi 250       00       2,250         Si NORTH HIGH STREET       Zi 250       00       2,250         Si NORTH HIGH STREET       Si 2,250       00       2,250         Si NORTH HIGH STREET       Si 2,250       000       2,250         Si NORTH HIGH STREET       Si 2,250       0000.057A       RES USE CODE 511         Si NORTH HIGH STREET       Zi 2,000       ARE SU SE CODE 511       0000.057A         RECEL-10 18-013-1500,000       DODO.27A       RES USE CODE 511       0000.057A         RECEL-10 18-013-1502,000       II-970       13,500       II-970       13,500         RECEL-10 18-013-1502,000       II-970       13,500       II-970       II-970       II-970         ARCEL-10 18-013-1502,000       II-970       II-970       II-970       II-970       II-970       II-970         MARING ACCORD 0-2523       LAWRE	C/O BANCCHIO MORTGAGE COM- SI NORTH HIGH STREET       2:250       00       2:250         SI NORTH HIGH STREET       2:250       00       2:250         002       Si NORTH HIGH STREET       2:250       00       2:250         002       Si NORTH HIGH STREET       2:250       00       2:250         NARTH HIGH STREET       Si -01-22: 28-729; 730 0°T       10:800         702       Si -01-22: 28-729; 730 0°T       10:800         703       Si -01-22: 28-729; 730 0°T       10:800         704 Control Lie Ohio       2:090       8;710       10:800         705 Control Lie Ohio       0:000-07A       RES USE CODE 511       10:800         704 Control Lie, Ohio       0:000-07A       RES USE CODE 511       10:800         705 Control Lie, Ohio       0:000-27A       13:500       10:800         705 Control Die Contro Die Contrel Die Contre Die Control Die Control Die Cont	EN	TRACT C								
51 NORTH HIGH STREET ARCEL-10 18-013-1500.000       2,250       00       2,250         ULL, BILLY ARK & LINDA NO20 ARCEL-10 18-013-1500.000       15-01-22 28-729, 730 PT FACT A 0000-67A RES USE CODE 511       1       1         POCTORVILLE, OHTO ORACEL-10 18-013-1501.000       8,710       10,800       1       1       1         PROCTORVILLE, OHTO ORACEL-10 18-013-1502.000       8,710       10,800       1       1       1       1         PEARS, MAREQUERITE FRACE A 2090       8,710       10,800       1       1       1       1       1       1         PEARS, MAREQUERITE FRACE A 3000.271       BC000274       RES USE CODE 511       1 <td< td=""><td>51 NORTH HIGH STREET GOLUMBUS, ONLID       43251 ARCEL-10 18-013-1500.000       2,250       15-01-22 28-729, 730 PT TRACT       16-01-22 28-729, 730 PT TRACT       17-01-22 28-729, 730 PT TRACT       17-01-22 28-729, 730 PT TRACT       17-01-22 28-729, 730 PT TRACT       17-01-22 28-729, 730 PT TRACT       17-01-</td><td>/O BANCCHIO MORTGAGE COM.</td><td></td><td>RES USE CODE 501</td><td></td><td></td><td></td><td></td><td></td><td></td><td></td></td<>	51 NORTH HIGH STREET GOLUMBUS, ONLID       43251 ARCEL-10 18-013-1500.000       2,250       15-01-22 28-729, 730 PT TRACT       16-01-22 28-729, 730 PT TRACT       17-01-22 28-729, 730 PT TRACT       17-01-22 28-729, 730 PT TRACT       17-01-22 28-729, 730 PT TRACT       17-01-22 28-729, 730 PT TRACT       17-01-	/O BANCCHIO MORTGAGE COM.		RES USE CODE 501							
U02         TACT A         REACT A         RES USE CODE 511         Image: Control of the control	002         688         0000-67A         RES USE CODE 511         0000-67A         <	COLUMBUS, CHIC 43251	2,250	00 2,250				-			
U02         TACT A         REACT A         RES USE CODE 511         Image: Control of the control	002         688         0000-67A         RES USE CODE 511         0000-67A         <	JLL, BILLY MACK & LINDA	15-01-22 28-729	730 PT	••••••	•••••	••••••	•••••	•••••	••••	
PROCECTIVILLES ONTO ARCEL-10 18-013-1501.000 PDRESITE VALUE LISTE BELON 2.090 8.710 10,800 PDRESITE VALUE LISTE BELON 2.090 8.710 10,800 PDRESITE VALUE LISTE BELON 2.090 8.710 10,800 PDRESITE VALUE LISTE BELON ARCEL-10 18-013-1502.000 HORESITE VALUE LISTE BELON 1.530 11,970 13,500 HORESITE VALUE LISTE BELON 1.530 11,970 12,500 HORESITE VALUE LISTE BELON 1.530 11,970 12,500 HORESITE VALUE LISTE BELON 1.530 11,970 12,500 HORESITE ALL AND LISTE	PROCTORVILLE, OHIO ARCEL-ID 18-013-1501.000 PRASS, MARGUERITE RT. 4 B0X 52 PROCTORVILLE, OHIO ARCEL-ID 18-013-1502.000 PRASS, MARGUERITE RT. 4 B0X 52 PROCTORVILLE, OHIO ARCEL-ID 18-013-1502.000 HOMES ITE VALUE LISTED BELOM 1,530 11,970 13,500 HOMES ITE VALUE COUNTY REAL ESTATE TAXES AND SPECIAL ASSESSMENTS 01/20/19 TAX FAILESCO AR RED FACTOR 04.0546 OTH RED FACTOR 04.0546 OTH RED FACTOR 05.2538 TAX DISTRICT 18-ROME THP-FAIRLAND S.0. TAXES CHARGED C5.2538 TAX DISTRICT 18-ROME THP-FAIRLAND S.0. TAXES CHARGED C5.2538 TAX DISTRICT 18-ROME THP-FAIRLAND S.0. TAXES CHARGED C5.2538 TAXES COUNTY REAL ESTATE TAXES AND SPECIAL ASSESSMENTS 01/20/19 TAXES PENALTY TAXES PENALTY CTOTAL COUNTY CEAL ESTATE TAXES AND SPECIAL ASSESSMENTS 01/20/19 TAXES CHARGED C5.2538 TAX DISTRICT 18-ROME THP-FAIRLAND S.0. TAXES CHARGED C5.2538 TAXES COUNTY REAL ESTATE TAXES AND SPECIAL ASSESSMENTS 01/20/19 TAXES PENALTY TAXES PENALTY CTOTAL COUNTY CEAL ESTATE TAXES AND SPECIAL ASSESSMENTS 01/20/19 TAXES PENALTY TAXES PENALTY CTOTAL COUNTY CEAL ESTATE TAXES AND SPECIAL ASSESSMENTS 01/20/19 TAXES PENALTY TAXES PENALTY CTOTAL COUNTY CEAL ESTATE TAXES AND SPECIAL ASSESSMENTS 01/20/19 TAXES PENALTY TAXES PENALTY CTOTAL COUNTY CEAL ESTATE TAXES AND SPECIAL ASSESSMENTS 01/20/19 TAXES PENALTY TAXES PENALTY CTOTAL COUNTY CEAL ESTATE TAXES CHARGED TAXES TAXES PENALTY CTOTAL COUNTY TAXES PENALTY CTOTAL COUNTY TAXES PENALTY CTOTAL COUNTY TAXES CHARGED TAXES CHARGED TAXES CHARGED TAXES CHARGED TAXES CHARGED TAXES COUNTY TAXES PENALTY CTOTAL COUNTY COUNTY TAXES CHARGED TAXES CHA	002	TRACT A								
HOME SITE VALUE LISTED BELOW         HOME SITE VALUE LISTED BELOW           2:090 8:710         15-01-22 28-729, 730 PT.           TRACT B         TRACT B           PC0TORVILLE, OHD         0000.27A RES USE CODE S11           ARCEL-10 18-013-1502.000         1,930           HOMESTTE VALUE LISTED BELOW         1,930           HOMESTTE VALUE         GENERAL TAX LIST AND DUPLICA OF REAL AND PUBLIC UTILITY PROPERTY         TAX YEAR           TAX RATESTOR         1,930         1,970         1,970           TAX DISTRICT         IB-ROME TAX LIST AND DUPLICA OF REAL AND PUBLIC UTILITY PROPERTY         TAX YEAR           MAINNO ADDRESS         GENERAL TAX LIST AND DUPLICA OF REAL AND PUBLIC UTILITY PROPERT	HOME SITE         VALUE (1STED BE.0%)         Image: Stress of the stress	PROCTORVILLE, OHIO									
PERASS, MARGUERITE       15-01-22 28-729, 730 PT.         RT. 4, 80X 52       FRACT 8         PODOTRVILLE, OHIO       0009.27A         ARCEL-1D 18-013-1502.000       1,530         H1,970       13,500         HOMESITE VALUE LISTED BELOW       1,530         1,530       11,970       13,500         HOMESITE VALUE LISTED BELOW       1,530         1,530       11,970       13,500         HOMESITE VALUE LISTED BELOW       1,530         1,530       11,970       13,500         HOMESITE VALUE LISTED BELOW       1,530         AR RED FACTOR 04.0546       ELAWRENCE         COUNTY REAL ESTATE TAXES AND SPECIAL ASSESSMENT       01/20/89         INTEREST RATE       01/20/89         <	PERAS, MARQUERITE       15-01-22 28-729, 730 PT.         RI. 4, BOX 52       TRACT B         PROCTORVILLE, OHIO       ARCEL-ID 18-013-1502.000         ARCEL-ID 18-013-1502.000       1,530 11,970 13,500         HOMESITE VALUE LISTED BELON       1,530 11,970 13,500         HOMESITE VALUE LISTED BELON       1,530 11,970 13,500         TAX RATES       CENERAL TAX LIST AND DUPLICAL OF REAL AND PUBLIC UTILITY PROPERTY         TAX RATES       CENERAL TAX LIST AND DUPLICAL OF REAL AND PUBLIC UTILITY PROPERTY         TAX RATES       CENERAL TAX LIST AND DUPLICAL OF REAL AND PUBLIC UTILITY PROPERTY         TAX RATES       CENERAL TAX LIST AND DUPLICAL OF REAL AND PUBLIC UTILITY PROPERTY         TAX RATES       CENERAL TAX LIST AND DUPLICAL OF REAL AND PUBLIC UTILITY PROPERTY         TAX RATES       CENERAL TAX LIST AND DUPLICAL OF REAL AND PUBLIC UTILITY PROPERTY         TAX RATES       CENERAL TAX LIST AND DUPLICAL OF REAL AND PUBLIC UTILITY PROPERTY         TAX RATES       CONTRECT RATE TAXES AND SPECIAL ASSESSMENTS         OLZO/09       INTEREST RATE         PAGE NO 25253       CONTRECT BARGE         TAXES       MALING ADDRESS         OWNER'S NAME       CESCRIPTION         MALING ADDRESS       CESCRIPTION         TAXES       PENALTY         MALING ADDRESS       CESCRIPTION		HOMESITE VALUE	LISTED BELOW		-			Contraction of the		
RT. 4. B0X 52       TRACT B       0000.27A       RES USE CODE 511         ARCEL-ID 18-013-1502.000       1,530       11,970       13,500         HOMESTTE VALUE LISTED BELOW       1,530       11,970       13,500         HOMESTTE VALUE LISTED BELOW       1,530       11,970       13,500         HOMESTTE VALUE LISTED BELOW       1,530       11,970       13,500         TAX RATESTO       GENERAL TAX LIST AND DUPLICATION       TAX PARESTON         AR RED FACTOR 04.0546       LAWRENCE       GENERAL TAX LIST AND DUPLICATION FREAL AND PUBLIC UTILITY PROPERTY       TAX YEAR 1986         MALING ADDRESS       LAWRENCE       GENERAL TAX LIST AND DUPLICATION FREAL AND PUBLIC UTILITY PROPERTY       TAX YEAR 1986         OWNERY SNAME       TAX DISTRICT       18-0000 TAX AUE       TAXES CHARGED       01/20/89       INTEREST RATE TAXES OF A CONSTRUCT         OWNERY SNAME       TAX DISTRICT       18-ROME TAP-FAIRLAND SOL       TAXES CHARGED       02/20/89       INTEREST RATE TAXES       01/20/89       INTEREST RATE TAXES       000       2230         OWNERY SNAME       CONSTRUCT       18-000000       TAXES CHARGED       02/20/89       INTEREST RATE TAXES       01/20/89       INTEREST RATE TAXES       01/20/89       INTEREST RATE TAXES       01/20/89       INTEREST RATE TAXES       01/20/89       INTEREST	RT. 4       BOX 52       TRACT B       D000.27A       RES USE CODE 511         ARCEL-1D 18-013-1502.000       I.970       13,500       HOMESITE VALUE LISTED BELOW       I.970       13,500         HOMESITE VALUE LISTED BELOW       I.970       13,500       II.970       13,500       II.970       II.970       II.970         TAX FARED       COUNTY REAL ESTATE TAXES       COUNTY REAL ESTATE TAXES AND SPECIAL ASSESSMENTS       II.1020/89       II.1020/89       II.1020/89       II.1020/80       2529         TAX FARED FACTOR 04-0546       LAWRENCE       GENERAL TAX LIST AND DUPLICA OF REAL AND PUBLIC UTILITY PROPERTY       TAX YEAR 1988       II.1020/89       II.1020/80 </td <td></td>										
PROCTORVILLE, OHID ARCEL-ID 18-013-1502.000 HOHESIS.00 II.970 BL3,500 HOHESIS.00 II.970 BL3,500 HOHESIS.00 II.970 BL3,500 II.970 BL3,500 II.720 BL3,500 II.7	PROCTORVILLE, OHID ARCEL-ID 18-013-1502.000       0000.27A       RES USE CODE 511         1,530       11,970       13,500         HOMESITE VALUE LISTED BELOM 1,530       11,970       13,500         Interest and 1,530       Interest and 1,970       Interest and 1,970         Interest and 1,530       Interest and 1,970       Interest and 1,970         Interest and 1,970       Interest and 1,970       Interest and 1,970         Interest and 1			730 PT.					201201		
1,530       11,970       13,500         HOHESITE VALUE LISTED BELOW       13,500       1,930       11,970       13,500         1,530       11,970       13,500       1	1,330       11,970       13,500         HOHESITE VALUE LISTED BELOW       13,500         1,530       11,970       13,500         1,530       1,970       1,530         1,530       1,970       1,530         1,5	PROCTORVILLE, OHIO		RES USE CODE 511							
In 530         II,970         I3,500         In 500         In 500<	1,530       11,970       13,500       Image: constraint of the second										
A/R RED FACTOR 04.0546 OTH RED FACTOR 05.2538 LAWRENCE TAX DISTRICT 18-ROME TWP-FAIRLAND S.D. OWNER'S NAME MAILING ADDRESS DESCRIPTION LAND IMPROVEMENTS TOTAL VALUE TAXES CHARGED DECEMBER TAXES PENALTY JUNE TAXES PENALTY JUNE TAXES PENALTY JUNE TAXES PENALTY TOTAL DELINQUENT C.D. TOTAL VALUE HOFF MAN, ROBERT & VIRGINIA LIF 15-1-22 & 28 730 PT LESS 0.46A . BAL.0.20ACS. RES USE CODE 511 RT. 1 BOX 686 PROCTORVILLE, OHIO 45669-0000 930 00 930	A/R RED FACTOR 04.0546 OTH RED FACTOR 05.2538 LAWRENCE TAX DISTRICT 18-ROME TWP-FAIRLAND S.D. INTEREST RATE 18-ROME TWP-FAIRLAND S.D. INTEREST RATE 18-ROME TWP-FAIRLAND S.D. INTEREST RATE 18-ROME TWP-FAIRLAND S.D. INTEREST RATE 18-ROME TWP-FAIRLAND S.D. INTEREST RATE PAGE NO 2529 DECEMBER TAXES PENALTY JUNE TAXES PENALTY JUNE TAXES PENALTY DELINOUENT DATE DELINOUENT DATE C.D. DATE COUNTY REAL ESTATE TAXES AND SPECIAL ASSESSMENTS 01/20/89 INTEREST RATE PAGE NO 2529										
A/R RED FACTOR 04.0546 OTH RED FACTOR 05.2538 LAWRENCE TAX DISTRICT 18-ROME TWP-FAIRLAND S.D. OWNER'S NAME MAILING ADDRESS DESCRIPTION LAND IMPROVEMENTS TOTAL VALUE TAXES CHARGED DECEMBER TAXES PENALTY JUNE TAXES PENALTY JUNE TAXES PENALTY JUNE TAXES PENALTY TOTAL DELINQUENT C.D. TOTAL VALUE HOFF MAN, ROBERT & VIRGINIA LIF 15-1-22 & 28 730 PT LESS 0.46A . BAL.0.20ACS. RES USE CODE 511 RT. 1 BOX 686 PROCTORVILLE, OHIO 45669-0000 930 00 930	A/R RED FACTOR 04.0546 OTH RED FACTOR 05.2538 LAWRENCE TAX DISTRICT 18-ROME TWP-FAIRLAND S.D. INTEREST RATE 18-ROME TWP-FAIRLAND S.D. INTEREST RATE 18-ROME TWP-FAIRLAND S.D. INTEREST RATE 18-ROME TWP-FAIRLAND S.D. INTEREST RATE 18-ROME TWP-FAIRLAND S.D. INTEREST RATE PAGE NO 2529 DECEMBER TAXES PENALTY JUNE TAXES PENALTY JUNE TAXES PENALTY DELINOUENT DATE DELINOUENT DATE C.D. DATE COUNTY REAL ESTATE TAXES AND SPECIAL ASSESSMENTS 01/20/89 INTEREST RATE PAGE NO 2529										
A/R RED FACTOR 04.0546 OTH RED FACTOR 05.2538 LAWR ENCE TAX DISTRICT 18-ROME TWP-FAIRLAND S.D. OWNER'S NAME MAILING ADDRESS DESCRIPTION MAILING ADDRESS DESCRIPTION MAILING ADDRESS TOTAL VALUE HOFF MAN, ROBERT & VIRGINIA LIF 15-1-22 & 28 730 PT LESS 0.46A E EST (PAULEY, RICHARD, REM.) RT. 1 BOX 686 PROCTORVILLE, OHIO 45669-0000 PARCEL-ID 18-013-1600.000 930 00 930	A/R RED FACTOR 04.0546 OTH RED FACTOR 05.2538 LAWRENCE TAX DISTRICT 18-ROME TWP-FAIRLAND S.D. INTEREST RATE 18-ROME TWP-FAIRLAND S.D. INTEREST RATE 18-ROME TWP-FAIRLAND S.D. INTEREST RATE 18-ROME TWP-FAIRLAND S.D. INTEREST RATE 18-ROME TWP-FAIRLAND S.D. INTEREST RATE PAGE NO 2529 DESCRIPTION LAND IMPROVEMENTS TOTAL VALUE HOFFMAN, ROBERT & VIRGINIA LIF 15-1-22 & 28 730 PT LESS 0.46A E EST (PAULEY, RICHARD, REM.) RT. 1 BOX 686 PROCTORVILLE, OHIO 45669-0000			a contraction		1.		-			
A/R RED FACTOR 04.0546 OTH RED FACTOR 05.2538 LAWR ENCE TAX DISTRICT 18-ROME TWP-FAIRLAND S.D. OWNER'S NAME MAILING ADDRESS DESCRIPTION MAILING ADDRESS DESCRIPTION MAILING ADDRESS TOTAL VALUE HOFF MAN, ROBERT & VIRGINIA LIF 15-1-22 & 28 730 PT LESS 0.46A E EST (PAULEY, RICHARD, REM.) RT. 1 BOX 686 PROCTORVILLE, OHIO 45669-0000 PARCEL- ID 18-013-1600.000 930 00 930	A/R RED FACTOR 04.0546 OTH RED FACTOR 05.2538 LAWRENCE TAX DISTRICT 18-RDME TWP-FAIRLAND S.D. INTEREST RATE 18-RDME TWP-FAIRLAND S.D. INTEREST RATE 18-RDME TWP-FAIRLAND S.D. INTEREST RATE 18-RDME TWP-FAIRLAND S.D. INTEREST RATE 18-RDME TWP-FAIRLAND S.D. INTEREST RATE 01/20/89 PENALTY 101/20/89 PENALTY 101/20/89 PENALTY 100/0000000000000000000000000000000000										
A/R RED FACTOR 04.0546 OTH RED FACTOR 05.2538 LAWR ENCE TAX DISTRICT 18-ROME TWP-FAIRLAND S.D. OWNER'S NAME MAILING ADDRESS DESCRIPTION MAILING ADDRESS DESCRIPTION MAILING ADDRESS TOTAL VALUE HOFF MAN, ROBERT & VIRGINIA LIF 15-1-22 & 28 730 PT LESS 0.46A E EST (PAULEY, RICHARD, REM.) RT. 1 BOX 686 PROCTORVILLE, OHIO 45669-0000 PARCEL- ID 18-013-1600.000 930 00 930	A/R RED FACTOR 04.0546 OTH RED FACTOR 05.2538 LAWRENCE TAX DISTRICT 18-RDME TWP-FAIRLAND S.D. INTEREST RATE 18-RDME TWP-FAIRLAND S.D. INTEREST RATE 18-RDME TWP-FAIRLAND S.D. INTEREST RATE 18-RDME TWP-FAIRLAND S.D. INTEREST RATE 18-RDME TWP-FAIRLAND S.D. INTEREST RATE 01/20/89 PENALTY 101/20/89 PENALTY 101/20/89 PENALTY 100/0000000000000000000000000000000000									ii	
A/R RED FACTOR 04.0546 OTH RED FACTOR 05.2538 LAWRENCE TAX DISTRICT 18-ROME TWP-FAIRLAND S.D. OWNER'S NAME MAILING ADDRESS DESCRIPTION LAND IMPROVEMENTS TOTAL VALUE TAXES CHARGED DECEMBER TAXES PENALTY JUNE TAXES PENALTY JUNE TAXES PENALTY JUNE TAXES PENALTY TOTAL DELINQUENT C.D. TOTAL VALUE HOFF MAN, ROBERT & VIRGINIA LIF 15-1-22 & 28 730 PT LESS 0.46A . BAL.0.20ACS. RES USE CODE 511 RT. 1 BOX 686 PROCTORVILLE, OHIO 45669-0000 930 00 930	A/R RED FACTOR 04.0546 OTH RED FACTOR 05.2538 LAWRENCE TAX DISTRICT 18-ROME TWP-FAIRLAND S.D. INTEREST RATE 18-ROME TWP-FAIRLAND S.D. INTEREST RATE 18-ROME TWP-FAIRLAND S.D. INTEREST RATE 18-ROME TWP-FAIRLAND S.D. INTEREST RATE 18-ROME TWP-FAIRLAND S.D. INTEREST RATE PAGE NO 2529 DECEMBER TAXES PENALTY JUNE TAXES PENALTY JUNE TAXES PENALTY DELINOUENT DATE DELINOUENT DATE C.D. DATE COUNTY REAL ESTATE TAXES AND SPECIAL ASSESSMENTS 01/20/89 INTEREST RATE PAGE NO 2529										
A/R RED FACTOR 04.0546 OTH RED FACTOR 05.2538 LAWRENCE TAX DISTRICT 18-ROME TWP-FAIRLAND S.D. OWNER'S NAME MAILING ADDRESS DESCRIPTION TAXES CHARGED DECEMBER TAXES CHARGED DECEMBER TAXES PENALTY JUNE TAXES PENALTY TOTAL DELINQUENT CO TOTAL VALUE DESCRIPTION TAXES CHARGED DECEMBER TAXES PENALTY TOTAL DELINQUENT CO TAXES PENALTY TOTAL DELINQUENT CO DATE DECEMBER TAXES PENALTY TOTAL DELINQUENT CO DATE DECEMBER TAXES PENALTY TOTAL DELINQUENT CO DATE PENALTY TOTAL DELINQUENT CO DATE PAGE NO 2529	A/R RED FACTOR 04.0546 OTH RED FACTOR 05.2538 LAWRENCE TAX DISTRICT 18-ROME TWP-FAIRLAND S.D. INTEREST RATE 18-ROME TWP-FAIRLAND S.D. INTEREST RATE 18-ROME TWP-FAIRLAND S.D. INTEREST RATE 18-ROME TWP-FAIRLAND S.D. INTEREST RATE PAGE NO 2529 DESCRIPTION LAND IMPROVEMENTS TOTAL VALUE COUNTY REAL ESTATE TAXES AND SPECIAL ASSESSMENTS D1/20/89 PENALTY TAXES PENALTY JUNE TAXES PENALTY DELINOUENT DATE DELINOUENT DATE TAXES PENALTY LESS 0.46A RES USE CODE 511 RT. 1 BOX 686 PROCTORVILLE, OHIO 45669-0000	69		San San						6	
A/R RED FACTOR 04.0546 OTH RED FACTOR 05.2538       LAWRENCE TAX DISTRICT       COUNTY REAL ESTATE TAXES AND SPECIAL ASSESSMENTS       INTEREST RATE PAGE NO 2529         OWNER'S NAME MAILING ADDRESS       DESCRIPTION       TAXES CHARGED       DECEMBER TAXES       PENALTY       JUNE TAXES       PENALTY       TOTAL DELINQUENT       C.D. DATE       MEMO         HOFF MAN, ROBERT & VIRGINIA LIF TATES       15-1-22 & 28 730 PT LESS 0.46A       TAXES 0.46A       TAXES       PENALTY       TAXES       TAXES       TAXES       TAXES       TAXES       TAXES       TAXES       PENALTY       TAXES       TAXES       TAXES       TAXES       TAXES       TAXES       TAXES       PENALTY       TAXES       <	A/R RED FACTOR 04.0546 OTH RED FACTOR 05.2538 LAWRENCE TAX DISTRICT 18-ROME TWP-FAIRLAND S.D. INTEREST RATE 18-ROME TWP-FAIRLAND S.D. INTEREST RATE 18-ROME TWP-FAIRLAND S.D. INTEREST RATE 18-ROME TWP-FAIRLAND S.D. INTEREST RATE PAGE NO 2529 DESCRIPTION LAND IMPROVEMENTS TOTAL VALUE COUNTY REAL ESTATE TAXES AND SPECIAL ASSESSMENTS 01/20/89 PENALTY TAXES PENALTY TAXES PENALTY TAXES PENALTY DELINOUENT DATE TAXES PENALTY TAXES PENALTY TAXES PENALTY TAXES PENALTY TOTAL DELINOUENT DATE TAXES PENALTY TAXES PENALTY DELINOUENT DATE TAXES PENALTY TAXES PENALTY TAXES PENALTY TAXES PENALTY DELINOUENT DATE TAXES PENALTY TAXES PENALTY DELINOUENT DATE TAXES PENALTY TAXES PENALTY TAXES PENALTY DELINOUENT DATE TAXES PENALTY TAXES PENALTY DELINOUENT DATE TAXES PENALTY DELINOUENT DATE TAXES PENALTY TAXES PENALTY DELINOUENT DATE TAXES PENALTY TAXES PENALTY TAXES PENALTY DELINOUENT DATE TAXES PENALTY TAXES PENALTY DELINOUENT DATE TAXES PENALTY DELINOUENT DATE TAXES PENALTY TAXES PENALTY DELINOUENT DATE TAXES PENALTY TAXES PENALTY TAXES PENALTY DELINOUENT DATE TAXES PENALTY TAXES PENALTY DELINOUENT DATE TAXES PENALTY DELINOUENT DATE TAXES PENALTY TAXES PENALTY DELINOUENT DATE TAXES PENALTY DELINOUENT DATE TAXES PENALTY TAXES PENALTY DELINOUENT DATE TAXES PENALTY TAXES PENALTY TAXES PENALTY DELINOUENT DATE TAXES PENALTY TAXES PENALTY DELINOUENT DATE TAXES PENALTY TAXES PENALTY DELINOUENT DATE TAXES PENALTY TAXES PEN	(6_			-						
A/R RED FACTOR 04.0546 OTH RED FACTOR 05.2538       LAWRENCE TAX DISTRICT       COUNTY REAL ESTATE TAXES AND SPECIAL ASSESSMENTS       INTEREST RATE PAGE NO 2529         OWNER'S NAME MAILING ADDRESS       DESCRIPTION       TAXES CHARGED       DECEMBER TAXES       PENALTY       JUNE TAXES       PENALTY       TOTAL DELINQUENT       C.D. DATE       MEMO         MOFF MAN, ROBERT & VIRGINIA LIF TATE 01/20/89       IMPROVEMENTS       TOTAL VALUE       TAXES CHARGED       DECEMBER TAXES       PENALTY       JUNE TAXES       PENALTY       C.D. DATE       MEMO         MOFF MAN, ROBERT & VIRGINIA LIF TATE 00X 686       F15-1-22 & 28 730 PT LESS 0.46A	A/R RED FACTOR 04.0546 OTH RED FACTOR 05.2538 LAWRENCE TAX DISTRICT 18-ROME TWP-FAIRLAND S.D. INTEREST RATE 18-ROME TWP-FAIRLAND S.D. INTEREST RATE 18-ROME TWP-FAIRLAND S.D. INTEREST RATE 18-ROME TWP-FAIRLAND S.D. INTEREST RATE PAGE NO 2529 DESCRIPTION LAND IMPROVEMENTS TOTAL VALUE COUNTY REAL ESTATE TAXES AND SPECIAL ASSESSMENTS D1/20/89 PENALTY TAXES PENALTY TOTAL DELINOUENT DATE TAXES PENALTY TOTAL TOTAL TAXES PENALTY TOTAL TOTAL TAXES PENALTY TOTAL TOTAL TAXES PENALTY TOTAL TAXES PENALTY TOTAL TAXES PENALTY TOTAL TOTAL TAXES PENALTY TOTAL TAXES PENALTY TOTAL TOTAL TAXES PENALTY TOTAL TAXES PENALTY TOTAL TAXES PENALTY TOTAL TAXES PENALTY TOTAL TOTAL TAXES PENALTY TOTAL TAXES PENALTY TOTAL TAXES PENALTY TOTAL TAXES PENALTY TAXES PENALTY TOTAL TAXES PENALTY TOTAL TAXES PENALTY TOTAL TAXES PENALTY TAXES PENALTY TOTAL TAXES PENALTY TAX	TAX RATE 31 0						OPERTY			
OWNER'S NAME MAILING ADDRESS     LAND     IMPROVEMENTS     TOTAL VALUE     TAXES     PENALITY     TAXES     PENALITY     DATE     MEMO       100FFMAN, ROBERT & VIRGINIA LIF 15-1-22 & 28 730 PT LESS 0.46A     - <td< td=""><td>DUMER'S NAME MAILING ADDRESS     LAND     IMPROVEMENTS     TOTAL VALUE     TAXES     PENALTY     TAXES     PENALTY     DELINQUENT     DATE       HOFFMAN, ROBERT &amp; VIRGINIA LIF15-1-22 &amp; 28 730 PT LESS 0.46A    </td><td>A/B BED FACTOR 04.0546</td><td>TAX DISTRICT 18-1</td><td>ROME TWP-FAIRLAND</td><td>AL ESTATE TAXES AND S S.D.</td><td></td><td>SSMENTS</td><td></td><td>9 PAGE</td><td>NO 2529</td><td></td></td<>	DUMER'S NAME MAILING ADDRESS     LAND     IMPROVEMENTS     TOTAL VALUE     TAXES     PENALTY     TAXES     PENALTY     DELINQUENT     DATE       HOFFMAN, ROBERT & VIRGINIA LIF15-1-22 & 28 730 PT LESS 0.46A	A/B BED FACTOR 04.0546	TAX DISTRICT 18-1	ROME TWP-FAIRLAND	AL ESTATE TAXES AND S S.D.		SSMENTS		9 PAGE	NO 2529	
EST (PAULEY, RICHARD, REM.) BAL.0.20ACS. RT. 1 BOX 686 PROCTORVILLE, OHIO 45669-0000 PARCEL-ID 18-013-1600.000 930 00 930	EST (PAULEY, RICHARD, REM.) BAL.0.20ACS. RT. 1 BOX 686 PROCTORVILLE, OHIO 45669-0000	OWNER'S NAME MAILING ADDRESS			TAXES CHARGED	DECEMBER	PENALTY	JUNE TAXES	PENALTY DELINQU	ENT DATE	MEMO
E EST (PAULEY, RICHARD, REM.) . BAL.0.20ACS. RT. 1 BOX 686 PROCTORVILLE, OHIO 45669-0000 PARCEL-ID 18-013-1600.000 930 00 930	EST (PAULEY, RICHARD, REM.) BAL.0.20ACS. RT. 1 BOX 686 PROCTORVILLE, OHIO 45669-0000						••••••		•••••		
RT. 1 BOX 686 RES USE CODE 511 PROCTORVILLE, OHIO 45669-0000 PARCEL-ID 18-013-1600.000 930 00 930	RT. 1 BOX 686 RES USE CODE 511 PROCTORVILLE, OHIO 45669-0000	OFFMAN, ROBERT & VIRGINIA LIF EST (PAULEY, RICHARD, REM.)	<ul> <li>BAL.0.20ACS.</li> </ul>	and the second second second							
PARCEL-ID 18-013-1600.000 930 00 930	020 00 930	RT. 1 BOX 686		RES USE CODE 511							
	JARCEL-ID 18-013-1600.000 930 00 550	ARCEL-ID 18-013-1600.000	930	00 930	2						
	PAULEY, RICHARD LEROY & DEBRA 15-1-22 & 28 PT 730 PT 0.46AC						••••••	••••••	•••••		

6	PROCTORVILLE, OHIO 45669 \$50,000 SALE ON 10/21/82 PARCEL-ID 18-013-1601.000	1,770	9,670	11,440
6	ROME MISSICNARY BAPTIST CHURCH	15-01-22 28-7	28,729 W E	ND PT N

COUTE 1 BOX 686		
PROCTORVILLE, OHIO 45669	1,770 9,670 11,440	
RCEL-ID 18-013-1601.000		
ME MISSICNARY BAPTIST CHURC	15-01-22 28-728,729 W END PT N	
RT. 4 BOX BEAULAH LANE	S 0000.25A RES USE CODE 511	
PROCTORVILLE, UHIU 00044-50	0000.20A NES 052 0002 000	
ARCEL-ID 18-013-1700.000	1,130 5,190 6,320	
	HOMESITE VALUE LISTED BELOW	
	1,130 5,190 6,320	
-06-88 TRNSE EROM 18-013-17	0.000 HUMPHREY, MILDRED L.	
UMPHREY, MILDRED L.	15-01-22 28-728,729 W END PT N	
P. C. BOX 765	END DES USE CODE 511	
PROCIORVILLE, DHIO 45669	0000.25A RES USE CODE 511	
ARCEL-ID 18-013-1700.000		
	CO. 000 ROME MISSIONARY BAPTIST C	
	15 01 02 20 730 PT	
EWMAN, TINA M.		
PROCTORVILLE, OH. 45669		
ARCEL-ID 18-013-1800.000	1,250 7,950 9,200	
	15-1-22 & 28 728, 729 W END PT	
ESER, ROSE	15-1-22 G 20 1201 12 7 4 Ch	
RT. 1	RES USE CODE 501	
PROCTORVILLE, OHIO 45669	RES OUL DOOL DOOL	
ARCEL-ID 18-014-0200.000	1,810 670 2,480	
EAL, LCNNIE E. & GEORGIA L.	16-1-77 ) 78 728 728 727 1 610 1	
RT. 2 BOX 88-B	OT LESS 0. 274- BAL .0.38ALS.	
PROCIERVILLE, OHIO 45669	RES USE CODE 501	
ARCEL-ID 18-014-0200.001	1,250 00 1,250	
	1,250 00 1,250	
	·····	
	15-1-22 & 28 PT 728, 729 W END	
HILLIPS, TRINA & RICHARD RT. 2 BOX 88-B	23450 0 70	
PROCTORVILLE, OHIO 45669	RES USE CODE 501	
PARCEL-ID 18-014-0200.002		
ANOLE TO TO OTT OLOUTODE	120 00 120	
	729 W END	
PHILLIPS, TRINA & RICHARD	15-1-22 & 28 PT 728, 729 W END	
RT. 2 BOX 88-B	, E PT 0.27ACS.	

OWNER'S NAME MAILING ADDRESS	LAND IN	DESCRIPTION PROVEMENTS TO	TAL VALUE	TAXES CHARGED	DECEMBER TAXES PER	ALTY JUNE TAXES	PENALTY TOTAL DELINQUEN	T C.D. DATE	MEMO
PROCTORVILLE, OHIO 45669 ARCEL-ID 18-014-0200.003	1,010	RES USE CO							CHESTON I
URNETTE, JIMMIE DALE 6940 COLUMBIA RD.	15-01-22 28- 0000.05A	728,729 W ENI RES USE CO	PT.	••••••	•••••••••••••				
OLMSTEAD FALLS, OHIO ARCEL-ID 18-014-0300.000	120		7,170						
URNETTE, JIMMY DALE	15-01-18 28-			••••••	······································				
6940 COLUMBIA RD. OLMSTEAD FALLS, OH 44136-000 ARCEL-ID 18-014-0400.000	0 1,890	00 KES 05E C	1,890						
ERRY, WILLIAM E. & THELMA L. RI. 4 BOX 51 PROCTORVILLE, OHIO 45669 ARCEL-ID 18-014-0500.000	15-1-22 & 28						•••••••••••••••••••••••••••••••••••••••	••••••	
	1,050		9,030						
HITE, BERNARD G. & HELEN A. RT. 4 BOX 625	15-1-22 & 28 .09ACS.		0	••••••••	•••••••••••••••	•••••	••••••••	•••••	
PROCTORVILLE, OHIO 45669 \$12,000 SALE-2 PARC-12/17/84 ARCEL-ID 18-014-0500.001	3 60	RES USE C	360 360						
HITE, BERNARD G. & HELEN A. RT. 4 BOX 625				••••••		•••••	•••••••	•••••	
PROCTORVILLE, OHIO 45669 \$12,000 SALE-2 PARC-12/17/84 ARCEL-ID 18-014-0500.002		RES USE C							
HITE, RCDNEY & DORIS GRACE RT. 4	15-1-22 & 28 0.29ACS.	PT 730, N P	T	••••••	•••••••••••••••••••••••••••••••••••••••	•••••	•••••••		
PROCTORVILLE, OHIO 45669 FAMILY SALE-6/19/85-EXEMPT ARCEL-ID 18-014-0500.003	1,250	RES USE C							
ARSHNER, WILLIAM L. & PEGGY Y 220 WILGUS ST. PROCOTRVILLE, OH. 45669-000	0000.71A	RES USE C	ODE 501			•••••			
ARCEL-ID 18-014-0501.000	2,330	00	2,330						
ERRY, HARVEY A. & JEANNINE K. RT. 4 BOX 51 PROCTORVILLE, DH. 45669-000	100000000000000000000000000000000000000	RES USE C	DE 501 2,020						
ARCEL-ID 18-014-0502.000	15-01-22 28-	721,722 W EN	D		••••	•••••		••••••	
R. 2 BOX 219 PROCTORVILLE, OHIO PARCEL-ID 18-014-0600.000	0000.36A	RES USE C	1,410						
	HUNESTIE VA		LUN						
()				•	2			0	
(6									

OWNER'S NAME MAILING ADDRESS	and the second se	DESCRIPTION ROVEMENTS	TOTAL VALUE	TAXES CHARGED	DECEMBER	PENALTY	JUNE TAXES	PENALTY	Y TOTAL DELINQUENT	C.D. DATE	МЕМО
DRBY, JOHN & EDNA	15-01-22 28-77	21.722 PT	т.		••••••••						
RT. 2 BOX 219	0008.76A	AGR USE	E CODE 101	1			-			11	
DING TODUTILE OHTO	ALIV		- 70			A CONTRACT					
ARCEL-ID 18-014-0700.000	220	9,480	9,700	/							
RAMMER, STELLA E. LIFE EST &	15-01-22 28-724	24 NW PT.	•			1		13 13 14			
EWMAN, LESTER L., REM.	0000.50A	RES USE	2 CODE 511	-		A					
RT. 1 BOX 649	1,650	2.190	4,840	0							
PROCIORVILLE, OHIO 45669 ARCEL-ID 18-014-0800.000	HOMESITE VALU	UE LISTER				1					
ANOLE ID IT IT IT IT	1,650	3,190	4,840								
	15-01-22 28-72			•••••••••••••••••••••••••••••••••••••••							
	15-01-22 28-72 0000.50A	RES USF	E CODE 511	1							
PROCTORVILLE, OHIC											
ARCEL-ID 18-014-0900.000	1,650	6,420	8,070	1							
	HOMESITE VALU	JE LISTED	7.97	0		A					
ESER, ROSE	15-1-22 & 28 7	728 SD #3	3 LESS 0.				1	A			
RT. 1	06A. BAL.0.17	TACS.	E CODE 511	1				a state			
PROCTORVILLE, OHIC 45669		RES USE	CODE ST.								
ARCEL-ID 18-014-1000.000	720		13,890	0							
	HOMESITE VALU	UE LISTED	D BELOW		-	4		1			
	720	13,170	13,890	/							
NEAL, LONNIE E. & GEORGIA L.	15-1-22 & 28	PT 728 W	PT LESS				1				
RT. 1	0.04A. BAL.0.	.UIACS.				4		-			
PROCTORVILLE, OHIO 45669		RES USE	SE CODE 501								
PARCEL-ID 18-014-1000.001	160	00	160	0							
	15-1-22 & 28 P	AT 728 S	n #3. S.					A STATIST			
	15-1-22 & 28 P PT. 0.01ACS.										
PROCTORVILLE. OHIO 45669		RES USF	SE CODE 501	1				-			
PARCEL-ID 18-014-1000.002	120	00	120	0							
	120	00	And the second second								
PHILLIPS, TRINA & RICHARD	15-1-22 6 20 1	PT 728 E	PT 0.04	A		A					
OT 2 BOX 88-8	ACS.	RES US	SE CODE 501	1					/		
PROCTORVILLE, OHIO 45669 PARCEL-ID 18-014-1000.003					A	4		A		HIT	
ARCEL-ID 18-014 LOUT	160	00	160	2							
GILLETTE, ROBERT P. & GERTRUD	DE15-01-22 28-7	/20,721 C	ENTRAL PT			4		-		111	
6T 1 90V 505						A					
PROCTORVILLE, OHIO 45009-00	JO 0016.77A	AGR USE	SE CODE 100	1					1		
PARCEL-ID 18-014-1100.000	AUV 2,870	00	2,870	0			1	-	1	111	
		728.729 PI	P1.						(		
POLAN, LAKE JR. &	15-01-22 28-72 0001.02A	AGR US	SE CODE 100	10		A		4	1		
POLAN, LAKE III P.O. BOX 637	Contraction of the second s					A BERRY					
P.O. BUX 637 HUNTINGTON, W. VA. 25711-00	000 1,770	00	1,770	3					/		
Hold I the tank								-	4		
	A CONTRACTOR OF								1		
							1			1	

OWNER'S NAME MAILING ADDRESS	and the second se	DESCRIPTION	A Royal Barr	TAXES CHARGED	DECEMBER TAXES		JUNE	89 PAGE NO	
	LAND	PROVEMENTS	TAL VALUE	INACO UNANGED	TAXES	PENALTY	TAXES	PENALTY TOTAL DELINQUEN	T DATE MEMO
PARCEL- ID 18-014-1200.000									
							Constanting	COLUMN DOWN	
CHINN, VERNON M. & PATSY J. RT. 1 BOX 684									
PROCTORVILLE, OH. 45669-000	0000.69A	RES USE CO	DE 510						
PARCEL-ID 18-014-1201.000	1,930	3,390	5,320					1234	
	HOMESITE VAL	LUE LISTED BE	5,320						
BURNETTE, JIM & BESSIE 6940 COLUMBIA RD.	15-01-22 28-1	728 S.D. 5 P1							
OLMSTEAD FALLS, OH 44136-000	0000.38A								
PARCEL-ID 18-014-1300.000	1,410	4,090	5,500		-	-			
								(2.2.5) · (3.5)	
JONES, DANA DUANE & RITA KAYE	15-1-22/28 72	28 SD 5 PT &	WHOLE			••••••	•••••		
RT 2 BOX 95 PROCTCRVILLE, OHIO 45669					1				
PARCEL-ID 18-014-1400.000		RES USE CO	DE SII						
	1,130	7,910	9,040						
					1				
ADKINS, LEE ROY	15-1-22/28 PT	728 0.22AC	5.						
RT. 2 BOX 95-A PROCTORVILLE, OHIO 45669		RES USE CO	DE 501						
PARCEL-ID 18-014-1400.001	890	00	890						
10-12-88 TRNSF FROM 18-014-140									
10-12-00 TRNSF FRUM 10-014-140	0.001 CALL	AHAN, BRYON &	LINDA						
CALLAHAN, BRYON & LINDA RT. 2 BOX 95-A	15-1-22/28 PT	728 0.22ACS RES USE CO			1				
PROCTORVILLE, OHIO 45669		KES USE CU	JUE 301						
PARCEL-ID 18-014-1400.001	00	00	00						
10-12-88 TRNSF TO 18-014-140	0.001 ADKI	NS. LEE ROY							
						100000			
JONES, DANA D. & RITA K.	UNION ROME SU	UB SEWER ASS	SSMEN	•••••••		••••••		••••••	
RT 2 BOX 95	T								
PROCICRVILLE, OHIO 45669 PARCEL-ID 18-014-1400.222		RES USE CO	DE 500					A REAL PROPERTY.	
	00	00	00						
CUNDIFF, JACK & BOBBIE JO	15-01-22 28-	730 274.3" X	559	••••••••••••••••••		••••••		••••••	
C/O FRANK & BOBBIE CUNDIFF	0003.52A	RES USE CO				-			
P.O. BOX 517 PROCTORVILLE, OHIO 45669-000	0 3,790	5,820	9,610						
PARCEL-ID 18-014-1500.000	5,150	5,020	9,010		1.				
NDE, TRUMAN E. & BRENDA RT. 4 N. SCOTT AVE.	15-01-22 28- LESS 0.55 A		559.						
PROCTORVILLE, OHIO 45669-000		RES USE CO	DE 500		1000				
PARCEL-ID 18-014-1600.000	440	00	440		10121015				
in the second	440	00	440		a lost fair m				
				•••••				••••••	
DILLON, JIMMIE D. & NANCY R. RI. 4 B4 459 N. SCOTT DR.	15-01-22 28- T	130 51.45' X	559 P						
PROCTORVILLE, OHO	0000.10A	RES USE C	ODE 500					The second second	
PARCEL-ID 18-014-1601.000	The solution of the								
			-						
			State of the second		1				
					-				

GENERAL TAX LIST AND DUPLICATOF REAL AND PUBLIC UTILITY PROPERTY COUNTY REAL ESTATE TAXES AND SPECIAL ASSESSMENTS 18-ROME TWP-FAIRLAND S-D- 01/20 TAX YEAR 1988 TAX RATE 31.00 A/R RED FACTOR 04.0546 OTH RED FACTOR 05.2538 LAWRENCE PAGE NO 2533 01/20/89 TAX DISTRICT

4

DESCRIPTION C.D. DATE TOTAL JUNE MEMO OWNER'S NAME MAILING ADDRESS TAXES CHARGED DECEMBER PENALTY PENALTY . . LAND IMPROVEMENTS TOTAL VALUE 1 1 ٠ . 400 400 00 

 ROWE, CHARLES E. JR. & PEGGY
 15-01-22 28-730 SD PT

 RT. 4 BOX 459A
 0000.10A
 RES USE CODE 511

 PROCTORVILLE, OHIO 45669-0000
 610
 15,630
 16,240

 . i (• 
 KES USE CODE
 511

 610
 15,630
 16,240

 HOMESITE VALUE LISTED BELOW
 610
 15,630
 16,240

 CICCOLELLA, ELEANCRE JOYCE
 15-01-22
 28-730
 51.45\*X559\*
 PT

 RT. 4
 BOX 460
 15-01-22
 28-730
 51.45\*X559\*
 PT

 PROCICR VILLE, OH.
 45669-0000
 400
 00
 400
 00
 6 6 6 6 6 --------6 6 U.D. JOHN A. & SANDRA K. 15-01-22 28-730 51.45'X559' PT .... • 

	15-01-22 28-7	RES USE COD	PI 500			
PROCIERVILLE, DH. 45669-000						
ARCEL-ID 18-014-1604.000	560	00	560			
		720 51 451 455			 	
CUNDIFF, JACK & BOBBIE JO	0000.11A	730 51.45' X559 RES USE COD	DE 501			
	440		440			
				•••••••••••••••••••••••••••••••••••••••		
CUNDIFF, JACK W. & BOBBIE JO SUNSET BLVD.	0004.00A	RES USE COD	DE 511			
PROCIORVILLE, OHIO PARCEL-ID 18-014-1700.000						
NDE, TRUMAN E. & BRENDA	LESS 3.18A	130 200.23				
PROCTORVILLE, OHIO 45669-000	0000.16A					
PARCEL-ID 18-014-1800.000	HOMESITE VAL	INF LISTED BEL	17,550 LOW			
	890	16,660	17,550		 	
DILLON, JIMMIE D. & NANCY R.	15-01-22 28-1	730 260.23 X	559			
RT. 4 B4 459 N. SCOTT DR	0000.104	1120 000 000	Contraction by State			
ANOLE IS -		13,420			 	
		720 SD PT				
ROWE, CHARLES E. JR. & PEGGT	0000.18A	RES USE COL	DE 501			
RT. 4 BUX 459A PROCTORVILLE, OHIO 45669-000 PARCEL-ID 18-014-1802.000	690	00	690			
	Sala and					
CICCOLELLA, ELEANORE JOYCE	15-01-22 28-	730 260.23 \$	59' P			
RT. 4 BOX 460 PROCTORVILLE, OH. 45669-000	0000.18A	RES USE CO	DE 511			
PARCEL-ID 18-014-1803.000		18,190			 	
				•••••••••••••••••••••••••••••••••••••••		
ARNOLD, JCHN A. & SANDRA	15-01-22 28-	730 260.23 X 5	59' P			

OWNER'S NAME MAILING ADDRESS	DES LAND IMPROV		TOTAL VALUE	TAXES CHARGED	DECEMBER TAXES		JUNE TAXES PENAL	TY	C.D.
T A N COTT DA								DELINQUENT	DATE MEMO
T. 4 N. SCOTT DR. ROCTORVILLE, DH. 45669-000	0000.21A	RES USE C	ODE 511			2000	-	The second	
RCEL-ID 18-014-1804.000		_	16,440						
					C. States				
NDIFF, JACK & BOBBIE JO .C. BOX 517	15-01-22 28-730 T	260.23"	(559" P			••••••			
ROCTORVILLE, OHIO 45669 RCEL-ID 18-014-1805.000	0000.19A	RES USE C	CDE 501		1950-91				
	770	00	770					A MARINE	
MSTRENG, FRANKIE & PHYLLIS	15-01-22 150120								
• 4 BOX 460-A	CALHOUN ESTATE	S I	OT 1						
ROCTORVILLE, OHIO 45669 RCEL-ID 18-014-1811.000	A00.0000		No. of the second						
	2,580 1 HOMESITE VALUE	LISTED E							
	2,560 1	8,550	21,110						
063	15-01-22 150128 CALHOUN ESTATE	s I	OT 2						•••••
11 S. 5TH ST. RONTON, CH.	A00.0000	RES USE (	ODE 510						
RCEL-ID 18-014-1812.000	2,580 2 HOMESITE VALUE	0,380	22,960		1				
	2,560 2	0,380	22,940		1-12-1				
FF, GEORGE AND HELEN	15-01-22 150128				••••••	•••••			• • • • • •
• 4 N. SCOTT DR. ROCTORVILLE, OHIO 45669-000	CALHOUN ESTATE	S USE	OT 3 CODE 511						
RCEL-ID 18-014-1813.000	2,580 1	8,770	21,350				10000		
	HOMESITE VALUE 2,560 1	LISTED E							
ITH JOHN SCOTT & DEBORAH L				•••••••	•••••				• • • • • • •
013 /0 CITYFED MORTGAGE COMPANY	CALHOUN ESTATE	S I							
TTM TAX DEPARIMENT O WARDER STREET	2,580 1		21,200						
PRINGFIELD, OHIO 45501 RCEL-ID 18-014-1814.000	HOMESITE VALUE	LISTED E	BELOW						
	2,560 1		21,180						
RRY JEFFERY L & SANDRA KAY T. 4 BOX 460E	CALHOUN ESTATE	S I							
ROCTORVILLE, OHIO 45669 RCEL-ID 18-014-1815.000	A00.0000		100000000000000000000000000000000000000						
	2,580 1 HOMESITE VALUE		19,310 BELOW		1	A STATISTICS	196-1915	and the second	
		6,730	19,310						
CALLISTER, BETTY R 063	15-01-22 150128 CALHOUN ESTATE								
. 4 SCOTT DR.	0000.00A							-	
ROCTORVILLE, OHIO RCEL-ID 18-014-1816.000	2,330 2	1,450	23,780						
RD, LESLIE AND PATRICIA T. 3 BOX 91 T	15-01-22 28-730 LESS 1.67A	260.22*	\$558.5						
									1000
A/R RED FACTOR 04.0546	LAWRENCE		COUNTY REA	ND DUPLICA OF REAL	PECIAL ASSE	SSMENTS		TAX YEAR	
	TAX DISTRICT 18-	-ROME TWP	-FAIRLAND				01/20/89	PAGE NO	
OWNER'S NAME MAILING ADDRESS	the second s		TOTAL VALUE	TAXES CHARGED	DECEMBER TAXES	PENALTY	JUNE TAXES PENA	LTY TOTAL DELINQUENT	C.D. DATE MEMO
PROCTORVILLE, OHIO ARCEL-ID 18-015-0100.000	0001.66A	RES USE	CODE 501						
L-29-88 TRNSF TO 18-015-010	00 00.000 MARCUM	00 EVELYN	00 L. TRUSTEE						
1-53-88 1KW2F 10 18-013-010	HARCOM	Creen	moster						
	15-01-22 28-73	0 260.22	x558.5	and (mina and)			12	20 Bal	1.25 AP COL Q+CI.
C/O PATRICIA BURD RT. 4 BOX 444	LESS 1.67A 0001.66A	RES USE	CODE 501	PATRICIA BURD (1002) Robert & 4 Cy	From Burd		- 7	D	of of cl.
PROCTORVILLE, OHIO 45669				PATRIA Bund	A Deu+Sh	ella BRUNII	Y PA	HRINIA DO	CRD
ARCEL-ID 18-015-0100.000 1-29-88 TRNSF FROM 18-015-010	3,140	00	3,140	THIRIEN DOTO	Cart			in the	

213 N. WALNUT ST HUNTINGTON, W. VA. 25703	260.22' X 558' 0000.34A RES USE CODE 511		
ARCEL-ID 18-015-0101.000	1,330 7,150 8,480		
ESKINS, WILLIE & HAZEL 213 N. WALNUT ST.	UNION ROME SUB SEWER ASSESSMEN		
HUNTINGTON, WV 25703 ARCEL-ID 18-015-0101.222	RES USE CODE 500	5	
	00 00 00		
AND DEANNA L	15-01-22 28-730 260.22'X558.5		
RT 4 BOX 533	PLOT 3 UNRECORDED PLAT 0000.23A RES USE CODE 511		
PROCTORVILLE, OHIO 45669 PARCEL-ID 18-015-0102.000	1,010 11,670 12,680 HOMESITE VALUE LISTED BELOW		
	1.010 11.670 12,680		
AND ALETHA LOUI	S15-01-22 730 PT PARC MO 5 UNRE		
	CPLAT 0000.23A RES USE CODE 511		
RI. 4 BUX 462A PROCTORVILLE, OHIO 45669 PARCEL-ID 18-015-0103.000	890 9.730 10.620		
	HOMESITE VALUE LISTED BELOW 890 9.730 10,620		
NICHOLS, MARCIA LYNN	15-01-22 28-730 PT		
RT. 4 BOX 532 PROCIORVILLE, OH. 45669-000	0000.23A RES USE CODE SIT		
PARCEL-ID 18-015-0104.000	HOMESITE VALUE LISTED BELOW		
	1,010 13,600 14,010		
BRUNTY, GARY LEE & SHEILA J.	15-01-22 28-730 260.22 X 558.5		
RT. 4 BOX 545F	PT 0000.23A RES USE CODE 511		
PARCEL-ID 18-015-0105.000	1 010 16,980 17,990		
	HOMESITE VALUE LISTED BELOW		
PAYNTER, SHERRY E.	15-01-22 28-730 260.22*X 558.5		
	•PT		

Description         Description         Description         Description         Product         Park to the product of	RED FACTOR 05.2538 TAX	LAWRENCE DISTRICT	18-ROME TWP-FA	X LIST AN	D DUPLICATE OF REAL A L ESTATE TAXES AND SP 	ND PUBLIC UPECIAL ASSES	JTILITY PI	ROPERTY 01/20	/89 INT	TAX YEAR EREST RATE PAGE NO		•
CHEADATESC, CHUD SADDY         000-21A         AES USE CORE STI HUMERTED LADAGE         1 <td1< td="">         1         1         1</td1<>	OWNER'S NAME MAILING ADDRESS	LAND	and the second	L VALUE	TAXES CHARGED		PENALTY	JUNE TAXES	PENALTY	-	C.D.	МЕМО
Holl 2000         L1200		0000.214	RES USE COD	E 511	STATISTICS NO.	-	-					
MISS - ROLLES - C. 1000       A. 1000 - 200 - 200 - NEE USE CORE 511         MARCE - 101 - 100 - 200 -		OMESITE VA	LUE LISTED BEL	OW								
N. H. W. LE CL:	ROBERT B. & CYNTHIA A. 15			14,550								
Description         -00-00 I CONAC COUNT SUBJIC         -00-00 I CONAC COUNT SUBJIC           No. 1000000000000000000000000000000000000	N. LEE CT. RVILLE, OHIO	0000.20A	RES USE COD						-			
PROCTORY LLE P. 0HO         0000.00A         USE CODE 4.00           0000.00A         USE CODE 4.00         0000.00A         USE CODE 4.00           0000.00A         RES USE CODE 5.00         0000.00A         RES USE CODE 5.00           0000.00A         RES USE CODE 5.00         0000.00A         RES USE CODE 5.00           0000.00A         RES USE CODE 5.00         0000.00A         RES USE CODE 5.00           0000.00A         RES USE CODE 5.00         0000.00A         RES USE CODE 5.00           0000.00A         RES USE CODE 5.00         0000.00A         RES USE CODE 5.00         0000.00A           12.10-83         TARISF FROM 18-015-000.000         ATHUR, NORMAN H. E PALLA         0000.00A         RES USE CODE 5.00         0000.00A           12.10-83         TARISF FROM 18-015-000.000         ATHUR, ROBORN H. E PALLA         0000.00A         RES USE CODE 5.00         0000.00A         RES USE CODE 5.00         0000.00A         RES USE CODE 5.00         TUA ALLE D. IN A	WNSHIP TRUSTEES	-00-00 1 0	CONWAY COURT SU	BDIV		••••••	••••••					
TWO, SCOUNT N. T. FALLA J.         09-50 2 COMAY COURT SUBJ           Sc. STA 129         000-00A RES USE CODE 599         000           WALL 10 11-10-2000.000         000         000         000           Status Statu	RVILLE, OHIO ID 18-015-0300.000											
- C. BOX 1279         0000-00A         RES USE CODE         90         00		00	00	00								
AACEL-10 13-015-0400.000 20 20 20 20 20 20 20 20 20 20 20 20	OX 129					•••••	•••••	••••••		•••••	•••••	
2-11-88       TAKSEF 10       10-015-040,000       -00-00 2 CGMAY COME SUBDIV         10-28       0-20-00 2 CGMAY COME SUBDIV       0000,00A       RES USE CODE 599       DEE         2-11-88       TAK STEN E CUNIC 2370       0000,00A       RES USE CODE 599       DEE         2-11-88       TAK STEN E FROM 18-015-040,000       2001, 200       2,1240       Eloise Thempsen         2-11-88       TAK STEN E FROM 18-015-040,000       ARTERNA ROBURN H, & FAUL       Eloise Thempsen         2-11-88       TAK STEN E-FROM 18-015-040,000       ARTERNA ROBURN H, & FAUL       Eloise Thempsen         400017       0000,00A       RES USE CODE 590       DOUGLAND       TAK RES TRANSFORME         400017       0000,00A       RES USE CODE 500       DOUGLAND       TAK ARTERNA         4111PS, LESTER       -00-00 N 40 LOT 4       PAUL IS STENDER       -00-00 N 40 LOT 4         40000,000       ARE USE CODE 500       1,010       000       000       OO         40000,000       RES USE CODE 500       -00-00 S 40FT LOT 4       PAUL IS STENDE       -00-00 S 40FT LOT 4         40000,0000       RES USE CODE 500       000       000       000       000         40100 NOME SUB SEMER ASSESSMEN       RES USE CODE 500       1,010       3,830       4,840	ID 18-015-0400.000	00	00	00					- 1			
N J. 2003 2225       0000.000       PES USE CODE 559       DEEE         2.010       230       2.240       Eloise Thempsei         VILLIPS, LESTER       -00-00 3 CENAR COURT SUBDIV       0000.000       ARES USE CODE 500         ARCEL-10 18-015-0600.000       ARTHE VILL ELSTER BELOW       Buthy J. Publips Wild W. Twa Public public on the state state on the state on the state state on the state state state state	8 TRNSF TO 18-015-0400.	000 ARTH	IUR, HASTEN & E	UNICE								
NATURE, NEST VIRGINI, 29370         0000.00A         RES USE CODE         599         Description           2-11-80         TRNSE FROM 10-015-0460,000         ATHME, ROBURN H, E BALLA         Dist Thempsen         Dist Thempsen           2-11-80         TRNSE FROM 10-015-0460,000         ATHME, ROBURN H, E BALLA         Dist Thempsen         Dist Thempsen           VILLIPS, LESTER R, MODE IS BOX 008         -00-00 3 CEMAR COURT SUBDIV 0000,000 A RES USE CODE 599         Bethy J. Phillips         Juid 4: Tim A         Phillips           VILLIPS, LESTER R, MODE IS BOX 008         -00-00 A 40 LOI 4         0000,000 RES USE CODE 590         Bethy J. Phillips         Juid 4: Tim A         Phillips           VILLIPS, LESTER R, MODE IS BOX 008         -00-00 A 40 LOI 4         N 90 FI LOI 4         0000,000 RES USE CODE 500         -STAME         Disc Code 500           VILLIPS, LESTER R, MACEL-TO 10-013-0600,000         Inol0         0 00 000         OO         OO         OO         OO         OO           VILLIPS, LESTER R, MACEL-TO 10-013-0600,000         Inol0         RES USE CODE 500         State Code 510         Tim A         Tim A         Tim A         Tim A           VILLIPS, LESTER R, MACEL-TO 10-019-0600,022         0000.000         ARES USE CODE 510         Tim Contract Code 510         Tim Contract Code 540         Tim Contracode 5400         Tim Contract Code 5400	HASTEN & EUNICE	-00-00 2 0	CONWAY COURT SU	BDIV		AR.	••••••	••••••		•••••		
2-11-83       TNNSF FROM 18-015-040,000       ARTHUR, ROBURN H. L PAULA       Image: Constraint of the state of the	WEST VIRGINI 25570					and the second s			5 200	und -		
HILLIPS, LESTER R. ROUTE S LOX 008       -00-00 3 CONMAY COURT SUBDIV 0000.00A RES USE CODE 599 2.010       -00-00 3 CONMAY COURT SUBDIV 0000.00A RES USE CODE 599 2.010       -00-00 A RES USE CODE 599 ACCEL-10 18-015-0600.000         HILLIPS, LESTER R. PROCTORVILLE, OHIO 55669 ARCEL-10 18-015-0600.000       -00-00 A 40 LOT 4 HOMESTTE VALUE LISTED BELOW       -00-00 A 40 LOT 4 HOMESTTE VALUE LISTED BELOW       -00-00 A 40 LOT 4 HOMESTTE VALUE LISTED BELOW         HILLIPS, LESTER R. PROCTORVILLE, OHIO 55669 ARCEL-10 18-015-0600.000       -00-00 A 40 LOT 4 HOME SUB SERER ASSESSMEN RES USE CODE 500 00 00       -SRINE       -00-00 S 40 FT LOT 4 HOMESTTE VALUE LISTER VALUE LISTER D DUPLICATE FEAL AND PUBLIC UTILITY PROPERTY OUR CONVILLE, OHIO 55669 ARCEL-10 18-015-0600.222       -00-00 S 40 FT LOT 4 HOMESTHE VALUE LIST AND DUPLICATE FEAL AND PUBLIC UTILITY PROPERTY OUNTY FEAL ESTATE TAXE SAND SPECIAL ASSESSMENTS OLZON THERE FAIL TAX LIST AND DUPLICATE FEAL AND SPECIAL ASSESSMENTS OLZON THERE FAIL TAX LIST AND DUPLICATE FEAL AND SPECIAL ASSESSMENTS OLZON THERE FAIL TAX LIST AND DUPLICATE FEAL AND SPECIAL ASSESSMENTS OLZON THERE FAIL TAX LIST AND DUPLICATE FEAL AND SPECIAL ASSESSMENTS OLZON THERE FAIL TAX LIST AND DUPLICATE FEAL AND SPECIAL ASSESSMENTS OLZON THERE FAIL TAX LIST AND DUPLICATE FEAL AND SPECIAL ASSESSMENTS OLZON THERE FAIL       TAX VEAR 1998 TAX DESTRICT         TAX DESTRICT       OCONTY FEAL ESTATE TAXE SAND SPECIAL ASSESSMENTS OLZON THERE FAIL       TAX VEAR 1998 TAX DESTRICT       TAX VEAR 1998 TAX DESTRICT       TAX VEAR 1998 TAX DESTRICT       TAX VEAR 1998 TAX DESTRICT       TAX VEAR 1998 TAX DESTRICT </td <td>8 TRNSE FROM 18-015-0400</td> <td></td> <td></td> <td></td> <td>2 1015 thompson</td> <td></td> <td></td> <td></td> <td>1</td> <td>14-5-5-</td> <td></td> <td></td>	8 TRNSE FROM 18-015-0400				2 1015 thompson				1	14-5-5-		
NOUTE 3 BOX 608         0000.00A         RES USE CODE 599         Br Hy T. Phillips Judd 4: Tix A         Tix A         Phillips Judd 4: Tix A         Philips Judd 4: Tix A         Philips Judd 4: Tix												
ARCEL-10         10         2,00         100         2,10         Betty T. Phillips Nucld 4: The A. Philips Nucld 4: The A. Phil	3 BOX 608 .			F 599								
NUMESITE VALUE LISTED BLLOW         Octool N 400 LISTED BLLOW           WILLIPS, LESTER A. PROCTORVILLE, DHIO 45609         N=00-00 N 40 LOI 4 N=000.000 RES_USE CODE 500 L,010 00 1.010         SM/RE           WILLIPS, LESTER RACEL-10 Is-013-000.000         UNION ROME SUB SEMER ASSESSMENT RES_USE CODE 500 00 00 00         SM/RE         SM/RE           WILLIPS, LESTER RACEL-10 Is-013-060.000         UNION ROME SUB SEMER ASSESSMENT RES_USE CODE 500 00 00         SM/RE         SM/RE           WILLIPS, LESTER RACEL-10 Is-015-0600.222 00 00         OO         OO         OO         OO           WILLIPS, LESTER RACEL-10 Is-015-0600.222 00 00         OO         OO         OO         OO           PROCTORVILLE, OH.         45699         1,010         3,830         4,840         SM/RE         SM/RE           TAX RATE 375 AT REP FACTOR 04.0546 OTH REP FACTOR 04.0546         LAWRENCE LAWRENCE IS-REAL TAX LIST AND DUPLICA OF REAL AND PUBLIC UTILITY PROPERTY TAX REF 100 00.004 RES USE CODE SOO IL-010 3,830         TAX EST CANNOD SPECIAL ASSESSMENTS         TAX SEESSMENTS         TAX SEESSMENTS         OLZO/P9         TAX S	ID 18-015-0500.000	2,010	100	2,110	Betty I. Phillips	Judd 4.	TINA	Philli p	25-			
NUTE 3 B0X 008         N 40 FT L0T 4           PROCINK LLE, OHIO 45669         N 40 FT L0T 4           PROCINK LLE, OHIO 45669         N 40 FT L0T 4           MILLIPS, LESTER         INION ROME SUB SEKER ASSESSMEN           MT 3 B0X 603         RES USE CODE 500           ARCEL-1D 18-015-0600.0222         NO 00 00           00         00           MT 3 B0X 603         RES USE CODE 500           ARCEL-1D 18-015-0600.222         NO 00           00         00           000         00           ARCEL-1D 18-015-0600.222         00           000         00           000         00           ARCEL-1D 18-015-0600.222         00           000         00           000         00           000         00           000         00           000         00           000         00           0000.00A         RES USE CODE 510           PROCINKVILLE, OH.         45669           1,010         3,830           ARCE PERCENCE         COUNTY MEAL ESTATE TAXES AND PUBLIC UTILITY PROPERTY           TAX RATE JAND         LAWERNE BEAR DENDED TORING 0A ESESSMENTS           OTH RED FACTOR 04.0546         LAWERNER <td>Н</td> <td>OMESITE VA</td> <td>LUE LISTED BEL</td> <td>OW</td> <td></td> <td></td> <td></td> <td></td> <td></td> <td>19-11.03</td> <td></td> <td>and the second</td>	Н	OMESITE VA	LUE LISTED BEL	OW						19-11.03		and the second
ARCEL-10 18-015-0600.000 1,010 00 1,010 1,010 0,000 1,010 0,	3 BOX 608 N	40 FT LOT	Γ 4					•••••		•••••	• • • • • • •	
HILLIPS, LESTER HILLIPS, LESTER PROCTORVILLE, OHIO 45669 RES USE CODE 500 00 00 00 00 00 00 ATTS LONNIE ALONZO & TERESA D PROCTORVILLE, OHIO 45669 1,010 3,830 4,840 TAX RATE 200 TAX RATE 200 COUNTY REAL FAIL AND PUBLIC UTILITY PROPERTY COUNTY REAL FAITE TAXE AND SPECIAL ASSESSMENTS 01/20/89 TAX RATE 200 OUNDRB RAME COUNTY REAL FAITE TAXE AND SPECIAL ASSESSMENTS 01/20/89 TAX RATE 200 OUNDRB ALME COUNTY REAL FAITE TAXES AND SPECIAL ASSESSMENTS 01/20/89 TAXES DESCRIPTION TAX SECRIPTION OUNDRB ALME COUNTY REAL FAITE TAXES AND SPECIAL ASSESSMENTS 01/20/89 TAXES DESCRIPTION TAXES DESCRIPTION OUNDRB ALME OUNDRB					-SAME	-						
TAT 3 BOX 603       T       RES USE CODE 500         ARCCEL-1D 18-015-0600.222       00       00       00         00       00       00       00       00         ATTS LCANTE ALONZO & TERESA       0-00-00 S 40FT LOT 4       0000-00A       RES USE CODE 510         PLO. BOX 208       0000-00A       RES USE CODE 510       0000-00A       RES USE CODE 510         PLO. BOX 208       1.010       3.830       4.840       0000-00A       RES USE CODE 510         TAX RATE 3-00       1.010       3.830       4.840       0000-00A       RES USE CODE 510         TAX RATE 3-00       1.010       3.830       4.840       0000-00A       RES USE CODE 500         OWNER'S MARE 005-000       1.010       3.830       4.840       0000-00A       RES USE CODE 500         MAR RED FACTOR 05.2538       COUNTY REAL ESTATE TAXES AND SPECIAL ASSESSMENTS       01/20/89       TAX YEAR 1988       01/20/89       TAX YEAR 1988         VARENCE ANAME       DISTORY LLOT 4       DISTORY LLE 0.00       TAX SECOME 500       01/20/89       TAX YEAR 1988       01/20/89       TAX YEAR 1988         VARCEL-1D 18-015-0601.000       1.010       1.010       TAX SECOME 500       01/20/89       TAX YEAR 1988       00/20/20/80       00/20/20/80       00/20/20/80 <td></td> <td>ION ROME</td> <td>SUB SEWER ASSES</td> <td>SMEN</td> <td></td> <td>•••••</td> <td></td> <td>••••••</td> <td></td> <td>••••••</td> <td>•••••</td> <td></td>		ION ROME	SUB SEWER ASSES	SMEN		•••••		••••••		••••••	•••••	
OO         OO         OO         OO         OO         OO           ATTS LCNNIE ALONZO & TERESA D RLENE RLENE PROCTORVILLE, OH. 45669         -00-00 S 40FT LOT 4 0000.00A         RES USE CODE 510 RES USE CODE 500 RES	RVILLE, OHIO 45669		RES USE COD	E 500					1000			
RLENE       00000.00A       RES USE CODE 510         PROCTORVILLE, OH. 45669       1,010       3,830       4,840         PROCTORVILLE, OH. 45669       1,010       3,830       4,840         TAX RATE 37:00       Control 1000       Control 1000       Control 1000       Control 1000         TAX RATE 37:00       Control 1000       Contro 1000       Co	10 18-015-0600.222	00	00	00								
P.G. BOX 208       PROCTOR VILLE, OH. 45669       1,010       3,830       4,840       Image: Constraint of the state of the					•••••••••••••••••••	•••••	••••••	• • • • • • • • • •	••••••	••••••	••••••	
MARKENS         DESCRIPTION         TAXES         COUNTY REAL ESTATE TAXES AND SPECIAL ASSESSMENTS         OLIZO/89         TAX YEAR 1988           VAR ARE 51-00         04.0546         1.010         000.000 A RES USE CODE 500         1.010         000.100         1.010         000.100         1.010         000.100         1.010         000.100         1.010         000.100         1.010         000.1010	OX 208			CT CENTRE		13.31						18 Storeste
A/R RED FACTOR 04.0546 OTH RED FACTOR 05.2538       LAWRENCE TAX DISTRICT       COUNTY REAL ESTATE TAXES AND SPECIAL ASSESSMENTS 18-ROME TWP-FAIRLAND S.D.       INTEREST RATE PAGE NO 2537         OWNER'S NAME MAILING ADDRESS       Description       TAXES CHARGED       DECEMBER TAXES       PENALTY       JUNE TAXES       PENALTY       TOTAL DELINQUENT       C.D. DATE         PARCEL-ID 18-015-0601.000       IMPROVEMENTS       TOTAL VALUE       TAXES CODE 500       INTEREST CODE 500       INTEREST CODE 500       INTEREST CODE 500       INTEREST CODE 500         PARCEL-ID 18-015-0700.000       IMPROVEMENTS       TOTAL VALUE       TAXES CODE 500       INTEREST CODE 500       INTEREST CODE 500         PARCEL-ID 18-015-0700.000       INTEREST CODE 500         PARCEL-ID 18-015-0700.000       INTEREST CODE 500         PARCEL-ID 18-015-0700.000       INTEREST CODE 500       INTEREST CODE												
A/R RED FACTOR 04.0546 OTH RED FACTOR 05.2538 LAWEINCE TAX DISTRICT 18-ROME TWP-FAIRLAND S.D. OWNER'S NAME MAILING ADDRESS LAND DESCRIPTION TAXES CHARGED DECEMBER MAILING ADDRESS DOUBLE CODE 500 PARCEL-ID 18-015-0601.000 AATTS LONNIE ALONZO & TERESA D -00-00 S PT LOT 5 0000.00A RES USE CODE 500 PROCTOR VILLE, OH. 45669 PROCTOR VILLE, OH. 45669 PARCEL-ID 18-015-0700.000 WATTS LONNIE ALONZO & TERESA D -00-00 N PT LOT 5 0000.00A RES USE CODE 500 PARCEL-ID 18-015-0700.000 WATTS LONNIE ALONZO & TERESA D -00-00 N PT LOT 5 0000.00A RES USE CODE 500 PARCEL-ID 18-015-0700.000						1 3 -11						
A/R RED FACTOR 04.0546 OTH RED FACTOR 05.2538 LAWRENCE TAX DISTRICT 18-ROME TWP-FAIRLAND S.D. 101/20/89 PAGE NO 2537 OWNER'S NAME MAILING ADDRESS LAND IMPROVEMENTS TOTAL VALUE TAXES CHARGED DECEMBER MAILING ADDRESS D. 000000 ARTIS LONNIE ALONZO & TERESA D -00-00 S PT LOT 5 0000.00A RES USE CODE 500 PROCTOR VILLE, OH. 45669 PROCTOR VILLE, OH. 45669 PAGE AD -00-00 N PT LOT 5 0000.00A RES USE CODE 500 PAGE LOT 10 18-015-0700.000 WATTS LONNIE ALONZO & TERESA D -00-00 N PT LOT 5 0000.00A RES USE CODE 500 PAGE LOT 10 18-015-0700.000												
A/R RED FACTOR 04.0546 OTH RED FACTOR 05.2538 LAWEINCE TAX DISTRICT 18-ROME TWP-FAIRLAND S.D. OWNER'S NAME MAILING ADDRESS LAND DESCRIPTION TAXES CHARGED DECEMBER MAILING ADDRESS DOUBLE CODE 500 PARCEL-ID 18-015-0601.000 AATTS LONNIE ALONZO & TERESA D -00-00 S PT LOT 5 0000.00A RES USE CODE 500 PROCTOR VILLE, OH. 45669 PROCTOR VILLE, OH. 45669 PARCEL-ID 18-015-0700.000 WATTS LONNIE ALONZO & TERESA D -00-00 N PT LOT 5 0000.00A RES USE CODE 500 PARCEL-ID 18-015-0700.000 WATTS LONNIE ALONZO & TERESA D -00-00 N PT LOT 5 0000.00A RES USE CODE 500 PARCEL-ID 18-015-0700.000					•						(	2
A/R RED FACTOR 04.0546 OTH RED FACTOR 05.2538       LAWRENCE TAX DISTRICT       COUNTY REAL ESTATE TAXES AND SPECIAL ASSESSMENTS 18-ROME TWP-FAIRLAND S.D.       INTEREST RATE PAGE NO 2537         OWNER'S NAME MAILING ADDRESS       Description       TAXES CHARGED       DECEMBER TAXES       PENALTY       JUNE TAXES       PENALTY       TOTAL DELINQUENT       C.D. DATE         PARCEL-ID 18-015-0601.000       IMPROVEMENTS       TOTAL VALUE       TAXES CODE 500       INTEREST CODE 500       INTEREST CODE 500       INTEREST CODE 500       INTEREST CODE 500         PARCEL-ID 18-015-0700.000       IMPROVEMENTS       TOTAL VALUE       TAXES CODE 500       INTEREST CODE 500       INTEREST CODE 500         PARCEL-ID 18-015-0700.000       INTEREST CODE 500         PARCEL-ID 18-015-0700.000       INTEREST CODE 500         PARCEL-ID 18-015-0700.000       INTEREST CODE 500       INTEREST CODE												
OTH RED FACTOR 05.2538     TAX DISTRICT     18-ROME TWP-FAIRLAND S.D.     01/20/89     PAGE NO 2537       OWNER'S NAME MAILING ADDRESS     DESCRIPTION     TAXES CHARGED     DECEMBER TAXES     PENALTY     JUNE TAXES     PENALTY     TOTAL DELINQUENT     C.D. DATE       PARCEL-ID     18-015-0601.000     IMPROVEMENTS     TOTAL VALUE     TAXES CHARGED     DECEMBER TAXES     PENALTY     TOTAL DELINQUENT     C.D. DATE       PARCEL-ID     18-015-0601.000     IMPROVEMENTS     TOTAL VALUE     IMPROVEMENTS     TOTAL VALUE     Improvements		TRAN	GENERAL TA	AX LIST A	ND DUPLICA OF REAL	AND PUBLIC		ROPERTY			1988	
DWNER S NAME MAILING ADDRESS     LAND     IMPROVEMENTS     TOTAL VALUE     TAXES     PENALIY     TAXES     PENALIY     DELINQUENT     DATE       PARCEL-ID 18-015-0601.000     -00-00 S PT LOT 5 0000.00A     -00-00 S PT LOT 5     -00-00 S PT LOT 5 <t< td=""><td></td><td></td><td></td><td></td><td></td><td>PECIAL ASSE</td><td>SSMENTS</td><td>01/20</td><td></td><td></td><td>2537</td><td></td></t<>						PECIAL ASSE	SSMENTS	01/20			2537	
MATTS LONNIE ALONZO & TERESA D       -00-00 S PT LOT 5 0000.00A       -00-00 S PT LOT 5 0000.00A         P.O. BOX 208 PROCTOR VILLE, OH. 45669       1.010       00       1.010         PARCEL-ID 18-015-0700.000       -00-00 N PT LOT 5       -00-00 N PT LOT 5         WATTS LENNIE ALONZO & TERESA D       -00-00 N PT LOT 5       -00-00 N PT LOT 5	OWNER'S NAME MAILING ADDRESS	LAND		AL VALUE	TAXES CHARGED		PENALTY	JUNE TAXES	PENALTY	TOTAL DELINQUENT	C.D. DATE	мемо
watts Lonnie Alonzo & Teresa D       -00-00 S PT LOT 5         ARLENE       0000.00A         P.O. BOX 208       0000.00A         PROCTOR VILLE, OH.       45669         PARCEL-ID 18-015-0700.000       1,010         WATTS LONNIE ALONZO & TERESA D       -00-00 N PT LOT 5         WATTS LONNIE ALONZO & TERESA D       -00-00 N PT LOT 5	-10 18-015-0601-000											
PAG. BOX 208 PROCTORVILLE, OH. 45669 PARCEL-ID 18-015-0700.000 WATTS LCNNIE ALONZO & TERESA 0 -00-00 N PT LOT 5 WATTS LCNNIE ALONZO & TERESA 0 -00-00 N PT LOT 5	LONNIE ALONZO & TERESA D	-00-00 S	PT LOT 5			•••••	••••••	•••••		•••••		
WATTS LENNIE ALONZO & TERESA 0 -00-00 N PT LOT 5	BOX 208 ORVILLE, OH. 45669	A00.0000	RES USE COD									
	LONNIE ALONZO & TERESA D	-00-00 N	PT LOT 5	1.7.5.7		•••••	•••••	•••••		•••••		
ARLENE 0000.00A RESUSE CODE 500 P.O. BOX 208 PROCTORVILLE, DH. 45669 1,010 00 1,010	BOX 208	A00.0000	RES USE COD									

-00-00 S 1/2 LOT 6 S 1/2 LOT 6 0000.00A RES USE CODE 599 HOLLEY, DORIS L. C/O DORIS L. SCHLAGEL 

	0000.00A	RES USE CO	DE 599					
PROCTCRVILLE, DHIO 45669-0000 ARCEL-ID 18-015-0800.000	1,010	730	1.740					
				 •• •••••••			•••••	
DLLEY, DORIS L.	-00-00 6 C	CONWAY COURT S	SUBDIV					
O DORIS L. SCHLAGEL	•N PT. 1/2 0000.00A	RES USE CO	ODE 500					
0000T00VILLE 0HIO 45669-0000	0 1,010	00	1,010					
DNAKER, EUGENE A. & PAULINE	-00-00 7 0	CONWAT COOKT S	300011					
2742 EMMONS AVE. HUNTINGTON, WV. 25702-000								
ARCEL-ID 18-015-1000.000	2,050	00	2,050		aber linn			
ONAKER, EUGENE A. & PAULINE	-00-00 8 0	CONWAY COURT	SUBDIV					
TO EUGENE HONAKER	A00.0000	RES USE CO						
HUNTINGTON. W.VA. 25702-0000	0	00						
ARCEL-ID 18-015-1100.000	2,050							
ARDWELL, DANEIL C. & LISA A.	-00-00 9 0	COMMAN SUSSIL				al and and		
		RES USE CO	ODE 500			ALCONG STORY		
ARCEL-ID 18-015-1200.000		6,640						
	16165.22							
		CONTRACTING		 				
CLICAN DR. CH. DE	-00-00 10	CONWAY COURT						
HE NAZARENE INC. RT. 3 BOX 612	A00.0000	RES USE CO	ODE 500					
PROCTORVILLE. OHIO 45669		00						
PARCEL-ID 18-015-1300.000								
ARSH. GEORGE L. & JESSIE L.	-00-00 11	Commit Cost	Descent 7	-				
RT. 3 BOX 614 PROCTORVILLE, OHIO	A00.000A	RES USE CO	ODE 599					
PARCEL-ID 18-015-1400.000				-				
ANOLI	2,050	230	20200					
					11.13			
			1					
	A COLORADO AND A COLO							

A/R RED FACTOR 04.0546 OTH RED FACTOR 05.2538	TAX DISTRICT 18-ROME TWP-FA IRLAND	AND DUPLICATE OF REAL EAL ESTATE TAXES AND S S.D.	PECIAL ASSESSM	ITY PROPERTY IENTS 01/20	TAX YEAI INTEREST RATI 789 PAGE NO	E
OWNER'S NAME MAILING ADDRESS	DESCRIPTION LAND IMPROVEMENTS TOTAL VALUE	TAXES CHARGED	DECEMBER TAXES PEN	ALTY JUNE TAXES	PENALTY TOTAL	C.D.
				TAXES	DELINQUEN	T DATE MEMO
ARSH, GEORGE L. & JESSIE L. RT. 3 BOX 614			•••••••••••			
PROCTORVILLE, OHIO	0000.00A RES USE CODE 500					
ARCEL-ID 18-015-1500.000	00 090			Cart Street Car	The second second	
CUNG, HAZEL EMILE	-00-00 12 CONWAY COURT	••••••	• • • • • • • • • • • • • • • • • • • •			
PROCTORVILLE, OHIO	SOUTH 1/2 40 ONLY 0000.00A RES USE CODE 599		107. 108. P. 10	the second		
RCEL-ID 18-015-1501.000	890 40 930					
			E STATISTICS			
UNG, HAZEL EMILE T. 3 BCX 616	-00-00 13 CONWAY CT. WHOLE					• • • • • • • •
ROCTORVILLE, OHIO 45669 RCEL-ID 18-015-1600.000	0000.00A RES USE CODE 500	A REAL PROPERTY OF		the second		
	2,050 00 2,050					
RDWELL, STANDARD & GENEVIEV	E -00-00 14 CONWAY COURT SUBDI					
/O STANDARD O. CARDWELL JR. .C. BOX 683	V				COCCE ENERGY	
ROCTORVILLE, OHIO 45619 AND CONTRACT		and the second se		and the second		
RCEL-ID 18-015-1700.000	2,050 70 2,120				a state and a state of the	
	-00-00 15 CONWAY COURT SUBDI		•••••••••••		•••••••	
T 3 BOX 618	0000.00A RES USE CODE 599					
RCEL-ID 18-015-1800.000	2,050 1,060 3,110					
					a second second	
	KUNION ROME SUB SEWER ASSESSMEN					
T 3 BOX 618 ROCTORVILLE, OHIO 45669	RES USE CODE 500					
RCEL-ID 18-015-1800.222	00 00 00					
RLEY, LYDIA	-00-00 16 CONWAY COURT SUBDI					
/O JULIA DONTA .O. BXO 1420	V 0000.00A RES USE CODE 599					
UNTINGTON, WEST VI 25702 RCEL-ID 18-016-0100.000	2,050 300 2,350					
-23-88 272.67 12-23-88	19.36					
	UNION ROME SUB SEWER ASSESSMEN					
/O MARTIN, CONNIE & DANNY T 3 BOX 618	1			E. Santa		
ROCTORVILLE, OHIO 45669	RES USE CODE 500					
RCEL-ID 18-016-0100.222	00 00 00	And the second				
CARTNEY, EVELYN L.	-00-00 17 CONWAY COURT SUBDI		•••••••••••	•••••	•••••••••••••••••••••••••••••••••••••••	
.O. BOX 283 ROCTORVILLE, OHIO 45669-00	0 0000.00A RES USE CODE 500		ALC: NO	10 10 10 10	TRUE NO DE	
RCEL-ID 18-016-0200.000	2,050 00 2,050				1 (A 14 54 55	
				12 2 20		
		The second s	The state of the	at a constant	No. of Street, or other	
						1
C C						
-		-				
TAX RATE 3400 A/R RED FACTOR 04.0546	GENERAL TAX LIST	AND DUPLICA OF REAL	AND PUBLIC UTIL	ITY PROPERTY	TAX YEA	E
OTH RED FACTOR 05.2538	TAX DISTRICT 18-ROME TWP-FAIRLAND	S.D.	A BOILT HOULDOW	01/20	PAGE N	0 2539
OWNER'S NAME MAILING ADDRESS	DESCRIPTION	TAXES CHARGED	DECEMBER TAXES PEN	NALTY JUNE TAXES	PENALTY TOTAL DELINQUEN	T DATE MEMO
MALING ADDILLUU	LAND IMPAUVEMENTS IDTAL VALUE					
		The second second				
ARRY, PAUL & CAROLYN	-00-00 18 CONWAY COURT SUBDI					
RT. 3 DAISY DRIVE PROCTORVILLE, OHIO	0000.00A RES USE CODE 599				The second	
ARCEL-ID 18-016-0300.000	1,570 2,030 3,600					
RUMFIELD, HARCLD & WENONA	-00-00 18 CONWAY COURT SUBDI					
PROCTORVILLE, OHIO 45669-0	00 0000.00A RES USE CODE 599			The second		
ARCEL-ID 18-016-0400.000	3,140 1,900 5,040	)				
	-00-00 19 CONMAY COURT SUBDI		••••••••••	•••••	••••••	•••••
	-00-00 IQ CONWAY COURT SUBDI					

CACE, HAZEL	-00-00 19 C	ONWAY COURT	SUBDI					
EACE, HAZEL /O RICHARD NEACE	V					Contraction of the second		
RI.3 BOX 596	A00.000A	RES USE C	ODE 599					
RI.3 BOX 596	0000000							
PROCTORVILLE, OHIO 45669	2 140	70	3.210	and the second				
ARCEL-ID 18-016-0500.000	3,140	10	Siere					
			CURDI					
ORBY, SALLY ANN	-00-00 20 C	LUNWAT COURT	30801			and the second se		
C/O CHARLES RIGNEY RT 4 BOX 345	VN 90'	O STATISTICS OF						
OT 4 BOX 345	A00.000A	RES USE C	ODE 500					
PROCTORVILLE, OHIO 45669			Total a cable of					
PROCTORVILLE, OHIO 45669 ARCEL-ID 18-016-0600.000	1.570	00	1,570					
ARCEL-ID 18-016-0600.000	11210	A REAL PROPERTY.	and the second second				a la de alta a	
SOWMAN, GLENITH R. & BRENDA	20 CONHAY CO	IPT S. D. S	PT.					
OWMAN, GLENITH R. & BRENDA	20 CUNWAT COO	KI 3. 0		No. of Contract of Contract of Contract				
RT. 3 BOX 622	90.			second second in the second				
PROCTORVILLE, OHIO 45669								
\$7.000 SALE ON 1/29/86								
PARCEL-ID 18-016-0700.000	1,570	40	1,010					
BOWMAN, GLENN & BRENDE	UNION ROME SU	JB SEWER ASS	ESSMEN					
BUWMAN, OLLIN & DIGINE	T							
RT 3 BOX 622 0HIO 45669		RES USE C	ODE 500				and the second s	
PROCIDIVILLET	the second se		and the second second		CONTRACTOR OF THE			
Y	00	00	00				i i i	
PARCEL-ID 18-016-0700.222	00	Contraction of the second						
	-00-00 N PT	- 00 LOT 21						
CORRY. SALLY ANN	-00-00 N F	SEC USE I	ODE 500					
ORD I DOX 345	0000.00A	RES USE C	OUE JUS					
GORBY, SALLY ANN RT 4 BOX 345 PROCTORVILLE OHIO 45669								
PARCEL-ID 18-016-0800.000	1,370	00	1,370					
ARCEL-ID 18-010-0000000	and the standard state of the s							
PETTIT DALE ANN PO BOX 711 CHESAPEAKE OHIO 45619	-00-00 N P	I LOT 21						
FETTIT DALE ANN	CONWAY COUR	T SD	And Statistics					
PO BOX 711	0000.004	RES USE	CODE 500					
CHESAPEAKE OHIO 49019	0000.004	1.20	ALC: NOT THE REAL OF					
PARCEL-ID 18-016-0801.000	3,140	00	3.140					
	3,140	00						
	A CONTRACTOR	and the second s						
COLLINS, GEORGE LEE & MARY E.	-00-00 S P	r 90 LUI 22	DT 10					
RT. 3 BOX 601	CONWAY COURT	r SD	S PI LO				11	
RT. 3 BOX 601 PROCTORVILLE, OHIO 45669-00	A00.0000 TOA	RES USE	CODE 244		and the second s			
PROCTORVILLE, ONIO 000	4.							
PARCEL-ID 18-016-0900.000	910	00	910					
			Contraction of the local division of the loc					
	A DESCRIPTION OF							
				and the second				
	1 1 1 1 1 1 1 1 1 1 1 1 1 1 1 1 1 1 1 1						11	
	A STATISTICS AND A STAT		A Contraction of the second					
	A DATE OF THE OWNER							





TAX RATE 37.10 A/R RED FACTOR 04.0546 OTH RED FACTOR 05.2538 OWNER'S NAME		GENERAL TAX LIST COUNTY RI ROME TWP-FAIRLAND	AND DUPLICATE OF REAL EAL ESTATE TAXES AND S S.D.	AND PUBLIC U	SMENTS		TAX YEAR 1988 REST RATE PAGE NO 2540	•
MAILING ADDRESS	the second se	SCRIPTION	TAXES CHARGED	DECEMBER TAXES	PENALTY JUNI TAXE	S PENALTY	TOTAL C.D. DELINQUENT DATE	МЕМО
DLLINS, GEORGE LEE & MARY E. RT. 3 BOX 601		GT 22 RES USE CODE 599		••••••				
PROCTORVILLE, OHIO ARCEL-ID 18-016-0901.000	910	00 910						-
OLLINS, GEORGE L. & MARY E. RT 3 BOX 601	UNION ROME SUB	SEWER ASSESSMEN		•••••••	••••••	•••••	••••••	
PROCTORVILLE, OHIO 45669 ARCEL-ID 18-016-0901.222	00	RES USE CODE 500						
			and the stand of the					
UNN, LARRY S. RT.3 BOX 602	-00-00 S PT I S PT LOT 23							•
PROCTORVILLE, OH. 45669-000 ARCEL-ID 18-016-1000.000	0000.00A	RES USE CODE 599		12132-123	2.0 1 2.5			
	2,750	100 2,850						
ORBY, SALLY C/O CHARLES RIGNEY	-00-00 N PT	POFT LOT 23 RES USE CODE 500	••••••		••••••	•••••	••••••	
RT 4 BOX 345 PROCTORVILLE, OHIO 45669 PARCEL-ID 18-016-1001.000	1,570	00 1,570						C. Stars
HILLIPS, DONALD LEE & HILLIPS, NANCY MAY	-00-00 S PT I	RES USE CODE 500	••••••	••••••	•••••	•••••	•••••	•
RT. 3 BOX 603 PROCTORVILLE, DH. 45669-000 ARCEL-ID 18-016-1002.000	0 1,770							
LLS, ELCISE N.		WAY COURT SUBDI				•••••		
316 18TH ST. W. HUNTINGTON, W. VA. ARCEL-ID 18-016-1100.000	V 0000.00A	RES USE CODE 500		5				
6-01-88 TRNSF TO 18-016-110	00.000 SMITH .	DON CHRISTOPHER		10.00				
MITH JON CHRISTOPHER & MARY E	-00-00 24 CO	NWAY COURT SUBDI	••••••					
RT. 1 BOX 320 PROCTORVILLE, OHIO 45669	0000.00A	RES USE CODE 500	Contract States					
ARCEL-ID 18-016-1100.000 06-01-88 TRNSF FROM 18-016-110	810	00 810						
	A State State		The second second					
ARST, HELEN A.	-00-00 1 BRO	DKOVER EST. SUB.						
RT. 4 BCX 354 PROCTORVILLE, OHIO 45669 ARCEL-ID 18-016-1300.000		RES USE CODE 510						
		21,320 23,700 E LISTED BELOW 21,320 23,700	the second second					
ARST, HELEN A.	-00-00 2 BRO	OKOVER EST. SUB.			••••••	•••••	•••••	••
RT. 4 BOX 354 PROCTCRVILLE, OHIO 45669	NO. 1 0000.00A	RES USE CODE 500	,	1. 1. 1. 1. 1. 1.				a anna an ta
	1.		and the second second	a fill and the second				
-								
TAX RATE 31-0 A/R RED FACTOR 04.0546 OTH RED FACTOR 05.2538	LAWRENCE TAX DISTRICT 18	GENERAL TAX LIST COUNTY R -ROME TWP-FAIRLAND	AND DUPLICA OF REAL EAL ESTATE TAXES AND S.D.	AND PUBLIC U	SMENTS	Y INTE	TAX YEAR 1988 REST RATE PAGE NO 2541	-
OWNER'S NAME MAILING ADDRESS	A PROPERTY OF A DESCRIPTION OF A DESCRIP	SCRIPTION DVEMENTS TOTAL VALUE	TAXES CHARGED	DECEMBER TAXES	PENALTY JUN	E PENALTY	TOTAL C.D. DELINQUENT DATE	мемо
PARCEL-ID 18-016-1400.000	2,380	00 2,380						
YAUDAS EILEEN	-00-00 3 BRO	OKOVER EST. SUB.		••••••			••••••	
BOX 286 RT. 4 PROCTORVILLE, OHIO 45619	NO. 1 0000.00A	RES USE CODE 510						
PARCEL-ID 18-016-1500.000	2,380	20,450 22,830						A CONTRACTOR
	HOMESITE VALU	E LISTED BELOW 20,450 22,830						
								•

PARCEL-ID 18-016-1500.000	2,380 20,450 22,830 HOMESITE VALUE LISTED BELOW 2,380 20,450 22,830	
MAUK, JOHN D. & DONNA K. RT. 4 BOX 356 PROCTORVILLE, OHIO	-00-00 4 BROOKOVER EST. SUB. NO. 1 0000.00A RES USE CODE 500	
PARCEL-ID 18-016-1600.000	2,380 00 2,380	

PROCTORVILLE, OHIO PARCEL-ID 18-016-1600.000	NO. 1 0000.00A RES USE CODE 500 2,380 00 2,380					
PARCEL-ID 18-016-1600.000			and a starting and a start of			
	2.380 00 2.380					
	21500 00 000					
AUK. JOHN D. & DONNA K.	-00-00 5 BROUKUVER EST. SUB.					
RT. 4 BOX 356	NO. 1					
PROCTORVILLE, OHIO	0000.00A RES USE CODE 510					
ARCEL-ID 18-016-1700.000	2,380 23,450 25,830	A STATE OF THE STA		A REAL PROPERTY OF A REAL PROPER		
	HOMESITE VALUE LISTED BELOW		A CLOSED COMPANY			
	2,380 23,450 25,830					
MAUK, JOHN D. & DONNA K.	-00-00 W1/2 PI 40 LOT 6					
RT. 4 BOX 356	0000.00A RES USE CODE 500					
PROCTORVILLE, OHIO	1,210 00 1,210					
ANOLE						
		Box 259-A				
GARY L. BLANKENSHIP	-00-00 PT E1/2 LOT 6 0000.00A RES USE CODE 500	Proc. Ohio				
ROUTE 4. BEULAH LANE	0000.00A RES USE CODE SUC	1 in A Robin 69	alina			
PROCTORVILLE, OHIO 45669	-00-00 PT E172 LDT S CODE 500 0000.00A RES USE CODE 500 1,210 00 1,210	Rick C. + NUDIN O. CP	(107)			
PARCEL-ID 18-016-1801.000	1,210 00 1.1.1					
GARY L. BLANKENSHIP	-00-00 7 BROOKOVER EST SD		A second second			
BOUTE 4. BEULAH LANE	-00-00 7 BROOKOVER EST SD NO 1 LESS E 3 0000.00A RES USE CODE 500	- Same -				
PROCTORVILLE, OHIO 45669						
PARCEL-ID 18-017-0100.000	1,330 00 1,330				11	
BURCHAM, THOMAS L. & SANDRA B.	-00-00 7 BROOKOVER EST SD	A STATE OF THE STA				
006	NO 1 E 35' ONLY DODD-DOA BES USE CODE 500					
C/O TICOR REALTY TAX SERVICE	0000.00A RES USE CODE 500					
24650 CENTER RIDGE RD.	1,050 00 1,050					
WESTLAKE. OHIO 44145-562	0					
PARCEL-ID 18-017-0101.000						
	-00-00 & BROOKOVER EST. SUB.					
BURCHAM, THOMAS L. & SANDRA B. C/O LINCOLN FED. SAV. & LOAN	-00-00 8 BROOKOVER EST. SUB.					
C/O LINCOLN FED. SAV. & LOAN	0000.00A RES USE CODE 510	A STATE OF A STATE OF A STATE				
C/D TICOR REALTY TAX SERVICE						
24650 CENTER RIDGE RD.	2,380 25,000 BELOW					
SUITE 245	HOMESITE VALUE LISTED BELOW 2,380 25,000 27,380		A STREET BOOM			
UESTIAKE, OHIO 44145-504	0 2,380 25,000					
PARCEL-ID 18-017-0200.000						
			A STATE OF THE OWNER			
				A CONTRACT OF A DESCRIPTION OF A DESCRIP		
			A CONTRACTOR OF THE STATE			10000

Non- the stand stand Received Lists (number (sector will stand be and be and the stand stand be and be and the stand stand be and the stand stand stand be and the stand stand stand be and the stand stand stand stand stand the stand stand stand stand stand stand stand the stand stand stand stand stand stand stand the stand stand stand stand stand stand stand stand stand the stand stand stand stand stand stand stand stand stand stand the stand stand the stand	OWNER'S NAME MAILING ADDRESS	LAND	DESCRIPTION APROVEMENTS TOTAL	VALUE	TAXES CHARG	ED	TAXES	PENALTY	JUNE TAXES	PENALTY TOTA	NO 2542	
Nit - B. 2012 400         No. 1							TARES		TAXES	DELINO		MEMO
Ni - 6, 2002         No. 1, 2002	NNEY, PAUL E. & DIXIE L.	-00-00 9 8	ROOKOVED EST C									
MARCE-10         10-017-0300.000         Marce 10	T. 4 BOX 361	NO. 1				0.000.000	100000				•••••	
MARKE 102 A 12- KATT         Marke 10-		A00.000	RES USE CODE	510								
11.210         25.470         27.000           WAREE, DUCLAS, CALTY, 10.500         30.00         RES. VIE COLES 10.0           WAREE, DUCLAS, CALTY, 10.500         30.00         RES. VIE COLES 10.0           WAREE, DUCLAS, CALTY, 10.500         30.00         RES. VIE COLES 10.0           WAREE, DUCLAS, CALTY, 10.500         30.00         RES. VIE COLES 10.0           WAREE, DUCLAS, CALTY, 10.500         30.00         RES. VIE COLES 10.0           WAREE, DUCLAS, CALTY, 10.500         30.00         RES. VIE COLES 10.0           WAREE, DUCLAS, CALTY, 10.500         30.00         RES. VIE COLES 10.0           WAREE, DUCLAS, CALTY, 10.500         30.00         RES. VIE COLES 10.0           WAREE, DUCLAS, CALTY, 10.500         30.00         70.000           VIE COLES 10.0         30.00         70.000           WAREE, DUCLAS, CALTY, 10.0         30.00         70.000           WAREE, DUCLAS, CALTY, 10.0         30.00         70.000           WAREE, DUCLAS, CALTY, 10.0         30.000         70.000           WAREE, DUCLAS, CALTY, 10.0         30.000         70.000           WAREE, DUCLAS, 10.0         30.000         70.000           WAREE, DUCLAS, 10.0         30.000         70.000         70.000           WAREE, DUCLAS, 10.0         30.0000 <td></td>												
NYARE, UCLAN, C. KITY         -00-00 10 ADDROVER 231. SUB           WARE, UCLAN, C. KITY         -00-00 10 ADDROVER 231. SUB           WARE, UD 10-01-00000000         2230. N7,720           WARE, UD 10-01-000000000         200.000           WARE, UD 10-01-000000000         200.000           WARE, UD 10-01-000000000         200.000           WARE, UD 10-01-0000000000         200.000           WARE, UD 10-01-00000000000000000000000000000000		1,210	25,870 2	7,080								
NUCLEAR ULLE         DUID         Schematic         Schematic <ths< td=""><td>YNARD, LUCIAN E. &amp; KITTY</td><td>-00-00 10</td><td>BROOKOVER EST.</td><td>SUB</td><td>••••••</td><td></td><td></td><td>••••••</td><td></td><td></td><td></td><td></td></ths<>	YNARD, LUCIAN E. & KITTY	-00-00 10	BROOKOVER EST.	SUB	••••••			••••••				
MARCHE 18 16-01 F-0460-000 2-330 17/200 20:000 2-330 17/200 20:000 2-330 17/200 20:000 2-330 17/200 20:000 2-300 11 500000000 5151 500 900 000 20:000 900 000 900 000	ROCTORVILLE, OHIO 45669-000		RES USE CODE	510								
PORS_ITE VALUE (LITTO BELGS 23350 11/2020 2000         PORS_ITE VALUE (LITTO BELGS 23350 11/2020 2000)         PORS_ITE VALUE (LITTO BELGS 23350 11/2020 2000)           NULL SECOND 500 ASSAULTS (LITTO SECOND MERCEND 11=017-0300.000)         00         00         00         00           NULL SECOND 500 ASSAULTS (LITTO SECOND MERCEND 11=017-0300.000)         00         00         00         00         00         00           NULL SECOND 500 ASSAULTS (LITTO SECOND MERCEND 11=017-0300.000)         00	RCEL-ID 18-017-0400.000							-				
NUM         Constraint         Constraint <td></td> <td>HOMESITE VA</td> <td>LUE LISTED BELO</td> <td>W</td> <td></td> <td></td> <td></td> <td></td> <td></td> <td>and the second</td> <td></td> <td></td>		HOMESITE VA	LUE LISTED BELO	W						and the second		
TATE BILL 1420-010         "000-00.00         ARES USE ECODE S10           -720-48 TRASE TO 18-017-0300.000         "000-00.00         "000-00.00         "000-00.00         "000-00.00           -720-48 TRASE TO 18-017-0300.000         "000-1         "000-00.00         "000-1         "000-1           MALL REF         "100-1         "000-1         "000-1         "000-1         "000-1           MALL REF         "000-1         "000-1         "000-1         "000-1         "000-1           VALUE REF         "000-1         "000-1         "000-1         "000-1         "000-1           -200-86 TRASE FROM 18-017-0500.000         "000-1         REF USE REF         "100-1         "000-1           -200-01 Z BROCKOVER EST. SUB         "000-0.000         "MLL, CECKEE D. E LIS E         "000-1         "000-1           TAT BROCKOVER EST. SUB         "000-0.000         "MLL, CECKEE D. E LIS E         "000-1         "000-1           REFLE 10 18-017-0500.000         "000-0.000         RES USE CODE SD0         "000-1         "000-1           MECH 10 18-017-0500.000         "000-0.000         RES USE CODE SD0         "000-1         "000-1           MECH 10 18-017-0500.000         "000-0.000         RES USE CODE S10         "000-0.000         "2,4600         "000-0.000         "00												
ARCL-10 19-017-0000.000       000000       0000000       00000000       00000000       000000000000000000000000000000000000		-00-00 11 NO. 1	BROOKOVER EST.	SUB								
-20-80 TANSF TC 18-017-0300.000 "ALL, LIB © LIFE ESTATE T. 4. 100 - 0 II \$ BROROVER EST. 506 MULL 101 1. 4. 100 - 0 II \$ BROROVER EST. 506 MOCTAVILLE ONLO 4564 PROTOVILLE ONLO 4564 PROTOVILLE ONLO 4564 PROTOVILLE ONLO 4564 -20-80 TANSF ROM IB-017-0300.000 "ALL 06006 Dr. 6 LIB EST T. 5. 800 507 REEL-10 IS-017-0300.000 REEL-10 IS-017-0	ROCTORVILLE, OHIO 45669		RES USE CODE	510								
Litter         -00-00 11 BRODOVER EST. SUB           NALL REM         -00-00 11 BRODOVER EST. SUB           NALL REM         -00-00 11 BRODOVER EST. SUB           No. 1         -00-00 11 BRODOVER EST. SUB           No. 1         -00-00 11 BRODOVER EST. SUB           No. 1         -00-00 11 BRODOVER EST. SUB           -20-05 TRASE FROM LB-017-0500.000         -00-00 12 BRODOVER EST. SUB           -20-05 TRASE FROM LB-017-0500.000         -00-00 12 BRODOVER EST. SUB           -20-05 TRASE FROM LB-017-0500.000         -00-00 12 BRODOVER EST. SUB           -20-05 TRASE FROM LB-017-0500.000         -00-00 12 BRODOVER EST. SUB           -00-00 12 BRODOVER EST. SUB         -00-00 13 BRODOVER EST. SUB           -00-00 13 BRODOVER EST. SUB         -00-00 13 BRODOVER EST. SUB           -00-00 15 BRODOVER EST. SUB         -00-00 15 BRODOVER EST. SUB           -00-00 15 BRODOVER EST. SUB         -00-00 15 BRODOVER EST. SUB           -00-00 15 BRODOVER EST. SUB         -00-00 15 BRODOVER EST. SUB           -00-00 15 BRODOVER EST. SUB         -00-00 15 BRODOVER EST. SUB           -00-00 15 BRODOVER EST. SUB         Cary L Blan Kenship           -00-00 15 BRODOVER EST. SUB         Cary L Blan Kenship           -00-00 15 BRODOVER EST. SUB         COUNTY REAL ESTATE TAXES AND SECOL ASSESSIENT           0000-000         2,380         00	and the second se	00	00	00								
LL, LEE       LIFE ESTAR FALL (14) Fall       -00-00 LI BROOKOVER EST. SUB 1000.00A       -00-00 LI BROOKOVER EST. SUB 1000.00A         MCCTORVILLES ONICO TACE HASE FROM LE-01010-500.000 HUM LISTS MALEL 11210 BELOS (15) MALEL 112100 DELOS (15) MALEL 11210 BELOS (15) MALEL 112100 BELOS (15) MALEL 11210 BELOS (15) MALEL 11210 BE	20-00 IRNSF IU 18-017-050	HALL	LIBE LIFE	ESTATE								
HALE REM         -00-0010000000000000000000000000000000		-00-00 11	BROOKOVER EST.	SUB	•••••							
NRCTRAFILES, DHID 55669 WORLSOLD 14: 10:000-0000 WORLSOLD 22,300       22,300 WORLSOLD 32,300 WORLSOLD 22,300 WORLSOLD	HALL REM	NO. 1										
HORESTE VALUE LISTE DE COLUMN 32,300     19,200     22,200       -20-88 TRNSF FROM 18-017-0500,000     HOLE STE VALUE LISTE DE COLUMN 30,30,000     HOLE STE VALUE LISTE DE COLUMN 30,30,000     HOLE STE VALUE LISTE DE COLUMN 40,300       RCCTORVILLE, OHIO 4566-90     10,920     10,220     16,420       RCCTORVILLE, OHIO 4566-90     12,220     16,420       RCCTORVILLE, OHIO 4566-90     000,004     RES USE CODE 500       RCCTORVILLE, OHIO 4566-90     000,004     RES USE CODE 501       RCCTORVILLE, OHIO 4506-90     000,004     RES USE CODE 501       RCCTOR 04,0546     COUNTY REAL ESTATE TAXES AND SPECIAL ASSE	ROCTORVILLE, OHIO 45669			The state of the								
-20-86 TRNSF FROM 18-017-050.000 - MALK, GEORE D. C. LIB E. TLEDGE, ELDON L. & BARBARA -00-00 12 BROUKOVER EST. SUB MCCTORVILLE, JUNIO REEL-10 18-017-0600.000 REEL-10 18-017-070C.000 REEL-10 18-017-070C.000 REEL-10 18-017-070C.000 2.460 0 2.460 -00-00 13 BROUKOVER EST. SUB -00-00 13 BROUKOVER EST. SUB -00-00 13 BROUKOVER EST. SUB -00-00 13 BROUKOVER EST. SUB -00-00 14 BROUKOVER EST. SUB -00-00 15 BROUKOVER EST. SUB -00-00 16 BROUKOVER EST. SUB -00-00 17 BROUKOVER EST. SUB -00-00 16 BROUKOVER ES	NCEL-10 18-017-0500.000	HOMESITE VA	LUE LISTED BELO							a survey a		
TXX.NICE       -00-00 12 MODADAGE SST. SUB NOC 1       -00-00 12 MODADAGE SST. SUB NOC 1         -00-00 12 MODADAGE SST. SUB NOCTORVILLE, folio 45.000 RCEL-10 18-017-0500.000       -00-00 12 MODADAGE SST. SUB NOC 1       -00-00 12 MODADAGE SST. SUB NOC 1         -00-00 12 MODADAGE SST. SUB NOCTORVILLE, folio 45.000 RCEL-10 18-017-0500.000       -00-01 15 MODADAGE SST. SUB NOC 1       -00-00 12 MODADAGE SST. SUB NOC 1       -00-01 15 MODADAGE SST. SUB NOC 1         -00-00 12 MODADAGE SST. SUB NOCTORVILLE, folio 45.000 RCEL-10 18-017-0500.000       -00-01 15 MODADAGE SST. SUB NOC 1       -00-00 16 MODADAGE SST. SUB NOC 1       -00-00 16 MODADAGE SST. SUB NOC 1       -00-00 16 MODADAGE SST. SUB NOC 1       -00-00 17 MODADAGE SST. SUB NOC 1       -00-00 16 MODADAGE SST. SUB NOC 1	-20-88 TRNSF FROM 18-017-050	2,380	19,920 2	2.300								
TAX PARE 50- NO 1 10-017-0500.000       -00-00 12 BROOKOVER EST. SUB NO. 1 RES USE CODE SID 2,380 12,240       14,620         THE BOE FLICEN L. & BARBARA J. -00-00 13 BROOKOVER EST. SUB NO. 1 RES USE CODE SID NO. 1       14,620       1         THE BOE FLICEN L. & BARBARA J. -00-00 13 BROOKOVER EST. SUB NO. 1       14,620       1         THE BOE FLICEN L. & BARBARA J. -00-00 13 BROOKOVER EST. SUB NO. 1       14,620       1         THE BOE FLICEN L. & BARBARA J. -00-00 13 BROOKOVER EST. SUB NO. 1       000 2,460       1       1         NO T LEW LINE OF COLOUDO       2,460       00 2,460       1       1         NO T LEW LINE OF COLOUDO       2,460       00 2,460       1       1         NOT LEW LINE OF COLOUDO       2,460       00 2,480       1       1         NOT LEW LINE OF COLOUDO       -00-00 15 BROOKOVER EST. SUB NO. 1       000 2,380       0       2,380         NOT LINE OF COLOUDO       -00-01 15 BROOKOVER EST. SUB NO. 1       000 2,380       0       2,380       0         NUTININCIN, N. N. N. A. 2,380       00 2,380       00 2,380       0       0.2,380       0       1         NAREE FOUR OF 00.0556 OFH RED FOUR OF 00.0556       -00-00 15 BROOKOVER EST. SUB LAWRENCE DIE FOUR OF 00.0556       00000000       100000000       1000000000000000000000000000000000000			a construction a c									
RRCTGNULLE_OHIO         45669         0000.000         RES USE CODE         100           RCE-LD         138-01-0600.000         13000.000         RES USE CODE         100           RCE-LD         138-01-0600.000         140000         140000         140000           RCE-LD         18-01-0600.000         140000         140000         140000         140000           RCE-LD         18-01-0700.000         2,380         000.000         RES USE CODE         500           RCE-LD         18-01-0700.000         2,480         000.000         RES USE CODE         500           RCE-LD         18-01-0700.000         2,480         000.000         RES USE CODE         500           RCE-LD         18-01-0700.000         2,480         000.000         RES USE CODE         500           RCE-LD         18-01-0700.000         2,380         000.2460         500         500           RCE-LD         18-01-000.000         2,380         000.2380         7000         500000           2,380         000.000         2,380         000.2380         7000         7000         7000           RCE-LD         18-017-0900.000         2,380         0000.2380         2,380         70000         73000         70000 <td>TLEDGE, ELDEN L. &amp; BARBARA J</td> <td></td> <td>BROOKOVER EST.</td> <td>SUB</td> <td>•••••</td> <td>••••••</td> <td></td> <td>••••••</td> <td>••••••</td> <td>•••••</td> <td></td> <td></td>	TLEDGE, ELDEN L. & BARBARA J		BROOKOVER EST.	SUB	•••••	••••••		••••••	••••••	•••••		
Interpret ELON L. 6 BARBARA J.       -00-00 13 BROOKOVER EST. SUB         Interpret ELON L. 6 BARBARA J.       -00-00 13 BROOKOVER EST. SUB         Interpret ELON L. 6 BARBARA J.       -00-00 13 BROOKOVER EST. SUB         Interpret ELON L. 6 BARBARA J.       -00-00 13 BROOKOVER EST. SUB         Interpret ELON L. 6 BARBARA J.       -00-00 13 BROOKOVER EST. SUB         Interpret ELON L. 6 BARBARA J.       -00-00 13 BROOKOVER EST. SUB         No. 1       000.00A RES USE CODE 500         2,460       00 2,460         Interpret ELON L. 6 BARBARA J.       -00-00 14 BROOKOVER EST. SUB         Interpret ELON L. 6 BARBARA J.       -00-00 14 BROOKOVER EST. SUB         Interpret ELON L. 6 BARBARA J.       -00-00 14 BROOKOVER EST. SUB         Interpret ELON L. 6 BARBARA J.       -00-00 15 BROOKOVER EST. SUB         Interpret ELON L. 6 BARBARA J.       -00-00 15 BROOKOVER EST. SUB         Interpret ELON L. 6 BARBARA J.       -00-00 15 BROOKOVER EST. SUB         Interpret ELON L. 6 BARBARA J.       -00-00 15 BROOKOVER EST. SUB         Interpret ELON L. 6 BARBARA J.       -00-00 15 BROOKOVER EST. SUB         Interpret ELON L. 6 BARBARA J.       -00-00 15 BROOKOVER EST. SUB         Interpret ELON L. 6 BARBARA J.       -00-00 15 BROOKOVER EST. SUB         Interpret ELON L. 6 BARBARA J.       Interpret ELON L. 6 BARBARA J.         Interpret ELON L			RES USE CODE	510								
HOMESTE VALUE LISTE D BELON 2,380 12,240         -00-00 13 BRODKOVER EST. SUB NO. 1         -00-00 13 BRODKOVER EST. SUB NO. 1         -00-00 13 BRODKOVER EST. SUB NO. 1         -00-00 14 BRODKOVER EST. SUB NO. 1         -00-00 15 BRODKOVER EST. SUB NO. 2,380         -00-00 15 BRODKOVER EST. SUB NO. 1         -00-00 15 BRODKOVER EST. SUB NO. 2,380         -00-00 15 BRODKOVER EST. SUB NO. 1         -00-00 15 BRODKOVER EST. SUB NO. 1         -00-00 15 BRODKOVER EST. SUB NO. 2,380         -00-00 15 BRODKOVER EST. SUB NO. 1         -00-00 16 BRODKOVER EST. SUB NO. 1         -00-00 16 BRODKOVER EST. SUB NO. 1         -00-00 16 BRODKOV	RCEL-ID 18-017-0600.000	2.380										
TAX RATE       -00-00 15 BROOKOVER EST. SUB NUT 4 EQX 313 IT 4 EQX 31	and the second	HOMESITE VA	LUE LISTED BELO	W		-						
TAX RATE SHOL       -00-00       100 RESULT SUB         100 RECEPTILE       -00-00       10 BRODKOVER EST. SUB         100 RECEPTILE       -00-00 IA BRODKOVER EST. SUB         100 RECEPTILE       -00-00 IS BRODKOVER EST. SUB         100 RECEPTILE       -00-00 IS BRODKOVER EST. SUB         100 RECEPTILE       -00-00 IS BRODKOVER EST. SUB         100 RECEPTICE       -00-00 IS BRODKOVER EST. SUB </td <td></td>												
RECEL-10 18-017-0700.000       2,460       00       2,460       00       2,460         1409 AUBURN ROAD UNTINGTON, N. VA. 25701 RECEL-10 18-017-0800.000       -00-00 15 BROOKOVER EST. SUB NO. 1       0.00.00A       RES USE CODE 500 2,380       0.0       2,380       0.0       2,380         1000.00A       RES USE CODE 500 2,380       0.0       2,380       0.0       2,380       0.0       1.0         1000.00A       RES USE CODE 510 2,380       0.0       2,380       0.0       2,380       0.0       1.0         1000.00A       RES USE CODE 510 2,380       0.0       2,380       0.0       2,380       0.0       2,380         1000.000       RES USE CODE 510 2,380       0.0       2,380       0.0       2,380       0.0       1.0         1000.000       RES USE CODE 510 2,380       0.0       2,380       0.0       2,380       0.0       2,380         AR RED FACTOR 0:0:.0546 OTH RED FACTOR 0:0:.0548       LAWRENCE       CEMERAL TAX LIST AND DUPLICA OF REAL AND PUBLIC UTILITY PROPERTY TAX EST TAXES PLANE       DIARCELTINE TAXES AND SECOL 0:0       DIARCELTINE TAXES TAXES AND SECOL 0:0       DIARCELTINE TAXES TAXES AND SECOL 0:0			BROOKOVER EST.	SUB				1				
22,460       00       2,460       00       2,460         MIGER, JENNINGS 8.       -00-00       14 BROOKOVER EST. SUB       0.0 % 64 7 1% get D       0.0 % 64 7 1% get D         MIGER, JENNINGS 8.       -00-00       15 BROOKOVER EST. SUB       0.0 % 64 7 1% get D       0.0 % 64 7 1% get D         MIGER, JENNINGS 8.       -00-00 15 BROOKOVER EST. SUB       0.0 % 64 7 1% get D       0.0 % 64 7 1% get D         MIGER, JENNINGS 8.       -00-00 15 BROOKOVER EST. SUB       0.0 % 64 7 1% get D       0.0 % 64 7 1% get D         MIGER, JENNINGS 8.       -00-00 15 BROOKOVER EST. SUB       0.0 % 64 7 1% get D       0.0 % 64 7 1% get D         MIGER, JENNINGS 8.       -00-00 15 BROOKOVER EST. SUB       0.0 % 64 7 1% get D       0.0 % 64 7 1% get D         MIGER, JENNINGS 8.       -00-00 15 BROOKOVER EST. SUB       0.0 % 64 7 1% get D       0.0 % 64 7 1% get D         MIGER, JENNINGS 8.       -00-00 16 BROOKOVER EST. SUB       0.0 % 64 7 1% get D       0.0 % 64 7 1% get D         MIGER, JENNINGS 8.       -00-00 16 BROOKOVER EST. SUB       0.0 % 64 7 1% get D       0.0 % 64 7 1% get D         MIGER, JENNINGS 9.       -00-00 16 BROOKOVER EST. SUB       0.0 % 64 7 1% get D       0.0 % 64 7 1% get D         MIGER, JENNINGS 0.       -00-00 16 BROOKOVER EST. SUB       0.0 % 64 7 1% get D       0.0 % 64 7 1% get D         MIGER, JENNINGS 0.		A00.0000	RES USE CODE	500								
1409 AUBURN ROAD IRCEL-1D 18-017-0800.000       .N0.1       0000.00A       RES USE CODE 500 2,380       00       2,380       00       2,380         10000.00A       RES USE CODE 500 2,380       .00       2,380       00       2,380       00       2,380         10000.00A       RES USE CODE 510 0000.00A       .00       2,380       .00       2,380       .00       .00         10000.00A       RES USE CODE 510 0000.00A       .00       2,380       .00       2,380       .00       .00       .00         10000.00A       RES USE CODE 510 0000.00A       .00       2,380       .00       2,380       .00       .00       .00         10000.00A       RES USE CODE 510 0000.00A       .00		2,460	00	2,460								
1409 AUBURN ROAD IRCEL-1D 18-017-0800.000       .N0.1       0000.00A       RES USE CODE 500 2,380       00       2,380       00       2,380         10000.00A       RES USE CODE 500 2,380       .00       2,380       00       2,380       00       2,380         10000.00A       RES USE CODE 510 0000.00A       .00       2,380       .00       2,380       .00       .00         10000.00A       RES USE CODE 510 0000.00A       .00       2,380       .00       2,380       .00       .00       .00         10000.00A       RES USE CODE 510 0000.00A       .00       2,380       .00       2,380       .00       .00       .00         10000.00A       RES USE CODE 510 0000.00A       .00												
HIGER, JENNINGS B.       -00-00 15 BRODKOVER EST. SUB         JUNTINGTEN, N. VA. 25701       0000.00A       RES USE CODE 510         JUNTINGTEN, N. VA. 25701       0000.00A       RES USE CODE 510         2,380       00       2,380         JUNTINGTEN, N. VA. 25701       000 2,380         JUNTINGTEN, N. VA. 25701       TAX HATE 300         JUNTINGTEN, N. VA. 25701       TAX HATE 300         JUNTINGTEN, N. VA. 25701       GENERAL TAX LIST AND DUPLICA OF REAL AND PUBLIC UTILITY PROPERTY         JUNTINGTEN TAX DISTRICT       IB-ROME TAX LIST AND DUPLICA OF REAL AND PUBLIC UTILITY PROPERTY         JUNTINGTON 05.2538       LAWRENCE MARCH TAX LIST AND DUPLICA OF REAL AND PUBLIC UTILITY PROPERTY       TAX YEAR 1988         JUNTINGTON 05.2538       OCESEMPTIN       ID-ROME TAX LIST AND DUPLICA OF REAL AND PUBLIC UTILITY PROPERTY       TAX YEAR 1988         MAREND ADDRESS       OCESEMPTIN				SUB	P.O. Bor 7'	13 .0.						
HIGER, JENNINGS B.       -00-00 15 BRODKOVER EST. SUB         JUNTINGTEN, N. VA. 25701       0000.00A       RES USE CODE 510         JUNTINGTEN, N. VA. 25701       0000.00A       RES USE CODE 510         2,380       00       2,380         JUNTINGTEN, N. VA. 25701       000 2,380         JUNTINGTEN, N. VA. 25701       TAX HATE 300         JUNTINGTEN, N. VA. 25701       TAX HATE 300         JUNTINGTEN, N. VA. 25701       GENERAL TAX LIST AND DUPLICA OF REAL AND PUBLIC UTILITY PROPERTY         JUNTINGTEN TAX DISTRICT       IB-ROME TAX LIST AND DUPLICA OF REAL AND PUBLIC UTILITY PROPERTY         JUNTINGTON 05.2538       LAWRENCE MARCH TAX LIST AND DUPLICA OF REAL AND PUBLIC UTILITY PROPERTY       TAX YEAR 1988         JUNTINGTON 05.2538       OCESEMPTIN       ID-ROME TAX LIST AND DUPLICA OF REAL AND PUBLIC UTILITY PROPERTY       TAX YEAR 1988         MAREND ADDRESS       OCESEMPTIN		A00.0000	RES USE CODE	500	Con 1 DI	Year 1.	-					
3409 AUBURN ROAD       .NO. 1       0000.00A       RES USE CODE 510         3RCEL-ID 18-017-0900.000       2,380       00       2,380       CANY L. BlanKenshig         2,380       00       2,380       CANY L. BlanKenshig       Image: Comparison of the comparison		2,380	00	2,380	BORY L. DIG	annensni	p -					
3409 AUBURN ROAD       .NO. 1       0000.00A       RES USE CODE 510         3RCEL-ID 18-017-0900.000       2,380       00       2,380       CANY L. BlanKenshig         2,380       00       2,380       CANY L. BlanKenshig       Image: Comparison of the comparison												
ARCEL-ID 18-017-0900.000       2,380       00       2,380       GANY L. Blan Renship       1			BROOKOVER EST.	SUB		27.00						
TAX RATE SON ARE RED FACTOR 04.0546 OTH RED FACTOR 05.2538 TAX NAME OTH RED FACTOR 05.2538 TAX DISTRICT TAX D		A00.000	RES USE CODE		r	12						
A/R REL FACTOR 04.0546 OTH RED FACTOR 05.2538 LAWENCE TAX DISTRICT 18-ROME TWP-FAIRLAND S.D. INTEREST BATE DESCRIPTION MAILING ADDRESS DESCRIPTION LAND IMPROVEMENTS TOTAL VALUE ART I N ROBERT L. ART I N ROBERT RI I N ROBERT RI I N ROBERT RI N ROBERT RI I N ROBERT RI I N ROBERT RI N		2,380	00	2,380	Gary L. DI	lankensh	.6					
A/R REL FACTOR 04.0546 OTH RED FACTOR 05.2538 LAWENCE TAX DISTRICT 18-ROME TWP-FAIRLAND S.D. INTEREST BATE DESCRIPTION MAILING ADDRESS DESCRIPTION LAND IMPROVEMENTS TOTAL VALUE ART I N ROBERT L. ART I N ROBERT RI I N ROBERT RI I N ROBERT RI N ROBERT RI I N ROBERT RI I N ROBERT RI N												
AR RED FACTOR 04.0546 OTH RED FACTOR 05.2538 LAWRENCE TAX DISTRICT 18-ROME TWP-FAIRLAND S.D. OWNER'S NAME MAILING ADDRESS DESCRIPTION ART I L BOX 304 A CATLE TT SBURG KY 41129 ARCEL- ID 18-017-1000.000 2,380 7,650 10,030												
AR RED FACTOR 04.0546 OTH RED FACTOR 05.2538 LAWENCE TAX DISTRICT 18-ROME TWP-FAIRLAND S.D. OWNER'S NAME MAILING ADDRESS DESCRIPTION ART I L BOX 304 A CATLE TT SBURG KY 41129 OR 000.000 RES USE CODE 501 CATLE TT SBURG KY 41129 OR 000.000 RES USE CODE 501 CATLE TT SBURG KY 41129 OR 000.000 RES USE CODE 501 CATLE TT SBURG KY 41129 OR 000.000 RES USE CODE 501 CATLE TT SBURG KY 41129 OR 000.000 RES USE CODE 501 CATLE TT SBURG KY 41129 OR 000.000 RES USE CODE 501 CATLE TT SBURG KY 41129 OR 000.000 RES USE CODE 501 CATLE TT SBURG KY 41129 OR 000.000 RES USE CODE 501 CATLE TT SBURG KY 41129 OR 000.000 RES USE CODE 501 CATLE TT SBURG KY 41129 OR 000.000 RES USE CODE 501 CATLE TT SBURG KY 41129 OR 000.000 RES USE CODE 501 CATLE TT SBURG KY 41129 OR 000.000 RES USE CODE 501 CATLE TT SBURG KY 41129 OR 000.000 RES USE CODE 501 CATLE TT SBURG KY 41129 OR 000.000 RES USE CODE 501 CATLE TT SBURG KY 41129 OR 000.000 RES USE CODE 501 CATLE TT SBURG KY 41129 OR 000.000 RES USE CODE 501 CATLE TT SBURG KY 41129 OR 000.000 RES USE CODE 501 CATLE TT SBURG KY 41129 OR 000.000 RES USE CODE 501 CATLE TT SBURG KY 41129 CATLE TT SBURG KY												
A/R REL FACTOR 04.0546 OTH RED FACTOR 05.2538 LAWENCE TAX DISTRICT 18-ROME TWP-FAIRLAND S.D. INTEREST BATE DESCRIPTION MAILING ADDRESS DESCRIPTION LAND IMPROVEMENTS TOTAL VALUE ART I N ROBERT L. ART I N ROBERT RI I N ROBERT RI I N ROBERT RI N ROBERT RI I N ROBERT RI I N ROBERT RI N					101 - 2010							
AR RED FACTOR 04.0546 OTH RED FACTOR 05.2538 LAWENCE TAX DISTRICT 18-ROME TWP-FAIRLAND S.D. OWNER'S NAME MAILING ADDRESS DESCRIPTION ART I L BOX 304 A CATLE TT SBURG KY 41129 OR 000.000 RES USE CODE 501 CATLE TT SBURG KY 41129 OR 000.000 RES USE CODE 501 CATLE TT SBURG KY 41129 OR 000.000 RES USE CODE 501 CATLE TT SBURG KY 41129 OR 000.000 RES USE CODE 501 CATLE TT SBURG KY 41129 OR 000.000 RES USE CODE 501 CATLE TT SBURG KY 41129 OR 000.000 RES USE CODE 501 CATLE TT SBURG KY 41129 OR 000.000 RES USE CODE 501 CATLE TT SBURG KY 41129 OR 000.000 RES USE CODE 501 CATLE TT SBURG KY 41129 OR 000.000 RES USE CODE 501 CATLE TT SBURG KY 41129 OR 000.000 RES USE CODE 501 CATLE TT SBURG KY 41129 OR 000.000 RES USE CODE 501 CATLE TT SBURG KY 41129 OR 000.000 RES USE CODE 501 CATLE TT SBURG KY 41129 OR 000.000 RES USE CODE 501 CATLE TT SBURG KY 41129 OR 000.000 RES USE CODE 501 CATLE TT SBURG KY 41129 OR 000.000 RES USE CODE 501 CATLE TT SBURG KY 41129 OR 000.000 RES USE CODE 501 CATLE TT SBURG KY 41129 OR 000.000 RES USE CODE 501 CATLE TT SBURG KY 41129 OR 000.000 RES USE CODE 501 CATLE TT SBURG KY 41129 CATLE TT SBURG KY					-							
AR RED FACTOR 04.0546 OTH RED FACTOR 05.2538 LAWRENCE TAX DISTRICT 18-ROME TWP-FAIRLAND S.D. TAXES AND SPECIAL ASSESSMENTS OWNER'S NAME MAILING ADDRESS DESCRIPTION LAND IMPROVEMENTS TOTAL VALUE ART I N RCBERT L. RT L BOX 304 A CATLETT SBURG KY 41129 ARCEL- ID 18-017-1000.000 2,380 7,650 10,030												
AR RED FACTOR 04.0546 OTH RED FACTOR 05.2538 LAWRENCE TAX DISTRICT 18-ROME TWP-FAIRLAND S.D. TAXES AND SPECIAL ASSESSMENTS OWNER'S NAME MAILING ADDRESS DESCRIPTION LAND IMPROVEMENTS TOTAL VALUE ART I N RCBERT L. RT L BOX 304 A CATLETT SBURG KY 41129 ARCEL- ID 18-017-1000.000 2,380 7,650 10,030												
ATH RED FACTOR 05.2538     TAX DISTRICT     18-ROME TWP-FAIRLAND S.D.     01/20/89     PAGE NO 2543       OWNER'S NAME MAILING ADDRESS     DESCRIPTION     TAXES CHARGED     DECEMBER TAXES     PENALTY     JUNE TAXES     PENALTY     OTAL Delinquent     C.D. DATE     MEMO       IMART I N RCBERT L. RT L BOX 304 A CATLETTSBURG KY     -00-00 16 BRODKOVER EST. SUB NO. 1     -00-00 16 BRODKOVER EST. SUB									OPERTY			
UNMER'S NAME MAILING ADDRESS     LAND     IMPROVEMENTS     TOTAL VALUE     TAXES     PENALTY     TAXES     PENALTY     Delinquent     DATE       MART I N RCBERT L. RT L BOX 304 A CATLETTSBURG KY     -00-00 16 BRODKOVER EST. SUB NO. 1     -00-00 16 BRODKOVER EST. SUB     -00-00 16 BRODKOVER EST. S						CTURE OF L	I I I I I I I I I I I I I I I I I I I		01/20/			
MAILING ADDRESS         LAND         IMPROVEMENTS         TOTAL VALUE         ONCO           IART IN RCBERT L.         -00-00 16 BRODKOVER EST. SUB           IART IN BOX 304 A         -NO. 1         0000.00A         RES USE CODE 501         -00-00 10 10,030           ARCEL- ID 18-017-1000.000         2,380         7,650         10,030         -00-030		na Sanna an		VALUE	TAXES CHARG	ED	DECEMBER TAXES	PENALTY	JUNE TAXES			мемо
RT L BOX 304 A     .NO. 1       CATLETTSBURG KY     41129       0000.00A     RES USE CODE 501       PARCEL-ID 18-017-1000.000     2,380       2,380     7,650	MAILING ADDRESS	LAND	MPROVEMENTS TOTAL	VALUE								
RT L BOX 304 A     .NO. 1       CATLETTSBURG KY     41129       0000.00A     RES USE CODE 501       PARCEL-ID 18-017-1000.000     2,380       2,380     7,650												
RT L BOX 304 A     .NO. 1       CATLETTSBURG KY     41129       0000.00A     RES USE CODE 501       PARCEL-ID 18-017-1000.000     2,380       2,380     7,650	ADTIN POPEDT I	-00-00 16	BROOKOVER EST-	SUB	•••••	•••••	•••••	••••••		•••••		
PARCEL-ID 18-017-1000.000 2,380 7,650 10,030	RT L BOX 304 A	.NO. 1										
						-					111	
		HOMESITE V. 2,380		DW 10,030								

	2,380 7,650 10,030 HOMESITE VALUE LISTED BELOW	
	2,380 7,650 10,030	
WHEATON, GARY & PAULETTE RT. 4 BOX 374	-00-00 17 BROOKOVER EST. SUB .ND. 1	
PROCTORVILLE, OHIO 45669 PARCEL-ID 18-017-1100.000	0000.00A RES USE CODE 500	
	2,380 00 2,380	

	1000	
 		 •

	-00-00 18 BROOKOVER EST. SUB		
RT. 4 BOX 374	-NO- 1		
PROCTORVILLE, OHIO 45669	0000.00A RES USE CODE 510		
ARCEL-ID IS ST. LESSTER	2,380 19,520 21,900 HOMESITE VALUE LISTED BELOW		
	2.380 19.520 21,900	 	
OPPISON, HEZZIE I. & ESTELLE	-00-00 1 BROOKOVER EST. SUB.		
R.R. 4 351	ND. 2 0000.00A RES USE CODE 500		
ARCEL-ID 18-017-1400.000	1,190 00 1,190		
RCEL-ID 18-017-1200.000 RRISON, HEZZIE L. & ESTELLE R. 4 351 ROCTORVILLE, OHIO RCEL-ID 18-017-1400.000 LEY, ELMER M. & HAZEL T. 2 BOX 313 HESAPEAKE, OHIO 45619-000 RCEL-ID 18-017-1500.000 LEY, ELMER N. & HAZEL T. 2 BOX 313 HESAPEAKE, OHIO 45619-000 RCEL-ID 18-017-1600.000 Y, ELVIN F. & EVA R. T. 4 BOX 344 PROCTORVILLE, OHIO 45669-000 RCEL-ID 18-017-1700.000		 	
TIFY. ELMER M. & HAZEL	-00-00 2 BROOKOVER EST. SUB.		
RT. 2 BOX 313 CHESAPEAKE, OHIO 45619-000	NO. 2 0000.00A RES USE CODE 500		
HESAPEAKE, OHIO 45619-000 RCEL-ID 18-017-1500.000	1,660 00 1,660		
		 ••••••	
TIFY. ELMER N. & HAZEL			
RT. 2 BOX 313 CHESAPEAKE, OHIO 45619-000	ND. 2 0000.00A RES USE CODE 500		
ARCEL-ID 18-017-1600.000	1,660 00 1,660		
DAY, ELVIN F. & EVA R.			
PROCTORVILLE, OHIO 45009-000	0000.00A RES USE CODE 500		
ARCEL-ID 18-017-1700.000	1,660 00 1,660		
	-00-00 5 BROOKOVER EST. SUB.		
DAY, ELVIN F. & EVA R.	NO 2		
RT. 4 BOX 344 PROCTORVILLE, OHIO 45669-000 ARCEL-ID 18-017-1800.000	0 0000.00A RES USE CODE 510		
	2.380 15.820 18,200		
	HOMESITE VALUE LISTED BELOW 2,380 15,820 18,200	 	
	6 BRODKOVER EST SD #2 & VAC PE		
MAYNARD, CLIFFORD			
			-

OWNER'S NAME MAILING ADDRESS	DESCRIPTION LAND IMPROVEMENTS TOTAL VALUE	TAXES CHARGED	DECEMBER TAXES PENALTY	JUNE TAXES PENALT	TOTAL C.D. DELINQUENT DATE	МЕМО
					DELINQUENT DATE	MEMO
RT. 4 BOX 319 PROCTORVILLE, OHIO 45669 PARCEL-ID 18-018-0100.000	YTON AVE, 25' X 148' ADJ LOT 6 (1985) RES USE CODE 500					
	00 00 00 00 00.000 DICK, DAVID AND MARY					
DICK, DAVID AND MARY ROUTE 243 PROCTORVILLE, OHIO 45669	6 BROOKOVER EST SD #2 & VAC PE YTON AVE, 25' X 148' ADJ LOT 6 (1985) RES USE CODE 500			••••••	•••••••	
PARCEL-ID 18-018-0100.000	2,070 00 2,070					
10-03-88 TRNSF FROM 18-018-01						
MAYNARD, CLIFFORD	7 BROOKOVER EST SD #2 & VAC PE	••••••	•••••••••••••••••••••••••••••••••••••••			
RT. 4 BOX 319 PROCTORVILLE, DHIO 45669 PARCEL-ID 18-018-0200.000	YTON AVE, 25' X 148' ADJ LOT 7 (1985) RES USE CODE 500					
	2,070 00 2,070			THE PARTY		
MAYNARD, CLIFFORD RT. 4 BOX 319	-00-00 8 BROOKOVER EST. SUB.	••••••	•••••••••••••••••••••••••••••••••••••••	••••••	••••••	
PROCTORVILLE, OHIO 45669 PARCEL-ID 18-018-0300.000	NO. 2 0000.00A RES USE CODE 500					
	2,070 00 2,070					
MAYNARD, CLIFFORD RT. 4 BOX 319	-00-00 9 BROOKOVER EST. SUB. NO. 2	••••••	••••••	••••••	••••••	
PROCTORVILLE, OHIO PARCEL-ID 18-018-0400.000	0000.00A RES USE CODE 510					
A CONTRACTOR OF THE OWNER	2,380 21,670 24,050 HOMESITE VALUE LISTED BELOW 2,380 21,670 24,050					
JOHNSON, DONALD J. & DELORES	A -00-00 10 BROOKOVER EST. SUB	••••••	•••••••••••••••••••••••••••••••••••••••	•••••	••••••	
P.O. BOX 277 PROCTORVILLE, OHIO 45669	0000.00A RES USE CODE 500					
SEE *83 DUPLICATE PARCEL-ID 18-018-0500.000	1,660 00 1,660					
BRADLEY, CHESTER A. AND AVERN	-00-00 11 BROCKOVER EST. SUB					
RT. 4 BOX 315 PROCTORVILLE, OHIO 45669	0000.00A RES USE CODE 510					
PARCEL-ID 18-018-0600.000	2,380 17,260 19,640 HOMESITE VALUE LISTED BELOW 2,380 17,260 19,640					
NOBLE, JAMES R. AND PHYLLIS J		••••••	••••••		••••••	
RT. 4 BOX 313 PROCTORVILLE, OHIO 45669	•NO. 2 0000.00A RES USE CODE 510					
PARCEL-ID 18-018-0700.000	2,380 15,730 18,110 HOMESITE VALUE LISTED BELOW					
	2,380 15,730 18,110					
STEVENSON, PEARL	-00-00 13 BROOKOVER EST. SUB					
				1		

6

6

1

36

6

6

6

6

GENERAL TAX LIST AND DUPLICATOR REAL AND PUBLIC UTILITY PROPERTY COUNTY REAL ESTATE TAXES AND SPECIAL ASSESSMENTS 18-ROME TWP-FAIRLAND S.D. 01/2 TAX YEAR 1988 INTEREST RATE PAGE NO 2545 TAX RATE 37.20 A/R RED FACTOR 04.0546 OTH RED FACTOR 05.2538 LAWRENCE 01/20/89 TAX DISTRICT DESCRIPTION TOTAL DECEMBER TAXES C.D. DATE MEMO OWNER'S NAME MAILING ADDRESS PENALTY JUNE PENALTY TAXES CHARGED IMPROVEMENTS TOTAL VALUE LAND 
 RT. 4
 BOX 311
 .NO. 2

 PROCTORVILLE, OHIO
 45669-000
 0000.00A
 RES USE CODE 510

 PARCEL-ID
 18-018-0800.000
 2 200
 15 400
 17 780
 2,380 15,400 17,780 HOMESITE VALUE LISTED BELOW 2,380 15,400 17,780 -00-00 14 BROOKOVER EST. SUB 
 BRAGG, PAULINE
 -00-00 14 BROOKOVER EST. SUB

 RT. 4 BOX 309
 NO. 2

 PROCTORVILLE, OHIO 45669-000
 0000.00A
 RES USE CODE 510

 PARCEL-ID 18-018-0900.000
 2.380
 15.630
 18.010

.

6

6

6

6

6

6

 
 2,380
 15,630
 18,010

 HOMESITE VALUE LISTED BELOW
 2,380
 15,630
 18,010

 MCNEELY, DCNALD R. & ANN ELIZA
 -00-00
 15
 BROOKOVER EST. SUB

 RI. 4
 BOX 305
 .NO. 2
 6

RT. 4 BOX 305	•NO• 2			
PROCTORVILLE, OHIO	0000.00A RES USE CODE 510			
ARCEL-ID 18-018-1000.000	2,080 16,460 18,540 HDMESITE VALUE LISTED BELOW			
	2,080 16,460 18,540			
LLEN D.C. & SHEILA JUNE	-00-00 16 BRODKOVER EST. SUB			
RT. 4 BOX 301 PROCTORVILLE, OHIO 45669	• NO. 2 0000.00A RES USE CODE 510			
ARCEL-ID 18-018-1100.000	2,380 15,300 17,680			
	-00-00 1 BROOKOVER EST. SUB.		••••••	
ERGUSON, MABEL ROUTE 4 BOX 294	NO. 3 0000.00A RES USE CODE 510	and the second second		
ARCEL-ID 18-018-1300.000	2.380 15,930 18,310			
	HOMESITE VALUE LISTED BELOW 2,380 15,930 18,310			
ADD, PAUL D & VIANNA J	-00-00 2 BROOKOVER EST. SUB.			
063 C/O TICOR REALTY TAX SERVICE	0000.00A RES USE CODE 510			
24650 CENTER RIDGE RD. SUITE 245 WESTLAKE, CHIO 44145-56	00 00 00			
ARCEL-ID 18-018-1400.000				
	00.000 MATT, JEROME R. & KATHALE			
WATT, JEROME R. & KATHALEEN M.	-00-00 2 BROOKOVER EST. SUB.			
RT. 4 BOX 259 WHITE AVE CHESAPEAKE, OHIO 45619	0000.00A RES USE CODE 510			
PARCEL-ID 18-018-1400.000	2,380 23,610 25,990 HOMESITE VALUE LISTED BELOW			
10 02 07 TENSE ERON 18-018-14	2,380 23,610 25,990 00.000 LADD,PAUL D & VIANNA J			
			••••••	
DAY, ELVIN & EVA ROSE RT. 4 BOX 344		Contractor Contractor		
PROCTORVILLE, OHIO	0000.00A RES USE CODE 500			

TAX RATE 37:20 A/R RED FACTOR 04.0546 OTH RED FACTOR 05.2538	GENERAL TAX LIST AN LAWRENCE COUNTY REA AX DISTRICT 18-ROME TWP-FAIRLAND		
OWNER'S NAME MAILING ADDRESS	DESCRIPTION LAND IMPROVEMENTS TOTAL VALUE	Ol/20/89         PAGE NO         2546           TAXES CHARGED         DECEMBER TAXES         PENALTY         JUNE TAXES         PENALTY         TOTAL DELINQUENT         C.D.	
		TAXES TAXES PENALTY DELINQUENT DATE MEM	0
ARCEL-ID 18-018-1500.000	1,910 00 1,910		
AY, ELVIN F. & EVA R. RT. 4 BOX 344	-00-00 4 BRODKOVER EST. SUB. NO. 3		
PROCTORVILLE, OHIO 45669-000 ARCEL-ID 18-018-1600.000	0000.00A RES USE CODE 500 1,660 00 1,660		
AY, ELVIN F. & EVA R.	-00-00 5 BROOKOVER EST. SUB.		
RT. 4 BOX 344	NO. 3 0000.00A RES USE CODE 500		
ARCEL-ID 18-018-1700.000	1,910 00 1,910		
UCAS, TAMMY	5 BROOKOVER EST SD #3 & VAC PE	•••••••••••••••••••••••••••••••••••••••	
C/O BANCOHIO MORTGAGE COM.	TON AVE, 25' X 148' ADJ LOT 6 (1985) RES USE CODE 500	a contraction of the contraction	
51 NORTH HIGH STREET COLUMBUS, OHIO 43251 ARCEL-ID 18-018-1800.000	the second se	Joseph J & Susan A. Percher - WD	
AYNE, RONALD L. & BETTY L.	7 BROOKOVER EST SD #3 & VAC PE TON AVE, 25' X 148' ADJ LOT 7	•••••••••••••••••••••••••••••••••••••••	
PROCTORVILLE, OHIO 45669 ARCEL-ID 18-019-0100.000	(1985) RES USE CODE 500		
	2,070 00 2,070		
1-07-88 TRNSF FROM 18-019-0100	0.000 MAYNARD, CLIFFORD		
AYNARD, CLIFFORD	7 BROOKOVER EST SD #3 & VAC PE	•••••••••••••••••••••••••••••••••••••••	
RT. 4 BOX 319 PROCTORVILLE, OHIO 45669 ARCEL-ID 18-019-0100.000	YTON AVE, 25' X 148' ADJ LOT 7 (1985) RES USE CODE 500		
	00 00 00 00 0.000 PAYNE, RONALD L. & BETTY		
AYNARD, CLIFFORD RT. 4 BOX 319	-00-00 8 BROOKOVER EST. SUB. NO. 3	•••••••••••••••••••••••••••••••••••••••	
	0000.00A RES USE CODE 500		
ANGLE 10 10-019-0200.000	2,070 00 2,070		
AYNARD, CLIFFORD	-00-00 9 BROOKOVER EST. SUB.	•••••••••••••••••••••••••••••••••••••••	
RT. 4 BOX 319 PROCTORVILLE, OHIO 45669	NO. 3 0000.00A RES USE CODE 500		
ARCEL-ID 18-019-0300.000	2,090 00 2,090		
ATON, WILLIAM P. ET AL	-00-00 10 BROOKOVER EST. SUB		
3RD NATL. BANK	NO. 3 0000.00A RES USE CODE 500		
ASHLAND, KY. 41101-000 ARCEL-ID 18-019-0400.000	2,380 00 2,380		
		•	
TAX RATE 300	GENERAL TAX LIST A LAWRENCE COUNTY RE	ND DUPLICA OF REAL AND PUBLIC UTILITY PROPERTY TAX YEAR 1988	
OTH RED FACTOR 05.2538	TAX DISTRICT 18-ROME TWP-FAIRLAND	S.D. 01/20/89 PAGE NO 2547	
OWNER'S NAME MAILING ADDRESS	DESCRIPTION LAND IMPROVEMENTS TOTAL VALUE	TAXES CHARGED     DECEMBER TAXES     PENALT     JUNE TAXES     PENALTY     TOTAL DELINQUENT     C.D. DATE	NO
EATON, WILLIAM P. ET AL C O TRUST DEPT.	-00-00 11 BROOKOVER EST. SUB		
3RD NATL. BANK ASHLAND, KY. 41101-000	0000.00A RES USE CODE 500		
PARCEL-ID 18-019-0500.000	2,380 00 2,380		
COOK, MARK J. & MARY A.	-00-00 1 BROOKOVER EST. SUB.		
RT. 4 BOX 283 PROCTORVILLE, OHIO 45669-000	ND. 4 0000.00A RES USE CODE 510	ERNEST P. + Barbara J. Schlatt WD	
PARCEL-ID 18-019-0700.000	2,380 23,380 25,760	FRNEST P. + Barbara V. Schlatt	
	2,380 23,380 25,760 HOMESITE VALUE LISTED BELOW		

RT. 4 BOX 283 PROCTORVILLE, OHIO 45669-000 PARCEL-ID 18-019-0800.000	NO. 4 0000.00A RES USE CODE 500	-			
		- SAME-			
ARCEL-ID 18-019 0000000	2,380 00 2,380				
HALEY, ROBERT F. AND RUTH	-00-00 3 BROOKOVER EST. SUB.		•••••		
RT. 4, BOX 282 PROCIDEVILLE, OHIO	NO. 4 0000.00A RES USE CODE 510				
PARCEL-ID 18-019-0900.000	2,380 31,120 33,500 HOMESITE VALUE LISTED BELOW 2,380 31,120 33,500				
		••••••			
CARTER, FRANK WAYNE & KATHY LY NN RT. 4 BOX 280	REST SUB DIV NO 4 0000.00A RES USE CODE 500				
PROCTORVILLE, OHIO PARCEL-ID 18-019-1000.000	1,210 00 1,210				
	00.000 CODK, WILLIAM R. AND ALIC				
	22. 22. 5. 1/2. LOT 4 BROOKOVE	•••••	•••••		
CODK, WILLIAM R. AND ALICE	-00-00 E 1/2 LOT 4 BROOKOVE REST SUB DIV NO 4 0000.00A RES USE CODE 500				
C/O BANCOHIO MORTGAGE COM. 51 NORTH HIGH STREET COLUMBUS, OHIO 43251					
PARCEL-ID 18-019-1000.000					
01-15-88 TRNSF TO 18-019-100	00.000 CARTER, FRANK WAYNE & KAT			 	
WHALEY, ROBERT F. AND RUTH RT. 4, BOX 282	-00-00 W 1/2 LOT 4 BROOKOVER EST SUB DIV NO 4				
PROCTORVILLE, OHIO PARCEL-ID 18-019-1001.000	1,210 00 1,210				
COOK, WILLIAM R. & ALICE	-00-00 5 BROOKOVER 2014 000				
019 C/O BANCOHIO MORTGAGE COM.	ND. 4 0000.00A RES USE CODE 510				
51 NORTH HIGH STREET COLUMBUS, OHIO 43251	00 00 00				

MAILING ADDRESS	DESCRIPTION		Disease in the second se	01/20/89	PAGE NO 2548	
	LAND IMPROVEMENTS TOTAL VALUE	TAXES CHARGED	DECEMBER TAXES PENALTY	JUNE TAXES PENALTY	TOTAL C.D. DELINQUENT DATE	мемо
RCEL-ID 18-019-1100.000	0.000 CARTER, FRANK WAYNE & KAT					
RIER, FRANK WAYNE & KATHY LY	ND. 4	••••••	••••••	••••••	•••••	. 14
T. 4 BOX 280 ROCTORVILLE, OHIO	0000.00A RES USE CODE 510					
RCEL-ID 18-019-1100.000 -18-88 TRNSF FROM 18-019-110	2,380 14,630 17,010 HOMESITE VALUE LISTED BELOW 2,380 14,630 17,010 00.000 CODK, WILLIAM R. & ALICE					
RNER, JOSEPH R. & HAZEL M.	-00-00 6 BROOKOVER EST. SUB.					
022 /D TRANSAMERICA	ND. 4 0000.00A RES USE CODE 510					
EAL ESTATE TAX SERVICE 600 BUSCH BLVD,SUITE 221 OLUMBUS. OHIO 43229 RCEL-ID 18-019-1200.000	2,380 18,020 20,400 HOMESITE VALUE LISTED BELOW 2,380 18,020 20,400					
RNER, JOSEPH R. & HAZEL M.	-00-00 7 BRODKOVER EST. SUB.	••••••	••••••			
022 /O TRANSAMERICA	ND. 4 0000.00A RES USE CODE 500	10.0				
EAL ESTATE TAX SERVICE 600 BUSCH BLVD, SUITE 221 COLUMBUS. OHIO 43229 RCEL-ID 18-019-1300.000	2,380 00 2,380					
OPER, JERRY TOM	-00-00 8 BROOKOVER EST. SUB.	•••••				
T. 4 BOX 282A ROCTORVILLE, OHIO 45669	NO. 4 0000.00A RES USE CODE 510					
RCEL-ID 18-019-1400.000	2,380 21,180 23,560					
OPER, JERRY TOM	-00-00 9 BROOKOVER EST. SUB.	•••••	••••••	••••••	•••••	
T. 4 BOX 282A ROCTORVILLE, OHIO 45669	ND. 4 0000.00A RES USE CODE 500					
RCEL-ID 18-019-1500.000	1,960 00 1,960					
Y, THOMAS & MARGARET	-00-00 10 BRODKOVER EST. SUB	•••••	••••••	••••••	••••••	
T. 4 BOX 284 ROCTORVILLE, OHIO	•ND• 4 0000.00A RES USE CODE 510					
RCEL-ID 18-019-1600.000	2,300 18,350 20,650 HOMESITE VALUE LISTED BELOW 2,300 18,350 20,650					
DORE, JOHN L.	11 BROOKOVER EST SUBDIV #4	R# + Box 285 Williams ST	2000.0	•••••	••••••	
RT. 4 BOX 285 PROCTORVILLE, OHIO 45669 ARCEL-ID 18-019-1700.000	RES USE CODE 510 2,380 14,280 16,660 HOMESITE VALUE LISTED BELOW	LOREN L. q Emma		-		
FFMAN, MEARLD W. & MARY E.	2,380 14,280 16,660 -00-00 12 BROOKOVER EST. SUB		••••••	•••••	••••••	
T. 4 BOX 285-A	•ND• 4					
					-	
		-			Q	
TAX RATE 3.00 A/R RED FACTOR 04.0546 OTH RED FACTOR 05.2538	GENERAL TAX LIST A LAWRENCE TAX DISTRICT 18-ROME TWP-FAIRLAND	AND DUPLICA OF REAL A AL ESTATE TAXES AND SP S.D.	ND PUBLIC UTILITY P PECIAL ASSESSMENTS	01/20/89	TAX YEAR 1988	
OWNER'S NAME MAILING ADDRESS	DESCRIPTION LAND IMPROVEMENTS TOTAL VALUE	TAXES CHARGED	DECEMBER TAXES PENALTY	JUNE TAXES PENALTY	TOTAL C.D. DELINQUENT DATE	мемо
	0000.00A RES USE CODE 510				mp.	
	2,380 18,620 21,000	Merald W. Horrn.	AN RUBY R	huline Brock h	FF	
	2,380 18,620 21,000 HOMESITE VALUE LISTED BELOW 2,380 18,620 21,000	MERHICE W. NOTIN	/ - /			
ARCEL-ID 18-019-1800.000 TACEY, ISAAC AND YATES, PATR	I -00-00 13 BROOKOVER EST. SUB	Mernia w Norm		••••••	••••••	
ARCEL-ID 18-019-1800.000 TACEY, ISAAC AND YATES, PATR IA A. RT. 4, BOX 289		MERNICI W NG-IN.		••••••	•••••	
ARCEL-ID 18-019-1800.000 TACEY, ISAAC AND YATES, PATR IA A. RT. 4, BOX 289 PROCTORVILLE, OHIO 45669	I -00-00 13 BROOKOVER EST. SUB .NO. 4	MERNIC W NOTIN				
TIA A. RT. 4, BOX 289 PROCTORVILLE, OHIO 45669 PARCEL-ID 18-020-0100.000	I -00-00 13 BROOKOVER EST. SUB NO. 4 0000.00A RES USE CODE 500	MERNICI W NG-IN.	••••••		•••••	

PROCTORVILLE, OHIO 45669 PARCEL-ID 18-020-0200.000	2,380 HOMESITE VAL	20,040	22,420 BELOW			
	2,380	20,040	22,420	 	 	
RT. 1 BOX 614	-00-00 15 B	BROOKOVER ES	ST. SUB			
PROCTORVILLE, OHIO PARCEL-ID 18-020-0300.000	0000.00A					
	2,380			 	 	
SAIL POPULAT	-00-00 16 B	BROOKOVER ES	ST. SUB			
PROCTORVILLE, OHIO 45669-000 PARCEL-ID 18-020-0400.000	0 0000.00A					
	2,380			 	 	
RIFE, BENJAMIN H. & DORTHA K	-00-00 I/ B	BROOKOVER ES	51. 500			
P.O. BOX 1031 PROCTORVILLE, OHIO 45669 PARCEL-ID 18-020-0500.000	A00.0000					
ARCEL-10 10 020 011111		16,720		 	 	
RIFE, BENJAMIN H. & DORTHA K.		BROOKOVER E	ST. SUB			
P.O. BOX 1031 PROCTORVILLE, OHIO 45669	0000.00A					
PARCEL-ID 18-020-0600.000		00			 	
SMITH, LARRY R. & BEVERLY A.	-00-00 1 VI	ISTA VALLEY	SUB.	 		
RT. 3 BOX 367		RES USE C	and the second se			
2 PARC5/02/85-FOR \$73,500 PARCEL-ID 18-020-0800.000	2,220	00	2,220			
	-00-00 2 V	VISTA VALLEY	SUB.	 		
SMITH, LARRY R. & BEVERLY A RT. 3 BCX 367 PROCTORVILLE, OHIO 45669	100 1	RES USE (				
2 PARC-5/02/85-FOR \$73,500 PARCEL-ID 18-020-0900.000	2,220 HOMESITE VA	16,890 ALUE LISTED I	19,110 BELOW			
			A	and the second second		

OWNER'S NAME	LAWRENCE AX DISTRICT 18-ROME TWP-FAIRLAND S DESCRIPTION		01/20/89	INTEREST RATE PAGE NO 2550
MAILING ADDRESS	LAND IMPROVEMENTS TOTAL VALUE	TAXES CHARGED DECEMBER TAXES	PENALTY JUNE PENAL	TY TOTAL C.D. MEMO
	2,220 16,890 19,110			
ERB, VICTOR C. & HAZEL J. R.R.D. 3 BOX 365	-00-00 3 VISTA VALLEY SUB.	•••••••••••••••••••••••••••••••••••••••	•••••••••••••••••••••••••••••••••••••••	
PROCTORVILLE, OHIO 45669-000 ARCEL-ID 18-020-1000.000	0000.00A RES USE CODE 510	Interesting the second		
	1,620 20,430 22,050 HOMESITE VALUE LISTED BELOW			
	1,620 20,430 22,050		The states of the second	
R.D. 3 BOX 365	-00-00 4 VISTA VALLEY SUB. NO. 1			•••••••
ARCEL-ID 18-020-1100.000	0000.00A RES USE CODE 500 1,620 00 1,620			
RT.3 BOX 440	-00-00 5 VISTA VALLEY SUB. NO. 1		•••••••••••••••••••••••••••••••••••••••	••••••••••
ARCEL-ID 18-020-1200.000	0000.00A RES USE CODE 510			
	2,660 17,390 20,050 HOMESITE VALUE LISTED BELOW			
ILKS, THOMAS W. & VERA D.	2,660 17,390 20,050			
	-00-00 6 VISTA VALLEY SUB. NO. 1 0000.00A RES USE CODE 510			
ARCEL-ID 18-020-1300.000	00 00 00			
8-08-88 TRNSF TO 18-020-1300	0.000 CLAY, FRANK THOMAS & DOTT			
AY, FRANK THOMAS & DOTTIE	-00-00 6 VISTA VALLEY SUB.		••••••	
043 ROUTE 3 ELM STREET	ND. 1 0000.00A RES USE CODE 510			
ARCEL-ID 18-020-1300.000	2,660 14,800 17,460			
-08-88 TRNSE EROM 18-020-130	HOMESITE VALUE LISTED BELOW 2,660 14,800 17,460 0.000 WILKS, THOMAS W. & VERA D	ALL STREET		
00 00 mmsi 1 mm 10 020-1900	HONAS W. & VERA D			
LLLIAMS, RAY R. & WILMA JANE	-00-00 7 VISTA VALLEY SUB. NO. 1		•••••••••••••••••••••••••••••••••••••••	••••••
PROCTORVILLE, OHIO 45669-000 ARCEL-ID 18-020-1400.000	0000.00A RES USE CODE 510			
	2,500 15,160 17,660 HOMESITE VALUE LISTED BELOW			
	2,500 15,160 17,660			
	-00-00 8 VISTA VALLEY SUB. ND. 1 0000.00A RES USE CODE 510	STATISTICS COLOR		
27555 FARMINGTON ROAD P. O. BOX 1800	2,500 19,820 22,320			
FARMINGTON HILLS, M 48018 ARCEL-ID 18-020-1500.000				
AGER, ERNEST C. & EDNA G.	-00-00 9 VISTA VALLEY SUB.	••••••	••••••	•••••••••
RT. 3 BOX 357 PROCTORVILLE, OHIO	NO. 1 0000.00A RES USE CODE 510	4313760 113 14889		
-				~
		· .		
TAX RATE AND A/R RED FACTOR 04.0546		ND DUPLICATION OF REAL AND PUBLIC U	SSMENTS	TAX YEAR 1988
OTH RED FACTOR 05.2538 T	AX DISTRICT 18-ROME TWP-FAIRLAND S	D.	01/20/89	PAGE NO 2551
OWNER'S NAME MAILING ADDRESS	DESCRIPTION LAND IMPROVEMENTS TOTAL VALUE	TAXES CHARGED DECEMBER TAXES	PENALTY JUNE PENAL	TY TOTAL C.D. MEMO
ARCEL-ID 18-020-1600.000	2,330 11,440 13,770 HOMESITE VALUE LISTED BELOW			
	2,330 11,440 13,770			
HUTCHINSON, TAFT & GOLDIE RT. 3 BOX 355	-00-00 10 VISTA VALLEY SUB. NO. 1 PT.			
RT. 3 BOX 355 PROCTORVILLE, OHIO	-00-00 10 VISTA VALLEY SUB. NO. 1 PT. 0000.00A RES USE CODE 500			
PROCTORVILLE, OHIO PARCEL-ID 18-020-1700.000	-00-00 10 VISTA VALLEY SUB. NO. 1 PT.			
RT. 3 BOX 355 PROCTORVILLE, OHIO	-00-00 10 VISTA VALLEY SUB. NO. 1 PT. 0000.00A RES USE CODE 500			

ARCEL-ID 18-020-1800.000			1 570			and the second state of the second	i i	
	1,570	00	1,570					
				 	• • • • • • • • • • • • • • •	•••••	••••••	
UTCHISON, BASIL T. & GOLDIE	1 VISTA VALLEY	SUB. NO.	2 25 X					
RT. 3 BOX 355	170.18							
PROCTORVILLE. OHIO		RES USE	CODE 510					
ARCEL-ID 18-021-0200.000	680	10.220	10,900					
	HOMESITE VALU			TEN STATES	CONTRACTOR	18 1 1 1 1 1 1 1 1 1 1 1 1 1 1 1 1 1 1		
	680	10,220	10,900					
				 ••••	••••••			
ILLER, WILLIAM F. & ARBUTUS J	-00-00 2 VIS	TA VALLEY	SUB.			THE REAL PROPERTY AND INCOME.		
/O WILLIAM & ARBUTAS MILLER	NO. 2 0000.00A	ALL SAN	CODE 500	11.4		1. 1. C. C. 1.		
RT. 3 BOX 354 PROCTORVILLE, OHIO 45669-000	0							
PROCTORVILLE, UHIU 45089-000 PARCEL-ID 18-021-0300.000	2,330	00	2,330		and the second			
ANOLE TO TO TO TO TO			S TOTAL STATE					
ILLER. WILLIAM F. & ARBUTUS J	-00-00 3 VIS	TA VALLEY	50B.			and and a second	11	
RI. 3 BOX 354 PROCTORVILLE, OHIO 45669-000				100000000000000000000000000000000000000				
PROCTORVILLE, UHIU 45889-000 PARCEL-ID 18-021-0400.000						List & Paul Paul Paul		
ARCEL-10 18-021-0400.000	2,330	20,880	23,210					
	HOMESITE VALU	ELISTED	BELOW					
and the second se	2,330	20,880	23,210	 				
	-00-00 4 VIS	TA VALLEY	SUB .					
TURNER, JAMES E. & KAREN D.	NO 2			and the second second		in the second		
C/O KAREN TURNER RT. 3 BOX 353	0000.00A	RES USE	CODE 510					
PROCTORVILLE, OHIO 45669-000	0	21 200	23,610					
PARCEL-ID 18-021-0500.000	2,330 HOMESITE VALU	E LISTED		111				
	2,330	21,280	23,610					
HALL, JAMES & JOYCE	-00-00 5 VIS	TA VALLEY	SUB.					
P 0. BOX 786	NO. 2		CODE 510		CONTRACT PROJECT			
PROCTORVILLE, OHIO 45669	0000.00A	RES USE	CODE		1 1 1 1 1 1 1 1 1		1 1	
PARCEL-ID 18-021-0600.000	2,330	25,340	27,670		0.000			
	HOMESITE VALL	F LISTED	BELOW		A CONTRACTOR OF THE OWNER	STATE OF STATE		
	2.330	25,340	21,010	 				
			SUB		100000000000000000000000000000000000000			
SMITH. HAROLD E.	-00-00 6 VIS	TA VALLET	305.	and the second	and the second			
RT-2 BOX 747	0000.00A	RES USE	CODE 500	126101				
PROCTORVILLE, OHIO 45669 PARCEL-ID 18-021-0700.000	0000000			STALL CARGE COM				
PARCEL-ID 18-021-0100.000	Contraction of the		and the second second			17 18 1.48-3		
				and the second second	PROTECT LOCAL	CONTRACTOR STOR		
	Carl Carlor - K		2	2 2 2 2 2 2 3 5 5		Section and the section of the secti		
	and the second							

OWNER'S NAME MAILING ADDRESS	LAND	DESCRIPTION MPROVEMENTS	TOTAL VALUE	TAXES CHARGED	DECEMBER TAXES PENALTY	JUNE TAXES	PENALTY TOTAL	2552 C.D.
	2,330	00	2,330			TAKES	DELINQUENT	DATE MEMO
MITH, HARCLD E.	-00-00 7	VISTA VALLEY	SUR.					
RT. 2 BOX 747E PROCTORVILLE, OHIO 45669	NO. 2 0000.00A		CODE 500	COLUMN COLUMN				
ARCEL-ID 18-021-0800.000		00	2,330					
MITH, HAROLD E.	-00-00 8	VISTA VALLEY						
RT. 2 BOX 747E PROCTORVILLE, OHIO 45669	NO. 2 0000.00A		CODE 599					
ARCEL-ID 18-021-0900.000	2,940	1,750	4,690					
MITH, MILDRED L.								
P.G. BOX 765 PROCTORVILLE, OHIO	NO. 2	VISTA VALLEY		O. wa	- @	WD	3	ard'
ARCEL-ID 18-021-1000.000	0000.00A 3,020	RES USE	CODE 500 3,020	VickE Rutherford	John L R	loss -	VICKI 2	Rotherford
		LUE LISTED	BELOW	John L. Ross				
MITH, MILDRED L.	-00-00 10	VISTA VALLE	Y SUB.	•••••••				
P.O. BOX 765 PROCTORVILLE, OHIO	ND. 2 0000.00A			-Charles	SAME	_		
ARCEL-ID 18-021-1100.000	2,380		2,380	- Storice -	DHITTE	11-2-50-27	- sa	met
				-some-				
DLDERBY, FINLEY & EDNA RT. 1 BOX 53 PROCTORVILLE, OHIO 45669-000	-00-00 1 M							
ARCEL-ID 18-021-1300.000	1,120	RES USE						
	1,120	00	1,120					
LDERBY, FINLEY & EDNA	NO. 1	RIVERSIDE TE					•••••	•••••
ROCTORVILLE, OHIO 45669-000 RCEL-ID 18-021-1400.000	0000.00A	RES USE	CODE 500	and service the service				
	1,120	00	1,120					
ERICK, CHARLES W. AND SUSAN		RIVERSIDE TE	RRACE	• • • • • • • • • • • • • • • • • • • •	••••••	•••••	•••••	
013 C/D CITYFED MORTGAGE COMPANY	ND. 1 0000.00A	RES USE	CODE 500					
ATTM TAX DEPARTMENT 30 WARDER STREET	1,290	00	1,290					
SPRINGFIELD, OHIO 45501 ARCEL-ID 18-021-1500.000								
APMAN, OKLEY A. & METTIE L.		IVERSIDE TE	RRACE	• • • • • • • • • • • • • • • • • • • •	••••••	•••••	•••••	•••••
RT. 1 BOX 647 PROCTORVILLE, OHIO 45669-000	NO. 1 0000.00A	RES USE	CODE 500					
ARCEL-ID 18-021-1600.000	1,290	00	1,290					
	•••••				••••••	•••••	•••••	•••••
								•
6				•		DODEDTY	TAX YEAF	1088
A/R RED FACTOR 04.0546	LAWRENCE TAX DISTRICT		COUNTY RE	AND DUPLICA OF REAL A EAL ESTATE TAXES AND SP			INTEREST RATE	a transfer of the second se
OTH RED FACTOR 05.2538 OWNER'S NAME	TAX DISTRICT	DESCRIPTION	ATREAND	TAXES CHARGED	DECEMBER PENALTY	JUNE	TOTAL	C.D.
MAILING ADDRESS	LAND	IMPROVEMENTS	TOTAL VALUE	TAXES CHARGED	TAXES	TAXES	DELINQUENT	DATE
CHAPMAN, OKLEY A. & METTIE L.	-00-00 5	RIVERSIDE TH	RRACE	No. Company			Bron Paran	
RT. 1 BOX 647 PROCTORVILLE, OHIO 45669-000	NO. 1	RES USE						
PARCEL-ID 18-021-1700.000	1,290	12,770			1			
	1,290	ALUE LISTED 12,770						
	00-00 48	IVERSIDE TER	RACE					
CHAPMAN, OKLEY A. & METTIE L. RT. 1 BOX 647 PROCTORVILLE, OHIO 45669-00	NO. 1 W PT	20 N PTX20	SPTX				and the second second	

RT. 1 BOX 647	END. 1 TRIANGLE 37.6 SOSIDE	£X84			
PROCTORVILLE, OHIO 45669-000.	. 0000.00A RES USE CODF	£ 500			
ARCEL-ID 18-022-0100.000					
	770 00	770			
	-00-00 7 RIVERSIDE TERRAC	CE E			
ILLOW, JAMES F. & DONNA	PT 6 SO SIDE 2.4 N 37.4	43			
RT. 1, BOX 643	0000.00A RES USE CODE	5 510			
PROCTORVILLE, OHIO 45669	0000.00A RES 051 0000	. 510	AN STREET STREET ST		
ARCEL-ID 18-022-0200.000	1,370 17,020 1	18-390			
	HOMESITE VALUE LISTED BELC	OW .			
	1,370 17,020 1	18.390	And an equal to the second of		
	1,570 111020			 	
OLDERBY, FINLEY & EDNA	-00-00 8 RIVERSIDE TERRAC	CE			
	NO. 1				
RT. 1 BOX 53 PROCTORVILLE, OHIO 45669-000	0000-00A RES USE COD	E 500	AND DESCRIPTION OF THE OWNER, NO.		
ARCEL-ID 18-022-0300.000					
ARCEL-ID 10-022 0500000	1,120 00	1,120	THE REAL PROPERTY OF		
OLDERBY, FINLEY & EDNA	-00-00 9 RIVERSIDE TERRAC	ĴE			
	NO. 1	F 500			
PROCTORVILLE, OHIO 45669-000	0000.00A RES USE CODE	2 500			
ARCEL-ID 18-022-0400.000	1,120 00				
	1,120 00	1,120			
MERICK, CHARLES W. AND SUSAN	-00-00 10 RIVERSIDE TERR	ACE			
MERICK, CHARLES W. AND SUSAN	NO. 1				
	0000.00A RES USE CODE	E 510			
013					
C/O CITYFED MORTGAGE COMPANY		10,640		126 1 19 18 19 19 19 19 19 19 19 19 19 19 19 19 19	
ATTM TAX DEPARTMENT	UCHECITE VALUE LISTED BELL	OW			
30 WARDER STREET SPRINGFIELD, OHIO 45501	1,290 9,350	10,640			
ARCEL-ID 18-022-0500.000					
MITH, RICHARD E.	-00-00 11 111010101	ACE			
AT 1 DOV 637	NO. 1				
PROCIORVILLE, OHIO 45669-000	0 0000.00A RES USE CODE	2 310	And the second s		
PARCEL-ID 18-022-0600.000		18,620		11	
ARCEL IS IS IS	1,290 17,330	NW			
	HOMESITE VALUE LISTED BELO 1,290 17,330	18.620		 	
	1,290 11,550				
	20-00 12 RIVERSIDE TERP	ACE			
SPURLCCK, WILBERT D. & MARJORI	-00-00 12 KITLISIDE	Constant of the Local Design of the Local Desi		11	

•

	DESCRIPTION LAND IMPROVEMENTS TOTAL VALUE	TAXES CHARGED	DECEMBER TAXES PE	01/2 ENALTY JUNE		TOTAL	2554	
002	NO. 1		TAXES	ENALTY JUNE TAXES	PENALTY	DELINQUENT	C.D. DATE	МЕМО
ARCEL-ID 18-022-0700.000	0000.00A RES USE CODE 510					1000		
ARCEL-ID 18-022-0700.000	1,290 15,400 16,690 HOMESITE VALUE LISTED BELOW 1,290 15,400 16,690	Contraction of the second second						
DSS, JR., CHARLES & CHILDERS,	1,290 15,400 16,690			•••••				
17 LOCUST ST. NUNTINGTON, W. VA. 25705-000 RCEL-ID 18-022-0800.000	NO. 1							
	1,290 00 1,290							
DSS, JR., CHARLES & CHILDERS, L17 LOCUST ST.	-00-00 14 RIVERSIDE TERRACE	•••••••••••••••••••••••••••••••••••••••		•••••				
LIT LOCUST ST.	NO. 1 0000.00A RES USE CODE 500							
	1,730 00 1,730							
062 NEINS, RICHARD M. & HELEN L.	-00-00 15 RIVERSIDE TERRACE NO. 1	•••••••••••••••••••••••••••••••••••••••		•••••		••••••	•••••	
T. 1 BOX 634 PROCTORVILLE, OHIO	0000.00A RES USE CODE 510	The second s						
RCEL-ID 18-022-1000.000	1,770 18,290 20,060 HOMESITE VALUE LISTED BELOW 1,770 18,290 20,060							
DKINS, RICHARD M. & HELEN L.	1,770 18,290 20,060	•••••••••••••••••••••••••••••••••••••••						
062 T. 1 DANDKE, VA.	LT 16 LESS 10'X 97.17' 0000.00A RES USE CODE 500							
RCEL-ID 18-022-1100.000	1,290 00 1,290							
THERFORD, VICK I	-00-00 RIVERSIDE TERR NO I	•••••••••••••••••••••••••••••••••••••••	•••••••••••••••••••••••••••••••••••••••		••••			
T. 1 BOX 648 ROCTORVILLE, OHIO 45669-000 RCEL-ID 18-022-1101.000	0 0000.00A RES USE CODE 500							
	200 00 200			200				
T. 1 BOX 648	-00-00 17 RIVERSIDE TERRACE	•••••••••••••••••••••••••••••••••••••••	••••••	•••••	••••	••••••		
	0 0000.00A RES USE CODE 510							
	1,290 16,630 17,920 HOMESITE VALUE LISTED BELOW 1,290 16,630 17,920	Contraction of the second second						
OVER CLYDE MAYNELL MAR	1,290 16,630 17,920 1 -00-00 18 RIVERSIDE TERRACE							
YNN 010	I -00-00 18 RIVERSIDE TERRACE NO. 1 0000.00A RES USE CODE 510							
/O BANCOHIO MORTGAGE COM. 1 NORTH HIGH STREET	1,290 17,860 19,150					12800		
OLUMBUS, OHIO 43251 RCEL-ID 18-022-1300.000	HOMESITE VALUE LISTED BELOW 1,290 17,860 19,150							
ILEY, KENNY R. T. 1 BOX 464	-00-00 19 RIVERSIDE TERRACE NO. 1 WH. LOT 20 W 33 ON BISC			•••••				
ROCTORVILLE, OHIO 45669-000								
	The second second second second	and the second se			1	1000		
	GENERAL TAX LIST	AND DUPLICA OF REAL AND		LITY PROPERTY		TAX YEAR	1988	,
A/R RED FACTOR 04.0546 OTH RED FACTOR 05.2538	LAWRENCE TAX DISTRICT 18-ROME TWP-FAIRLAND	EAL ESTATE TAXES AND SPEC	CIAL ASSESS	MENTS 01/2	20/89	PAGE NO	2555	
A/R RED FACTOR 04.0546	LAWRENCE COUNTY R	EAL ESTATE TAXES AND SPEC	CIAL ASSESS	MENTS		PAGE NO		МЕМО
A/R RED FACTOR 04.0546 OTH RED FACTOR 05.2538 OWNER'S NAME MAILING ADDRESS	LAWRENCE TAX DISTRICT 18-ROME TWP-FAIRLAND DESCRIPTION LAND IMPROVEMENTS TOTAL VALUE	EAL ESTATE TAXES AND SPEC	DECEMBER	MENTS 01/2	20/89	PAGE NO	2555	мемо
A/R RED FACTOR 04.0546 OTH RED FACTOR 05.2538 OWNER'S NAME MAILING ADDRESS	LAWRENCE TAX DISTRICT 18-ROME TWP-FAIRLAND DESCRIPTION LAND IMPROVEMENTS TOTAL VALUE 1,690 11,700 13,390 HOMESITE VALUE LISTED BELOW	EAL ESTATE TAXES AND SPEC	DECEMBER	MENTS 01/2	20/89	PAGE NO	2555	МЕМО
A/R RED FACTOR 04.0546 OTH RED FACTOR 05.2538 OWNER'S NAME MAILING ADDRESS ARCEL- ID 18-022-1400.000 OKCH. d. Alma Lise LST DACH, OKKEY JR. ETAL	LAWRENCE TAX DISTRICT 18-ROME TWP-FAIRLAND DESCRIPTION LAND IMPROVEMENTS TOTAL VALUE 1,690 11,700 13,390 HOMESITE VALUE LISTED BELOW 1,690 11,700 13,390	EAL ESTATE TAXES AND SPEC	DECEMBER	MENTS 01/2	20/89	PAGE NO	2555	МЕМО
A/R RED FACTOR 04.0546 OTH RED FACTOR 05.2538 OWNER'S NAME MAILING ADDRESS ARCEL- ID 18-022-1400.000 ARCEL- ID 18-022-1400.000 OACH, OAKEY JR. ETAL RT. 1 BOX 645 PROCTORVILLE, OHIO 45669-00	LAWRENCE TAX DISTRICT 18-ROME TWP-FAIRLAND DESCRIPTION LAND IMPROVEMENTS TOTAL VALUE 1,690 11,700 13,390 HOMESITE VALUE LISTED BELOW 1,690 11,700 13,390 -00-00 20 RIVERSIDE TERRACE ND. 1 E27' BISCAYNE & 59' ON WE	EAL ESTATE TAXES AND SPEC	CIAL ASSESS	MENTS 01/2 ENALTY JUNE TAXES	PENALTY	TOTAL DELINQUENT	2555	
A/R RED FACTOR 04.0546 OTH RED FACTOR 05.2538 OWNER'S NAME MAILING ADDRESS ARCEL- ID 18-022-1400.000 ARCEL- ID 18-022-1400.000 OACH, OAKEY JR. ETAL BL. 1 BOX 645	LAWRENCE TAX DISTRICT 18-ROME TWP-FAIRLAND DESCRIPTION LAND IMPROVEMENTS TOTAL VALUE 1,690 11,700 13,390 HOMESITE VALUE LISTED BELOW 1,690 11,700 13,390 -00-00 20 RIVERSIDE TERRACE ND. 1 E27* BISCAYNE & 59* ON WE DON 0000.00A RES USE CODE 510 1,290 13,570 14,860 HOMESITE VALUE LISTED BELOW	EAL ESTATE TAXES AND SPEC D S.D. TAXES CHARGED End LT21WH. Dley Roach JC, Jo Ann D.	CIAL ASSESS	MENTS 01/2 ENALTY JUNE TAXES	PENALTY	TOTAL DELINQUENT	2555	
A/R RED FACTOR 04.0546 OTH RED FACTOR 05.2538 OWNER'S NAME MAILING ADDRESS ARCEL- ID 18-022-1400.000 ARCEL- ID 18-022-1400.000 OACH, OAKEY JR. ETAL RI. 1 BOX 645 PROCTORVILLE. OHIO 45669-00 ARCEL- ID 18-022-1500.000	LAWRENCE TAX DISTRICT         COUNTY R 18-ROME TWP-FAIRLAND           DESCRIPTION         DESCRIPTION           LAND         IMPROVEMENTS           1,690         11,700           1,690         11,700           1,690         11,700           1,690         11,700           1,690         11,700           1,690         11,700           1,690         11,700           1,690         11,700           1,690         11,700           1,690         11,700           1,690         11,700           1,690         11,700           1,690         11,700           1,290         13,570           1,290         13,570           1,290         13,570           1,290         13,570           14,860	EAL ESTATE TAXES AND SPEC D S.D. TAXES CHARGED End LT21WH. Dley Roach JC, Jo Ann D.	CIAL ASSESS	MENTS 01/2 ENALTY JUNE TAXES	PENALTY	TOTAL DELINQUENT	2555	
A/R RED FACTOR 04.0546 OTH RED FACTOR 05.2538 OWNER'S NAME MAILING ADDRESS ARCEL- ID 18-022-1400.000 OACH, OAKEY JR. ETAL RI. 1 BOX 645 PROCTORVILLE, OHIO 45669-00 ARCEL- ID 18-022-1500.000	LAWRENCE TAX DISTRICT 18-ROME TWP-FAIRLAND DESCRIPTION LAND IMPROVEMENTS TOTAL VALUE 1,690 11,700 13,390 HOMESITE VALUE LISTED BELOW 1,690 11,700 13,390 -00-00 20 RIVERSIDE TERRACE ND. 1 E27* BISCAYNE & 59* ON WE DON 0000.00A RES USE CODE 510 1,290 13,570 14,860 HOMESITE VALUE LISTED BELOW	EAL ESTATE TAXES AND SPEC D S.D. TAXES CHARGED End LT21WH. D Dley Roach JC, Jo Ann D.	CIAL ASSESS	MENTS 01/2 ENALTY JUNE TAXES	PENALTY	TOTAL DELINQUENT	2555	
A/R RED FACTOR 04.0546 OTH RED FACTOR 05.2538 OWNER'S NAME MAILING ADDRESS ARCEL- ID 18-022-1400.000 OACH, OAKEY JR. ETAL RT. 1 BOX 645 PROCTORVILLE, OHIO 45669-00 ARCEL- ID 18-022-1500.000 OSS, JUNIUS T. & CLARICE P.O. BOX 3123 HUNTINGTON, W. VA.	LAWRENCE TAX DISTRICT 18-ROME TWP-FAIRLAND DESCRIPTION LAND IMPROVEMENTS TOTAL VALUE 1,690 11,700 13,390 HOMESITE VALUE LISTED BELOW 1,690 11,700 13,390 -00-00 20 RIVERSIDE TERRACE ND. 1 E27* BISCAYNE & 59* ON WE DON 0000.00A RES USE CODE 510 1,290 13,570 14,860 HOMESITE VALUE LISTED BELOW 1,290 13,570 14,860 -00-00 22 RIVERSIDE TERRACE NO. 1	EAL ESTATE TAXES AND SPEC	CIAL ASSESS	MENTS 01/2 ENALTY JUNE TAXES	PENALTY	TOTAL DELINQUENT	2555	
A/R RED FACTOR 04.0546 OTH RED FACTOR 05.2538 OWNER'S NAME MAILING ADDRESS ARCEL- ID 18-022-1400.000 OACH, OAKEY JR. ETAL RI. 1 BOX 645 PROCTORVILLE. OHIO 45669-00 ARCEL- ID 18-022-1500.000 OSS, JUNIUS T. & CLARICE P.O. BOX 3123 HUNTINGTON, W. VA. ARCEL-ID 18-022-1600.000	LAWRENCE TAX DISTRICT         COUNTY R 18-ROME TWP-FAIRLAND           DESCRIPTION           LAND         IMPROVEMENTS         TOTAL VALUE           1,690         11,700         13,390           HOMESITE         VALUE LISTED         BELOW           1,690         11,700         13,390           HOMESITE         VALUE LISTED         BELOW           1,690         11,700         13,390           -00-00         20         RIVERSIDE         TERRACE           ND.1         E27*         BISCAYNE & 59*         ON WE           OON         0000.00A         RES         USE CODE         510           1,290         13,570         14,860         HOMESITE         VALUE <listed< td="">         BELOW           1,290         13,570         14,860         ON         000         000         000           -00-00         22         RIVERSIDE         TERRACE         NO.1         0000.00A         RES         USE         CODE         500</listed<>	EAL ESTATE TAXES AND SPEC	CIAL ASSESS	MENTS 01/2 ENALTY JUNE TAXES	PENALTY	TOTAL DELINQUENT	2555	
A/R RED FACTOR 04.0546 OTH RED FACTOR 05.2538 OWNER'S NAME MAILING ADDRESS ARCEL- ID 18-022-1400.000 ARCEL- ID 18-022-1400.000 OACH, OAKEY JR. ETAL RI. 1 BOX 645 PROCTORVILLE, OHIO 45669-00 ARCEL- ID 18-022-1500.000 OSS, JUNIUS T. & CLARICE P.O. BOX 3123 HUNTINGTON, W. VA. ARCEL-ID 18-022-1600.000 INLEY, JEANNE L. 1528 SO. 7TH ST. 180NICN. CHIO	LAWRENCE TAX DISTRICT 18-ROME TWP-FAIRLAND DESCRIPTION LAND IMPROVEMENTS TOTAL VALUE 1,690 11,700 13,390 HOMESITE VALUE LISTED BELOW 1,690 11,700 13,390 -00-00 20 RIVERSIDE TERRACE ND. 1 E27' BISCAYNE & 59' ON WE DON 0000.00A RES USE CODE 510 1,290 13,570 14,860 HOMESITE VALUE LISTED BELOW 1,290 13,570 14,860 -00-00 22 RIVERSIDE TERRACE NO. 1 0000.00A RES USE CODE 500 1,490 00 1,490	EAL ESTATE TAXES AND SPEC S.D. TAXES CHARGED	CIAL ASSESS	MENTS 01/2 ENALTY JUNE TAXES	PENALTY	TOTAL DELINQUENT	2555	
A/R RED FACTOR 04.0546 OTH RED FACTOR 05.2538 OWNER'S NAME MAILING ADDRESS ARCEL- ID 18-022-1400.000 ARCEL- ID 18-022-1400.000 OACH, OAKEY JR. ETAL RT. 1 BOX 645 PROCTORVILLE, OHIO 45669-00 ARCEL- ID 18-022-1500.000 OSS, JUNIUS T. 6 CLARICE P.O. BOX 3123 HUNTINGTON, W. VA. ARCEL-ID 18-022-1600.000 INLEY, JEANNE L. 1528 SO. 7TH ST.	LAWRENCE TAX DISTRICT 18-ROME TWP-FAIRLAND DESCRIPTION LAND IMPROVEMENTS TOTAL VALUE 1,690 11,700 13,390 HOMESITE VALUE LISTED BELOW 1,690 11,700 13,390 -00-00 20 RIVERSIDE TERRACE ND. 1 E27' BISCAYNE & 59' ON WE 00N 0000.00A RES USE CODE 510 1,290 13,570 14,860 HOMESITE VALUE LISTED BELOW 1,290 13,570 14,860 -00-00 22 RIVERSIDE TERRACE ND. 1 0000.00A RES USE CODE 500 1,490 00 1,490 -00-00 23 RIVERSIDE TERRACE ND. 1	EAL ESTATE TAXES AND SPEC	CIAL ASSESS	MENTS 01/2 ENALTY JUNE TAXES	PENALTY	TOTAL DELINQUENT	2555	
A/R RED FACTOR 04.0546 OTH RED FACTOR 05.2538 OWNER'S NAME MAILING ADDRESS ARCEL- 1D 18-022-1400.000 	LAWRENCE TAX DISTRICT 18-ROME TWP-FAIRLAND DESCRIPTION LAND IMPROVEMENTS TOTAL VALUE 1,690 11,700 13,390 HOMESITE VALUE LISTED BELOW 1,690 11,700 13,390 -00-00 20 RIVERSIDE TERRACE ND. 1 E27 BISCAYNE & 59' ON WE DON 0000.00A RES USE CODE 510 1,290 13,570 14,860 HOMESITE VALUE LISTED BELOW 1,290 13,570 14,860 -00-00 22 RIVERSIDE TERRACE ND. 1 0000.00A RES USE CODE 500 1,490 00 1,490 -00-00 23 RIVERSIDE TERRACE ND. 1 0000.00A RES USE CODE 500 1,490 00 1,490 -00-00 24 RIVERSIDE TERRACE	EAL ESTATE TAXES AND SPEC	CIAL ASSESS	MENTS 01/2 ENALTY JUNE TAXES	PENALTY	TOTAL DELINQUENT	2555	
A/R RED FACTOR 04.0546 OTH RED FACTOR 05.2538 OWNER'S NAME MAILING ADDRESS ARCEL- ID 18-022-1400.000 ARCEL- ID 18-022-1400.000 ARCEL- ID 18-022-1400.000 ARCEL- ID 18-022-1500.000 OSS, JUNIUS T. 6 CLARICE P. C. BCX 3123 HUNTINGTCN, W. VA. ARCEL- ID 18-022-1600.000 INLEY, JEANNE L. 1528 SO. 7TH ST. IRONTCN, CHIO ARCEL- ID 18-022-1700.000 UTHERFORD, VICKI RT. 1 BOX 648 PROCTORVILLE, OHIO 45669-00	LAWRENCE TAX DISTRICT         COUNTY R 18-ROME TWP-FAIRLAND           DESCRIPTION           LAND         IMPROVEMENTS         TOTAL VALUE           1,690         11,700         13,390           HOMESITE VALUE LISTED BELOW 1,690         11,700         13,390           -00-00         20 RIVERSIDE TERRACE NO. 1         E27' BISCAYNE & 59' ON WE DON 0000.00A         RES USE CODE           1,290         13,570         14,860           HOMESITE VALUE LISTED BELOW 1,290         13,570         14,860           -00-00         22 RIVERSIDE TERRACE NO. 1         0000.00A         RES USE CODE           -00-00         22 RIVERSIDE TERRACE NO. 1         000         1,490           -00-00         23 RIVERSIDE TERRACE NO. 1         500           -00-00         23 RIVERSIDE TERRACE NO. 1         500           -00-00         24 RIVERSIDE TERRACE NO. 1         500	EAL ESTATE TAXES AND SPEC	CIAL ASSESS	MENTS 01/2 ENALTY JUNE TAXES	PENALTY	TOTAL DELINQUENT	2555	
A/R RED FACTOR 04.0546 OTH RED FACTOR 05.2538 OWNER'S NAME MAILING ADDRESS ARCEL- ID 18-022-1400.000 ARCEL- ID 18-022-1400.000 ARCEL- ID 18-022-1400.000 ARCEL- ID 18-022-1500.000 OSS, JUNIUS T. & CLARICE P. C. BCX 3123 HUNTINGTON, W. VA. ARCEL- ID 18-022-1600.000 INLEY, JEANNE L. 1528 SO. 7TH ST. IRONICN, CHIO ARCEL- ID 18-022-1700.000 UTHERFORD, VICKI RT. 1 BOX 648	LAWRENCE TAX DISTRICT         COUNTY R 18-ROME TWP-FAIRLAND           DESCRIPTION           LAND         IMPROVEMENTS         TOTAL VALUE           1,690         11,700         13,390           HOMESITE VALUE LISTED BELOW 1,690         11,700         13,390           -00-00         20 RIVERSIDE TERRACE NO. 1 E27' BISCAYNE & 59' ON WE DON 0000.00A         RES USE CODE 510           1,290         13,570         14,860           HOMESITE VALUE LISTED BELOW 1,290         13,570         14,860           -00-00         22 RIVERSIDE TERRACE NO. 1         0000.00A         RES USE CODE 500           -00-00         22 RIVERSIDE TERRACE NO. 1         000         1,490           -00-00         23 RIVERSIDE TERRACE NO. 1         500           -00-00         23 RIVERSIDE TERRACE NO. 1         500           -00-00         24 RIVERSIDE TERRACE NO. 1         500	EAL ESTATE TAXES AND SPEC	CIAL ASSESS	MENTS 01/2 ENALTY JUNE TAXES	PENALTY	TOTAL DELINQUENT	2555	
A/R RED FACTOR 04.0546 OTH RED FACTOR 05.2538 OWNER'S NAME MAILING ADDRESS ARCEL- ID 18-022-1400.000 	LAWRENCE TAX DISTRICT         COUNTY R 18-ROME TWP-FAIRLAND           DESCRIPTION           LAND         IMPROVEMENTS         TOTAL VALUE           1,690         11,700         13,390           HOMESITE         VALUE LISTED         BELOW           1,690         11,700         13,390           HOMESITE         VALUE LISTED         BELOW           1,690         11,700         13,390           -00-00         20         RIVERSIDE         TERRACE           ND.         1 E27*         BISCAYNE & 59*         ON WE           00N         0000.00A         RES         USE CODE         510           1,290         13,570         14,860         HOMESITE         VALUE LISTED         BELOW           1,290         13,570         14,860         HOMESITE         VALUE LISTED         BELOW           1,290         13,570         14,860         HOMESITE         VALUE LISTED         BELOW           1,290         13,570         14,860         HOMESITE         HOMESITE           -00-00         22         RIVERSIDE         TERRACE         HOMESITE           NO. 1         0000.00A         RES         USE CODE         500 <t< td=""><td>EAL ESTATE TAXES AND SPEC</td><td>CIAL ASSESS</td><td>MENTS 01/2 ENALTY JUNE TAXES</td><td>PENALTY</td><td>TOTAL DELINQUENT</td><td>2555</td><td></td></t<>	EAL ESTATE TAXES AND SPEC	CIAL ASSESS	MENTS 01/2 ENALTY JUNE TAXES	PENALTY	TOTAL DELINQUENT	2555	
A/R RED FACTOR 04.0546 OTH RED FACTOR 05.2538 OWNER'S NAME MAILING ADDRESS ARCEL- ID 18-022-1400.000 ARCEL- ID 18-022-1400.000 ARCEL- ID 18-022-1400.000 ARCEL- ID 18-022-1500.000 OSS, JUNIUS T. & CLARICE P.C. BOX 3123 HUNTINGTON, W. VA. ARCEL- ID 18-022-1600.000 INLEY, JEANNE L. 1528 SO. 7TH ST. IRONTON, CHIO ARCEL- ID 18-022-1700.000 UTHERFORD, VICKI RT. 1 BOX 648 PROCTORVILLE, OHIO 45669-00 ARCEL-ID 18-022-1800.000 ARCEL-ID 18-022-1800.000	LAWRENCE TAX DISTRICT         COUNTY R 18-ROME TWP-FAIRLAND           DESCRIPTION           LAND         IMPROVEMENTS         TOTAL VALUE           1,690         11,700         13,390           HOMESITE VALUE LISTED BELOW 1,690         11,700         13,390           -00-00         20 RIVERSIDE TERRACE NO. 1 E27' BISCAYNE & 59' ON WE DON 0000.00A         RES USE CODE         510           1,290         13,570         14,860         14,860           -00-00         22 RIVERSIDE TERRACE NO. 1         000         14,860           -00-00         22 RIVERSIDE TERRACE NO. 1         000         14,860           -00-00         23 RIVERSIDE TERRACE NO. 1         000         1,490           -00-00         23 RIVERSIDE TERRACE NO. 1         000         1,290           -00-00         24 RIVERSIDE TERRACE NO. 1         500           -00-00         24 RIVERSIDE TERRACE NO. 1         500           -00-00         24 RIVERSIDE TERRACE NO. 1         500           -00-00         25 RIVERSIDE TERRACE         500           1,290         00         1,290           -00-00         25 RIVERSIDE TERRACE         500           1,290         00         1,290           00         1,290	EAL ESTATE TAXES AND SPEC	CIAL ASSESS	MENTS 01/2 ENALTY JUNE TAXES	PENALTY	TOTAL DELINQUENT	2555	
A/R RED FACTOR 04.0546 OTH RED FACTOR 05.2538 OWNER'S NAME MAILING ADDRESS ARCEL-ID 18-022-1400.000 ARCEL-ID 18-022-1400.000 ARCEL-ID 18-022-1400.000 ARCEL-ID 18-022-1400.000 ARCEL-ID 18-022-1500.000 OSS, JUNIUS T. & CLARICE PROCTORVILLE, OHIO 45669-00 ARCEL-ID 18-022-1600.000 INLEY, JEANNE L. 1528 SO. 7TH ST. IRONTCN, CHIO ARCEL-ID 18-022-1700.000 UTHERFORD, VICKI RT. 1 BOX 648 PROCTORVILLE, OHIO 45669-00 ARCEL-ID 18-022-180C.000 UTHERFORD, VICKI RT. 1 BOX 648 PROCTORVILLE, OHIO 45669-00 ARCEL-ID 18-022-180C.000 COVER CLYDE MAXWELL AND CHEF LYNN 010 C/O BANCOHIO MORTGAGE COM. 51 NORTH HIGH STREET COLUMBUS, OHIO 43251	LAWRENCE TAX DISTRICT         COUNTY R 18-ROME TWP-FAIRLAND           DESCRIPTION           LAND         IMPROVEMENTS         TOTAL VALUE           1,690         11,700         13,390           HOMESITE VALUE LISTED BELOW         1,690         11,700         13,390           HOMESITE VALUE LISTED BELOW         1,690         11,700         13,390           -00-00         20 RIVERSIDE TERRACE         NO. 1         2,90         13,570         14,860           HOMESITE VALUE LISTED BELOW         1,290         13,570         14,860         4,860           HOMESITE VALUE LISTED BELOW         1,290         13,570         14,860           -00-00         22 RIVERSIDE TERRACE         NO. 1         0000.00A         RES USE CODE 500           1,490         00         1,490         0         1,490           -00-00         23 RIVERSIDE TERRACE         NO. 1         0000.00A         RES USE CODE 500           1,290         00         1,290         1,290         1,290           -00-00         24 RIVERSIDE TERRACE         NO. 1         0000.00A         RES USE CODE 500           1,290         00         1,290         1,290         1,290           1,290         00         1,290 </td <td>EAL ESTATE TAXES AND SPEC</td> <td>CIAL ASSESS</td> <td>MENTS 01/2 ENALTY JUNE TAXES</td> <td>PENALTY</td> <td>TOTAL DELINQUENT</td> <td>2555</td> <td></td>	EAL ESTATE TAXES AND SPEC	CIAL ASSESS	MENTS 01/2 ENALTY JUNE TAXES	PENALTY	TOTAL DELINQUENT	2555	
A/R RED FACTOR 04.0546 OTH RED FACTOR 05.2538 OWNER'S NAME MAILING ADDRESS ARCEL- ID 18-022-1400.000 ARCEL- ID 18-022-1400.000 ARCEL- ID 18-022-1400.000 ARCEL- ID 18-022-1500.000 OSS, JUNIUS T. & CLARICE P.C. BOX 3123 HUNTINGTCN, W. VA. ARCEL-ID 18-022-1600.000 INLEY, JEANNE L. 1528 SO. 7TH ST. IRONICN, CHIO ARCEL-ID 18-022-1700.000 UTHERFORD, VICKI RT. 1 BOX 648 PROCTORVILLE, OHIO 45669-00 ARCEL-ID 18-022-1800.000 UTHERFORD, VICKI RT. 1 BOX 648 PROCTORVILLE, OHIO 45669-00 ARCEL-ID 18-022-1800.000 C/O BANCOHIO MORTGAGE COM. 51 NORTH HIGH STREET COLUMBUS, OHIO 43251 ARCEL-ID 18-023-0100.000	LAWRENCE TAX DISTRICT         COUNTY R 18-ROME TWP-FAIRLAND           DESCRIPTION           LAND         IMPROVEMENTS         TOTAL VALUE           1,690         11,700         13,390           HOMESITE         VALUE LISTED BELOW         1,690         11,700         13,390           -00-00         20         RIVERSIDE         TERRACE         NO.         14,860           -00-00         22         RIVERSIDE         TERRACE         NO.         14,860           -00-00         22         RIVERSIDE         TERRACE         NO.         1           0000.00A         RES         USE         CODE         500           1,490         00         1,490         1,490         1,490           -00-00         23         RIVERSIDE         TERRACE         NO.           NO.         1         0000.00A         RES         USE         CODE         500	EAL ESTATE TAXES AND SPEC	CIAL ASSESS	MENTS 01/2 ENALTY JUNE TAXES	PENALTY	TOTAL DELINQUENT	2555	
A/R RED FACTOR 04.0546 OTH RED FACTOR 05.2538 ARCEL- ID 18-022-1400.000 ACCH, OAKEY JR. ETAL RT. 1 BOX 645 PROCTORVILLE, OHIO 45669-00 ARCEL- ID 18-022-1500.000 DSS, JUNIUS T. & CLARICE P.O. BOX 3123 HUNTINGTCN, W. VA. ARCEL-ID 18-022-1600.000 INLEY, JEANNE L. 1528 SO. 7TH ST. IRONTCN, CHIO ARCEL-ID 18-022-1700.000 UTHERFORD, VICKI RT. 1 BOX 648 PROCTORVILLE, OHIO 45669-00 ARCEL-ID 18-022-1800.000 UTHERFORD, VICKI RT. 1 BOX 648 PROCTORVILLE, OHIO 45669-00 ARCEL-ID 18-022-1800.000 COVER CLYDE MAXWELL AND CHEF LYNN 010 C/O BANCOHID MORTGAGE COM. 51 NORTH HIGH STREET COLUMBUS, OHIO 43251 ARCEL-ID 18-023-0100.000 AILEY, KENNY R. & MARIAN RT. 1 BOX 464 PROCTORVILLE, OH. 45669-00	LAWRENCE TAX DISTRICT         COUNTY R 18-ROME TWP-FAIRLAND           DESCRIPTION           LAND         IMPROVEMENTS         TOTAL VALUE           1,690         11,700         13,390           HOMESITE VALUE LISTED BELOW 1,690         11,700         13,390           -00-00         20 RIVERSIDE TERRACE NO. 1 E27' BISCAYNE & 59' ON WE DON 00000.00A         RES USE CODE 510           1,290         13,570         14,860           HOMESITE VALUE LISTED BELOW 1,290         13,570         14,860           -00-00         22 RIVERSIDE TERRACE NO. 1         0000.00A         RES USE CODE 500           -00-00         23 RIVERSIDE TERRACE NO. 1         000         1,490           -00-00         23 RIVERSIDE TERRACE NO. 1         000         1,290           -00-00         24 RIVERSIDE TERRACE NO. 1         000         1,290           -00-00         25 RIVERSIDE TERRACE NO. 1         000         1,290           -00-00         26 RIVERSIDE TERRACE NO. 1         000         1,290 <tr< td=""><td>EAL ESTATE TAXES AND SPEC</td><td>CIAL ASSESS</td><td>MENTS 01/2 ENALTY JUNE TAXES</td><td>PENALTY</td><td>TOTAL DELINQUENT</td><td>2555</td><td></td></tr<>	EAL ESTATE TAXES AND SPEC	CIAL ASSESS	MENTS 01/2 ENALTY JUNE TAXES	PENALTY	TOTAL DELINQUENT	2555	
A/R RED FACTOR 04.0546 OTH RED FACTOR 05.2538 ARCEL- ID 18-022-1400.000 ARCEL- ID 18-022-1400.000 ARCEL- ID 18-022-1400.000 ARCEL- ID 18-022-1500.000 ARCEL- ID 18-022-1500.000 INLEY, JEANNE L. 1528 SO. 7TH ST. 180NTCN, CHIO ARCEL-ID 18-022-1600.000 INLEY, JEANNE L. 1528 SO. 7TH ST. 180NTCN, CHIO ARCEL-ID 18-022-1700.000 UTHERFORD, VICKI RT. 1 BOX 648 PROCTORVILLE, OHIO 45669-00 ARCEL-ID 18-022-1800.000 OVER CLYDE MAXWELL AND CHEF LYNN 010 C/O BANCOHID MORTGAGE COM. 51 NORTH HIGH STREET COLUMBUS, OHIO 43251 ARCEL-ID 18-023-0100.000 AILEY, KENNY R. & MARIAN RT. 1 BOX 464 PROCTORVILLE, OH. 45669-00 ARCEL-ID 18-023-0100.000	LAWRENCE TAX DISTRICT         COUNTY R 18-ROME TWP-FAIRLAND           DESCRIPTION           LAND         IMPROVEMENTS         TOTAL VALUE           1,690         11,700         13,390           HOMESITE         VALUE LISTED BELOW         1,690         11,700         13,390           -00-00         20         RIVERSIDE         TERRACE         NO.         14,860           -00-00         22         RIVERSIDE         TERRACE         NO.         14,860           -00-00         22         RIVERSIDE         TERRACE         NO.         1           0000.00A         RES         USE         CODE         500           1,490         00         1,490         1,490         1,290           -00-00         24         RIVERSIDE         TERRACE         NO.           NO.         1         0000.00A         RES         USE         CODE         500	EAL ESTATE TAXES AND SPEC	CIAL ASSESS	MENTS 01/2 ENALTY JUNE TAXES	PENALTY	TOTAL DELINQUENT	2555	
A/R RED FACTOR 04.0546 OTH RED FACTOR 05.2538	LAWRENCE TAX DISTRICT         COUNTY R 18-ROME TWP-FAIRLAND           DESCRIPTION           LAND         IMPROVEMENTS         TOTAL VALUE           1,690         11,700         13,390           HOMESITE         VALUE LISTED BELOW 1,690         TOTAL VALUE           00-00         20 RIVERSIDE TERRACE NO. 1 E27' BISCAYNE & 59' ON WE DON 0000.00A         RES USE CODE         510           1,290         13,570         14,860           -00-00         22 RIVERSIDE TERRACE NO. 1         0000.00A         RES USE CODE         500           -00-00         22 RIVERSIDE TERRACE NO. 1         000         1,490         0         1,490           -00-00         23 RIVERSIDE TERRACE NO. 1         000         1,490         0         1,290           -00-00         24 RIVERSIDE TERRACE NO. 1         000         1,290         0         1,290           -00-00         24 RIVERSIDE TERRACE NO. 1         00         1,290         0         1,290           00         1,290         00         1,290         1,290         1,290         1,290           -00-00         25 RIVERSIDE TERRACE ND. 1         0000.00A         RES USE CODE         500           1,290         00         1,290         0         1,290 <td>EAL ESTATE TAXES AND SPEC</td> <td>CIAL ASSESS</td> <td>MENTS 01/2 ENALTY JUNE TAXES</td> <td>PENALTY</td> <td>TOTAL DELINQUENT</td> <td>2555</td> <td></td>	EAL ESTATE TAXES AND SPEC	CIAL ASSESS	MENTS 01/2 ENALTY JUNE TAXES	PENALTY	TOTAL DELINQUENT	2555	
A/R RED FACTOR 04.0546 OTH RED FACTOR 05.2538	LAWRENCE TAX DISTRICT         COUNTY R 18-ROME TWP-FAIRLAND           DESCRIPTION           LAND         IMPROVEMENTS         TOTAL VALUE           1,690         11,700         13,390           HOMESITE         VALUE LISTED BELOW 1,690         TOTAL VALUE           -00-00         20 RIVERSIDE TERRACE NO. 1 E27' BISCAYNE & 59' ON WE DON 0000.00A         RES USE CODE         510           -1,290         13,570         14,860         14,860           -00-00         22 RIVERSIDE TERRACE NO. 1         0000.00A         RES USE CODE         500           -00-00         22 RIVERSIDE TERRACE NO. 1         0000.00A         RES USE CODE         500           -00-00         23 RIVERSIDE TERRACE NO. 1         000         1,490         0         1,490           -00-00         24 RIVERSIDE TERRACE NO. 1         000         1,290         0         1,290           -00-00         24 RIVERSIDE TERRACE NO. 1         000         1,290         0         1,290           -00-00         25 RIVERSIDE TERRACE NO. 1         000         1,290         1,290           -00-00         25 RIVERSIDE TERRACE NO. 1         000         1,290         1,290           -00-00         26 RIVERSIDE TERRACE NO. 1         00         1,290	EAL ESTATE TAXES AND SPEC	CIAL ASSESSA	MENTS 01/2 ENALTY JUNE AND ROUSEN	20/89 PENALTY Rem, A	TEREST RATE PAGE NO	2555 DATE	
A/R RED FACTOR 04.0546 OTH RED FACTOR 05.2538 ARCEL- ID 18-022-1400.000 ARCEL- ID 18-022-1400.000 ARCEL- ID 18-022-1400.000 ARCEL- ID 18-022-1500.000 ARCEL- ID 18-022-1500.000 INLEY, JEANNE L. 1528 SO. 77H ST. IRONTCN, CHIO ARCEL- ID 18-022-1600.000 UIHERFORD, VICKI RT. 1 BOX 648 PROCTORVILLE, OHIO 45669-00 ARCEL- ID 18-022-1700.000 UIHERFORD, VICKI RT. 1 BOX 648 PROCTORVILLE, OHIO 45669-00 ARCEL- ID 18-022-1800.000 OVER CLYDE MAXWELL AND CHEF LYNN 010 C/O BANCOHIO MORTGAGE COM. 51 NORTH HIGH STREET COLUMBUS, OHIO 43251 PARCEL-ID 18-023-0100.000 AILEY, KENNY R. & MARIAN RT. 1 BOX 464 PROCTORVILLE, OH. 45669-00 ARCEL-ID 18-023-0100.000 AILEY, KENNY R. & MARIAN RT. 1 BOX 464 PROCTORVILLE, OH. 45669-00 PARCEL-ID 18-023-0200.000	LAWRENCE TAX DISTRICT         COUNTY R 18-ROME TWP-FAIRLAND           DESCRIPTION         DESCRIPTION           LAND         IMPROVEMENTS         TOTAL VALUE           1,690         11,700         13,390           HOMESITE VALUE LISTED BELOW 1,690         13,390           -00-00         20 RIVERSIDE TERRACE NO. 1 E27' BISCAYNE & 59' ON WE DON 0000.00A         RES USE CODE 510           1,290         13,570         14,860           -00-00         22 RIVERSIDE TERRACE NO. 1         000           1,290         13,570         14,860           -00-00         22 RIVERSIDE TERRACE NO. 1         000           0000.00A         RES USE CODE         500           1,490         00         1,490           -00-00         23 RIVERSIDE TERRACE NO. 1         000           0000.00A         RES USE CODE         500           1,290         00         1,290           -00-00         24 RIVERSIDE TERRACE NO. 1         000           0000.00A         RES USE CODE         500           1,290         00         1,290           -00-00         25 RIVERSIDE TERRACE NO. 1         000           0000.00A         RES USE CODE         500           1,290         00	EAL ESTATE TAXES AND SPEC	Dunkel Ge	MENTS 01/2 ENALTY JUNE ANDIA ROUSEY	20/89 PENALTY Rem, Al	TEREST RATE PAGE NO	2555 DATE	
A/R RED FACTOR 04.0546 OTH RED FACTOR 05.2538	LAWRENCE TAX DISTRICT         COUNTY R 18-ROME TWP-FAIRLAND           DESCRIPTION         DESCRIPTION           LAND         IMPROVEMENTS         TOTAL VALUE           1,690         11,700         13,390           HOMESITE VALUE LISTED BELOW 1,690         13,390           -00-00         20 RIVERSIDE TERRACE NO. 1 E27' BISCAYNE & 59' ON WE DON 0000.00A         RES USE CODE 510           1,290         13,570         14,860           -00-00         22 RIVERSIDE TERRACE NO. 1         000           1,290         13,570         14,860           -00-00         22 RIVERSIDE TERRACE NO. 1         000           0000.00A         RES USE CODE         500           1,490         00         1,490           -00-00         23 RIVERSIDE TERRACE NO. 1         000           0000.00A         RES USE CODE         500           1,290         00         1,290           -00-00         24 RIVERSIDE TERRACE NO. 1         000           0000.00A         RES USE CODE         500           1,290         00         1,290           -00-00         25 RIVERSIDE TERRACE NO. 1         000           0000.00A         RES USE CODE         500           1,290         00	EAL ESTATE TAXES AND SPEC	Dunkel Ge	MENTS 01/2 ENALTY JUNE ANDIA ROUSEY	20/89 PENALTY Rem, Al	TEREST RATE PAGE NO	2555 DATE	
A/R RED FACTOR 04.0546 OTH RED FACTOR 05.2538 MAILING ADDRESS ARCEL- ID 18-022-1400.000 ACCEL- ID 18-022-1400.000 ACCEL- ID 18-022-1400.000 ARCEL- ID 18-022-1500.000 OSS, JUNIUS T. & CLARICE P.O. BOX 3123 HUNTINGTON, W. VA. ARCEL-ID 18-022-1500.000 INLEY, JEANNE L. 1528 SO. 7TH ST. IRONTON, CHIO ARCEL-ID 18-022-1700.000 UTHERFORD, VICKI RT. 1 BOX 648 PROCTORVILLE, OHIO 45669-00 ARCEL-ID 18-022-1800.000 OVER CLYDE MAXWELL AND CHEFT LYNN 010 C/O BANCOHID MORTGAGE COM. 51 NORTH HIGH STREET COLUMBUS, OHIO 43251 ARCEL-ID 18-023-0100.000 AILEY, KENNY R. & MARIAN RT. 1 BOX 464 PROCTORVILLE, OHIO 45669-00 AILEY, KENNY R. & MARIAN RT. 1 BOX 464 PROCTORVILLE, OHIO 45669-00 AILEY, KENNY R. & MARIAN RT. 1 BOX 464 PROCTORVILLE, OHIO 45669-00 AILEY, KENNY R. & MARIAN RT. 1 BOX 464 PROCTORVILLE, OHIO 45669-00 ARCEL-ID 18-023-0300.000 QCG 4ACCH CACH CLYDE ILE, OHIO 45669-00 ARCEL-ID 18-023-0300.000 $QCG 4ACCH COLUMBUS, JAMES L. RT. 1 BOX 641 PROCTORVILLE, OHIO 45669-00  ARCEL-ID 18-023-0300.000   ARCEL-ID 18-023-0300.000   ARCEL-ID 18-023-0300.000   ARCEL-ID 18-023-0300.000                 $	LAWRENCE TAX DISTRICT         COUNTY R 18-ROME TWP-FAIRLAND           DESCRIPTION         DESCRIPTION           LAND         IMPROVEMENTS         TOTAL VALUE           1,690         11,700         13,390           HOMESITE VALUE LISTED BELOW 1,690         13,390           -00-00         20 RIVERSIDE TERRACE NO. 1 E27' BISCAYNE & 59' ON WE DON 0000.00A         RES USE CODE 510           1,290         13,570         14,860           -00-00         22 RIVERSIDE TERRACE NO. 1         000           1,290         13,570         14,860           -00-00         22 RIVERSIDE TERRACE NO. 1         000           0000.00A         RES USE CODE         500           1,490         00         1,490           -00-00         23 RIVERSIDE TERRACE NO. 1         000           0000.00A         RES USE CODE         500           1,290         00         1,290           -00-00         24 RIVERSIDE TERRACE NO. 1         000           0000.00A         RES USE CODE         500           1,290         00         1,290           -00-00         25 RIVERSIDE TERRACE NO. 1         000           0000.00A         RES USE CODE         500           1,290         00	EAL ESTATE TAXES AND SPEC	Dunkel Ge	MENTS 01/2 ENALTY JUNE ANDIA ROUSEY	20/89 PENALTY Rem, Al	TEREST RATE PAGE NO	2555 DATE	
A/R RED FACTOR 04.0546 OTH RED FACTOR 05.2538 MAILING ADDRESS ARCEL- ID 18-022-1400.000 ACE + 0 + 0 + 0 + 0 + 0 + 0 + 0 + 0 + 0 +	LAWRENCE COUNTY R TAX DISTRICT 18-ROME TWP-FAIRLAND DESCRIPTION LAND IMPROVEMENTS TOTAL VALUE 1,690 11,700 13,390 HOMESITE VALUE LISTED BELOW 1,690 11,700 13,390 HOMESITE VALUE LISTED BELOW 1,690 11,700 13,390 HOMESITE VALUE LISTED BELOW 1,290 13,570 14,860 HOMESITE VALUE LISTED BELOW 1,290 13,570 14,860 HOMESITE VALUE LISTED BELOW 1,290 13,570 14,860 HOMESITE VALUE LISTED BELOW 1,290 00 1,490 -00-00 22 RIVERSIDE TERRACE NO. 1 0000.00A RES USE CODE 500 1,490 00 1,490 -00-00 23 RIVERSIDE TERRACE NO. 1 0000.00A RES USE CODE 500 1,290 00 1,290 -00-00 25 RIVERSIDE TERRACE NO. 1 0000.00A RES USE CODE 500 1,290 00 1,290 -00-00 26 RIVERSIDE TERRACE NO. 1 0000.00A RES USE CODE 500 1,290 00 1,290 RI -00-00 26 RIVERSIDE TERRACE NO. 1 0000.00A RES USE CODE 500 1,290 00 1,290 	EAL ESTATE TAXES AND SPEC	Dunkel Ge	MENTS 01/2 ENALTY JUNE ANDIA ROUSEY	20/89 PENALTY Rem, Al	TEREST RATE PAGE NO	2555 DATE	

	TAX RATE 37:10 A/R RED FACTOR 04.0546 OTH RED FACTOR 05.2538	LA WRENCE TAX DISTRICT	GENERAL TAX LIST A COUNTY RE 18-ROME TWP-FAIRLAND	ND DUPLICATE OF REAL AL ESTATE TAXES AND S S.D.	AND PUBLIC U PECIAL ASSES	JTILITY PROI		TAX YEAR	
Late 1         1.410 <t< th=""><th>OWNER'S NAME MAILING ADDRESS</th><th>LAND</th><th>DESCRIPTION</th><th></th><th></th><th>PENALTY</th><th>O1/20/89 JUNE TAXES PEN</th><th>TOTAL</th><th>C.D.</th></t<>	OWNER'S NAME MAILING ADDRESS	LAND	DESCRIPTION			PENALTY	O1/20/89 JUNE TAXES PEN	TOTAL	C.D.
Linking         Linking <thlinking< th=""> <thlinking< th=""> <thl< td=""><td>RT. 1 BOX 641</td><td></td><td></td><td>grantor</td><td>as ti</td><td>4 Est</td><td>ati</td><td></td><td>•••••</td></thl<></thlinking<></thlinking<>	RT. 1 BOX 641			grantor	as ti	4 Est	ati		•••••
No. 1         No. 2         No.2         No. 2 <thn< td=""><td>RCEL-ID 18-023-0500.000</td><td>1,410 HOMESITE V</td><td>16,030 17,440 ALUE LISTED BELOW</td><td>Delores an</td><td>x abbe</td><td>ett w</td><td>0</td><td></td><td></td></thn<>	RCEL-ID 18-023-0500.000	1,410 HOMESITE V	16,030 17,440 ALUE LISTED BELOW	Delores an	x abbe	ett w	0		
No. 10. 01. 0.000         No. 1. 00.         No. 1. 00.         No. 1. 00.           10. 10. 0.000         1. 150         0.01. 0.000         1. 150         0.01. 0.000           10. 10. 0.000         1. 150         0.01. 0.000         1. 150         0.01. 0.000           10. 10. 0.000         1. 150         0.01. 0.000         1. 150         0.01. 0.000           10. 10. 0.000         1. 150         0.000         1. 150         0.01. 0.000           10. 10. 0.000         1. 150         0.000         1. 150         0.01. 0.000           11. 150         0.000         0.000         1. 150         0.01. 0.000         0.01. 0.000           11. 150         0.000         0.000         1. 150         0.000         1. 150         0.000           11. 150         0.000         0.000         1. 150         0.000         1. 150         0.000 <t< td=""><td>063</td><td>-00-00 30 NO. 1</td><td>RIVERSIDE TERRACE</td><td>•••••</td><td>••••••</td><td>••••••</td><td></td><td></td><td></td></t<>	063	-00-00 30 NO. 1	RIVERSIDE TERRACE	•••••	••••••	••••••			
No. 1. 1 00: 602         -00-00 34 MVX8510E TERACE 000:004 AES USE CODE 500         -00-00 32 MVX8510E TERACE 000:004 AES USE CODE 500           No. 2. 3 10: 1. 1. 00: 1. 00: 00: 00: 00: TO S. 00: 1. 1. 00: 00: 00: 00: 00: TO S. 00: 1. 1. 00: 00: 00: 00: 00: TO S. 00: 1. 1. 00: 00: 00: 00: 00: 00: 00: 00: 00: 00	ROCTORVILLE, OHIO 45669 RCEL-ID 18-023-0600.000	The Contraction of the local division of the local division of the local division of the local division of the		in the second					
EKEL-TO 18-02-100.000       1.499       13.300       14.790         MS. BRILLANT       -00-03 32 RIVERSIDE VERMACE       -00-03 32 RIVERSIDE VERMACE         MS. BRILLANT       -00-03 32 RIVERSIDE VERMACE       -00-03 32 RIVERSIDE VERMACE         MS. BRILLANT       -00-03 32 RIVERSIDE VERMACE       -00-03 32 RIVERSIDE VERMACE         MS. BRILLANT       -00-03 32 RIVERSIDE VERMACE       -00-03 32 RIVERSIDE VERMACE         MS. BRILLANT       -00-03 34 RIVERSIDE VERMACE       -00-03 34 RIVERSIDE VERMACE         MS. BRILLANT       -00-03 34 RIVERSIDE VERMACE       -00-03 34 RIVERSIDE VERMACE         MS. BRILLANT       -00-03 34 RIVERSIDE VERMACE       -00-03 34 RIVERSIDE VERMACE         MS. BRILLANT       -00-03 34 RIVERSIDE VERMACE       -00-03 34 RIVERSIDE VERMACE         MS. BRILLANT       -00-03 34 RIVERSIDE VERMACE       -00-03 34 RIVERSIDE VERMACE         MS. BRILLANT       -00-03 34 RIVERSIDE VERMACE       -00-03 34 RIVERSIDE VERMACE         MS. BRILLANT       -00-03 34 RIVERSIDE VERMACE       -00-03 34 RIVERSIDE VERMACE         MS. BRILLANT       -00-03 34 RIVERSIDE VERMACE       -00-03 34 RIVERSIDE VERMACE         MS. BRILLANT       -00-03 34 RIVERSIDE VERMACE       -00-03 34 RIVERSIDE VERMACE         MS. BRILLANT       -00-03 34 RIVERSIDE VERMACE       -00-03 34 RIVERSIDE VERMACE         MS. BRILLANT       -00-	KER, ALBERT AND DOROTHY 063 T. 1 BCX 642	NO. 1		•••••	••••••	•••••	•••••	••••	•••••
Line Jack 17/00 Refer 10 16-023-0000,000         Moods, 00A 1490         RES USE CODE 500 1490         Moods, 00A 1490         RES USE CODE 500 1490           MES. RELATION RES. RELATION RES. RELATION RES. DUBLAND         -00-003 X REVESIDE TERRACE 10000,000         -00-00 X REVESIDE TERRACE 1	RCEL-ID 18-023-0700.000		13,300 14,750						
Next: 1. Strattant      00-00 35 HIVERSIDE TERACE      00-00 35 HIVERSIDE TERACE         No.1      00-00 35 HIVERSIDE TERACE      00-00 35 HIVERSIDE TERACE         No.1      00-00 36 HIVERSIDE TERACE         No.1      00-00 38 HIVERSIDE TERACE         No.1      00-00 30 HIVERSIDE TERACE         No.1      00-00 38 HIVERSIDE TERACE         No.1      00-00 3	T. 3, BOX 790 ROCTORVILLE, OHIO 45669	NG. 1 0000.00A	RES USE CODE 500						•••••
1. J. BUX 1700         ND. 1.         0.00         0.00         1.490         0.0         1.490           NEX. E. BULL ANT         -00-00 3 4 REFUESDE LERAACE         0.00         1.490         0.0         1.490           NEX. BRILL ANT         -00-00 3 4 REFUESDE LERAACE         0.00         1.490         0.0         1.490           NEX. BRILL ANT         -00-00 3 4 REFUESDE LERAACE         0.0         1.490         1.490         1.490           NEX. BRILL ANT         -00-00 3 4 REFUESDE LERAACE         0.0         1.490         1.710         1.190           NEX. BRILL ANT         -00-00 3 4 REFUESDE LERAACE         0.0         1.490         1.710         1.190         1.190           NEX. BRILL ANT         -00-00 3 6 RUVERSIDE LERAACE         0.00         1.490         0.0         1.49				•••••					
T. 3. BUX 790       No. 1       0000.000 RES USE CODE 510       1.490 RES USE CODE 510         NEXTENTLE, OHIO 35660       1.490 RES USE CODE 510       1.490 RES USE CODE 510       1.490 RES USE CODE 510         NEXTENTLE, OHIO 45660       1.490 RES USE CODE 500       1.490 RES USE CODE 500       1.490 RES USE CODE 500         NEXTENTLE, OHIO 45660       1.490 RES USE CODE 500       1.490 RES USE CODE 500       1.490 RES USE CODE 500         NECTENTILE, OHIO 45660       1.490 RES USE CODE 500       1.490 RES USE CODE 500       1.490 RES USE CODE 500         NELLANI T. 1. BOX 641       NO. 1       0.000.00A RES USE CODE 500       3.30 RES USE CODE 500         RELEVO LIN-022-LIQUOUDO       0.000.00A RES USE CODE 500       JULANDO ANX AUUELT       JULANDO ANX AUUELT         RESISA, JAMES L	ROCTORVILLE, OHIO 45669	ND. 1 0000.00A	RES USE CODE 500						
NEEL-10         18-023-1000.000         14-20         19-70         19-70           HOLENEY ALLE 115ED BLOW         -00-00 35 RIVERSIDE TERRACE         -00-00 35 RIVERSIDE TERRACE         -00-00 35 RIVERSIDE TERRACE         -00-00 35 RIVERSIDE TERRACE           NOCTORVILLE 010 -000         -00-00 35 RIVERSIDE TERRACE         -00-00 35 RIVERSIDE TERRACE         -00-00 35 RIVERSIDE TERRACE         -00-00 35 RIVERSIDE TERRACE           NOCTORVILLE 010 -000         -00-00 35 RIVERSIDE TERRACE         -00-00 35 RIVERSIDE TERRACE         -00-00 35 RIVERSIDE TERRACE         -00-00 35 RIVERSIDE TERRACE           NOCTORVILLE, 010 -45649-000         -00-00 37 RIVERSIDE TERRACE         -00-00 37 RIVERSIDE TERRACE         -00-00 37 RIVERSIDE TERRACE         -00-00 37 RIVERSIDE TERRACE           NOCTORVILLE, 0HIO 45669-000         -00-00 37 RIVERSIDE TERRACE         -00-00 37 RIVERSIDE TERRACE         -00-00 37 RIVERSIDE TERRACE         -00-00 37 RIVERSIDE TERRACE           NOCTORVILLE, 0HIO 45669-000         -00-00 37 RIVERSIDE TERRACE         -00-00 37 RIVERSIDE TERRACE         -00-00 37 RIVERSIDE TERRACE         -00-00 37 RIVERSIDE TERRACE           NORTORVILLE, 0HIO 45669-000         -00-00 37 RIVERSIDE TERRACE         -00-00 37 RIVERSIDE TERRAC	T. 3, BOX 790	NO. 1			••••••	•••••			
NES, BAILLANT 1. 3, BAX 750 MCCL-10 10-023-1100.000 1.490 00 1.490 REFL-10 10-023-1100.000 REFL-10 118-023-1200.000 REFL-10 118-023-1300.000 REFL-10 118-023-1300.000 REFL-10 118-023-1300.000 REFL-10 118-023-1300.000 REFL-10 118-023-1400.000 REFL-10 118-023-1400.000	RCEL-ID 18-023-1000.000	HOMESITE V.	18,220 19,710 ALUE LISTED BELOW						
RACTORVILLE, ONIO       45669       0000.00A       RESUSE CODE 500         RREFLOI 18-023-1200.000       14493       00       1,490         RREFSON, JAMES L.       -00-00 36 RIVERSIDE TERRACE       Juanter Lu Ajs Estal       Juanter Lu Ajs Estal         NCCTORVILLE, ONIO 45669-000       330       00       330       Juanter Lu Ajs Estal       Juanter Lu Ajs Estal         RREFSON, JAMES L.       -00-00 37 RIVERSIDE TERRACE       Juanter Lu Ajs Estal       Juanter Lu Ajs Estal       Juanter Lu Ajs Estal         RREFSON, JAMES L.       -00-00 37 RIVERSIDE TERRACE       Juanter Lu Ajs Estal       Juanter Lu Ajs Estal       Juanter Lu Ajs Estal         RREFSON, JAMES L.       -00-00 37 RIVERSIDE TERRACE       Juanter Lu Ajs Estal       Juanter Lu Ajs Estal       Juanter Lu Ajs Estal         RREFSON, JAMES L.       -00-00 37 RIVERSIDE TERRACE       -Jamu       Juanter Lu Ajs Estal       Juanter Lu Ajs Estal         RACTOR VILLE, OHIO 45669-000       -000 Ja Alexes And Secone 500       -Jamu       Juanter Lu Ajs Estal       Juanter Lu Ajs Estal         RACTOR VILLE, OHIO 45669-000       -Jame Color Alexes And Secone 500       -Jamu       Tax Parters And Estal       Tax Parters And Estal       Juanter Lu Ajs Estal       Tax Parters And Estal       Juanter Lu Ajs Estal       Tax Parters And Estal       Juanter Lu Ajs Estal       Juanter Lu Ajs Estal       Juanter	NES, BRILLANT		RIVERSIDE TERRACE	••••••	••••••	••••••	••••••	•••••	•••••
IMPRETSON, JAMES L.       -00-00 37 RIVERSIDE TERRACE         OCCORDINULLE, ONTO 45669-000       0000.00A       RES USE CODE 500	ROCTORVILLE, OHIO 45669	A00.0000							
ARRETSON, JAMES L. PROCTORVILLE, OHIO 45669-000 TAX RATE SON, JAMES L. PROCTORVILLE, OHIO 45669-000 TAX RATE SON ARRETSON, JAMES L. PROCTORVILLE, OHIO 45669-000 TAX BES USE CODE 500 TAX RATE SON ARRETSON 04.0546 OTH RED FACTOR 04.0546 OTH RED FACTOR 04.0546 TAX DISTRICT LAWENCE LAWENCE TAX DISTRICT TAX RATE SON ARRETS	T. 1 BOX 641 PROCTORVILLE, OHIO 45669-000	NO. 1 0000.00A	RES USE CODE 500	Santor les s Deleres ann	yo Esta alilie	the wo		•••••	•••••
PROCTORVILLE, OHIO 45669-000       0000.00A       RES USE CODE 500      0amu-         TAX RATE       Output       O		-00-00 37			••••••	•••••			•••••
AR RED FACTOR 04.0546 OTH RED FACTOR 05.2538       LAWRENCE TAX DISTRICT       COUNTY REAL ESTATE TAXES AND SPECIAL ASSESSMENTS 18-RDME TWP-FAIRLAND S.D.       INTEREST RATE PAGE NO 2557       INTEREST RATE PAGE NO 2557         OWNER'S NAME MAILING ADDRESS       DESCRIPTION       TAXES CHARGED       DECEMBER TAXES       PENALTY       JUNE TAXES       OUNCENT       C.D. TAXES       MEMO         PARCEL-ID 18-023-1300.000       340       00       340       00       340       00       340       00			RES USE CODE 500	- Same -					
AR RED FACTOR 04.0546 OTH RED FACTOR 05.2538       LAWRENCE TAX DISTRICT       COUNTY REAL ESTATE TAXES AND SPECIAL ASSESSMENTS D1/20/89       INTEREST RATE PAGE NO 2557         OWNER'S NAME MAILING ADDRESS       DESCRIPTION       TAXES CHARGED       DECEMBER TAXES       PENALTY       UNE       PENALTY       TOTAL DELINOUENT       C.O. TAXES       MEMO         PARCEL-ID 18-023-1300.000       340       00       340       00       340       00       340       00       0									
AR RED FACTOR 04.0546 OTH RED FACTOR 05.2538       LAWRENCE TAX DISTRICT       COUNTY REAL ESTATE TAXES AND SPECIAL ASSESSMENTS D1/20/89       INTEREST RATE PAGE NO 2557         OWNER'S NAME MAILING ADDRESS       DESCRIPTION       TAXES CHARGED       DECEMBER TAXES       PENALTY       JUNE TAXES       OTAL       C.D. DECEMBER       NEMO         PARCEL- ID 18-023-1300.000       340       00       340       00       340       00       340       00       0	•			•	1			1	e
MAILING ADDRESS         LAND         IMPROVEMENTS         TOTAL VALUE         TAXES         PENALIT         DELINQUENT         DATE         MENO           PARCEL-ID 18-023-1300.000         340         00         340         00         340         0         340         0         340         0         1 <td>A/R RED FACTOR 04.0546</td> <td></td> <td>COUNTY RE</td> <td>AL ESTATE TAXES AND S</td> <td></td> <td></td> <td></td> <td>INTEREST RATE</td> <td></td>	A/R RED FACTOR 04.0546		COUNTY RE	AL ESTATE TAXES AND S				INTEREST RATE	
340         00         340           BAKER, ALBERT AND DOROTHY         -00-00 38 RIVERSIDE TERRACE           063         NO. 1           RT. 1 BOX 642         0000.00A           PROCTORVILLE, OHIO 45669         1,570           PARCEL-ID 18-023-1400.000         1,570           BAKER, ALBERT AND DOROTHY         -00-00 39 RIVERSIDE TERRACE           063         NO. 1           0000.00A         RES USE CODE 599	OWNER'S NAME MAILING ADDRESS	LAND		TAXES CHARGED	DECEMBER TAXES	PENALTY	JUNE TAXES PENA	TOTAL DELINQUENT	C.D. MEMO
063       NO. 1         RT. 1 BOX 642       0000.00A       RES USE CODE 500         PROCTORVILLE, OHIO 45669       1,570       00 1,570         PARCEL-ID 18-023-1400.000       1,570       00 1,570         BAKER, ALBERT AND DUROTHY       -00-00 39 RIVERSIDE TERRACE       000         063       NO. 1       0000.00A       RES USE CODE 599	PARCEL-ID 18-023-1300.000	340	00 340						
PROCTORVILLE, DHID       45669         PARCEL-ID       18-023-1400.000         I,570       00         BAKER, ALBERT AND DOROTHY       -00-00 39 RIVERSIDE TERRACE         063       NO. 1         0700.000       RES USE CODE 599	063	NO. 1				••••			•••••
063 RT. 1 B0X 642 0000.00A RES USE CODE 599	PROCTORVILLE, OHIO 45669								
	063 RT. 1 BOX 642	NO. 1						The second	

ARCEL ID TO DES ISOCIOCO				
NUCCON HOHARD D & ERIEDA F.	-00-00 40 RIVERSIDE TERRACE			
AREA LITTLE 7 MILE RD.	NO. 1			
HUNTINGTON, W. VA.	0000.00A RES USE CODE 500			
ARCEL-ID 18-023-1600.000				
	00 00 00			
6-23-88 TRNSF TC 18-023-160	0.000 LAWSON, FRIEDA E.			
	DO DO 40 RIVERSIDE TERRACE			
AWSON, FRIEDA E.	-00-00 40 KIVENSIDE TENNACE			
6354 LITTLE 7 MILE RD.	NO. 1 0000.00A RES USE CODE 500	THE REAL PROPERTY AND ADDRESS OF THE PARTY		
	0000.00A RES OSE CODE SOC			
ARCEL-ID 18-023-1600.000	1,450 00 1,450			
	0.000 LAWSON, HOWARD D. & FRIED	A REAL PROPERTY AND A REAL		
	-00-00 AL RIVERSIDE TERRACE	•••••••••••••••••••••••••••••••••••••••		
AWSON. HOWARD D. & FRIEDA E.	-00-00 41 817285102 1218101			
6354 LITTLE 7 MILE RD.	NO. 1 DEC UCE CODE EOO			
HUNTINGTON. W. VA.	ND. 1 0000.00A RES USE CODE 500			
ARCEL-ID 18-023-1700.000	00 00 00			
10 000 17				
6-23-88 TRNSF TO 18-023-17	Contraction and a second and a second a			
	-00-00 41 RIVERSIDE TERRACE	•••••••••••••••••••••••••••••••••••••••		
AWSON, FRIEDA E.	-00-00 41 RIVERSIDE TERRACE			
6354 LITTLE 7 MILE RD.	NO 1			
HUNTINGTON, W. VA.	0000.00A RES USE CODE 500			
ARCEL-ID 18-023-1700.000				
	1,570 00 1,570			
	A ANS IN HOWARD D. & FRIED			
16-23-88 TRNSF FROM 18-023-17	00.000 LAWSON, HOWARD D. & FRIED			
DON T C DETTY DOSE	-00-00 42 RIVERSIDE TERRACE			
ACRI, DON T & BEITY ROSE 3242 CHASE STREET	100 1			
HTGN, WV 25704	0000.00A RES USE CODE 500			
PARCEL-ID 18-023-1800.000				
ANOLE TO TO THE FILL	1,570 00 1,570		11	
	A AND WACRE INCEPH A.	A REAL PROPERTY OF THE REAL PR		
07-19-88 TRNSF FROM 18-023-18	UU. 000 MACKI, JUSERI A.			
	-00-00 42 RIVERSIDE TERRACE			
MACRI, JOSEPH A.				
	A REAL PROPERTY OF THE REAL PR			
	A Company of the second s			

TAX RATE 37:10 A/R RED FACTOR 04.0546 OTH RED FACTOR 05.2538	GENERAL TAX LIST AND DUPLICATE OF REAL AND PUBLIC UTILITY PROPERTY TAX DISTRICT 18-ROME TWP-FAIRLAND S.D.
OWNER'S NAME MAILING ADDRESS	DESCRIPTION TAXES CHARGED DECEMBER PENALTY JUNE TOTAL VALUE
	TAXES PENALTY TAXES PENALTY DELINQUENT DATE MEMO
P.C. BOX 296 CHESAPEAKE, OHIO	NO. 1 0000.00A RES USE CODE 500
PARCEL-ID 18-023-1800.000	
	DO.000 MACRI, DON T & BETTY ROSE
MACRI, JOSEPH A.	-00-00 43 RIVERSIDE TERRACE
P.O. BOX 296 CHESAPEAKE, OHIO	NU. I
PARCEL-ID 18-024-0100.000	
07-26-88 TRNSF TO 18-024-010	00 00 00 00.000 MACRI, DON T & BETTY ROSE
MACRI, DON T & BETTY ROSE	
3242 CHASE STREET HTGN, WV 25704	-00-00 43 RIVERSIDE TERRACE
PARCEL-ID 18-024-0100.000	0000.00A RES USE CODE 500
07 34 00 TRUES EDON 10 004 010	1,610 00 1,610
07-26-88 TRNSF FROM 18-024-010	
DIEHL, VINCENT N. & CHRISTA S.	00-00 44 RIVERSIDE TERRACE
HUNTINGTEN, W. VA.	NO. 1 0000.00A RES USE CODE 500
PARCEL-ID 18-024-0200.000	2,140 00 2,140
DIEHL, VINCENT N. & CHRISTA S. 1433 GROVE ST.	- 00-00 45 RIVERSIDE TERRACE
HUNTINGTON, W. VA.	NO. 1 0000.00A RES USE CODE 500
PARCEL-ID 18-024-0300.000	2,140 00 2,140
DIEHL, VINCENT N. & CHRISTA S. 1433 GROVE ST.	NO. 1
HUNTINGTON, W. VA. PARCEL-ID 18-024-0400.000	0000.00A RES USE CODE 500
	2,140 00 2,140
DIEHL, VINCENT N. & CHRISTA S	-00-00 47 RIVERSIDE TERRACE
1433 GROVE ST. HUNTINGTON, W. VA.	ND. 1 0000.00A RESUSE CODE 500
PARCEL-ID 18-024-0500.000	
	2,140 00 2,140
BENTLEY, JAMES C.	-00-00 48 RIVERSIDE TERRACE
RT. 1 PROCTORVILLE, OHIO 45669	NO. 1 0000.00A RES USE CODE 500
PARCEL-ID 18-024-0600.000	1,890 20,950 22,840
BENTLEY, JAMES C. RT. 1	-00-00 49 RIVERSIDE TERRACE NO. 1
PROCTORVILLE, OHIO 45669	0000.00A RES USE CODE 500
C	•
	LAWR ENCE       GENERAL TAX LIST AND DUPLICATOF REAL AND PUBLIC UTILITY PROPERTY       TAX YEAR       1988         LAWR ENCE       COUNTY REAL ESTATE TAXES AND SPECIAL ASSESSMENTS       01/20/89       INTEREST RATE         TAX DISTRICT       18-ROME TWP-FAIRLAND S.D.       DECEMBER       01/20/89       PAGE NO       2559
OWNER'S NAME MAILING ADDRESS	DESCRIPTION         TOTAL         TOTAL         C.D.         MEMO           LAND         IMPROVEMENTS         TOTAL VALUE         TAXES         PENALTY         TAXES         PENALTY         TOTAL         C.D.         MEMO
PARCEL-ID 18-024-0700.000	1,890 00 1,890
MACRI, JOSEPH A. P.C. BOX 296	-00-00 50 RIVERSIDE TERRACE NO. 1
CHESAPEAKE, OHIO PARCEL-ID 18-024-0800.000	0000.00A RES USE CODE 500
- HOLE 10 10 024 0000000	2,140 00 2,140
	-00-00 51 RIVERSIDE TERRACE
MACRI, JOSEPH A. P.O. BOX 296	NO. 1 0000.00A RES USE CODE 500
CHESAPEAKE, OHIO PARCEL-ID 18-024-0900.000	
	2,140 00 2,140

CHESAFEARE ONLO					
ARCEL-ID 18-024-0900.000	2,140 00	2,140			
		A CONTRACTOR OF THE OWNER			
ACKLEY, JOHN D. & MARY	-00-00 1 RIVERSIDE TER	RACE			
P.C. BOX 76	ND. 2 0000.00A RES USE C	ODE 500		And the state of the state of the state of the	
PROCTORVILLE, OHIO 45669					
ARCEL-ID 18-024-1100.000	1,130 00	1,130			
			and the second		
ACKLEY, JOHN D. & MARY	-00-00 2 RIVERSIDE TER	RACE			
P.O. BOX 76	NO. 2	ODE 500			
PROCTORVILLE, OHIO 45669	0000.00A RES USE C	UDE SUO			
ARCEL-ID 18-024-1200.000	1,130 00	1.130			
	1,150 00			and the second	
			•••••••••••••••••••••••••••••••		
ACKLEY, JOHN D. & MARY	-00-00 3 RIVERSIDE TER	RRACE			
P. O. BOX 76	NO. 2	005 E00			
PROCTORVILLE, OHIO 45669	0000.00A RES USE C	UDE 500			
ARCEL-ID 18-024-1300.000	1,130 00	1.130	The second s		
	1,130 00				
ACKLEY, JOHN D. & MARY	-00-00 4 RIVERSIDE TER	RACE			
P. D. BOX 76	NO 2				
PROCTORVILLE, OHIO 45669	0000.00A RES USE (	UDE SUO			
ARCEL-ID 18-024-1400.000	1,130 00	1.130			
	1,150 00	COMPANY OF THE OWNER			
ACKLEY, JOHN D. & MARY	-00-00 5 RIVERSIDE TER	RACE			
D C BOX 76	NO. 2	005 500			
PROCIORVILLE, OHIO 45669	0000.00A RES USE				
ARCEL-ID 18-024-1500.000	1,130 00	1,130			
ARBOUR, EARL E.	-00-00 6 RIVERSIDE TEN	RRACE			
D C BOX 645	NO 2				
DROCTORVILLE. OHIO 45669	0000.00A RES USE				
PARCEL-ID 18-024-1600.000	890 00	890			
HARBOUR, EARL E.	-00-00 7 RIVERSIDE IE	RRACE			
P.O. BOX 645	NO. 2				
		And the second se			
					111

OWNERPARA			ESTATE TAXES AND		01/2	0/89 INTEREST RATE PAGE NO	2560
OWNER'S NAME MAILING ADDRESS		SCRIPTION VEMENTS TOTAL VALUE	TAXES CHARGED	DECEMBER TAXES	PENALTY JUNE TAXES	PENALTY TOTAL DELINQUENT	CD
PROCTORVILLE, OHIO 45669 ARCEL-ID 18-024-1700.000		RES USE CODE 530					
ARBOUR, EARL E.		RSIDE TERRACE					
P.O. BOX 645 PROCTORVILLE, OHIO 45669 ARCEL-ID 18-024-1800.000	NO. 2	RES USE CODE 500					
	1,130	00 1,130					
PO BOX 645 PROCTORVILLE, OHIO 45669	9 RIVERSIDE TEP PT 33.33' X 112	RACE #2 LESS N 2.5' RES USE CODE 530			•••••	•••••••	•••••
ARCEL-ID 18-025-0100.000	1,130 2	26,900 28,030					
	9 RIVERSIDE TER 3.33' X 112.5'	RACE #2 N PT. 3	••••••	••••••••••••••••••	•••••	••••••••	•••••
PROCTORVILLE, OHIO 45669 ARCEL-ID 18-025-0100.001	190	COM USE CODE 400					
UALITY SCHOOL PICTURES, INC.		VERSIDE TERRACE					
ART. 1 PROCTORVILLE, OHIO 45669 ARCEL-ID 18-025-0200.000	NO. 2	RES USE CODE 500					
	1,130	00 1,130					
AYES, GLEN ETAL TRUSTEES OF V LLIAM HAYES TRUST.	-00-00 15 RIV	VERSIDE TERRACE	••••••	•••••••	••••••	••••••••	••••••
SCOTTOWN, OHIO 45678 ARCEL-ID 18-025-0300.000	0000.00A 890	RES USE CODE 500 00 890					
CKINS, MARK E.		VERSIDE TERRACE					
P. O. BOX 373 HUNTINGTON, W VA 25708 ARCEL-ID 18-025-0400.000	NO. 2	RES USE CODE 500					
	890	00 890		B B B B B B B B B B B B B B B B B B B			
DKINS, MARK E. P. C. BOX 373	-00-00 12 RIV NO. 2	VERSIDE TERRACE	•••••••			•••••••	•••••
HUNTINGTON, W VA 25708 ARCEL-ID 18-025-0500.000	0000.00A 890	RES USE CODE 500 00 890					
AYES, GLEN TEAL TRUSTEES OF N	-00-00 13 RI	VERSIDE TERRACE					
LLIAM HAYES TRUST. SCOTTOWN, CHIO 45678 ARCEL-ID 18-025-0600.000	NO. 2 0000.00A	RES USE CODE 500		S AND AND			
	890	00 890					
AYES, GLEN ETAL TRUSTEES OF I							
		No. Contemport					
•							e
6		•				••••••	
TAX RATE 3 A/R RED FACTOR 04.0546 OTH RED FACTOR 05.2538	LAWRENCE TAX DISTRICT 18	GENERAL TAX LIST AN COUNTY REA ROME TWP-FAIRLAND S	L ESTATE TAXES AND		SMENTS	TAX YEAR INTEREST RATE 0/89 PAGE NO	
OWNER'S NAME MAILING ADDRESS	and the second se	SCRIPTION DVEMENTS TOTAL VALUE	TAXES CHARGED	DECEMBER	PENALTY JUNE TAXES	PENALTY TOTAL DELINQUENT	C.D. MEMO
ILLIAM HAYES TRUST.	NO. 2	ALC: 1105 0005 500		-		-	
SCOTTOWN, OHIO 45678 PARCEL-ID 18-025-0700.000	0000.00A 890	RES USE CODE 500 00 890					
HAYES, GLEN ETAL TRUSTEES OF	-00-00 16 RI	VERSIDE TERRACE				•••••••	
ILLIAM HAYES TRUST. SCOTTOWN, CHIO 45678 PARCEL-ID 18-025-0800.000	NO. 2 0000.00A	RES USE CODE 500					
	890	00 890					
HAYES, GLEN ETAL TRUSTEES OF							

BACKLEY, J. D.	-00-00 18 RIVER	RSIDE TERRAC		••••••	•••••			
STATE RT. 7 PROCTORVILLE, OHIO	ND. 2 0000.00A RE							
ARCEL-ID 18-025-1000.000	890		890					
	-00-00 19 RIVER	SIDE TERRA		•••••	•••••	•••••	•••••	
ACKLEY, J. D. STATE RT. 7 PROCTORVILLE, OHIO 45669	ND. 2 0000.00A RE							
PARCEL-ID 18-025-1100.000	890							
							•••••	
HAYES, GLEN ETAL TRUSTEES OF W	-00-00 20 RIVER	RSIDE TERRAC	CE					
SCOTTOWN, OHIO 45678 PARCEL-ID 18-025-1200.000	0000.00A RE		890					
							•••••	
TURNER, BARBARA JILL	-00-00 21 RIVER	RSIDE TERRAC	CE					
RT. 4 BOX 416 PROCTORVILLE, OHIO 45669 PARCEL-ID 18-025-1300.000	0000.00A RE		and the second sec					
	1,370 19,							
		RSIDE TERRAC	CE					
RT. 4 BOX 416 PROCIERVILLE, OHIO 45669	NO. 2 LESS 1739 3 0000.00A RE	ES USE CODE	500					
PARCEL-ID 18-025-1400.000	1,050		Cold State State State					
JUDD, DAVID W. & WENDY C.								
RT. 1 BOX 640D PROCTORVILLE, OH. 45669-000	NO 2 1739 SQ FT 0 0000.00A RE	ES USE CODE	500					
PARCEL-ID 18-025-1401.000	240	00	240					
			A REAL PROPERTY			ATTACK PARA		

	TAX RATE 37:10						
3	A/R RED FACTOR 04.0546	LAWRENCE	GENERAL TAX LIST A	ND DUPLICATE OF REAL AND PUBLIC UT AL ESTATE TAXES AND SPECIAL ASSESS	ILITY PROPERTY	TAX YEAR	.988
	OWNER'S NAME	TAX DISTRICT	18-ROME TWP-FAIRLAND	S.D.	01/20/	89 INTEREST RATE PAGE NO	562
	MAILING ADDRESS	LAND	IMPROVEMENTS TOTAL VALUE	TAXES CHARGED DECEMBER TAXES	PENALTY JUNE TAXES	PENALTY TOTAL DELINQUENT	C.D. DATE MEMO
	JUDD, DAVID W. & WENDY C.	-00-00 23	RIVERSIDE TERRACE			DELINGOENT	DATE MEMO
	RT. 1 BOX 640D PROCTORVILLE, OHIO 45669-000	NO.2 LESS	1730 CO ET /DAL 75		THE REAL PROPERTY		
	PARCEL-ID 18-025-1500.000	and the second sec					
		1 V 20 273					
	THOMAS, EUNICE C/O BARBARA TURNER	-00-00 23	RIVERSIDE TERR SQ FT ONLY	•••••••••••••••••••••••••••••••••••••••	••••••		
		0000.00A	RES USE CODE 500		1. 1. 1. 1. 1. 1. 1. 1. 1. 1. 1. 1. 1. 1		
	PARCEL-ID 18-025-1501.000	240	00 240				
	JUDD, DAVID W. & WENDY C.	-00-00 24	RIVERSIDE TERRACE				
	RT. 1 BOX 640D PROCTORVILLE, OHIO 45669-000	NO. 2					
	PARCEL-ID 18-025-1600.000	Calendar Sales	25,270 26,680				
		HOMESITE V	ALUE LISTED BELOW 25,270 26,680				
	JUDD, DAVID W. & WENDY C.		RIVERSIDE TERRACE				
	RT. 1 BOX 640D PROCTORVILLE, OHIO 45669-000	NO. 2 LESS	1729 SO ET / BAL 75				
	PARCEL-ID 18-025-1700.000	1,410					
	UNDERWOOD, HOWARD E. P.O. BOX 963	-00-00 25 NO 2 1739	RIVERSIDE TERR SQ FT ONLY	•••••••••••••••••••••••••••••••••••••••		•••••	
	HUNTNGTCN W.VA 25713 PARCEL-ID 18-025-1701.000	0000.00A	RES USE CODE 500				
		240	00 240				
	UNDERWOOD, HOWARD E.		RIVERSIDE TERRACE				
	P.O. BOX 963	NO. 2 LESS	1739 SQ FT (BAL 75 RES USE CODE 510			1. 1. 1. 1	
	PARCEL-ID 18-025-1800.000	1,410					
		HOMESITE V	ALUE LISTED BELOW 17,920 19,330		1.1		
	JUDD, DAVID W. & WENDY C.						
	RT. 1 BOX 640D PROCTORVILLE, OH. 45669-000	NO 2 1739	SQ FT ONLY				
	PARCEL-ID 18-025-1801.000	240					
		240	00 240				
	UNDERWCOD, HOWARD E.		RIVERSIDE TERRACE		•••••	••••••	
	P.O. BOX 963 HUNTINGTON W.VA 25713 PARCEL-ID 18-026-0100.000	NO. 2 0000.00A	RES USE CODE 500				
	PARCEL-10 18-026-0100.000	1,410	00 1,410				
	SEXION, E. DEAN AND BETTY J. RT 4 BOX 500	ND. 2	RIVERSIDE TERRACE	RichARD A. Elliott + TA	MARA E. Ros	5	
	PROCTORVILLE, OHO 45669 58,900.00 2 PARCELS	0000.00A	RES USE CODE 510			and the second	
	he see in the second second						
							e
	4						-
	TAX RATE 3			ND DUPLICA OF REAL AND PUBLIC UT		TAX YEAR	988
3	A/R RED FACTOR 04.0546 OTH RED FACTOR 05.2538	LAWRENCE TAX DISTRICT		AL ESTATE TAXES AND SPECIAL ASSESS S.D.	SMENTS 01/20/	89 PAGE NO 2	563
	OWNER'S NAME	ME CHICK	DESCRIPTION	TAXES CHARGED DECEMBER	PENALTY JUNE	PENALTY TOTAL DELINQUENT	C.D. MEMO
1	MAILING ADDRESS	LAND	IMPROVEMENTS TOTAL VALUE	TAXES CHARGED TAXES	TAXES	DELINGUENT	
•	PARCEL-ID 18-026-0200.000	1,410	22,510 23,920			1. 1. 1. 1. 1. 1. 1. 1. 1. 1. 1. 1. 1. 1	
	SEXTON, E. DEAN AND BETTY J. RT 4 BOX 500	NO. 2	P RIVERSIDE TERRACE			Color Press Press	
•	PROCTORVILLE, OHIO 45669 58,900 2 PARCELS	0000.00A	RES USE CODE 500	RICHARD A KEILIOH + TAMAR	H E. Ross -	-	
	PARCEL-ID 18-026-0300.000	Section Section	00 1,410				
	HAGE, CATHLEEN	-00-00 3	RIVERSIDE TERRACE	•••••••••••••••••••••••••••••••••••••••			
•	2007 WILTSHIRE BLVD. HUNTINGTON, W. VA. 25701-00	ND. 2 0 0000.00A	RES USE CODE 500				
	PARCEL-ID 18-026-0400.000	1,890			*****		
1	the second se						

LLINS, GUS AND SHEILA	-00-00 31 8	IVERSIDE TERRA	CE	
1560 N.E. 12TH. TERRACED3	NO. 2			
JENSEN BEACH, FL. 34957	0000.00A	RES USE CODE	500	
ARCEL- ID 18-026-0500.000			and the second second	
ANCEL- ID 10-020-0500.000	1.890	00	1,890	
				· · · · · · · · · · · · · · · · · · ·
CLLINS, GUS E. & SHEILA K.	-00-00 32 F	IVERSIDE TERRA	CE	
P.G. BOX 76	ND . 2		1.1	
PROCTORVILLE, OHIO 45669	0000.00A	RES USE CODE	500	
10CCI ID 19-026-0600 000			100000	
	1,890	00	1,890	
			2.2.19	
CULTUS CUS E & SHETLA K.	-00-00 33 RIV	ERSIDE TERRACE	NU	
027	5 LE22 5104	SQUARE FEEL		
C/O BUCKEYE SAVINGS & LOAN CO		RES USE CODE	500	
3198 BELMONT ST.	010	00	940	
	940	00	,40	
BELLAIRE, OHIO 43906				
ARCEL-ID 18-026-0700.000				
HORTRIDGE, TIMOTHY A. & JANE	33 RIVERSIDE	TERRACE NO. 2	276	WP.
HORTRIDGE, TIMUTHY A. & JANE	9 SO FT.		-	
THE RELEASE NORTAGE CO.		RES USE CODE	500	William L. + Peggy Y: Karshner
C/D RELIABLE MORTAGE CO.				
1014 KANAWHA BLVD EAST CHARLESTON W. VA. 25301	940	00	940	
ARCEL-ID 18-026-0700.001				
ARCEL-ID 18-028-0108-001				
HORTRIDGE, TIMOTHY A AND JANE	-00-00 34 F	IVERSIDE TERRA	CE	
A	NO. 2		500	
A 027	A00.0000	RES USE CODE	500	
CAO BUCKEYE SAVINGS & LOAN CO		00	2.380	- Same -
	2,380	00	2,500	
P 0 BOX 280				
BELLATRE, OHIO 43906				
ARCEL-ID 18-026-0800.000				
	-00-00 35	IVERSIDE TERRA	CE	
HORTRIDGE, TIMOTHY A AND JANE	NO. 2	TTENDIDE TENN	A Designation	
A	0000-004	RES USE CODE	510	
027 CAVINES & LOAN CO	summer a base to be wanted or a provide the			
C/O BUCKEYE SAVINGS & LOAN CO 3198 BELMONT ST. P. O. BOX 280 BELLAIRE, OHIO 43906	2.380	24,470 2	6,850	
3198 BELMUNI SI.	HOMESITE VAL	UE LISTED BELO	W	- Same !!!
P. U. BUX 280 43906	2,380	24,470 2	6,850	
BELLAIRE, UNIO 45,00				
	CONTRACTOR OF THE			
	1. 19.14 1. 19			

TAX RATE 37:10 A/R RED FACTOR 04.0546 OTH RED FACTOR 05.2538	GENERAL TAX LIST AN LAWRENCE TAX DISTRICT 18-ROME TWP-FAIRLAND S	ID DUPLICATE OF REAL AN L ESTATE TAXES AND SPE	ID PUBLIC UTILITY PROPERTY	INTEREST RATE	•
OWNER'S NAME MAILING ADDRESS	DESCRIPTION LAND IMPROVEMENTS TOTAL VALUE	TAXES CHARGED	DECEMBER TAXES PENALTY JUNE TAXES	TOTAL DECIDENT	мемо
PARCEL-ID 18-026-0900.000					
HEINER, EARL WESLEY, III, ETAL	-00-00 36 RIVERSION TERRIES				The Real Property lies in the Party of the P
P.U. BUX 9241	NO. 2			••••••••••••••••••••••••	
HUNTINGTON, W. VA. 25704 \$7,800 SALE ON 6/26/86	0000.00A RES USE CODE 500		Contra Contra Colorado		
PARCEL-ID 18-026-1000.000	1,890 00 1,890				and the second
					Contraction of the
EDDY, CHARLES E. & MARTHA C. P.O. BOX 9247	-00-00 37 RIVERSIDE TERRACE			••••••••••••••••••	States of the second second
HUNTINGTON, W. VA. 25704 PARCEL-ID 18-026-1100.000	0000.00A RES USE CODE 500				
	1,890 00 1,890		The second		
EDDY, CHARLES E. & MARTHA C. P.C. BOX 9247	-00-00 38 RIVERSIDE TERRACE		•••••••••••••••••••••••••••••••••••••••	•••••••••••••••••••••	
HUNTINGTON, W. VA. 25704	0000.00A RES USE CODE 500				
PARCEL-ID 18-026-1200.000	1,890 00 1,890				
		a classic plasma (it)			
BACKLEY, J. D. & MARY L.	-00-00 39 RIVERSIDE TERRACE		•••••••••••••••••••••••••••••••••••••••	••••••••	
PROCTORVILLE, OHIO 45669 PARCEL-ID 18-026-1300.000	NO. 2 0000.00A RES USE CODE 510				
	HOMESITE VALUE LISTED BELOW				
	2,220 15,360 17,580				
DAVIS, THOMAS EUGENE & SHERRY 10 STRATFORD WAY	-00-00 1 DAVIS SUBDIVISION			•••••••••	
HUNTINGTON, W.VA. 25705	0000.00A RES USE CODE 510				
PARCEL-ID 18-026-1500.000	2,380 12,270 14,650 HOMESITE VALUE LISTED BELOW				
	2,380 12,270 14,650	A REAL PROPERTY.			
RIFFE, LOU & WANDA	-00-00 2 DAVIS SUBDIVISION	•••••••••••••••••••••••••••••••••••••••	•••••••••••••••••••••••••••••••••••••••	•••••••••••••••••••••••	
RT. 4, BCX 330 PROCTORVILLE, OHIO 45669	0000.00A RES USE CODE 500				
PARCEL-ID 18-026-1600.000	2,380 00 2,380				
09-19-88 36.64					
RIFFE, LOU & WANDA					and the second
RT 4 BOX 330	UNION ROME SUB SEWER ASSESSMEN				
PROCTORVILLE, OHIO 45669 PARCEL-ID 18-026-1600.222	RES USE CODE 500				
	00 00 00				
DAVIS, EVERETT & DOROTHY L. RT 4 BOX 331	-00-00 3 DAVIS SUBDIVISION 0000.00A RESUSE CODE 510		Contra Institution		
PROCTORVILLE, OHIO 45669					
PARCEL-ID 18-026-1700.000	2,380 15,370 17,750 HOMESITE VALUE LISTED BELOW				
	2,380 15,370 17,750				
DAVIS, EVERETT & DOROTHY	-00-00 4 DAVIS SUBDIVISION				
RT 4 BOX 331 PROCTORVILLE, OHIO 45669	0000.00A RES USE CODE 500	1			
					1910 11 11 11
		-			
		-			
		·····			
-					
A/R RED FACTOR 04.0546		ND DUPLICA OF REAL AN	ND PUBLIC UTILITY PROPERTY	TAX YEAR 1988	
	TAX DISTRICT 18-ROME TWP-FAIRLAND S		01/	20/89 PAGE NO 2565	and a state of the
OWNER'S NAME	DESCRIPTION	TAXES CHARGED	DECEMBER PENALTY JUNE	PENALTY TOTAL C.D. DELINQUENT DATE	мемо
MAILING ADDRESS	LAND IMPROVEMENTS TOTAL VALUE		TAXES PENALTY TAXES	PENALTY DELINQUENT DATE	A CONTRACTOR OF THE
-	2 290 00 2 200				4
PARCEL-ID 18-026-1800.000	2,380 00 2,380				
HALL, JERRY D. & KAREN G.	-00-00 5 DAVIS SUBDIVISION	•••••••••••••••••••••••••••••••••••••••	••••••	••••	
RT. 4, BOX 81	0000.00A RES USE CODE 599				6
PROCTORVILLE, OH. 45669-00 PARCEL-ID 18-027-0100.000	00 00 00				
DAVIS, EVERETT & DOROTHY	-00-00 5 DAVIS SUBDIVISION				6
RT. 4 BOX 331 PROCTORVILLE, DH. 45669-00	0000.00A RES USE CODE 599				
PARCEL-ID 18-027-0100.000	2,380 1,050 3,430				-
		to be the second se			

	0.000 HALL, JERRY D. & KARE		
ARTIN, FOBERT C. & JANICE F. RT. 4 BOX 334 PROCTORVILLE, OHIC 45669-000 ARCEL-ID 18-027-0200.000	-00-00 6 DAVIS SUBDIVISION 0000.00A RESUSE CODE 0 2,380 00 2,2	500	
UCAS, LARRY E. RT 4 BOX 335 PROCTORVILLE, OHIO 45669	-00-00 7 DAVIS SUBDIVISION 0000.00A RES USE CODE 2,380 00 2,3	500	
ARCEL-1D 18-027-0300.000			
EMETH, BARBARA LIFE EST. & H DERSON, GEORGIA, REM. RT. 4 ROX 336	-00-00 8 DAVIS SUBDIVISION 0000.00A RES USE CODE	500	
PROCTORVILLE, OHIO 45669 ARCEL-ID 18-027-0400.000	HOMESITE VALUE LISTED BELOW 1,660 00 1,6	660 660	
UCAS, FLOYD H. RT. 4 BCX 336A1	-00-00 9 DAVIS SUBDIVISION 0000.00A RES USE CODE		
PROCTCRVILLE, OHIO ARCEL-ID 18-027-0500.000	21500	380	
ARDEN, DENNIS RAY & CAROLYN RT. 4 BOX 336A2	-00-00 10 DAVIS SUBDIVISION 0000.00A RES USE CODE		
PROCTORVILLE, OHIO 45689-00 ARCEL-ID 18-027-0600.000	2,380 00 00	380	
UNT, JOHN S. & MAY EVELYN	-00-00 1 GILLETTE SUBDIV. 0000.00A RES USE CODE		
PROCTORVILLE, OHIO 45669 ARCEL-ID 18-027-0800.000	3,060 18,260 21, HOMESITE VALUE LISTED BELOW 3,060 18,260 21,	320	
UNT, JOHN S. & MAY EVELYN HIGHLAND DR. RT. 1 BOX PROCTORVILLE, OHIO 45669	-00-00 2 GILLETTE SUBDIV. 0000.00A RES USE CODE	500	
PROCTORVILLE, UHIU 49889 PARCEL-ID 18-027-0900.000	1,370 00 1,	370	
	COLUMN TRANSFER		





TAX RATE 37.0	
A/R RED FACTOR	04.0546
OTH RED FACTOR	05.2538

..

## GENERAL TAX LIST AND DUPLICATE OF REAL AND PUBLIC UTILITY PROPERTY COUNTY REAL ESTATE TAXES AND SPECIAL ASSESSMENTS 18-ROME TWP-FAIRLAND S.D. 01/2

OWNER'S NAME MAILING ADDRESS		8-ROME TWP-FAIRLA DESCRIPTION PROVEMENTS TOTAL VAL	TAYER CHARGE	D DECEMBER TAXES	PENALTY	O1/20/8		ST RATE PAGE NO 25	C.D.	
						TARES	DE		DATE	МЕМО
UNT, JOHN S. & MAY EVELYN HIGHLAND DR. RT. 1 BOX PROCTORVILLE, OHIO 45669	-00-00 3 GI 0000.00A	RES USE CODE 5	00		•••••••	••••••		••••••	••••	
ARCEL-ID 18-027-1000.000	1,370	00 1,3					-			
DTTINGHAM, KEITH & SHIRLEY RT. 1	-00-00 4 GI	LLETTE SUBDIV. RES USE CODE		•••••	•••••••		•••••	••••••	• • • •	
PROCTORVILLE, OHIG 45669-000 ARCEL-ID 18-027-1100.000	0 1,370	17,760 19,1								
	1,370	UE LISTED BELOW 17,760 19,1								
OTTINGHAM, KEITH & SHIRLEY RT. 1 PROCTORVILLE, OHIO 45669-000	-00-00 5 GI	RES USE CODE				•••••••	•••••	••••••	••••	
ARCEL-ID 18-027-1200.000	0 1,370	00 1,3	70					2		
AME, ROBERT E. & JOYCE W. RT. 1 BOX 614	-00-00 6 GI 0000.00A	LLETTE SUBDIV.			••••••					
PROCTORVILLE, OHIC ARCEL-ID 18-027-1300.000	1,370	RES USE CODE 5								
AME, ROBERT E. & JOYCE W.	-00-00 7 64	LLETTE SUBDIV.								
RT. 1 BOX 614 PROCTORVILLE, OHIO	0000.00A	RES USE CODE 5	500							
ARCEL-ID 18-027-1400.000	1,370	00 1,3	570							
AME, ROBERT E. & JOYCE W. RT. 1 BOX 614	-00-00 8 GI 0000.00A	RES USE CODE	510			••••••	•••••	••••••	• • • •	
PROCTORVILLE, OHIO ARCEL-ID 18-027-1500.000	1,370 HOMESITE VAL	22,280 23,6 UE LISTED BELOW	50							
	1,370	22,280 23,6								
AME, ROBERT E. & JOYCE W. RT. 1 BCX 614 PROCTORVILLE, OHIC		RES USE CODE	500							
ARCEL-ID 18-027-1600.000	1,370	00 1,3	370							
UCKLEY, JOHN E. & WINONA 013		ILLETTE SUBDIV. RES USE CODE	510				•••••		•••••	
C/O CITYFED MORTGAGE COMPANY	1,370	15,720 17,0								
30 WARDER STREET SPRINGFIELD, OHIO 45501 ARCEL-ID 18-027-1700.000	HOMESITE VAL 1,370	UE LISTED BELOW 15,720 17,0	090							
JCKLEY, JOHN E. & WINONA	-00-00 11 0	SILLETTE SUBDIV.		•••••	•••••••				••••	
013 C/O CITYFED MORTGAGE COMPANY ATTM TAX DEPARTMENT	0000.00A 1,370	RES USE CODE								
BO WARDER STREET SPRINGFIELD, OHIO 45501										
ARCEL-ID 18-027-1800.000 EED, DONALD C. & RUTH T.	-00-00 12 G	ILLETTE SUBDIV.	/0 0		AVIS					
			Donald	CWeed	1.14					
	M PILLIS									
TAX BATE 3		GENERAL TAX LI	ST AND DUPLICA	REAL AND PUBLIC		OPERTY	T/	AX YEAR 19	88	
TAX RATE 3 A/R RED FACTOR 04.0546 OTH RED FACTOR 05.2538	LAWRENCE TAX DISTRICT		ST AND DUPLICA OF Y REAL ESTATE TAXES AND S.D.			OPERTY 01/20/85	INTERE	AX YEAR 19 ST RATE AGE NO 25		
A/R RED FACTOR 04.0546	TAX DISTRICT	COUNTY	Y REAL ESTATE TAXES AND S.D. TAXES CHARGED	AND SPECIAL ASSI		01/20/89	INTERE	ST RATE AGE NO 25		мемо
A/R RED FACTOR 04.0546 OTH RED FACTOR 05.2538 OWNER'S NAME MAILING ADDRESS RT. 4, BOX 18	TAX DISTRICT	COUNT 18-ROME TWP-FAIRL	Y REAL ESTATE TAXES AND S.D. TAXES CHARGED	AND SPECIAL ASSI	ESSMENTS	01/20/89	INTERE	ST RATE AGE NO 25	67 c.d.	мемо
A/R RED FACTOR 04.0546 OTH RED FACTOR 05.2538 OWNER'S NAME MAILING ADDRESS RT. 4, BCX 18 CHESAPEAKE, OHIO	LAND IM	COUNTY 18-ROME TWP-FAIRL/ DESCRIPTION PROVEMENTS   TOTAL VAL	Y REAL ESTATE TAXES AND S.D. TAXES CHARGED	AND SPECIAL ASSI	ESSMENTS	01/20/89	INTERE	ST RATE AGE NO 25	67 c.d.	мемо
A/R RED FACTOR 04.0546 OTH RED FACTOR 05.2538 OWNER'S NAME MAILING ADDRESS RT. 4, BCX 18 CHESAPEAKE, OHIO PARCEL-ID 18-028-0100.000	LAND IM 0000.00A 1,370	COUNT 18-ROME TWP-FAIRLY DESCRIPTION PROVEMENTS TOTAL VAL RES USE CODE	Y REAL ESTATE TAXES AND S.D. TAXES CHARGED	AND SPECIAL ASSI	ESSMENTS	01/20/89	INTERE	ST RATE AGE NO 25	67 c.d.	мемо
A/R RED FACTOR 04.0546 OTH RED FACTOR 05.2538 OWNER'S NAME MAILING ADDRESS RT. 4, BOX 18 CHESAPEAKE, OHIO PARCEL-ID 18-028-0100.000 ALTIZER, NAOMI T. RT. 4, BOX 30 CHESAPEAKE, CHIO 45619	LAND IM 0000.00A 1,370 -00-00 13 0	COUNT 18-ROME TWP-FAIRLY DESCRIPTION PROVEMENTS TOTAL VAL RES USE CODE 00 1,1 GILLETTE SUBDIV.	Y REAL ESTATE TAXES AND S.D. TAXES CHARGED 500 370	AND SPECIAL ASSI	ESSMENTS	01/20/89	INTERE	ST RATE AGE NO 25	67 c.d.	мемо
A/R RED FACTOR 04.0546 OTH RED FACTOR 05.2538 OWNER'S NAME MAILING ADDRESS RT. 4, BOX 18 CHESAPEAKE, OHIO PARCEL-ID 18-028-0100.000 ALTIZER, NAOMI T. RT. 4, BOX 30 CHESAPEAKE, CHIO 45619 PARCEL-ID 18-028-0200.000 TEMPLETON, ROBERT M. 6	LAND         IM           0000.00A         1,370           -00-00 13         0000.00A           1,370         -00-00 13	COUNTY 18-ROME TWP-FAIRLY DESCRIPTION PROVEMENTS TOTAL VAL RES USE CODE 1 00 1,1 GILLETTE SUBDIV. RES USE CODE 1 00 1,1 GILLETTE SUBDIV.	Y REAL ESTATE TAXES AND S.D. TAXES CHARGED 500 370 500 370	AND SPECIAL ASSI	ESSMENTS	01/20/89	INTERE	ST RATE AGE NO 25	67 c.d.	мемо
A/R RED FACTOR 04.0546 OTH RED FACTOR 05.2538 OWNER'S NAME MAILING ADDRESS RT. 4, BCX 18 CHESAPEAKE, OHIO PARCEL-ID 18-028-0100.000 ALTIZER, NAOMI T. RT. 4, BCX 30 CHESAPEAKE, OHIO 45619 PARCEL-ID 18-028-0200.000 TEMPLETON, ROBERT M. 6 CAROLYN B. CHESAPEAKE, OHIO	LAND         IM           0000.00A         1,370           -00-00         13           0000.00A         1,370	COUNT 18-ROME TWP-FAIRLY DESCRIPTION PROVEMENTS TOTAL VAL RES USE CODE 00 1,1 GILLETTE SUBDIV. RES USE CODE 00 1,1	Y REAL ESTATE TAXES AND S.D. TAXES CHARGED 500 370 500	AND SPECIAL ASSI	ESSMENTS	01/20/89	INTERE	ST RATE AGE NO 25	67 c.d.	мемо
A/R RED FACTOR 04.0546 OTH RED FACTOR 05.2538 OWNER'S NAME MAILING ADDRESS RT. 4, BOX 18 CHESAPEAKE, OHIO PARCEL-ID 18-028-0100.000 ALTIZER, NAOMI T. RT. 4, BOX 30 CHESAPEAKE, CHIO 45619 PARCEL-ID 18-028-0200.000 TEMPLETON, ROBERT M. 6 CAROLYN B. CHESAPEAKE, OHIO PARCEL-ID 18-028-0300.000	LAND         IM           0000.00A         1.370           -00-00 13         0000.00A           1,370         -0.00 14           0000.00A         1.370           -1,370         -0.00 14           0000.00A         1.370	COUNTY 18-ROME TWP-FAIRLY DESCRIPTION PROVEMENTS TOTAL VAL RES USE CODE 00 1, GILLETTE SUBDIV. RES USE CODE 00 1, GILLETTE SUBDIV. RES USE CODE 00 1, 1, 1, 1, 1, 1, 1, 1, 1, 1,	Y REAL ESTATE TAXES AND S.D. TAXES CHARGED 500 370 500	AND SPECIAL ASSI	ESSMENTS	01/20/89	INTERE	ST RATE AGE NO 25	67 c.d.	мемо
A/R RED FACTOR 04.0546 OTH RED FACTOR 05.2538 OWNER'S NAME MAILING ADDRESS RT. 4, BOX 18 CHESAPEAKE, OHIO PARCEL-ID 18-028-0100.000 ALTIZER, NAOMI T. RT. 4, BOX 30 CHESAPEAKE, CHIO 45619 PARCEL-ID 18-028-0200.000 TEMPLETON, ROBERT M. & CAROLYN B. CHESAPEAKE, OHIO PARCEL-ID 18-028-0300.000 MORGAN, MCCLELLAN & JOYCE MOLTER DR. PROCTORVILLE, OHIO	LAND         IM           0000.00A         1,370           -00-00 13         0000.00A           1,370         -00-00 14           0000.00A         1,370           -00-00 14         0000.00A           1,370         -00-00 14           -00-00 15         0000.00A	COUNT 18-ROME TWP-FAIRLY DESCRIPTION PROVEMENTS TOTAL VAL RES USE CODE 00 1,3 GILLETTE SUBDIV. RES USE CODE 00 1,3 GILLETTE SUBDIV. RES USE CODE 00 1,3 GILLETTE SUBDIV. RES USE CODE	Y REAL ESTATE TAXES           ND S.D.           TAXES CHARGED           500           370           500           370           500           370           500           370           500           370	AND SPECIAL ASSI	ESSMENTS	01/20/89	INTERE	ST RATE AGE NO 25	67 c.d.	мемо
A/R RED FACTOR 04.0546 OTH RED FACTOR 05.2538 OWNER'S NAME MAILING ADDRESS RT. 4, BCX 18 CHESAPEAKE, OHIO PARCEL-ID 18-028-0100.000 ALTIZER, NAOMI T. RT. 4, BCX 30 CHESAPEAKE, CHIO 45619 PARCEL-ID 18-028-0200.000 TEMPLETON, ROBERT M. 6 CAROLYN B. CHESAPEAKE, OHIO PARCEL-ID 18-028-0300.000 MORGAN, MCCLELLAN 6 JOYCE MOLTER DR. PROCTORVILLE, OHIO PARCEL-ID 18-028-0400.000	LAND         IM           0000.00A         1,370           -00-00 13         0000.00A           1,370         -00-00 14           -00-00 14         0000.00A           1,370         -00-00 14           -000-00 15         0000.00A           1,370         -00-00 15           -00-00 15         0000.00A           940         940	COUNTY 18-ROME TWP-FAIRLY DESCRIPTION PROVEMENTS TOTAL VAL RES USE CODE 00 1,3 GILLETTE SUBDIV. RES USE CODE 00 1,3 GILLETTE SUBDIV. RES USE CODE 00 1,3 GILLETTE SUBDIV. RES USE CODE 00 1,3 00 1,3 0	TAXES CHARGED           UE         TAXES CHARGED           500         370           500         370           500         370           500         370           500         370	AND SPECIAL ASSI	ESSMENTS	01/20/89	INTERE	ST RATE AGE NO 25	67 c.d.	мемо
A/R RED FACTOR 04.0546 OTH RED FACTOR 05.2538 OWNER'S NAME MAILING ADDRESS RT. 4, BOX 18 CHESAPEAKE, OHIO PARCEL-ID 18-028-0100.000 ALTIZER, NAOMI T. RT. 4, BOX 30 CHESAPEAKE, CHIO 45619 PARCEL-ID 18-028-0200.000 TEMPLETON, ROBERT M. & CAROLYN B. CHESAPEAKE, OHIO PARCEL-ID 18-028-0300.000 MORGAN, MCCLELLAN & JOYCE MOLTER DR. PROCTORVILLE, OHIO PARCEL-ID 18-028-0400.000	LAND         IM           0000.00A         1,370           -00-00 13         0000.00A           1,370         -00-00 14           -000.00A         1,370           -00-00 14         0000.00A           1,370         -00-00 15           -00-00 15         0000.00A           1,370         -00-00 15           -00-00 15         0000.00A           940         -00-00 16	COUNT 18-ROME TWP-FAIRLY DESCRIPTION PROVEMENTS TOTAL VAL RES USE CODE 00 1,3 GILLETTE SUBDIV. RES USE CODE 00 1,3 GILLETTE SUBDIV. RES USE CODE 00 1,3 GILLETTE SUBDIV. RES USE CODE 00 1,3 00 1,3 0,	Y REAL ESTATE TAXES           IND S.D.           TAXES CHARGED           500           370           500           370           500           370           500           370           500           370           500           370	AND SPECIAL ASSI	ESSMENTS	01/20/89	INTERE	ST RATE AGE NO 25	67 c.d.	мемо
A/R RED FACTOR 04.0546 OTH RED FACTOR 05.2538 OWNER'S NAME MAILING ADDRESS RT. 4, BCX 18 CHESAPEAKE, OHIO PARCEL-ID 18-028-0100.000 ALTIZER, NACMI T. RT. 4, BCX 30 CHESAPEAKE, CHIO 45619 PARCEL-ID 18-028-0200.000 TEMPLETON, ROBERT M. & CAROLYN B. CHESAPEAKE, OHIO PARCEL-ID 18-028-0300.000 MORGAN, MCCLELLAN & JOYCE MOLTER DR. PROCTORVILLE, OHIO PARCEL-ID 18-028-0400.000 MORGAN, MCCLELLAN & JOYCE MOLTER DR. PROCTORVILLE, OHIO PARCEL-ID 18-028-0500.000	LAND         IM           0000.00A         1,370           -00-00 13         0000.00A           1,370         -00-00 14           -00-00 14         0000.00A           1,370         -00-00 14           -00-00 15         0000.00A           1,370         -00-00 15           -00-00 15         0000.00A           940         -00-00 16           940         940	COUNTY IB-ROME TWP-FAIRLY DESCRIPTION PROVEMENTS TOTAL VAL RES USE CODE 00 1,3 GILLETTE SUBDIV. RES USE CODE 00 1,3 GILLETTE SUBDIV. RES USE CODE 00 3 GILLETTE SUBDIV. RES USE CODE 00 3 GILLETTE SUBDIV. RES USE CODE 00 3 GILLETTE SUBDIV. RES USE CODE 00 4 00 4	Y REAL ESTATE TAXES         VIE         TAXES CHARGED         500         370         500         370         500         370         500         370         500         370         500         370         500         370         500         370         500         370         500         370         500         370	AND SPECIAL ASSI	ESSMENTS	01/20/89	INTERE	ST RATE AGE NO 25	67 c.d.	MEMO
A/R RED FACTOR 04.0546 OTH RED FACTOR 05.2538 OWNER'S NAME MAILING ADDRESS RT. 4, BCX 18 CHESAPEAKE, OHIO PARCEL-1D 18-028-0100.000 ALTIZER, NACMI T. RT. 4, BCX 30 CHESAPEAKE, CHIO 45619 PARCEL-1D 18-028-0200.000 TEMPLETON, ROBERT M. 6 CAROLYN B. CHESAPEAKE, OHIO PARCEL-1D 18-028-0300.000 MORGAN, MCCLELLAN & JOYCE MOLTER DR. PROCTORVILLE, OHIO PARCEL-1D 18-028-0400.000 MORGAN, MCCLELLAN & JOYCE MOLTER DR. PROCTORVILLE, OHIO PARCEL-1D 18-028-0500.000 MORGAN, MCCLELLAN & JOYCE MOLTER DR. PROCTORVILLE, OHIO PARCEL-1D 18-028-0500.000	LAND       IM         0000.00A       1,370         -00-00 13       0000.00A         1,370       -00-00 14         -00-00 14       0000.00A         1,370       -00-00 14         -00-00 15       0000.00A         1,370       -00-00 15         -00-00 15       0000.00A         940       -00-00 17         N       -00-00 17	COUNTY I8-ROME TWP-FAIRLY DESCRIPTION PROVEMENTS TOTAL VAL RES USE CODE 00 1,3 GILLETTE SUBDIV. RES USE CODE 3 00 1,3 GILLETTE SUBDIV.	Y REAL ESTATE TAXES         Y REAL ESTATE         Y R REAL ESTATE         Y R REAL ESTATE         Y R R REAL ESTATE         Y R R R R R R R R R R R R R R R R R R R	AND SPECIAL ASSI	ESSMENTS	01/20/89	INTERE	ST RATE AGE NO 25	67 c.d.	MEMO
A/R RED FACTOR 04.0546 OTH RED FACTOR 05.2538 OWNER'S NAME MAILING ADDRESS RT. 4, BOX 18 CHESAPEAKE, OHIO PARCEL-ID 18-028-0100.000 ALTIZER, NAOMI T. RI. 4, BOX 30 CHESAPEAKE, OHIO 45619 PARCEL-ID 18-028-0200.000 TEMPLETON, ROBERT M. & CAROLYN B. CHESAPEAKE, OHIO PARCEL-ID 18-028-0300.000 MORGAN, MCCLELLAN & JOYCE MOLTER DR. PROCTORVILLE, OHIO PARCEL-ID 18-028-0400.000 MORGAN, MCCLELLAN & JOYCE MOLTER DR. PROCTORVILLE, OHIO PARCEL-ID 18-028-0400.000 MORGAN, MCCLELLAN & JOYCE MOLTER DR. PROCTORVILLE, OHIO PARCEL-ID 18-028-0500.000 FULKS, NORMAN R. & NELL FLORE BOX 656 RI. 4 PROCTORVILLE, OHIO	LAND       IM         0000.00A       1,370         -00-00 13       0000.00A         1,370       -00-00 14         -00-00 14       0000.00A         1,370       -00-00 14         -00-00 15       0000.00A         1,370       -00-00 15         -00-00 15       0000.00A         940       -00-00 17         N       -00-00 17	COUNTY I8-ROME TWP-FAIRLY DESCRIPTION PROVEMENTS TOTAL VAL RES USE CODE 00 1,3 GILLETTE SUBDIV. RES USE CODE 00 1,3 GILLETTE SUBDIV. RES USE CODE 00 1,3 GILLETTE SUBDIV. RES USE CODE 00 3 GILLETTE SUBDIV. RES USE CODE 00 5 GILLETTE SUBDIV. RES USE CODE 00 5 GILLETTE SUBDIV. RES USE CODE 00 5 GILLETTE SUBDIV. RES USE CODE 5 00	Y REAL ESTATE TAXES         Y REAL ESTATE         Y REAL ESTATE <td< td=""><td>AND SPECIAL ASSI</td><td>ESSMENTS</td><td>01/20/89</td><td>INTERE</td><td>ST RATE AGE NO 25</td><td>67 c.d.</td><td>MEMO</td></td<>	AND SPECIAL ASSI	ESSMENTS	01/20/89	INTERE	ST RATE AGE NO 25	67 c.d.	MEMO
A/R RED FACTOR 04.0546 OTH RED FACTOR 05.2538 OWNER'S NAME MAILING ADDRESS RT. 4, BCX 18 CHESAPEAKE, OHIO PARCEL-ID 18-028-0100.000 ALTIZER, NACMI T. RT. 4, BCX 30 CHESAPEAKE, CHIO 45619 PARCEL-ID 18-028-0200.000 TEMPLETON, ROBERT M. 6 CAROLYN 8. CHESAPEAKE, OHIO PARCEL-ID 18-028-0300.000 MORGAN, MCCLELLAN 6 JOYCE MOLTER DR. PROCTORVILLE, OHIO PARCEL-ID 18-028-0400.000 MORGAN, MCCLELLAN 6 JOYCE MOLTER DR. PROCTORVILLE, OHIO PARCEL-ID 18-028-0400.000 FULKS, NORMAN R. 6 NELL FLORED BOX 656 RT. 4 PROCTORVILLE, OHIO PARCEL-ID 18-028-0500.000 FULKS, NORMAN R. 6 NELL FLORED BOX 656 RT. 4 PROCTORVILLE, OHIO PARCEL-ID 18-028-0600.000 07-15-88 TRNSF TO 18-028-06	TAX DISTRICT	COUNT IB-ROME TWP-FAIRLY DESCRIPTION PROVEMENTS TOTAL VAL RES USE CODE 00 1,2 GILLETTE SUBDIV. RES USE CODE 00 1,2 GILLETTE SUBDIV. RES USE CODE 00 1,2 GILLETTE SUBDIV. RES USE CODE 00 2 GILLETTE SUBDIV. RES USE CODE 00 2 GILLETTE SUBDIV. RES USE CODE 00 2 GILLETTE SUBDIV. RES USE CODE 00 2 GILLETTE SUBDIV. RES USE CODE 00 2 00 2	Y REAL ESTATE TAXES         VIE         TAXES CHARGED         500         370         500         370         500         370         500         370         500         370         500         370         500         370         500         370         500         370         500         370	AND SPECIAL ASSI	ESSMENTS	01/20/89	INTERE	ST RATE AGE NO 25	67 c.d.	MEMO
A/R RED FACTOR 04.0546 OTH RED FACTOR 05.2538 WNER'S NAME MAILING ADDRESS RT. 4, BCX 18 CHESAPEAKE, OHIO PARCEL-ID 18-028-0100.000 ALTIZER, NACMI T. RT. 4, BCX 30 CHESAPEAKE, CHIO 45619 PARCEL-ID 18-028-0200.000 TEMPLETON, ROBERT M. 6 CAROLYN B. CHESAPEAKE, OHIO PARCEL-ID 18-028-0300.000 MORGAN, MCCLELLAN & JOYCE MOLTER DR. PROCTORVILLE, OHIO PARCEL-ID 18-028-0400.000 MORGAN, MCCLELLAN & JOYCE MOLTER DR. PROCTORVILLE, OHIO PARCEL-ID 18-028-0500.000 FULKS, NORMAN R. & NELL FLORE BOX 656 RT. 4 PROCTORVILLE, OHIO PARCEL-ID 18-028-0500.000 O7-15-88 TRNSF TO 18-028-060	LAND     IM       0000.00A     1,370       -00-00 13     0000.00A       1,370       -00-00 14       0000.00A       1,370       -00-00 14       0000.00A       1,370       -00-00 14       0000.00A       1,370       -00-00 15       0000.00A       940       -00-00 16       0000.00A       940       N       -00-00 17       0000.00A       00 <td>COUNTY IB-ROME TWP-FAIRLY DESCRIPTION PROVEMENTS TOTAL VAL RES USE CODE 00 1,3 GILLETTE SUBDIV. RES USE CODE 00 1,3 GILLETTE SUBDIV. RES USE CODE 00 1,3 GILLETTE SUBDIV. RES USE CODE 00 GILLETTE SUBDIV. RES USE CODE</td> <td>Y REAL ESTATE TAXES         VIE         TAXES CHARGED         500         370         500         370         500         370         500         370         500         370         500         370         500         370         500         370         500         370         500         370         500         370         500         370         500         370         500         370         500         370         500         370         500         370         500         370         500         370         370         370         370         370         370         370         370         370         370         370         370         370</td> <td>AND SPECIAL ASSI</td> <td>ESSMENTS</td> <td>01/20/89</td> <td>INTERE</td> <td>ST RATE AGE NO 25</td> <td>67 c.d.</td> <td>MEMO</td>	COUNTY IB-ROME TWP-FAIRLY DESCRIPTION PROVEMENTS TOTAL VAL RES USE CODE 00 1,3 GILLETTE SUBDIV. RES USE CODE 00 1,3 GILLETTE SUBDIV. RES USE CODE 00 1,3 GILLETTE SUBDIV. RES USE CODE 00 GILLETTE SUBDIV. RES USE CODE	Y REAL ESTATE TAXES         VIE         TAXES CHARGED         500         370         500         370         500         370         500         370         500         370         500         370         500         370         500         370         500         370         500         370         500         370         500         370         500         370         500         370         500         370         500         370         500         370         500         370         500         370         370         370         370         370         370         370         370         370         370         370         370         370	AND SPECIAL ASSI	ESSMENTS	01/20/89	INTERE	ST RATE AGE NO 25	67 c.d.	MEMO
A/R RED FACTOR 04.0546 OTH RED FACTOR 05.2538	LAND     IM       0000.00A     1,370       -00-00 13     0000.00A       1,370       -00-00 14       0000.00A       1,370       -00-00 14       0000.00A       1,370       -00-00 14       0000.00A       1,370       -00-00 15       0000.00A       940       -00-00 16       0000.00A       940       N       -00-00 17       0000.00A       00 <td>COUNTY IB-ROME TWP-FAIRLY DESCRIPTION PROVEMENTS TOTAL VAL RES USE CODE 00 1,2 GILLETTE SUBDIV. RES USE CODE 00 1,2 GILLETTE SUBDIV. RES USE CODE 00 1,2 GILLETTE SUBDIV. RES USE CODE 00 1,2 00 1,2 0,2 0,2 0,2 0,2 0,2 0,2 0,2 0</td> <td>Y REAL ESTATE TAXES         VIE         TAXES CHARGED         500         370         500         370         500         370         500         370         500         370         500         370         500         370         500         370         500         370         500         370         500         370         500         370         500         370         500         370         500         370         500         370         500         370         500         370         500         370         370         370         370         370         370         370         370         370         370         370         370         370</td> <td>AND SPECIAL ASSI</td> <td>ESSMENTS</td> <td>01/20/89</td> <td>INTERE</td> <td>ST RATE AGE NO 25</td> <td>67 c.d.</td> <td>MEMO</td>	COUNTY IB-ROME TWP-FAIRLY DESCRIPTION PROVEMENTS TOTAL VAL RES USE CODE 00 1,2 GILLETTE SUBDIV. RES USE CODE 00 1,2 GILLETTE SUBDIV. RES USE CODE 00 1,2 GILLETTE SUBDIV. RES USE CODE 00 1,2 00 1,2 0,2 0,2 0,2 0,2 0,2 0,2 0,2 0	Y REAL ESTATE TAXES         VIE         TAXES CHARGED         500         370         500         370         500         370         500         370         500         370         500         370         500         370         500         370         500         370         500         370         500         370         500         370         500         370         500         370         500         370         500         370         500         370         500         370         500         370         370         370         370         370         370         370         370         370         370         370         370         370	AND SPECIAL ASSI	ESSMENTS	01/20/89	INTERE	ST RATE AGE NO 25	67 c.d.	MEMO
A/R RED FACTOR 04.0546 OTH RED FACTOR 05.2538 WNER'S NAME MAILING ADDRESS RT. 4, BCX 18 CHESAPEAKE, OHIO PARCEL-ID 18-028-0100.000 ALTIZER, NACMI T. RT. 4, BCX 30 CHESAPEAKE, CHIO 45619 PARCEL-ID 18-028-0200.000 TEMPLETON, ROBERT M. 6 CAROLYN B. CHESAPEAKE, OHIO PARCEL-ID 18-028-0300.000 MORGAN, MCCLELLAN & JOYCE MOLTER DR. PROCTORVILLE, OHIO PARCEL-ID 18-028-0400.000 MCRGAN, MCCLELLAN & JOYCE MOLTER DR. PROCTORVILLE, OHIO PARCEL-ID 18-028-0400.000 MCRGAN, MCCLELLAN & JOYCE MOLTER DR. PROCTORVILLE, OHIO PARCEL-ID 18-028-0500.000 FULKS, NORMAN R. & NELL FLORED BOX 656 RT. 4 PROCTORVILLE, OHIO PARCEL-ID 18-028-0600.000 07-15-88 TRNSF TO 18-028-060 000 07-15-88 TRNSF FROM 18-028-06	LAND       IM         UO000.00A       1.370         -00-00 13       0000.00A         1.370       -00-00 13         -00-00 13       0000.00A         1.370       -00-00 14         -00-00 15       0000.00A         1.370       -00-00 15         -00-00 15       0000.00A         940       -00-00 16         -00-00 17       0000.00A         940       -00-00 17         0000.00A       940         -00-00 17       0000.00A         00       00         00	COUNT IB-ROME TWP-FAIRLY DESCRIPTION PROVEMENTS TOTAL VAL RES USE CODE 00 1,2 GILLETTE SUBDIV. RES USE CODE 00 1,2 GILLETTE SUBDIV. RES USE CODE 00 1,2 GILLETTE SUBDIV. RES USE CODE 00 2 GILLETTE SUBDIV. RES USE CODE 00 2 00	Y REAL ESTATE TAXES         Y R REAL ESTATE TAXES         Y R R R R R R R R R R R R R R R R R R R	AND SPECIAL ASSI	ESSMENTS	01/20/89	INTERE	ST RATE AGE NO 25	67 c.d.	MEMO
A/R RED FACTOR 04.0546 OTH RED FACTOR 05.2538 WNER'S NAME MAILING ADDRESS RT. 4, BCX 18 CHESAPEAKE, OHIO PARCEL-1D 18-028-0100.000 ALTIZER, NACMI T. RT. 4, BCX 30 CHESAPEAKE, CHIO 45619 PARCEL-1D 18-028-0200.000 TEMPLETON, ROBERT M. 6 CAROLYN B. CHESAPEAKE, OHIO PARCEL-1D 18-028-0300.000 MORGAN, MCCLELLAN & JOYCE MOLTER DR. PROCTORVILLE, OHIO PARCEL-1D 18-028-0400.000 MORGAN, MCCLELLAN & JOYCE MOLTER DR. PROCTORVILLE, OHIO PARCEL-1D 18-028-0500.000 FULKS, NORMAN R. & NELL FLORED BOX 656 RT. 4 PROCTORVILLE, OHIO PARCEL-1D 18-028-0500.000 O7-15-88 TRNSF TO 18-028-060 O7-15-88 TRNSF FROM 18-028-06 GRIMM, WILLIAM C & MARCELLA	LAND       IM         00000.00A       1,370         -00-00 13       0000.00A         1,370       -00-00 14         0000.00A       1,370         -00-00 14       0000.00A         1,370       -00-00 14         -00-00 15       0000.00A         1,370       -00-00 15         -00-00 15       0000.00A         940       -00-00 16         -00-00 17       0000.00A         940       -00-00 17         000       00         .000.00A       880         .000.00A       880         .000.00A       880         .000.00A       18	COUNTY IB-ROME TWP-FAIRLY DESCRIPTION PROVEMENTS TOTAL VAL RES USE CODE 00 1,3 GILLETTE SUBDIV. RES USE CODE 00 1,3 GILLETTE SUBDIV. RES USE CODE 00 1,3 GILLETTE SUBDIV. RES USE CODE 00 GILLETTE SUBDIV. RES USE CODE 00 M, WILLIAM C & MAN GILLETTE SUBDIV. RES USE CODE 00 M, WILLIAM C & MAN GILLETTE SUBDIV. RES USE CODE 00 M, WILLIAM C & MAN GILLETTE SUBDIV. RES USE CODE 00 S, NORMAN R. & NEL	Y REAL ESTATE TAXES         JUE         TAXES CHARGED         500         370         500         370         500         370         500         370         500         370         500         370         500         370         500         370         500         370         500         370         500         370         500         370         500         370         500         370         500         370         500         370         500         370         500         370         500         370         370         370         370         370         370         370         370         370         370         370         370         370	AND SPECIAL ASSI	ESSMENTS	01/20/89	INTERE	ST RATE AGE NO 25	67 c.d.	MEMO
A/R RED FACTOR 04.0546 OTH RED FACTOR 05.2538 RT. 4, BOX 18 CHESAPEAKE, OHIO PARCEL-ID 18-028-0100.000 ALTIZER, NAOMI T. RI. 4, BOX 30 CHESAPEAKE, CHIO 45619 PARCEL-ID 18-028-0200.000 TEMPLETON, ROBERT M. 6 CAROLYN B. CHESAPEAKE, OHIO PARCEL-ID 18-028-0300.000 MORGAN, MCCLELLAN 6 JGYCE MOLTER DR. PROCTORVILLE, OHIO PARCEL-ID 18-028-0400.000 MCRGAN, MCCLELLAN 6 JGYCE MOLTER DR. PROCTORVILLE, OHIO PARCEL-ID 18-028-0500.000 MCRGAN, MCCLELLAN 6 JOYCE MOLTER DR. PROCTORVILLE, OHIO PARCEL-ID 18-028-0500.000 FULKS, NORMAN R. 6 NELL FLORED BOX 656 RT. 4 PROCTORVILLE, OHIO PARCEL-ID 18-028-0600.000 07-15-88 TRNSF TO 18-028-060 GRIMM, WILLIAM C 6 MARCELLA HIGHLAND DRIVE PROCTORVILLE, OHIO 45669 PARCEL-ID 18-028-0600.000 07-15-88 TRNSF FROM 18-028-06 GRIMM, WILLIAM C 6 MARCELLA HIGHLAND DRIVE PROCTORVILE, OHIO 45669 PARCEL-ID 18-028-0600.000	LAND       IM         00000.00A       1,370         -00-00 13       0000.00A         1,370       -00-00 14         -00-00 14       0000.00A         1,370       -00-00 14         -00-00 15       0000.00A         1,370       -00-00 15         -00-00 15       0000.00A         940       -00-00 16         -00-00 16       0000.00A         940       -00-00 17         0000.00A       940         -00-00 17       0000.00A         00       00         00	COUNTY IB-ROME TWP-FAIRLY DESCRIPTION PROVEMENTS TOTAL VAL RES USE CODE 00 1,2 GILLETTE SUBDIV. RES USE CODE 00 1,2 GILLETTE SUBDIV. RES USE CODE 00 1,2 GILLETTE SUBDIV. RES USE CODE 00 1,2 GILLETTE SUBDIV. RES USE CODE 00 1,2 00 1,2 0,2 0,2 0,2 0,2 0,2 0,3 0,3 0,4 0,4 0,4 0,4 0,4 0,4 0,4 0,4	Y REAL ESTATE TAXES         JUE         TAXES CHARGED         500         370         500         370         500         370         500         370         500         370         500         370         500         370         500         370         500         370         500         370         500         370         500         370         500         370         500         370         500         370         500         370         500         370         500         370         500         370         370         370         370         370         370         370         370         370         370         370         370         370	AND SPECIAL ASSI	ESSMENTS	01/20/89	INTERE	ST RATE AGE NO 25	67 c.d.	MEMO
A/R RED FACTOR 04.0546 OTH RED FACTOR 05.2538 WNER'S NAME MAILING ADDRESS RT. 4, BCX 18 CHESAPEAKE, OHIO PARCEL-ID 18-028-0100.000 ALTIZER, NACMI T. RT. 4, BCX 30 CHESAPEAKE, CHIO 45619 PARCEL-ID 18-028-0200.000 TEMPLETON, ROBERT M. 6 CAROLYN B. CHESAPEAKE, OHIO PARCEL-ID 18-028-0300.000 MORGAN, MCCLELLAN & JOYCE MOLTER DR. PROCTORVILLE, OHIO PARCEL-ID 18-028-0400.000 MORGAN, MCCLELLAN & JOYCE MOLTER DR. PROCTORVILLE, OHIO PARCEL-ID 18-028-0400.000 FULKS, NORMAN R. & NELL FLORE BOX 656 RT. 4 PROCTORVILLE, OHIO PARCEL-ID 18-028-0500.000 CT-15-88 TRNSF TO 18-028-060 CRIMM, WILLIAM C & MARCELLA HIGHLAND DRIVE PROCTORVILLE, OHIO 45669 PARCEL-ID 18-028-0600.000 O7-15-88 TRNSF FROM 18-028-06 CRIMM, WILLIAM C & MARCELLA HIGHLAND DRIVE PROCTORVILLE, OHIO 45669 PARCEL-ID 18-028-0700.000 O7-15-88 TRNSF FROM 18-028-07	TAX DISTRICT	COUNTY IB-ROME TWP-FAIRLY DESCRIPTION PROVEMENTS TOTAL VAL RES USE CODE 00 1,2 GILLETTE SUBDIV. RES USE CODE 00 1,2 GILLETTE SUBDIV. RES USE CODE 00 1,2 GILLETTE SUBDIV. RES USE CODE 00 1,2 GILLETTE SUBDIV. RES USE CODE 00 1,2 00 1,2 0,0 0,0 0,0 0,0 0,0 0,0 0,0 0	Y REAL ESTATE TAXES         Y REAL ESTATE	AND SPECIAL ASSI	ESSMENTS	01/20/89	INTERE	ST RATE AGE NO 25	67 c.d.	MEMO
A/R RED FACTOR 04.0546 OTH RED FACTOR 05.2538 WNER'S NAME MAILING ADDRESS RT. 4, BCX 18 CHESAPEAKE, OHIO PARCEL-ID 18-028-0100.000 ALTIZER, NACMI T. RT. 4, BCX 30 CHESAPEAKE, CHIO 45619 PARCEL-ID 18-028-0200.000 TEMPLETON, ROBERT M. 6 CAROLYN B. CHESAPEAKE, OHIO PARCEL-ID 18-028-0300.000 MORGAN, MCCLELLAN & JOYCE MOLTER DR. PROCTORVILLE, OHIO PARCEL-ID 18-028-0400.000 MORGAN, MCCLELLAN & JOYCE MOLTER DR. PROCTORVILLE, OHIO PARCEL-ID 18-028-0500.000 FULKS, NORMAN R. & NELL FLORE! BOX 656 RT. 4 PROCTORVILLE, OHIO PARCEL-ID 18-028-0500.000 O7-15-88 TRNSF TO 18-028-060 GRIMM, WILLIAM C & MARCELLA HIGHLAND DRIVE PROCTORVILLE, OHIO 45669 PARCEL-ID 18-028-0600.000 O7-15-88 TRNSF FROM 18-028-060 GRIMM, WILLIAM C & MARCELLA HIGHLAND DRIVE PROCTORVILLE, OHIO 45669 PARCEL-ID 18-028-0700.000 O7-15-88 TRNSF FROM 18-028-07 GRIMM, WILLIAM C & MARCELLA HIGHLAND DRIVE PROCTORVILLE, OHIO 45669 PARCEL-ID 18-028-0700.000 O7-15-88 TRNSF FROM 18-028-07	TAX DISTRICT	COUNTY IB-ROME TWP-FAIRLY DESCRIPTION PROVEMENTS TOTAL VAL RES USE CODE 00 1,3 GILLETTE SUBDIV. RES USE CODE 00 1,3 GILLETTE SUBDIV. RES USE CODE 00 1,3 GILLETTE SUBDIV. RES USE CODE 00 GILLETTE SUBDIV. RES USE CODE 00 GILLETTE SUBDIV. RES USE CODE 00 GILLETTE SUBDIV. RES USE CODE 00 GILLETTE SUBDIV. RES USE CODE 00 S, NORMAN R. & NE GILLETTE SUBDIV. RES USE CODE 00 S, NORMAN R. & NE	Y REAL ESTATE TAXES         500         370         500         370         500         370         500         370         500         370         500         370         500         370         500         370         500         370         500         370         500         370         500         370         500         380         11         500         380         12         500         380	AND SPECIAL ASSI	ESSMENTS	01/20/89	INTERE	ST RATE AGE NO 25	67 c.d.	MEMO
A/R RED FACTOR 04.0546 OTH RED FACTOR 05.2538 OWNER'S NAME MAILING ADDRESS RT. 4, BCX 18 CHESAPEAKE, OHIO PARCEL-1D 18-028-0100.000 ALTIZER, NACMI T. RT. 4, BCX 30 CHESAPEAKE, CHIO 45619 PARCEL-1D 18-028-0200.000 TEMPLETON, ROBERT M. 6 CAROLYN B. CHESAPEAKE, OHIO PARCEL-1D 18-028-0300.000 MORGAN, MCCLELLAN & JOYCE MOLTER DR. PROCTORVILLE, OHIO PARCEL-1D 18-028-0400.000 MORGAN, MCCLELLAN & JOYCE MOLTER DR. PROCTORVILLE, OHIO PARCEL-1D 18-028-0500.000 FULKS, NORMAN R. & NELL FLORE BOX 656 RT. 4 PROCTORVILLE, OHIO PARCEL-1D 18-028-0500.000 O7-15-88 TRNSF TO 18-028-060 CRIMM, WILLIAM C & MARCELLA HIGHLAND DRIVE PROCTORVILLE, OHIO 45669 PARCEL-1D 18-028-0600.000 07-15-88 TRNSF FROM 18-028-06 GRIMM, WILLIAM C & MARCELLA HIGHLAND DRIVE PROCTORVILLE, OHIO 45669 PARCEL-1D 18-028-0700.000 07-15-88 TRNSF FROM 18-028-07 FULKS, NORMAN R. & NELL FLORE BOX 656 RT. 4 HIGHLAND DRIVE PROCTORVILLE, OHIO 45669 PARCEL-1D 18-028-0700.000 07-15-88 TRNSF FROM 18-028-07	LAND       IM         00000.00A       1,370         -00-00 13       0000.00A         1,370       -00-00 14         -00-00 14       0000.00A         1,370       -00-00 14         -00-00 14       0000.00A         1,370       -00-00 14         -00-00 15       0000.00A         940       -00-00 16         -00-00 16       0000.00A         940       -00-00 17         0000.00A       940         -00-00 17       0000.00A         940       -00-00 17         0000.00A       880         000.000       FULK         -00-00 18       000.00A         880       880         000.000       FULK	COUNT IB-ROME TWP-FAIRLY DESCRIPTION PROVEMENTS TOTAL VAL RES USE CODE 00 1,2 GILLETTE SUBDIV. RES USE CODE 00 1,2 GILLETTE SUBDIV. RES USE CODE 00 1,2 GILLETTE SUBDIV. RES USE CODE 00 1,2 GILLETTE SUBDIV. RES USE CODE 00 1,2 00 1,2 0,2 0,2 0,2 0,2 0,2 0,2 0,2 0	Y REAL ESTATE TAXES         Y REAL ESTATE	AND SPECIAL ASSI	ESSMENTS	01/20/89	INTERE	ST RATE AGE NO 25	67 c.d.	MEMO
A/R RED FACTOR 04.0546 OTH RED FACTOR 05.2538 RT. 4, BCX 18 CHESAPEAKE, OHIO PARCEL-ID 18-028-0100.000 ALTIZER, NACMI T. RT. 4, BOX 30 CHESAPEAKE, CHIO 45619 PARCEL-ID 18-028-0200.000 TEMPLETON, ROBERT M. 6 CAROLYN B. CHESAPEAKE, OHIO PARCEL-ID 18-028-0300.000 MORGAN, MCCLELLAN & JOYCE MOLTER DR. PROCTORVILLE, OHIO PARCEL-ID 18-028-0400.000 MORGAN, MCCLELLAN & JOYCE MOLTER DR. PROCTORVILLE, OHIO PARCEL-ID 18-028-0500.000 FULKS, NORMAN R. & NELL FLORE BOX 656 RT. 4 PROCTORVILLE, OHIO PARCEL-ID 18-028-0500.000 O7-15-88 TRNSF TO 18-028-060 GRIMM, WILLIAM C & MARCELLA HIGHLAND DRIVE PROCTORVILLE, OHIO 45669 PARCEL-ID 18-028-0600.000 O7-15-88 TRNSF FROM 18-028-060 CRIMM, WILLIAM C & MARCELLA HIGHLAND DRIVE PROCTORVILLE, OHIO 45669 PARCEL-ID 18-028-0700.000 O7-15-88 TRNSF FROM 18-028-07 FULKS, NORMAN R. & NELL FLORE	LAND       IM         00000.00A       1,370         -00-00 13       0000.00A         1,370       -00-00 14         -00-00 14       0000.00A         1,370       -00-00 14         -00-00 14       0000.00A         1,370       -00-00 15         -00-00 15       0000.00A         940       -00-00 16         -00-00 16       0000.00A         940       -00-00 17         0000.00A       940         -00-00 17       0000.00A         940       -00-00 17         0000.00A       880         000.00A       00         0000.00A       00         0000.00A       00         0000.00A       00         0000.00A       00	COUNTY IB-ROME TWP-FAIRLY DESCRIPTION PROVEMENTS TOTAL VAL RES USE CODE 00 1,2 GILLETTE SUBDIV. RES USE CODE 00 1,2 GILLETTE SUBDIV. RES USE CODE 00 1,2 GILLETTE SUBDIV. RES USE CODE 00 GILLETTE SUBDIV. RES USE CODE 00 S, NORMAN R. & NE GILLETTE SUBDIV. RES USE CODE 00 S, NORMAN R. & NE GILLETTE SUBDIV. RES USE CODE 00 S, NORMAN R. & NE	Y REAL ESTATE TAXES         Y REAL ESTATE         Y REAL ESTATE <t< td=""><td>AND SPECIAL ASSI</td><td>ESSMENTS</td><td>01/20/89</td><td>INTERE</td><td>ST RATE AGE NO 25</td><td>67 c.d.</td><td>MEMO</td></t<>	AND SPECIAL ASSI	ESSMENTS	01/20/89	INTERE	ST RATE AGE NO 25	67 c.d.	MEMO
A/R RED FACTOR 04.0546 OTH RED FACTOR 05.2538 RT. 4, BOX 18 CHESAPEAKE, OHIO PARCEL-ID 18-028-0100.000 ALTIZER, NACMI T. RT. 4, BOX 30 CHESAPEAKE, OHIO 45619 PARCEL-ID 18-028-0200.000 TEMPLETON, ROBERT M. 6 CAROLYN B. CHESAPEAKE, OHIO PARCEL-ID 18-028-0300.000 MORGAN, MCCLELLAN & JOYCE MOLTER DR. PROCTOR VILLE, OHIO PARCEL-ID 18-028-0400.000 MCRGAN, MCCLELLAN & JOYCE MOLTER DR. PROCTOR VILLE, OHIO PARCEL-ID 18-028-0400.000 FULKS, NORMAN R. & NELL FLORE BOX 656 RI. 4 PROCTOR VILLE, OHIO PARCEL-ID 18-028-0500.000 O7-15-88 TRNSF TO 18-028-060 GRIMM, WILLIAM C & MARCELLA HIGHLAND DRIVE PROCTOR VILLE, OHIO 45669 PARCEL-ID 18-028-0600.000 07-15-88 TRNSF FROM 18-028-06 GRIMM, WILLIAM C & MARCELLA HIGHLAND DRIVE PROCTOR VILLE, OHIO 45669 PARCEL-ID 18-028-0700.000 07-15-88 TRNSF FROM 18-028-07 FULKS, NORMAN R. 6 NELL FLORE	LAND       IM         00000.00A       1,370         -00-00       13         00000.00A       1,370         -00-00       14         00000.00A       1,370         -00-00       14         00000.00A       1,370         -00-00       14         0000.00A       1,370         -00-00       15         0000.00A       940         -00-00       16         0000.00A       940         -00-00       17         0000.00A       940         -00-00       17         0000.00A       940         -00-00       17         0000.00A       880         000.000       FULK         -00-00       18         0000.00A       880         000.000       FULK         -00-00       18         0000.00A       00         700.000       GRIM	COUNTY IB-ROME TWP-FAIRLY DESCRIPTION PROVEMENTS TOTAL VAL RES USE CODE 00 1,2 GILLETTE SUBDIV. RES USE CODE 00 1,2 GILLETTE SUBDIV. RES USE CODE 00 1,2 GILLETTE SUBDIV. RES USE CODE 00 GILLETTE SUBDIV. RES USE CODE 00 GILLETTE SUBDIV. RES USE CODE 00 GILLETTE SUBDIV. RES USE CODE 00 M, WILLIAM C & MAN GILLETTE SUBDIV. RES USE CODE 00 S, NORMAN R. & NE GILLETTE SUBDIV. RES USE CODE 00 S, NORMAN R. & NE GILLETTE SUBDIV. RES USE CODE 00 S, NORMAN R. & NE	Y REAL ESTATE TAXES         Y REAL ESTATE         Y REAL ESTATE <t< td=""><td>AND SPECIAL ASSI</td><td>ESSMENTS</td><td>01/20/89</td><td>INTERE</td><td>ST RATE AGE NO 25</td><td>67 c.d.</td><td></td></t<>	AND SPECIAL ASSI	ESSMENTS	01/20/89	INTERE	ST RATE AGE NO 25	67 c.d.	
A/R RED FACTOR 04.0546 OTH RED FACTOR 05.2538 RT. 4, BOX 18 CHESAPEAKE, OHIO PARCEL-ID 18-028-0100.000 ALTIZER, NACMI T. RT. 4, BOX 30 CHESAPEAKE, CHIO 45619 PARCEL-ID 18-028-0200.000 CHESAPEAKE, CHIO 45619 PARCEL-ID 18-028-0200.000 CHESAPEAKE, OHIO PARCEL-ID 18-028-0300.000 MORGAN, MCCLELLAN & JOYCE MOLTER DR. PROCTORVILLE, OHIO PARCEL-ID 18-028-0400.000 MCRGAN, MCCLELLAN & JOYCE MOLTER DR. PROCTORVILLE, OHIO PARCEL-ID 18-028-0500.000 FULKS, NORMAN R. & NELL FLORE BOX 656 RT. 4 PROCTORVILLE, OHIO PARCEL-ID 18-028-0500.000 O7-15-88 TRNSF TO 18-028-060 GRIMM, WILLIAM C & MARCELLA HIGHLAND DRIVE PROCTORVILLE, OHIO 45669 PARCEL-ID 18-028-0600.000 O7-15-88 TRNSF FROM 18-028-060 GRIMM, WILLIAM C & MARCELLA HIGHLAND DRIVE PROCTORVILLE, OHIO 45669 PARCEL-ID 18-028-0700.000 O7-15-88 TRNSF FROM 18-028-07 FULKS, NORMAN R. & NELL FLORE	LAND       IM         00000.00A       1,370         -00-00       13         00000.00A       1,370         -00-00       14         00000.00A       1,370         -00-00       14         00000.00A       1,370         -00-00       14         0000.00A       1,370         -00-00       15         0000.00A       940         -00-00       16         0000.00A       940         -00-00       17         0000.00A       940         -00-00       17         0000.00A       940         -00-00       17         0000.00A       880         000.000       FULK         -00-00       18         0000.00A       880         000.000       FULK         -00-00       18         0000.00A       00         700.000       GRIM	COUNTY IB-ROME TWP-FAIRLY DESCRIPTION PROVEMENTS TOTAL VAL RES USE CODE 00 1,2 GILLETTE SUBDIV. RES USE CODE 00 1,2 GILLETTE SUBDIV. RES USE CODE 00 1,2 GILLETTE SUBDIV. RES USE CODE 00 GILLETTE SUBDIV. RES USE CODE 00 GILLETTE SUBDIV. RES USE CODE 00 GILLETTE SUBDIV. RES USE CODE 00 M, WILLIAM C & MAN GILLETTE SUBDIV. RES USE CODE 00 S, NORMAN R. & NE GILLETTE SUBDIV. RES USE CODE 00 S, NORMAN R. & NE GILLETTE SUBDIV. RES USE CODE 00 S, NORMAN R. & NE	Y REAL ESTATE TAXES         Y REAL ESTATE         Y REAL ESTATE <t< td=""><td>AND SPECIAL ASSI</td><td>ESSMENTS</td><td>01/20/89</td><td>INTERE</td><td>ST RATE AGE NO 25</td><td>67 c.d.</td><td></td></t<>	AND SPECIAL ASSI	ESSMENTS	01/20/89	INTERE	ST RATE AGE NO 25	67 c.d.	





TAX RATE 3 TO A/R RED FACTOR 04.0546 OTH RED FACTOR 05.2538	LAWRENCE TAX DISTRICT	GENERAL TAX LI COUNT 18-ROME TWP-FAIRL	LIST AND DUPLICATE OF RE TY REAL ESTATE TAXES AN LAND S.D.	AL AND PUBLIC UND SPECIAL ASSE	SSMENTS		TAX YEAR 1988 TEREST RATE	
OWNER'S NAME MAILING ADDRESS	LAND	DESCRIPTION IMPROVEMENTS TOTAL VAL	ALUE TAXES CHARGED	DECEMBER TAXES		JUNE TAXES PENALTY	PAGE NO 2568	.D.
063 C/O CITYFED MORIGAGE COMPANY	0000.00A	RES USE CODE	500					
C/O CITYFED MORTGAGE COMPANY ATTM TAX DEPARTMENT 30 WARDER STREET	Y 00		00					
30 WARDER STREET SPRINGFIELD, OHIO 45501 ARCEL-ID 18-028-0800.000								
6-24-88 TRNSF TO 18-028-080	00.000 KES	SICK, CECIL H. & P	MARY					
063 R. 1 BOX 616	A00.0000	GILLETTE SUBDIV. RES USE CODE	500					A
PROCTORVILLE, OHIO 45669 ARCEL-ID 18-028-0800.000	1,370	00 1,	370					
6-24-88 TRNSF FROM 18-028-080	00.000 MAL	COLM, CHARLES R. 8	E NAN					
ALCOLM, CHARLES R. & NANCY J.	J00-00 20	GILLETTE SUBDIV.						
063 R. 1 BOX 616	0000.00A	RES USE CODE	510					
PROCTORVILLE, OHIO ARCEL-ID 18-028-0900.000	00	00	00					
6-24-88 TRNSF TO 18-028-090	00.000 KES!	SICK, CECIL H. & M	MARY					
ESSICK, CECIL H. & MARY V.	-00-00 20							
063 R. 1 BOX 616	0000.00A	RES USE CODE	510					1
PROCTORVILLE, OHIO 45669 ARCEL-ID 18-028-0900.000		17,620 18, ALUE LISTED BELOW	,990					
6-24-88 TRNSF FROM 18-028-090	1,370	17.620 18.	.990					
CDONALD, EUGENE AND HELEN RT. 1 BOX 617	-00-00 21	GILLETTE SUBDIV. RES USE CODE						
PROCTORVILLE, OHIO 45669 ARCEL-ID 18-028-1000.000	1,370	11,170 12,	, 540					
	1,370	ALUE LISTED BELOW 11,170 12,	,540					
C DONALD, EUGENE F. & HELEN E RT. 1 BCX 617	8 -00-00 22	GILLETTE SUBDIV. RES USE CODE		•••••	•••••			
PROCTORVILLE, OHIO 45669-000 PARCEL-ID 18-028-1100.000			,370					
OWE, CHARLES A. & LYNN ROUTE 1 BOX 625	-00-00 23 0000.00A	RES USE CODE						
PROCTORVILLE, OHIO 45669 PARCEL-ID 18-028-1200.000	1,370		,370					
ROWE, CHARLES A. & LYNN		GILLETTE SUBDIV.				•••••		
ROUTE 1 BOX 625 PROCTORVILLE, OHIO 45669		RES USE CODE						
PARCEL-ID 18-028-1300.000	1,370	00 1,	,370					
۲			•					e
6								
TAX RATE 3 0 A/R RED FACTOR 04.0546 OTH RED FACTOR 05.2538	LAWRENCE TAX DISTRICT	COUNT		ND SPECIAL ASSES	SSMENTS	01/20/89	TAX YEAR 1988 TEREST RATE PAGE NO 2569 TOTAL C.D.	9
OWNER'S NAME MAILING ADDRESS	LAND	DESCRIPTION IMPROVEMENTS TOTAL VAI	TAXES CHARGED	TAXES	PENALTY TA	JUNE TAXES PENALTY	DELINQUENT DAT	
HASKINS, JAMES & ERMA RT. 1, BX 618	-00-00 25 0000.00A	5 GILLETTE SUBDIV. RES USE CODE						
RT. 1, BX 618 PROCTORVILLE, OHIO PARCEL-ID 18-028-1400.000	1,370		,370					
								4
HASKINS, JAMES & ERMA LEE RT. 1 618 HIGHLAND DR.	A00.0000	7 GILLETTE SUBDIV. RES USE CODE						
PROCTORVILLE, OHIO 45669-00 PARCEL-ID 18-028-1500.000	1,370		.870					
	1,370	VALUE LISTED BELOW 12,500 13,	,870					
HASKINS, JAMES & ERMA LEE RT. 1 618 HIGHLAND DR.		6 GILLETTE SUBDIV.						
PROCTORVILLE, OHIO 45669-00	0000		,370					

RT. 1       BOX 619       HIGHLAND       0000.         PROCTORVILLE, OHIO       45669-0000       1.         ARCEL-ID       18-028-1700.000       1.         HOMESI       1.       HOMESI         RT. 1       BOX 619       HIGHLAND       0000.         PROCTORVILLE, OHIO       45669-0000       1.         FLLIS, RONALD L. & VERNA V.       -00-0         RT. 1       BOX 619       HIGHLAND       0000.         PROCTORVILLE, OHIO       45669-0000       0000.         PROCTORVILLE, OHIO 45669-0000       1.       -00-0         PROCTORVILLE, OHIO       45669-0000       1.         PROCTORVILLE, OHIO       45669-0000       1.         PROCTORVILLE, OHIO       45669-0000       1.         PROCTORVILLE, OHIO       45669-0000       1.         PROCTORVILLE, OHIO       4560       0000.         PROCTORVILLE, OHIO       1.       -00-0         IRBY, JAMES DCNALD & NILA       -00-0       0000.         RI. 1       BCX 620       0000.         PROCTORVILE, OHIO       0000.       0000.	00         28         GILLETTE SUBDIV.           .00A         RES USE CODE         510           .370         12,410         13,780           .370         12,410         13,780           .370         12,410         13,780           .00 29         GILLETTE SUBDIV.           .000A         RES USE CODE         500           350         00         350           .000A         RES USE CODE         510           .370         15,100         16,470           .370         15,100         16,470           .00031         GI3LETTE SUBDIV.         .000A           .00031         GI3LETTE SUBDIV.         .000A	•••••••••••••••••••••••••••••••••••••••		neR WD		
ARCEL-ID 18-028-1700.000       1.         HOMESI       1.         HOMESI       1.         SLLIS, RCNALD L. & VERNA V.       -00-0         RT. 1 BOX 619 HIGHLAND       0000         PROCTORVILLE, OHIO 45669-0000       -00-0         ARCEL-ID 18-028-1860.000       0000         IRBY, JAMES DONALD & NILA       -00-0         PROCTORVILLE, OHIO       1.         OARCEL-ID 18-029-0100.000       1.         HOMESI       1.         PROCTORVILLE, OHIO       0000         OARCEL-ID 18-029-0100.000       1.         HOMESI       1.         OARCEL-ID 18-029-0100.000       1.         HOMESI       0000         OOOO       0000	ITE         VALUE         LISTED         BELOW           ,370         12,410         13,780           .00         29         GILLETTE         SUBDIV.           .00A         RES         USE         CODE           .00         30         GI3LETTE         SUBDIV.           .00A         RES         USE         CODE           .00A         RES         USE         CODE         510           .00A         RES         USE         CODE         510           .370         15,100         16,470         16,470           .370         15,100         16,470         16,470           .0031         GI3LETTE         SUBDIV.         0.00A         RES         USE         CODE         500			neR WD		
LLIS, RCNALD L. & VERNA V.       -00-0         RT. 1       BOX 619       HIGHLAND         PROCTORVILLE, OHIO       45669-0000         PARCEL-ID 18-028-1800.000       -00-0         IRBY, JAMES DONALD & NILA       -00-0         PROCTORVILLE, OHIO       0000         PROCTORVILLE, OHIO       1         HOMESI       1         IRBY, JAMES DONALD & NILA       -00-0         PROCTORVILLE, OHIO       1         PROCTORVILLE, OHIO       0000         PROCTORVILLE, OHIO       0000	OO 29 GILLETTE SUBDIV.           .00A         RES USE CODE 500           350         00         350           .00 30 GI3LETTE SUBDIV.         .000 A         RES USE CODE 510           .000 A         RES USE CODE 510         .004           .000 A         RES USE CODE 510         .004           .370         15,100         16,470           .370         15,100         16,470           .370         15,100         16,470           .00 31 GI3LETTE SUBDIV.         .000A         RES USE CODE 500			neR WD		
PARCEL- ID 18-028-1800.000         IRBY, JAMES DONALD & NILA         RT. 1 BOX 620         PROCTORVILLE, OHIO         PARCEL- ID 18-029-0100.000         IRBY, JAMES DONALD & NILA         RT. 1 BOX 620         PROTORVILLE, OHIO         OOOO         PROTORVILLE, OHIO	00 30 GI3LETTE SUBDIV. .00A RES USE CODE 510 .370 15,100 16,470 SITE VALUE LISTED BELOW .370 15,100 16,470 00 31 GI3LETTE SUBDIV. .00A RES USE CODE 500			neR WD		
IRBY, JAMES DONALD & NILA       -00-4         RT. 1       BOX 620       0000.         PROCTORVILLE, OHIO       0100.000       1         PARCEL-ID 18-029-0100.000       1         IRBY, JAMES DONALD & NILA       -00-6         RT. 1       BOX 620       0000.	OO 30 GI3LETTE SUBDIV.           0.00A         RES USE CODE         510           1.370         15,100         16,470           SITE VALUE LISTED BELOW         .370         15,100         16,470           0.0031         GI3LETTE SUBDIV.         .000A         RES USE CODE         500			neR WD		
PROCTORVILLE, OHIO PARCEL-ID 18-029-0100.000 INDESD IRBY, JAMES DCNALD & NILA RT. 1 BCX 620 PROCTORVILLE, OHIO	00 31 GI3LETTE SUBDIV- 0.00A RES USE CODE 500			neR	••••	
IRBY, JAMES DCNALD & NILA -00-0 RT. 1 BCX 620 00000	0.00A RES USE CODE 500		me			
	00 1,370 00 1,370	0,1	110-			
NULL. GERALDINE -00-	-00 32 GILLETTE SUBDIV. D.00A RES USE CODE 500	••••••		•••••		
RT. 1 BOX 359-A 0000. WILLOW WCCD, OHIO 45696-0000 PARCEL-ID 18-029-0300.000 1	,020 00 1,020					
DT 1 BOX 359-A 0000	-00 33 GILLETTE SUBDIV. 0.00A RES USE CODE 500					
WILLOW WOOD, OHIO 45696-0000 PARCEL-ID 18-029-0400.000 1	1,020 00 1,020					
RT. 1 BOX 359-A 0000	0.00A RES USE CODE 500					
PARCEL-ID 18-029-0500.000 1	1,020 00 1,020					
		Section Section 1				

TAX RATE 37:10 A/R RED FACTOR 04.0546 OTH RED FACTOR 05.2538	LAWRENCE TAX DISTRICT	GENERAL C 18-ROME TWP-I	TAX LIST AN COUNTY REA	ND DUPLICATE OF REAL AL ESTATE TAXES AND S	AND PUBLIC U	SSMENTS	INTE	TAX YEAR 19	188
OWNER'S NAME MAILING ADDRESS	LAND	DESCRIPTION	TOTAL VALUE	TAXES CHARGED	DECEMBER	O PENALTY JU	01/20/89	PAGE NO 25	C.D.
							KES		DATE MEMO
NULL, GER ALDINE	-00-00 35	5 GILLETTE SUB	BDIV.						
RT. 1 BOX 359-A WILLOW WOOD, OHIO 45696-000	0000.00A	RES USE CI	ODE 500						
PARCEL-ID 18-029-0600.000	1,020		1,020						
DANIELS, JC ANN	-00-00 36	6 GILLETTE SUB	antv.						
	0000.00A	RES USE CI	ODE 500						
PARCEL-ID 18-029-0700.000	880	00	880		4				
								1	
DANIELS, JD ANN RT. 1 BCX 621	-00-00 37	7 GILLETTE SUBI RES USE CO	SDIV-						
PROCTORVILLE, OHIO PARCEL-ID 18-029-0800.000	1,370	15,360	16.730						
	HOMESITE V	VALUE LISTED BI	BELOW						
CANIELS, JO ANN		B GILLETTE SUB	16,730						
RT. 1 BCX 621 PROCTORVILLE, OHIO	-00-00 38 0000.00A	RES USE CO	DIV.						
PARCEL-ID 18-029-0900.000	1,010	00	1,010						
DANIELS, JO ANN RT. 1 BOX 621	-00-00 39 0000.00A	9 GILLETTE SUB RES USE CI	DI V.						
PROCTORVILLE, OHIO PARCEL-ID 18-029-1000.000	880		1						
			880						
DANIELS, JC ANN	-00-00 40	O GILLETTE SUBI	BDIV.		••••••	•••••	•••••	•••••••	
RT. 1 BOX 621 PROCTORVILLE, OHIO	A00.0000	RES USE CI	ODE 500						
PARCEL-ID 18-029-1100.000	880	00	880						
CANIELS, SUE ANN	-00-00 41	I GIJLETTE SUB							
C/D SPARKS, SUE ANN 2096 W. MORGANS BLUFF CT.	0000.00A	RES USE C	ODE 500					The second y	
LITHONIA, GA. 30058 PARCEL-ID 18-029-1200.000	1,010	00	1,010						
DANIELS, SUE ANN C/O SPARKS, SUE ANN	A00.0000	2 GILLETTE SUB RES USE C	DIV.						
2096 W. MORGANS BLUFF CT. LITHONIA, GA. 30058	1,010		1,010					1	
PARCEL-ID 18-029-1300.000									
DANIELS, DARRELL SCOTT C/O JO ANN DANIELS	-00-00 43 0000.00A	3 GILLETTE SUB	BDIV.						
RT. 1, BOX 621 PROCTORVILLE, OHIO 45669	1,010		1,010						
PARCEL-ID 18-029-1400.000		00	1,010						
DANIELS, DARRELL SCOTT		4 GILLETTE SUB				••••••	•••••		
C/O JO ANN DANIELS RT. 1, BOX 621	A00.0000		1						
PROCTORVILLE, OHIO 45669 PARCEL-ID 18-029-1500.000	1,010	00	1,010						
·····							•••••	•••••••	
4									
TAX RATE 3		GENERAL	TAX LIST A	ND DUPLICA OF REAL	AND PUBLIC U	TILITY PROPER		TAX YEAR 198	88
A/R RED FACTOR 04.0546	LAWRENCE TAX DISTRICT		COUNTY REA	AL ESTATE TAXES AND S		SSMENTS		EREST RATE PAGE NO 257	
OWNER'S NAME		DESCRIPTION		Martin Lances on the Statistics	DECEMBER		UNE	TOTAL	C.D. MEMO
MAILING ADDRESS	LAND	IMPROVEMENTS T	TOTAL VALUE	TAXES CHARGED	TAXES	PENALIY TAX	XES PENAL	DELINQUENT D	DATE MEMO
, IO ANN	-00-00 4	5 GILLETTE SUB	N TOO						
DANIELS, JO ANN R. 1 BOX 621 HIGHLAWN D		RES USE C							
PROCTORVILLE, OHIO PARCEL-ID 18-029-1600.000	1,010	00	1,010						
DANIELS, JC ANN R. 1 BOX 621 HIGHLAWN D	-00-00 40 0000.00A	6 GILLETTE SUB RES USE C	DIV.						
PROCTORVILLE, OHIO PARCEL-ID 18-029-1700.000	1,010	00	1,010						
			Test and the second						
. NARCISE									
NARCISE NARCISSI, JULIA C/O JULIA NARCISE 536 9TH AVE.	-00-00 4 0000.00A	7 GILLETTE SUB RES USE C	CODE 500	CARI & Y DONA		WN			

ARCEL-ID 18-029-1800.000								
ARCEL-ID. 18-029-1800.000 VIA. 375 PA. 632.					•••••	• • • • • • • • • • • • • • • • • • • •		
ARCISSIT JULIA	-00-00 48	GILLETTE SUB	DIV.					
70 JULIA NARCISE 536 9TH AVE. HUNTINGTON, W. VA. 25705-000			1 010	Con	07 -			
ARCEL-ID 18-030-0100.000								
ARCEL-ID 18-030-0100.000		CTUL ETTE SUR	DTV					
VO JULIA NARCISE	0000.00A	RES USE C	DUL JUU	.0	-			
536 9TH AVE. HUNTINGTON, W. VA. 25705-000	1 1 110	00	1.010	Sance				
ARCEL-ID 18-030-0200.000		and the second second						
(ARCISSI, JULIA /A JULIA NARCISE 536 9TH AVE.		CILLETTE SUB	DIV.				11	
VARCISSI, JULIA	-00-00 50	DES USE C	ODE 500				11	
C/O JULIA NARCISE	0000.004	NES OSE C	COL SOC	i Carris				
536 9TH AVE. HUNTINGTON, W. VA. 25705-000	0 1.010	00	1.010	- SAME	-			
HUNTINGIUN, W. VA. 25705-000	1,010							
ARCEL-ID 18-030-0300.000	0							
FULLER, BETTY RUTH RT. 2 BOX 191 PROCTORVILLE, OHIO DARCEL TO 18-030-0500.000	-00-00 1	HERILL-LINN	PK. SU					
FULLER, BEITY RUTH	BNO. 1							
RT. 2 BOX 191	0000-004	RES USE C	CDE 500					
PROCTORVILLE, UHIU	0000.004	1120 002 0						
PARCEL-ID 18-030-0500.000	1.370	00	1,370					
FULLER, BETTY RUTH	-00-00 2 5	SHERILL-LINN	PK. SU					
FULLER, BEITY KUTH	BNO. 1		TRACE TO PA					
	A00.0000	RES USE C	ODE 510					
PARCEL-ID 18-030-0600.000								
PARCEL-10 18-030-0800.000	1,010	18,190	19,200	14				
	UDMESITE VA	ALLIE LISTED B	ELOW					
	1,010	18,190	19,200					
FULLER, BETTY RUTH	-00-00 3 5	SHERILL-LINN	PK. SU					
RT. 2 BOX 191	BNO. 1						11	
PROCTORVILLE, OHIO	A00.0000	RES USE C	ODE 599					
PARCEL-ID 18-030-0700.000			2 070					
PAROLE TO TO TO THE FILL	1,010	2,960	3,910					
	And the second s							
			OK SU					
FULLER. BETTY RUTH		SHERILL-LINN	PK. 30				11	
	BNO. 1		005 500					
PROCTORVILLE. OHIO	A00.0000	RES USE C	002 500					
PARCEL-ID 18-030-0800.000								
	1							

TAX RATE 37:10 A/R RED FACTOR 04.0546 OTH RED FACTOR 05.2538	GENER/ LAWRENCE TAX DISTRICT 18-ROME TWI	AL TAX LIST AND DUPLICATE COUNTY REAL ESTATE TAX P-FAIRLAND S.D.	OF REAL AND PUBLIC UTILIT XES AND SPECIAL ASSESSMEN	ITS INTER	TAX YEAR 1988
OWNER'S NAME MAILING ADDRESS	DESCRIPTION LAND IMPROVEMENTS	TOTAL VALUE TAXES CHA	ARGED DECEMBER PENAL		PAGE NO 2572
	1,010 00	1,010		TAXES FENALTI DI	TOTAL C.D. ELINQUENT DATE MEMO
FULLER, BETTY RUTH RT. 2 BOX 191	BND. 1	IN PK. SU	••••••	•••••••••••••••••••••••••••••••••••••••	••••••
PROCTORVILLE, OHIO PARCEL-ID 18-030-0900.000		CODE 500			
	1,010 2,010	3,020			
JONES, LARRY NEAL & PAMELA LY	N -00-00 6 SHERILL-LIN BNO. 1	N PK. SU	•••••••••••••••••••••••••••••••••••••••	•••••••••••••••••••••	••••••
RT.2 BOX 160 PROCTORVILLE, OHIO 45669		CODE 500			
PARCEL-ID 18-030-1000.000	1,010 00	1,010			
JONES, LARRY NEAL & PAMELA LY	N -00-00 7 SHERILL-LIN	N PK. SU	••••••	••••••••••••••••••••••	••••••
RT. 2 BOX 160 PROCTORVILLE, OHIO 45669	0000.00A RES USE	CODE 500			
PARCEL-ID 18-030-1100.000	1,010 00	1,010			
JONES, LARRY NEAL & PAMELA LY	-00-00 8 SHERILL-LIN	N PK. SU	••••••		
RT. 2 BOX 160	BNO. 1	CODE 500			
PROCTCRVILLE, OHIO 45669 PARCEL-ID 18-030-1200.000	1,010 00				
MURPHY, GEORGE D. JR. &	-00-00 9 SHERILL-LIN				
PAMELA JO RT. 2, BOX 191-B	BNO. 1	States and the second second second			
PROCTORVILLE, OHIO 45669-00 PARCEL-ID 18-030-1300.000		CODE 510			
FULLER, CLIFFCRD & JUDY CLIFFORD FULLER	-00-00 10 SHERILL-LI				••••••
R. 1 P.G. BOX 498 PROCTORVILLE, OHIO	0000.00A RES USE				
PARCEL-ID 18-030-1400.000	1,210 40	1,250			
FULLER, CLIFFORD & JUDY CLIFFORD FULLER	-00-00 11 SHERILL-LI	NN PK SU	••••••	•••••••••••••••••••••••••••••••••••••••	••••••
R. 1 P.C. BOX 498 PROCTORVILLE, DHIO		CODE 500			
PARCEL-ID 18-030-1500.000	1,210 00	1,210			
MURPHY, GEORGE D. JR. &	-00-00 12 SHERILL-LI	NN PK SU	•••••••••••••••••••••••••••••••••••••••	•••••••••••••••••••••••••••••••••••••••	••••••
PAMELA JO RT. 2, BOX 191-B		CODE 500			
PROCICRVILLE, OHIO 45669-00 PARCEL-ID 18-030-1600.000	1,250 00	1,250			
HAAS, PAUL E. & MARGERY K.	-00-00 13 SHERILL-LI		•••••••••••••••••••••••••••••••••••••••		
198 SHAGBBARK DR. WESTERVILLE, OHIO 43081	BNO. 1	CODE 500			
HESTERVILLEY SHID ISOUT					
ALC: NO PERSONNEL DE LA COMPANIA		CAUSE CONTRACT			
<b></b>					C
6					
TAX RATE 3 A/R RED FACTOR 04.0546	GENER		OF REAL AND PUBLIC UTILITY		AX YEAR 1988
OTH RED FACTOR 05.2538	TAX DISTRICT 18-ROME TW		AES AND SPECIAL ASSESSMEN		PAGE NO 2573
OWNER'S NAME MAILING ADDRESS	DESCRIPTION	TAXES CHA	RGED DECEMBER PENAL	TY JUNE PENALTY DE	TOTAL C.D. MEMO
PARCEL-ID 18-030-1700.000	1,250 00	1,250			
FULLER, CLIFFORD & JUDY	-00-00 14 SHERILL-LI	NN PK SU		••••••••••••••••••••	•••••
FULLER, CLIFFORD & JUDY CLIFFORD FULLER R. 1 P.C. BOX 498	-00-00 14 SHERILL-LI BNO. 1 0000.00A RES USE				
PROCTORVILLE, OHIO PARCEL-ID 18-030-1800.000	1,210 00				
FULLER, CLIFFORD & JUDY CLIFFORD FULLER	-00-00 15 SHERILL-LI BNO. 1	NN PK SU			
R. 1 P.C. BOX 498 PROCTORVILLE, OHIO	0000.00A RES USE 1,170 00				
PARCEL-ID 18-031-0100.000	1110 00				

AAS DAUL E S MADCEDY K	-00-00 16 SHERILL-LINN PK SU			
AAS, PAUL E. & MARGERY K.	BNO. 1			
198 SHAGBARK DR. WESTERVILLE, OHIO 43081	0000.00A RES USE CODE 500			
ARCEL-ID 18-031-0200.000				
IRCEL-ID TO-OST GLOGITIE	1,250 00 1,250			
	•••••••	•••••••••••••••••••••••••••••••••••••••		
AAS. PAUL E. & MARGERY K.	-00-00 17 SHERILL-LINN PK SU			
198 SHAGBARK DR.	BNO. 1			
WESTERVILLE, OHIO 43081	0000.00A RES USE CODE 500			
ARCEL-ID 18-031-0300.000	1.250			
	1,250 00 1,250			
	-00-00 18 SHERILL-LINN PK SU			
ULLER, CLIFFORD R. & JUDT A.	BNO.			
P.O. BOX 498	0000.00A RES USE CODE 500			
PROCTORVILLE, OHIO PARCEL-ID 18-031-0400.000				
ARCEL-ID 18-031-0400.000	1,170 00 1,170			
	AND AN AN SHEPTILLITINN PK SIL			
AULLER. CLIFFORD R. & JUDY A.	-00-00 IS SHEKILL-LINN FR SC			
P.O. BOX 498				
PROCTORVILLE. OHIO	0000.00A RES USE CODE 510			
PARCEL-ID 18-031-0500.000	2,140 7,220 9,360			
	2,140 7,220 9,360 HOMESITE VALUE LISTED BELOW			
	2,140 7,220 9,360			
		• • • • • • • • • • • • • • • • • • • •		
	-00-00 20 SHERILL-LINN PK SU			
FIELD, ZCLA	ANO 1			
141 NIGHBERT AVE. LOGAN, W. VA. 25601	0000.00A RES USE CODE 500			
LOGAN, W. VA. 29001 PARCEL-ID 18-031-0600.000				
ARCEL-ID 10-051 00000	1,050 00 1,050			
	CUEDTLE I TAN DK SIL			
FIELD. ZOLA	-00-00 21 SHERILL-LINN PK SU			
141 NIGHBERT AVE.	BND. 1 RESUSE CODE 500			
LOCAN, W. VA. 25601	0000.00A RES USE CODE 500			
PARCEL- ID 18-031-0700.000	1,050 00 1,050			
	-00-00 22 SHERTIL-LINN PK SU			
	-00-00 22 SHERILL-LINN PK SU			
FIELD, ZCLA	00 00 11 1.			
			11	

.

6

6

.

OWNER'S NAME MAILING ADDRESS	LAND IM	PROVEMENTS TOTAL VA	LUE	AXES CHARGED	DECEMBER	PENALTY	JUNE TAXES	PENALTY	TOTAL	C.D.	- 100000
41 NIGHBERT AVE. DGAN, W. VA. 25601	BNO. 1							D	CINQUENT	DATE	MEMO
RCEL-ID 18-031-0800.000	0000.00A 1,050	RES USE CODE									
ELD, ZOLA	-00-00 22	and the second	Con Divers								
41 NIGHBERT AVE. .OGAN, W. VA. 25601	BNO. 1	RES USE CODE	1.						••••••	•••••	
RCEL-ID 18-031-0900.000		00 1,	and the second second						1992-19		
ELD, ZCLA	-00-00 24	SHERILL-LINN PK S									
41 NIGHBERT AVE. DGAN, W. VA. 25601 RCEL-ID 18-031-1000.000	BND. 1 0000.00A	RES USE CODE	500								
	1,050		050					See 1			
41 NIGHBERT AVE.	-00-00 25 : BNO. 1	SHERILL-LINN PK S		•••••	••••••	••••••	•••••	••••••		•••••	
DGAN, W. VA. 25601 RCEL-ID 18-031-1100.000	0000.00A 1,010	RES USE CODE									
			010								
ELD, ZOLA	-00-00 26 : BND. 1	SHERILL-LINN PK S	U			••••••		•••••	•••••	•••••	
RCEL-ID 18-031-1200.000		RES USE CODE			-						
ELD, ZCLA	-00-00 27	SHERILL-LINN PK S									
41 NIGHBERT AVE. DGAN, W. VA. 25601	BNO. 1	RES USE CODE									
RCEL-ID 18-031-1300.000	890	00	890								
ELD, ZOLA	-00-00 28	SHERILL-LINN PK S	U		•••••••					•••••	
41 NIGHBERT AVE. DGAN, W. VA. 25601 RCEL-ID 18-031-1400.000	BND. 1 0000.00A	RES USE CODE	500								
	970		970								
41 NIGHBERT AVE.	-00-00 29 3 BNO. 1	SHERILL-LINN PK S	U	••••••	••••••	••••••	•••••			••••	
DGAN, W. VA. 25601 RCEL-ID 18-031-1500.000	0000.004	RES USE CODE									
	1,010										
ELD, ZCLA 41 NIGHBERT AVE.	-00-00 30 3	SHERILL-LINN PK S	U								
DGAN, W. VA. 25601 RCEL-ID 18-031-1600.000			500 010								
	and the second se					and the second se				11	
TAX RATE 3		GENERAL TAX L	IST AND DUP		AND PUBLIC U	TILITY PRO	OPERTY		TAX YEAR 1	988	9
A/R RED FACTOR 04.0546 OTH RED FACTOR 05.2538	LAWR ENCE TAX DISTRICT	18-ROME TWP-FAIRL		LICA OF REAL TE TAXES AND S		TILITY PRO	01/20/8	19	PAGE NO 2	2575	<u>)</u>
A/R RED FACTOR 04.0546	TAX DISTRICT		AND S.D.	LICA OF REAL TE TAXES AND S	AND PUBLIC U SPECIAL ASSES	TILITY PRO	01/20/8	19	TAX YEAR I EST RATE PAGE NO 2 TOTAL ELINQUENT	L988 0 2575 C.D. DATE	мемо
A/R RED FACTOR 04.0546 OTH RED FACTOR 05.2538 OWNER'S NAME MAILING ADDRESS	TAX DISTRICT	18-ROME TWP-FAIRL DESCRIPTION	AND S.D.		DECEMBER		01/20/8	19	PAGE NO 2	2575 C.D.	мемо
A/R RED FACTOR 04.0546 OTH RED FACTOR 05.2538 OWNER'S NAME MAILING ADDRESS	LAND IN -00-00 31 BNO- 1 0000-00A	18-ROME TWP-FAIRL DESCRIPTION IPROVEMENTS TOTAL VA SHERILL-LINN PK S RES USE CODE	U Soo		DECEMBER		01/20/8	19	PAGE NO 2	2575 C.D.	MEMO
A/R RED FACTOR 04.0546 OTH RED FACTOR 05.2538 OWNER'S NAME MAILING ADDRESS FIELD, ZOLA 141 NIGHBERT AVE. LOGAN, W. VA. 25601 PARCEL-ID 18-031-1700.000	TAX DISTRICT	18-ROME TWP-FAIRL DESCRIPTION IPROVEMENTS TOTAL VA SHERILL-LINN PK S RES USE CODE 00 1,	AND S.D. Lue T/ 500 010		DECEMBER		01/20/8	19	PAGE NO 2	2575 C.D.	MEMO
A/R RED FACTOR 04.0546 OTH RED FACTOR 05.2538 OWNER'S NAME MAILING ADDRESS IELD, ZOLA 141 NIGHBERT AVE. LOGAN, W. VA. 25601 ARCEL-ID 18-031-1700.000	TAX DISTRICT	18-ROME TWP-FAIRL DESCRIPTION IPROVEMENTS TOTAL VA SHERILL-LINN PK S RES USE CODE 00 1, SHERILL-LINN PK S	AND S.D. LUE T/ U 500 010 U		DECEMBER		01/20/8	19	PAGE NO 2	2575 C.D.	мемо
A/R RED FACTOR 04.0546 OTH RED FACTOR 05.2538 OWNER'S NAME MAILING ADDRESS IELD, ZOLA 141 NIGHBERT AVE. LOGAN, W. VA. 25601 ARCEL-ID 18-031-1700.000	TAX DISTRICT	18-ROME TWP-FAIRL DESCRIPTION IPROVEMENTS TOTAL VA SHERILL-LINN PK S RES USE CODE 00 1,	AND S.D. UE T/ U 500 010 U 500		DECEMBER		01/20/8	19	PAGE NO 2	2575 C.D.	мемо
A/R RED FACTOR 04.0546 OTH RED FACTOR 05.2538 OWNER'S NAME MAILING ADDRESS IELD, ZOLA 141 NIGHBERT AVE. LOGAN, W. VA. 25601 ARCEL-ID 18-031-1700.000	TAX DISTRICT	18-ROME TWP-FAIRL DESCRIPTION IPROVEMENTS TOTAL VA SHERILL-LINN PK S RES USE CODE 00 1, SHERILL-LINN PK S RES USE CODE	AND S.D. LUE T/ U 500 010 500 010		DECEMBER		01/20/8	19	PAGE NO 2	2575 C.D.	MEMO
A/R RED FACTOR 04.0546 OTH RED FACTOR 05.2538 WWNER'S NAME MAILING ADDRESS FIELD, ZOLA 141 NIGHBERT AVE. LOGAN, W. VA. 25601 PARCEL-ID 18-031-1700.000 FIELD, ZOLA 141 NIGHBERT AVE. LOGAN, W. VA. 25601 FIELD, ZOLA 141 NIGHBERT AVE. LOGAN, W. VA. 25601	TAX DISTRICT	18-ROME TWP-FAIRL DESCRIPTION IPROVEMENTS TOTAL VA SHERILL-LINN PK S RES USE CODE 00 1, SHERILL-LINN PK S SHERILL-LINN PK S	AND S.D. UE T/ U 500 010  500 010  U  U		DECEMBER		01/20/8	19	PAGE NO 2	2575 C.D.	MEMO
A/R RED FACTOR 04.0546 OTH RED FACTOR 05.2538 WWNER'S NAME MAILING ADDRESS TIELD, ZOLA 141 NIGHBERT AVE. LOGAN, W. VA. 25601 PARCEL-ID 18-031-1700.000 TIELD, ZOLA 141 NIGHBERT AVE. LOGAN, W. VA. 25601 PARCEL-ID 18-031-1800.000 FIELD, ZOLA 141 NIGHBERT AVE. LOGAN, W. VA. 25601 PARCEL-ID 18-032-0100.000	TAX DISTRICT	18-ROME TWP-FAIRL DESCRIPTION IPROVEMENTS TOTAL VA SHERILL-LINN PK S RES USE CODE 00 1, SHERILL-LINN PK S RES USE CODE 00 1, SHERILL-LINN PK S RES USE CODE 00 1,	AND S.D. UE T/ U 500 010 U 500 010 U 500 010 U 500 010 0 0 0 0 0 0 0 0 0 0 0 0 0 0 0 0		DECEMBER		01/20/8	19	PAGE NO 2	2575 C.D.	MEMO
A/R RED FACTOR 04.0546 OTH RED FACTOR 05.2538 WNER'S NAME MAILING ADDRESS IELD, ZOLA 141 NIGHBERT AVE. LOGAN, W. VA. 25601 ARCEL-ID 18-031-1700.000 FIELD, ZOLA 141 NIGHBERT AVE. LOGAN, W. VA. 25601 PARCEL-ID 18-031-1800.000 FIELD, ZOLA 141 NIGHBERT AVE. LOGAN, W. VA. 25601 PARCEL-ID 18-032-0100.000 FIELD, ZOLA	TAX DISTRICT	18-ROME TWP-FAIRL DESCRIPTION IPROVEMENTS TOTAL VA SHERILL-LINN PK S RES USE CODE 00 1, SHERILL-LINN PK S RES USE CODE 00 1, SHERILL-LINN PK S SHERILL-LINN PK S	AND S.D. U 500 010 U 500 010 U 500 010 U 500 010 U 500 010		DECEMBER		01/20/8	19	PAGE NO 2	2575 C.D.	MEMO
A/R RED FACTOR 04.0546 OTH RED FACTOR 05.2538 WWNER'S NAME MAILING ADDRESS TIELD, ZOLA 141 NIGHBERT AVE. LOGAN, W. VA. 25601 PARCEL-ID 18-031-1700.000 FIELD, ZOLA 141 NIGHBERT AVE. LOGAN, W. VA. 25601 PARCEL-ID 18-031-1800.000 FIELD, ZOLA 141 NIGHBERT AVE. LOGAN, W. VA. 25601 PARCEL-ID 18-032-0100.000	TAX DISTRICT	18-ROME TWP-FAIRL DESCRIPTION IPROVEMENTS TOTAL VA SHERILL-LINN PK S RES USE CODE 00 1, SHERILL-LINN PK S RES USE CODE 00 1, SHERILL-LINN PK S RES USE CODE 00 1,	AND S.D. LUE T/ U 500 010 .U 500 010 .U 500 010 .U 500 010 .U 500 010		DECEMBER		01/20/8	19	PAGE NO 2	2575 C.D.	MEMO
A/R RED FACTOR 04.0546 OTH RED FACTOR 05.2538 WWNER'S NAME MAILING ADDRESS FIELD, ZOLA 141 NIGHBERT AVE. LOGAN, W. VA. 25601 PARCEL-ID 18-031-1700.000 FIELD, ZOLA 141 NIGHBERT AVE. LOGAN, W. VA. 25601 PARCEL-ID 18-031-1800.000 FIELD, ZOLA 141 NIGHBERT AVE. LOGAN, W. VA. 25601 PARCEL-ID 18-032-0100.000 FIELD, ZOLA 141 NIGHBERT AVE. LOGAN, W. VA. 25601 PARCEL-ID 18-032-0200.000	TAX DISTRICT	18-ROME TWP-FAIRL DESCRIPTION IPROVEMENTS TOTAL VA SHERILL-LINN PK S RES USE CODE 00 1, SHERILL-LINN PK S RES USE CODE 00 1, SHERILL-LINN PK S RES USE CODE 00 1, SHERILL-LINN PK S RES USE CODE 00 1,	AND S.D. UE T/ U 500 010 010 010 010 010 010 010		DECEMBER		01/20/8	19	PAGE NO 2	2575 C.D.	MEMO
A/R RED FACTOR 04.0546 OTH RED FACTOR 05.2538 WWNER'S NAME MAILING ADDRESS FIELD, ZOLA 141 NIGHBERT AVE. LOGAN, W. VA. 25601 PARCEL-ID 18-031-1700.000 FIELD, ZOLA 141 NIGHBERT AVE. LOGAN, W. VA. 25601 PARCEL-ID 18-031-1800.000 FIELD, ZOLA 141 NIGHBERT AVE. LOGAN, W. VA. 25601 PARCEL-ID 18-032-0100.000 FIELD, ZOLA 141 NIGHBERT AVE. LOGAN, W. VA. 25601 PARCEL-ID 18-032-0200.000	TAX DISTRICT	18-ROME TWP-FAIRL DESCRIPTION IPROVEMENTS TOTAL VA SHERILL-LINN PK S RES USE CODE 00 1, SHERILL-LINN PK S RES USE CODE 00 1, SHERILL-LINN PK S RES USE CODE 00 1, SHERILL-LINN PK S RES USE CODE 00 1,	AND S.D. UE U 500 010 0 0 0 0 0 0 0 0		DECEMBER		01/20/8	19	PAGE NO 2	2575 C.D.	MEMO
A/R RED FACTOR 04.0546 OTH RED FACTOR 05.2538 WNER'S NAME MAILING ADDRESS IELD, ZOLA 141 NIGHBERT AVE. LOGAN, W. VA. 25601 PARCEL-ID 18-031-1700.000 FIELD, ZOLA 141 NIGHBERT AVE. LOGAN, W. VA. 25601 PARCEL-ID 18-031-1800.000 FIELD, ZOLA 141 NIGHBERT AVE. LOGAN, W. VA. 25601 PARCEL-ID 18-032-0100.000 FIELD, ZOLA 141 NIGHBERT AVE. LOGAN, W. VA. 25601 PARCEL-ID 18-032-0100.000	TAX DISTRICT	18-ROME TWP-FAIRL DESCRIPTION IPROVEMENTS TOTAL VA SHERILL-LINN PK S RES USE CODE 00 1, SHERILL-LINN PK S RES USE CODE 00 1, SHERILL-LINN PK S RES USE CODE 00 1, SHERILL-LINN PK S RES USE CODE 00 1,	AND S.D. UE T/ U 500 010 0 0 0 0 0 0 0 0 0 0 0 0 0		DECEMBER		01/20/8	19	PAGE NO 2	2575 C.D.	MEMO
A/R RED FACTOR 04.0546 OTH RED FACTOR 05.2538 WNER'S NAME MAILING ADDRESS IELD, ZOLA 141 NIGHBERT AVE. LOGAN, W. VA. 25601 ARCEL-ID 18-031-1700.000 TIELD, ZOLA 141 NIGHBERT AVE. LOGAN, W. VA. 25601 PARCEL-ID 18-031-1800.000 FIELD, ZOLA 141 NIGHBERT AVE. LOGAN, W. VA. 25601 PARCEL-ID 18-032-0100.000 FIELD, ZOLA 141 NIGHBERT AVE. LOGAN, W. VA. 25601 PARCEL-ID 18-032-0200.000 FIELD, ZOLA 141 NIGHBERT AVE. LOGAN, W. VA. 25601 PARCEL-ID 18-032-0200.000 FIELD, ZOLA 141 NIGHBERT AVE. LOGAN, W. VA. 25601 PARCEL-ID 18-032-0200.000 FIELD, ZOLA 141 NIGHBERT AVE. LOGAN, W. VA. 25601 PARCEL-ID 18-032-0300.000	LAND         IM           -00-00 31         BNO. 1           0000.00A         1,010           -00-00 32         BNO. 1           0000.00A         1,010           -00-00 33         BNO. 1           0000.00A         1,010           -00-00 34         BNO. 1           0000.00A         1,010           -00-00 34         BNO. 1           0000.00A         1,010           -00-00 35         BNO. 1           0000.00A         1,010           -00-00 35         BNO. 1           0000.00A         1,010	18-ROME TWP-FAIRL DESCRIPTION IPROVEMENTS TOTAL VA SHERILL-LINN PK S RES USE CODE 00 1, SHERILL-LINN PK S RES USE CODE 00 1,	AND S.D. UE 7/ U 500 010 010 010 010 010 010 010		DECEMBER		01/20/8	19	PAGE NO 2	2575 C.D.	
A/R RED FACTOR 04.0546 OTH RED FACTOR 05.2538 WWNER'S NAME MAILING ADDRESS TIELD, ZOLA 141 NIGHBERT AVE. LOGAN, W. VA. 25601 ARCEL-ID 18-031-1700.000 TIELD, ZOLA 141 NIGHBERT AVE. LOGAN, W. VA. 25601 PARCEL-ID 18-032-0100.000 FIELD, ZOLA 141 NIGHBERT AVE. LOGAN, W. VA. 25601 PARCEL-ID 18-032-0100.000 FIELD, ZOLA 141 NIGHBERT AVE. LOGAN, W. VA. 25601 PARCEL-ID 18-032-0200.000 FIELD, ZOLA 141 NIGHBERT AVE. LOGAN, W. VA. 25601 PARCEL-ID 18-032-0300.000 FIELD, ZOLA 141 NIGHBERT AVE. LOGAN, W. VA. 25601 PARCEL-ID 18-032-0300.000	LAND         IN           -00-00 31         BNO. 1           0000.00A         1,010           -00-00 32         BNO. 1           0000.00A         1,010           -00-00 32         BNO. 1           0000.00A         1,010           -00-00 33         BNO. 1           0000.00A         1,010           -00-00 34         BNO. 1           0000.00A         1,010           -00-00 35         BNO. 1           0000.00A         1,010           -00-00 36         BNO. 1           0000.00A         1,010	18-ROME TWP-FAIRL DESCRIPTION IPROVEMENTS TOTAL VA SHERILL-LINN PK S RES USE CODE 00 1, SHERILL-LINN PK S	AND S.D. UE 7/ U 500 010 010 010 010 010 010 010		DECEMBER		01/20/8	19	PAGE NO 2	2575 C.D.	
A/R RED FACTOR 04.0546 OTH RED FACTOR 05.2538 WNER'S NAME MAILING ADDRESS IELD, ZOLA 141 NIGHBERT AVE. LOGAN, W. VA. 25601 ARCEL-ID 18-031-1700.000 IELD, ZOLA 141 NIGHBERT AVE. LOGAN, W. VA. 25601 PARCEL-ID 18-031-1800.000 IELD, ZOLA 141 NIGHBERT AVE. LOGAN, W. VA. 25601 PARCEL-ID 18-032-0100.000 FIELD, ZOLA 141 NIGHBERT AVE. LOGAN, W. VA. 25601 PARCEL-ID 18-032-0100.000 FIELD, ZOLA 141 NIGHBERT AVE. LOGAN, W. VA. 25601 PARCEL-ID 18-032-0300.000 FIELD, ZOLA 141 NIGHBERT AVE. LOGAN, W. VA. 25601 PARCEL-ID 18-032-0300.000 FIELD, ZOLA 141 NIGHBERT AVE. LOGAN, W. VA. 25601 PARCEL-ID 18-032-0300.000	TAX DISTRICT	18-ROME TWP-FAIRL DESCRIPTION IPROVEMENTS TOTAL VA SHERILL-LINN PK S RES USE CODE 00 1, SHERILL-LINN PK S RES USE CODE	AND S.D. UE 7/ U 500 010 010 010 010 010 010 010	XXES CHARGED	DECEMBER		01/20/8	19	PAGE NO 2	2575 C.D.	
A/R RED FACTOR 04.0546 OTH RED FACTOR 05.2538 OWNER'S NAME MAILING ADDRESS IELD, ZOLA 141 NIGHBERT AVE. LOGAN, W. VA. 25601 ARCEL-ID 18-031-1700.000 IELD, ZOLA 141 NIGHBERT AVE. LOGAN, W. VA. 25601 PARCEL-ID 18-031-1800.000 FIELD, ZOLA 141 NIGHBERT AVE. LOGAN, W. VA. 25601 PARCEL-ID 18-032-0100.000 FIELD, ZOLA 141 NIGHBERT AVE. LOGAN, W. VA. 25601 PARCEL-ID 18-032-0200.000 FIELD, ZOLA 141 NIGHBERT AVE. LOGAN, W. VA. 25601 PARCEL-ID 18-032-0300.000 FIELD, ZOLA 141 NIGHBERT AVE. LOGAN, W. VA. 25601 PARCEL-ID 18-032-0300.000 FIELD, ZOLA 141 NIGHBERT AVE. LOGAN, W. VA. 25601 PARCEL-ID 18-032-0300.000 FIELD, ZOLA 141 NIGHBERT AVE. LOGAN, W. VA. 25601 PARCEL-ID 18-032-0400.000	LAND         IM           -00-00 31         BNO. 1           0000.00A         1,010           -00-00 32         BNO. 1           0000.00A         1,010           -00-00 33         BNO. 1           0000.00A         1,010           -00-00 33         BNO. 1           0000.00A         1,010           -00-00 34         BNO. 1           0000.00A         1,010           -00-00 35         BNO. 1           0000.00A         1,010           -00-00 35         BNO. 1           0000.00A         1,010           -00-00 36         BNO. 1           0000.00A         1,010           -00-00 36         BNO. 1           0000.00A         1,130	18-ROME TWP-FAIRL DESCRIPTION IPROVEMENTS TOTAL VA SHERILL-LINN PK S RES USE CODE 00 1, SHERILL-LINN PK S	AND S.D. UE 7/ U 500 010 010 500 010 010 010 010		DECEMBER		01/20/8	19	PAGE NO 2	2575 C.D.	
A/R RED FACTOR 04.0546 OTH RED FACTOR 05.2538 WNER'S NAME MAILING ADDRESS IELD, ZOLA 141 NIGHBERT AVE. LOGAN, W. VA. 25601 ARCEL-ID 18-031-1700.000 TIELD, ZOLA 141 NIGHBERT AVE. LOGAN, W. VA. 25601 PARCEL-ID 18-032-0100.000 FIELD, ZOLA 141 NIGHBERT AVE. LOGAN, W. VA. 25601 PARCEL-ID 18-032-0100.000 FIELD, ZOLA 141 NIGHBERT AVE. LOGAN, W. VA. 25601 PARCEL-ID 18-032-0200.000 FIELD, ZOLA 141 NIGHBERT AVE. LOGAN, W. VA. 25601 PARCEL-ID 18-032-0300.000 FIELD, ZOLA 141 NIGHBERT AVE. LOGAN, W. VA. 25601 PARCEL-ID 18-032-0400.000	LAND         IM           -00-00 31         BNO. 1           0000.00A         1,010           -00-00 32         BNO. 1           0000.00A         1,010           -00-00 33         BNO. 1           0000.00A         1,010           -00-00 34         BNO. 1           0000.00A         1,010           -00-00 34         BNO. 1           0000.00A         1,010           -00-00 35         BNO. 1           0000.00A         1,010           -00-00 36         BNO. 1           0000.00A         1,130           -00-00 37         BNO. 1           0000.00A         1,130	18-ROME TWP-FAIRL DESCRIPTION IPROVEMENTS TOTAL VA SHERILL-LINN PK S RES USE CODE 00 1, SHERILL-LINN PK S RES USE CODE	AND S.D. UE 7/ U 500 010 010 500 010 0 500 010 0 0 0 0 0 0 0 0 0 0 0 0 0		DECEMBER		01/20/8	19	PAGE NO 2	2575 C.D.	
A/R RED FACTOR 04.0546 OTH RED FACTOR 05.2538 WNER'S NAME MAILING ADDRESS IELD, ZOLA 141 NIGHBERT AVE. LOGAN, W. VA. 25601 ARCEL-ID 18-031-1700.000 IELD, ZOLA 141 NIGHBERT AVE. LOGAN, W. VA. 25601 ARCEL-ID 18-031-1800.000 IELD, ZOLA 141 NIGHBERT AVE. LOGAN, W. VA. 25601 ARCEL-ID 18-032-0100.000 IELD, ZOLA 141 NIGHBERT AVE. LOGAN, W. VA. 25601 ARCEL-ID 18-032-0200.000 FIELD, ZOLA 141 NIGHBERT AVE. LOGAN, W. VA. 25601 PARCEL-ID 18-032-0300.000 FIELD, ZOLA 141 NIGHBERT AVE. LOGAN, W. VA. 25601 PARCEL-ID 18-032-0400.000 FIELD, ZOLA 141 NIGHBERT AVE LOGAN, W. VA. 25601 PARCEL-ID 18-032-0400.000 FIELD, ZOLA 141 NIGHBERT AVE LOGAN, W. VA. 25601 PARCEL-ID 18-032-0400.000	TAX DISTRICT	18-ROME TWP-FAIRL DESCRIPTION IPROVEMENTS TOTAL VA SHERILL-LINN PK S RES USE CODE 00 1, SHERILL-LINN PK S RES USE CODE	AND S.D. U  S  O  O  O  O  O  O  O  O  O  O  O  O		DECEMBER		01/20/8	19	PAGE NO 2	2575 C.D.	
A/R RED FACTOR 04.0546 OTH RED FACTOR 05.2538 WNER'S NAME MAILING ADDRESS IELD, ZOLA 141 NIGHBERT AVE. LOGAN, W. VA. 25601 ARCEL-ID 18-031-1700.000 IELD, ZOLA 141 NIGHBERT AVE. LOGAN, W. VA. 25601 ARCEL-ID 18-031-1800.000 IELD, ZOLA 141 NIGHBERT AVE. LOGAN, W. VA. 25601 ARCEL-ID 18-032-0100.000 IELD, ZOLA 141 NIGHBERT AVE. LOGAN, W. VA. 25601 ARCEL-ID 18-032-0200.000 IELD, ZOLA 141 NIGHBERT AVE. LOGAN, W. VA. 25601 ARCEL-ID 18-032-0300.000	TAX DISTRICT	18-ROME TWP-FAIRL DESCRIPTION IPROVEMENTS TOTAL VA SHERILL-LINN PK S RES USE CODE 00 1, SHERILL-LINN PK S	AND S.D. U 5000 0100 5000 1300 1300 1300 1300 1300 1300 1300 1300 1300 1300 1300 1300 1300 1300 1300 1300 1300 1300 1300 1300 130 13		DECEMBER		01/20/8	19	PAGE NO 2	2575 C.D.	
A/R RED FACTOR 04.0546 OTH RED FACTOR 05.2538 WNER'S NAME MAILING ADDRESS IELD, ZOLA 141 NIGHBERT AVE. LOGAN, W. VA. 25601 ARCEL-ID 18-031-1700.000 IELD, ZOLA 141 NIGHBERT AVE. LOGAN, W. VA. 25601 ARCEL-ID 18-032-0100.000 IELD, ZOLA 141 NIGHBERT AVE. LOGAN, W. VA. 25601 ARCEL-ID 18-032-0100.000 IELD, ZOLA 141 NIGHBERT AVE. LOGAN, W. VA. 25601 ARCEL-ID 18-032-0200.000	TAX DISTRICT LAND IN -00-00 31 BNO. 1 0000.00A 1,010 -00-00 32 BNO. 1 0000.00A 1,010 -00-00 33 BNO. 1 0000.00A 1,010 -00-00 34 BNO. 1 0000.00A 1,010 -00-00 35 BNO. 1 0000.00A 1,010 -00-00 35 BNO. 1 0000.00A 1,010 -00-00 35 BNO. 1 0000.00A 1,010 -00-00 35 BNO. 1 0000.00A 1,010	18-ROME TWP-FAIRL DESCRIPTION IPROVEMENTS TOTAL VA SHERILL-LINN PK S RES USE CODE 00 1, SHERILL-LINN PK S RES USE CODE	AND S.D. UE 7/ U 5000 0100 5000		DECEMBER		01/20/8	19	PAGE NO 2	2575 C.D.	
A/R RED FACTOR 04.0546 OTH RED FACTOR 05.2538 WNER'S NAME MAILING ADDRESS IELD, ZOLA 141 NIGHBERT AVE. LOGAN, W. VA. 25601 ARCEL-ID 18-031-1700.000 IELD, ZOLA 141 NIGHBERT AVE. LOGAN, W. VA. 25601 ARCEL-ID 18-032-0100.000 IELD, ZOLA 141 NIGHBERT AVE. LOGAN, W. VA. 25601 ARCEL-ID 18-032-0100.000 IELD, ZOLA 141 NIGHBERT AVE. LOGAN, W. VA. 25601 ARCEL-ID 18-032-0200.000 IELD, ZOLA 141 NIGHBERT AVE. LOGAN, W. VA. 25601 ARCEL-ID 18-032-0400.000	TAX DISTRICT LAND IN -00-00 31 BNO. 1 0000.00A 1,010 -00-00 32 BNO. 1 0000.00A 1,010 -00-00 33 BNO. 1 0000.00A 1,010 -00-00 34 BNO. 1 0000.00A 1,010 -00-00 35 BNO. 1 0000.00A 1,010 -00-00 36 BNO. 1 0000.00A 1,130 -00-00 38 BNO. 1 0000.00A 1,130	18-ROME TWP-FAIRL DESCRIPTION IPROVEMENTS TOTAL VA SHERILL-LINN PK S RES USE CODE 00 1, SHERILL-LINN PK S RES USE CODE	AND S.D. UE  U  500  010  500  010  500  010  500  010  500  010  500  010  500  010  500  010  500  010  500  010  500  130  500 130  50  10  10  10  10  10  10  10  10  1		DECEMBER		01/20/8	19	PAGE NO 2	2575 C.D.	
A/R RED FACTOR 04.0546 OTH RED FACTOR 05.2538 WNER'S NAME MAILING ADDRESS IELD, ZOLA 141 NIGHBERT AVE. LOGAN, W. VA. 25601 ARCEL-ID 18-031-1700.000 IELD, ZOLA 141 NIGHBERT AVE. LOGAN, W. VA. 25601 ARCEL-ID 18-031-1800.000 IELD, ZOLA 141 NIGHBERT AVE. LOGAN, W. VA. 25601 ARCEL-ID 18-032-0100.000 IELD, ZOLA 141 NIGHBERT AVE. LOGAN, W. VA. 25601 ARCEL-ID 18-032-0200.000 FIELD, ZOLA 141 NIGHBERT AVE. LOGAN, W. VA. 25601 PARCEL-ID 18-032-0300.000 FIELD, ZOLA 141 NIGHBERT AVE. LOGAN, W. VA. 25601 PARCEL-ID 18-032-0400.000 FIELD, ZOLA 141 NIGHBERT AVE LOGAN, W. VA. 25601 PARCEL-ID 18-032-0400.000 FIELD, ZOLA 141 NIGHBERT AVE LOGAN, W. VA. 25601 PARCEL-ID 18-032-0500.000 FIELD, ZOLA 141 NIGHBERT AVE LOGAN, W. VA. 25601 PARCEL-ID 18-032-0600.000	LAND         IM           -00-00 31 BNO. 1 0000.00A         1,010           -00-00 32 BNO. 1 0000.00A         1,010           -00-00 33 BNO. 1 0000.00A         1,010           -00-00 34 BNO. 1 0000.00A         1,010           -00-00 35 BNO. 1 0000.00A         1,010           -00-00 35 BNO. 1 0000.00A         1,010           -00-00 35 BNO. 1 0000.00A         1,010           -00-00 36 BNO. 1 0000.00A         1,130           -00-00 37 BNO. 1 0000.00A         1,130           -00-00 38 BNO. 1 0000.00A         1,130           -00-00 39 BNU. 1 0000.00A         1,130	18-ROME TWP-FAIRL DESCRIPTION IPROVEMENTS TOTAL VA SHERILL-LINN PK S RES USE CODE 00 1, SHERILL-LINN PK S RES USE CODE	AND S.D.         LUE       1         5000		DECEMBER		01/20/8	19	PAGE NO 2	2575 C.D.	
A/R RED FACTOR 04.0546 OTH RED FACTOR 05.2538 WNER'S NAME MAILING ADDRESS IELD, ZOLA 141 NIGHBERT AVE. LOGAN, W. VA. 25601 ARCEL-ID 18-031-1700.000 IELD, ZOLA 141 NIGHBERT AVE. LOGAN, W. VA. 25601 ARCEL-ID 18-031-1800.000 IELD, ZOLA 141 NIGHBERT AVE. LOGAN, W. VA. 25601 ARCEL-ID 18-032-0100.000 IELD, ZOLA 141 NIGHBERT AVE. LOGAN, W. VA. 25601 ARCEL-ID 18-032-0200.000 FIELD, ZOLA 141 NIGHBERT AVE. LOGAN, W. VA. 25601 PARCEL-ID 18-032-0300.000 FIELD, ZOLA 141 NIGHBERT AVE. LOGAN, W. VA. 25601 PARCEL-ID 18-032-0400.000 FIELD, ZOLA 141 NIGHBERT AVE LOGAN, W. VA. 25601 Y PARCEL-ID 18-032-0400.000 FIELD, ZOLA 141 NIGHBERT AVE LOGAN, W. VA. 25601 Y PARCEL-ID 18-032-0400.000	LAND         IM           -00-00 31 BNO. 1 0000.00A         1,010           -00-00 32 BNO. 1 0000.00A         1,010           -00-00 33 BNO. 1 0000.00A         1,010           -00-00 34 BNO. 1 0000.00A         1,010           -00-00 35 BNO. 1 0000.00A         1,010           -00-00 35 BNO. 1 0000.00A         1,010           -00-00 35 BNO. 1 0000.00A         1,010           -00-00 36 BNO. 1 0000.00A         1,130           -00-00 37 BNO. 1 0000.00A         1,130           -00-00 38 BNO. 1 0000.00A         1,130           -00-00 39 BNU. 1 0000.00A         1,130	18-ROME TWP-FAIRL DESCRIPTION IPROVEMENTS TOTAL VA SHERILL-LINN PK S RES USE CODE 00 1, SHERILL-LINN PK S	AND S.D.         LUE       1         5000		DECEMBER		01/20/8	19	PAGE NO 2	2575 C.D.	



.

		18-ROME TWP-FAIRLAND	3.0.			01/20/	/89	TEREST RATE PAGE NO		
OWNER'S NAME MAILING ADDRESS		DESCRIPTION MPROVEMENTS TOTAL VALUE	TAXES CHARGED	DECEMBER TAXES	PENALTY	JUNE	PENALTY		C.D.	МЕМО
								DELINGUENT	DATE	MEMO
IELD, ZOLA 141 NIGHBERT AVE B	-00-00 40 3	SHERILL-LINN PK SU								
		RES USE CODE 500								
	1,010	00 1,010								
					No.					
IELD, ZOLA 141 NIGHBERT AVE B	-00-00 41 5 3ND. 1	SHERILL-LINN PK SU				•••••	••••••	•••••		
LOGAN, W. VA. 25601 ARCEL-ID 18-032-0900.000	0000.00A	RES USE CODE 500								
STAR STAR STAR	1,050			-						
IELD, CHARLES D. & ZOLA	-00-00 42	SHERILL-LINN PK SU								
LUGAN, W. VA. B	3NO. 1	RES USE CODE 500								
ANGEL TO TO OSE TOTOT										
	1,050	00 1,050								
IELD, ZOLA	-00-00 43	SHERILL-LINN PK SU	•••••							
LOGAN , W. VA. 25601	3NO. 1	and the second se								
ARCEL-ID 18-032-1100.000	1,050									
IELD, ZOLA	-00-00 44 5	SHERILL-LINN PK SU	•••••					•••••	• • • • • • •	
	0000.00A	RES USE CODE 500		-						
ARUEL-10 10-052 1200000	1,050	00 1,050								
TELD. 2014										
141 NIGHBERT AVE	SD NO 1	SHERILL-LINN PK				Part and				
ARCEL-ID 18-032-1300.000	0000.00A	RES USE CODE 500					100			
	1,050	00 1,050				A PUPET	a start	Circles of		
		SHERILL-LINN PK SU								
	3NO. 1	NAMES AND DESCRIPTION OF TAXABLE PARTY.		A STATEMENT	ALTERNA	The second second		and the second		
ARCEL-ID 18-032-1400.000	1,050						100000			
	1,050	00 1,050						and the second		
		SHERILL-LINN PK SU	•••••	••••••						
LOGAN, W. VA. 25601	3NO. 1 0000.00A	RES USE CODE 500		-			-			
ARCEL-ID 18-032-1500.000	1,050	00 1,050	and a start of the			12201222	1000	100.000		
USSER, KAREN E.		SHERILL-LINN PK SU								
C/O BANCOHIO MORTGAGE COM.	0000.00A	RES USE CODE 500								
51 NORTH HIGH STREET COLUMBUS, OHIO 43251	420	00 420		ALL AND		E Called				
						-22				
				A CONTRACT						
			1		-			-		1.5
									0	D
			-							
							the ball of the party of the			
• •									6	
TAX RATE 3 A/R RED FACTOR 04.0546	LAWRENCE	COUNTY REA	AND DUPLICA OF REAL					TAX YEAR		
A/R RED FACTOR 04.0546	AX DISTRICT	COUNTY REA 18-ROME TWP-FAIRLAND	EAL ESTATE TAXES AND S	SPECIAL ASSES		01/20/	INTE /89	PAGE NO	2577	
A/R RED FACTOR 04.0546	AX DISTRICT	COUNTY REA	EAL ESTATE TAXES AND S					PAGE NO	2577 C.D.	мемо
A/R RED FACTOR 04.0546 OTH RED FACTOR 05.2538 TA	AX DISTRICT	COUNTY REA 18-ROME TWP-FAIRLAND DESCRIPTION	EAL ESTATE TAXES AND S S.D.	SPECIAL ASSES	ESSMENTS	01/20/	/89	TEREST RATE PAGE NO	2577 C.D.	мемо
A/R RED FACTOR 04.0546 OTH RED FACTOR 05.2538 TA OWNER'S NAME MAILING ADDRESS	AX DISTRICT	COUNTY REA 18-ROME TWP-FAIRLAND DESCRIPTION	EAL ESTATE TAXES AND S S.D.	SPECIAL ASSES	ESSMENTS	01/20/	/89	TEREST RATE PAGE NO	2577 C.D.	мемо
A/R RED FACTOR 04.0546 OTH RED FACTOR 05.2538 TA OWNER'S NAME MAILING ADDRESS PARCEL- ID 18-032-1600.000	AX DISTRICT	COUNTY REA 18-ROME TWP-FAIRLAND DESCRIPTION MPROVEMENTS TOTAL VALUE	EAL ESTATE TAXES AND S S.D.	SPECIAL ASSES	ESSMENTS	01/20/	/89	TEREST RATE PAGE NO	2577 C.D.	мемо
A/R RED FACTOR 04.0546 OTH RED FACTOR 05.2538 TA OWNER'S NAME MAILING ADDRESS PARCEL- ID 18-032-1600.000 MUSSER, KAREN E.	AX DISTRICT	COUNTY REA 18-ROME TWP-FAIRLAND DESCRIPTION	EAL ESTATE TAXES AND S S.D.	SPECIAL ASSES	ESSMENTS	01/20/	/89	TEREST RATE PAGE NO	2577 C.D.	мемо
A/R RED FACTOR 04.0546 OTH RED FACTOR 05.2538 TA OWNER'S NAME MAILING ADDRESS PARCEL- ID 18-032-1600.000 MUSSER, KAREN E. 010 C/O BANCOHIO MORTGAGE COM.	AX DISTRICT 1	COUNTY REA 18-ROME TWP-FAIRLAND DESCRIPTION MPROVEMENTS TOTAL VALUE	EAL ESTATE TAXES AND S S.D. TAXES CHARGED	SPECIAL ASSES	ESSMENTS	01/20/	/89	TEREST RATE PAGE NO	2577 C.D.	МЕМО
A/R RED FACTOR 04.0546 OTH RED FACTOR 05.2538 TA OWNER'S NAME MAILING ADDRESS PARCEL- ID 18-032-1600.000 MUSSER, KAREN E. 010 C/O BANCOHIO MORTGAGE COM. 51 NORTH HIGH SIREEI COLUMBUS, OHIO 43251	AX DISTRICT 1 LAND IM -00-00 49 5 BND. 1 0000.00A 1,010	COUNTY REA 18-ROME TWP-FAIRLAND DESCRIPTION MPROVEMENTS TOTAL VALUE SHERILL-LINN PK SU RES USE CODE 510 9,140 10,150	EAL ESTATE TAXES AND S S.D. TAXES CHARGED	SPECIAL ASSES	ESSMENTS	01/20/	/89	TEREST RATE PAGE NO	2577 C.D.	мемо
A/R RED FACTOR 04.0546 OTH RED FACTOR 05.2538 TA OWNER'S NAME MAILING ADDRESS PARCEL- ID 18-032-1600.000 MUSSER, KAREN E. 010 C/O BANCOHIO MORTGAGE COM. 51 NORTH HIGH STREET COLUMBUS, OHIO 43251	AX DISTRICT 1 LAND IM -00-00 49 5 BND. 1 0000.00A 1,010	COUNTY REA 18-ROME TWP-FAIRLAND DESCRIPTION MPROVEMENTS TOTAL VALUE SHERILL-LINN PK SU RES USE CCDE 510 9,140 10,150 ALUE LISTED BELOW	EAL ESTATE TAXES AND S S.D. TAXES CHARGED	SPECIAL ASSES	ESSMENTS	01/20/	/89	TEREST RATE PAGE NO	2577 C.D.	MEMO

USSER, KAREN E.		SHERILL-LINN PK						
010 C/O BANCOHIO MORTGAGE COM.	BND. 1	RES USE CODE	500					
51 NORTH HIGH STREET	The case of the ca							
COLUMBUS, OHIO 43251	420	00	420					
ARCEL-ID 18-032-1800.000								
ANGLE TO TO TO THE FILL				-				
		· · · · · · · · · · · · · · · · · · ·						
YERS, OWEN A. & VICKI		SHERILL-LINN PK	50					
O DWEN & VICKY MYERS	BNO. 1	DES USE CODE	500	and the second se		A PROPERTY AND A PROPERTY		
RT. 2 BOX 212								
PROCTORVILLE, OHIO 45669	1.010	00	1.010					
ARCEL-ID 18-033-0100.000	1,010	00	11010					
					•••••			
YERS. OWEN A. & VICKI	-00-00 52 3	SHERILL-LINN PK	SU					
JO OWEN & VICKY MYERS	BNO. 1		610					
RT. 2 BOX 212		RES USE CODE	510		Contraction of the second			
PROCTORVILLE, OHIO 45669								
ARCEL-ID 18-033-0200.000	1,330	15,100 1	6,430					
	HOMESITE VAL	LUE LISTED BELO	6 430					
	1,330	15,100 1	0,430					
COPER, DAVID DEAN &	-00-00 53	SHERILL-LINN PK	SU					
AULA LYNN	BNO. 1							
063	A00.0000	RES USE CODE	510		and the second second			
RT. 2 BOX 213	1.010	12,800 1	3,810	11 1 1 1 1 1 1 1 1 1 1 1 1 1 1 1 1 1 1		C. M. C.		
PROCTORVILLE, OHIO ARCEL-ID 18-033-0300.000	HOMESITE VAL	LUE LISTED BELO	W					
ARCEL-10 18-033-0500.000	1.010	12.800 1	3,810					
DEAN, DAVID & COOPER, PAULA	UNION ROME S	UB SEWER ASSESS	MEN					
PT 2 BOX 213	T		500			- 10 12 / 13 Em		
PROCTORVILLE, OHIO 45669	13-12-21-21	RES USE CODE	, ,,,,,,,,,,,,,,,,,,,,,,,,,,,,,,,,,,,,,	in the second	NEW COLOR OF STREET			
ARCEL-ID 18-033-0300.222	00	00	00					
	00	00			1			
				•••••				
COOPER, DAVID DEAN &	-00-00 54	SHERILL-LINN PK	, su		Sug Sules			
PAULA LYNN	0.00 1			Called and a surround		a terr from the second		
063	A00.0000	RES USE CODE	500					
RT. 2 BOX 213	7 7 7 8 8 8 6 1	00	1.010	And a state of the	NICOLOGICA COLONI			
PROCTORVILLE. OHIO	1,010	00	1,010	The second second				
	-00-00 55	SHERILL-LINN PK	SU	and the second second		and the second se		
COOPER, DAVID DEAN &	040 1			THE R. L. S. MONTH				
PAULA LYNN	0000.00A	RES USE CODE	500					
063	0000.001						11	
			1 - 1 - 1 - 1 - 1 - 1 - 2 - 2 - 2 - 2 -					
			Carlo State Carlo	A SHARE SHARES		Ciller - Charles		
							ii	

OWNER'S NAME	TAX DISTRICT					01	/20/89	PAGE NO 25	78
MAILING ADDRESS	LAND	DESCRIPTION IPROVEMENTS	TOTAL VALUE	TAXES CHARGED	DECEMBER TAXES	PENALTY JUN TAXE	E PENALTY		C.D. MEMO
RT. 2 BOX 213					1.				
PROCTORVILLE, OHIO ARCEL-ID 18-033-0500.000	1,010	00	1,010						
EAN, DAVID & COOPER, PAULA L. RT 2 BOX 213	UNION ROME S	UB SEWER AS	SESSMEN	••••••	••••	•••••			
PROCTORVILLE, OHIO 45669 ARCEL-ID 18-033-0500.222		RES USE	CODE 500						
NICEL 10 10 000 00000222	00	00	00		-				
ANGE, GARY AND JOANN	-00-00 56								
	BNO. 1	RES USE	CONTRACTOR OF THE PARTY OF THE						••••
ARCEL-ID 18-033-0600.000		00							
ANGE, GARY C. & JOANN RT. 2 BOX 214	-00-00 57 BND 1	SHERILL-LIN	N PK SU	•••••••••••••••••••••••	•••••••••••••••••••••••••••••••••••••••	••••••	•••••		••••
PROCTORVILLE, OHIO ARCEL-ID 18-033-0700.000		RES USE	CODE 500					-	
	1,010	00	1.010						
ANGE, GARY C. & JDANN	-00-00 58	SHERILL-LIN	N PK SU						
RT. 2 BOX 214 PROCTORVILLE, OHIO	BND. 1 0000.00A								
ARCEL-ID 18-033-0800.000		18,420	19,550		3				
	HOMESITE VA	LUE LISTED							
OWERS, KENNETH E. II AND KIME	-00-00 59			••••••	••••	••••••			
013	BNO. 1 0000.00A	RES USE							
C/O CITYFED MORTGAGE COMPANY ATTM TAX DEPARTMENT	1,010		12,710						
30 WARDER STREET SPRINGFIELD, OHIO 45501	HOMESITE VAL		BELOW 12,710						
ARCEL-ID 18-033-0900.000								C. Classe	
	-00-00 60 BNO. 1	SHERILL-LIN	N PK SU						
013 C/O CITYFED MORTGAGE COMPANY		RES USE	10.422 10 10 10 10						
ATTM TAX DEPARTMENT 30 WARDER STREET	1,010	00	1,010						
SPRINGFIELD, OHIO 45501 ARCEL-ID 18-033-1000.000								1999	
OWERS, KENNETH E.II AND KIMBE	-00-00 61	SHERILL-LIN	N PK SU	••••••	••••	•••••	•••••	••••••	••••
013	BND. 1 0000.00A	RES USE	CODE 500				18 3 19		
C/O CITYFED MORTGAGE COMPANY ATTM TAX DEPARTMENT	1,010	00	1,010						
30 WARDER STREET SPRINGFIELD, OHIO 45501									
ARCEL-ID 18-033-1100.000									
TEWART, MICHAEL D. & DOROTHY RT. 2 BOX 196	-00-00 62 BNO. 1	SHERILL-LIN	N PK SU						
									2
6				-					
TAX RATE 3				D DUPLICA OF REA				TAX YEAR 19	38
A/R RED FACTOR 04.0546 OTH RED FACTOR 05.2538	LAWRENCE TAX DISTRICT			D. ESTATE TAXES AND	SPECIAL ASSES	OI.	120/89	PAGE NO 25	19
OWNER'S NAME MAILING ADDRESS	No. of Concession	DESCRIPTION		TAXES CHARGED	DECEMBER TAXES	PENALTY JUNE	S PENALTY		
MAILING ADDRESS	LAND IN	PROVEMENTS	TOTAL VALUE		TALES	TARE			
PROCTORVILLE, OHIO 45669-000	A00.0000	RES USE	CODE 500						
PARCEL-ID 18-033-1200.000	1,010	00	1,010						
STEWART, MICHAEL D. & DOROTHY	-00-00 (2	SHEPTIL	N PK SU					••••••	•••
RT. 2 BOX 196 PROCTORVILLE, OHIO 45669-000	BNO. 1								
PROCTORVILLE, OHIO 45669-000 PARCEL-ID 18-033-1300.000	0000.004	NES USE	500L 500				11 12 12		
ANGLE ID IC 055 ISCOUCCO	1,010	00	1,010						

PROCTORVILLE, OHIO 45669-000 ARCEL-ID 18-033-1400.000	1,010 00	1,010			
	-00-00 45 SHERILL-LINN P	к си	•••••••••••••••••••••••••••••••••••••••	•••••	
TEWART, MICHAEL D. δ GROTHY E.	-00-00 65 SHERILL-LINN P	K 30			
RT. 2 BOX 196	0000.00A RES USE COD	E 500			
PROCTORVILLE OHIO 45669-000					
ARCEL-ID 18-033-1500.000	1,010 00	1,010			
			• • • • • • • • • • • • • • • • • • • •	•••••	•••••
ORRISON, PHYLLIS	-00-00 66 SHEKILL-LINN P	K SU			
C BOX 903	BND. 1	E 500			
PROCTORVILLE, OHIO 45669	0000.00A RES USE COL	500			
ARCEL-ID 18-033-1600.000	1,010 00	1,010			
	-00-00 67 SHERILL-LINN P	K SU			
	BNO. 1				
P.C. BOX 803 PROCTORVILLE, OHIO 45669	0000.00A RES USE COL	E 500			
ARCEL-ID 18-033-1700.000		THE REAL PROPERTY OF THE PROPERTY OF THE REAL PROPE			
	1,010 00	1,010			
			••• •••••• •••• •••••		
COK, DENNIS K. AND VERALETTE	-00-00 68 SHERILL-LINN F	K SU			
P.C. BOX 144	0000.00A RES USE COL				
PROCIORVILLE, OHIO 45669 ARCEL-ID 18-033-1800.000	1,010 00	1,010	a assessment and a		
ANULL IN IN THE STATE					
	00 00 60 SHEDILL-LINN 6	K SU			
OOK, DENNIS K. AND VERALETTA	PNO 1				
P.C. BOX 144	0000.00A RES USE COL	E 510			
PROCIORVILLE, OHIO 45669		and the second se			
	1,010 11,740 HOMESITE VALUE LISTED BEL	0W			
the second s	1.010 11.740	12,750			
			•••••••••••••••••••••••••••••••••••••••		
INDR. CHARLES ALFRED & LINDA	-00-00 10 SHERIEL ETHE	yK 20			
RT. 2 BOX 193 PROCTORVILLE, OHIO 45669-000	BNO. 1 RES USE COL	DE 510			
PROCTORVILLE, OHIO 45669-000					
ARCEL-ID 18-034-0200.000	1,130 14,860	15,990			
	HOMESITE VALUE LISTED BE	.0W 15,990			
	1,130 14,860				
					1.1.1



Average Realing         Description         Average Realing         Description         Description <th></th> <th>LAWRENCE AX DISTRICT</th> <th>18-ROME TWP-FA</th> <th>IRLAND</th> <th>AND DUPLICATE OF REAL AL ESTATE TAXES AND S S.D.</th> <th>PECIAL ASSE</th> <th>SSMENTS</th> <th></th> <th>TAX YEAR 19 NTEREST RATE PAGE NO 25</th> <th></th>		LAWRENCE AX DISTRICT	18-ROME TWP-FA	IRLAND	AND DUPLICATE OF REAL AL ESTATE TAXES AND S S.D.	PECIAL ASSE	SSMENTS		TAX YEAR 19 NTEREST RATE PAGE NO 25	
NUMBER CONTRACT STATE         Non-operation of the state of the	OWNER'S NAME MAILING ADDRESS	LAND		L VALUE	TAXES CHARGED	DECEMBER TAXES	PENALTY		TOTAL	C.D.
MARCELAND LAST, OND         0000-000 A         ALSD USE COSE 900         0         1         1         0         1         1         1         1         1         1 <th1< th=""> <th1< th=""> <th1< th=""> <th1< th=""></th1<></th1<></th1<></th1<>									DELINQUENT	
PARCENT LLA - DUID	INCR, CHARLES ALFRED & LINDA	-00-00 71	SHERILL-LINN P	K SU		••••••	••••••••••			
11.120         0.0         1.120         0.0         1.120           000000 MORRET L - AND CARCE, X = 20 SUC AD ADE, MACELET D 12-03-000 AD ADE 200 SUC CODE 500 HIGH 200 SUC ADE 200 HIGH 200 SUC AD	PROCTORVILLE, OHIO		RES USE COD	E 500	CONTRACTOR OF STREET					
UNISON RESET L & AD C ARUY, 	ARCEL-10 18-034-0300.000	1,130	00	1,130					-	
M1 2.8 COL 196, 200, 300       M013, 304       ALS USE CODE 510       M013, 304       ALS USE CODE 510         MEDITING SALE       M013, 304       ALS USE CODE 510       M013, 304       ALS USE CODE 510         MEDITING SALE       M013, 304       ALS USE CODE 510       M013, 304       ALS USE CODE 510         M013, M014, B. 2 COMMUNICATION OF 500       M013, 304       ALS USE CODE 510       M013, 304         M014, B. 2 COLA DEL       M013, 304       ALS USE CODE 510       M013, 304         M014, B. 2 COLA DEL       M013, 304       ALS USE CODE 510       M013, 304         M014, B. 2 COLA DEL       M013, 304       ALS USE CODE 510       M014, 304         M014, M14, B. 2 COMMUNICATION OF 500       M014, 104       M014, 104       M014, 104         M014, M14, B. 2 COMMUNICATION OF 500       M014, 104       M014, 104       M014, 104         M014, M14, B. 2 COMMUNICATION OF 500       M014, 104       M014, 104       M014, 104         M014, M14, B. 2 COMMUNICATION OF 500       M014, 104       M014, 104       M014, 104         M014, M14, M14, M14, M14, M14, M14, M14, M										
MECHONICLES ONIO         March 100 15-564         March 100 15-100 11/2 (0) 11/	•	-00-00 72 BNO. 1	SHERILL-LINN P	K SU				•••••	•••••••••••••••••••••••••••••••••••••••	••••
HORE THE YAUGE LISTO BALLOW         HORE THE YAUGE LISTO BALLOW         HORE THE YAUGE LISTO BALLOW           CHARGA, ROBERT L. & CARLEN HARDOW         DODO TO SHORE LICE LINE YR SU MOCTAVILLES ONLO SALADAR MOCTAVILLES O	PROCTORVILLE, OHIO 45669			E 510						
1-1010       13-20       14-20       14-20       14-20         1-1010       13-20       14-20       14-20       14-20       14-20         1-1010       13-20       14-20       14-20       14-20       14-20         1-1010       5560       13-30       15-30       15-30       15-30       15-30         1-1010       13-30       00       1.010       15-30       15-30       15-30       15-30         1-1010       13-30       00       1.010       15-30		1,010 HOMESITE V	13,220	14,230						
CHASDR, PROEET L & CARDAN PROCTOR ULL & COLLA DA, PROCTOR ULL & COLLA		1,010	13,220	14,230						
Bit 2, 00X, 195, 20A, 00X, 30X, 20X, 20X, 20X, 20X, 20X, 20X, 20X, 2	CHNSON, ROBERT L. & CAROLYN J	-00-00 73	SHERILL-LINN P	k su			••••••••••	•••••	•••••••••••••••••••••••••••••••••••••••	
ARCEL-10       10-00       1.010       00       1.010       00       1.010         TEXART, RICHAEL D. C DOROTHY ARCEL-10       -00-00 74 SHERALL-LINK PK 30       000-1       00       1.010       000-1         ARCEL-10       11-00 MILE       000-1       00-00 MILE       000-0       000-1       000-1         ARCEL-10       11-00 MILE       000-1       00-00 MILE       000-0       000-1       000-0         ARCEL-10       11-00 MILE       000-0       00-0       000-0       00-0       000-0       00-0       00-0       00-0       00-0       00-0       00-0       00-0       00-0       00-0       00-0 <td< td=""><td>RT. 2 BOX 194 ZOLA DR.</td><td></td><td>RES USE COD</td><td>E 500</td><td></td><td></td><td></td><td></td><td></td><td></td></td<>	RT. 2 BOX 194 ZOLA DR.		RES USE COD	E 500						
TEXAR, BICKBEL D. & CONDITY MACLE-10 18-030-000         -00-00 74 SHERLL-LINN PK SU 0000-000         -00-00 74 SHERLL-LINN PK SU 10-00 18-8100 19-820 10-00 19 SHERLL-LINN PK SU 0000-000         -00-00 74 SHERLL-LINN PK SU 0000-000         -00-00 74 SHERLL-LINN PK SU 0000-000           TEXAR, BICKEL D. & CORDITY FT 2 BOX 100 MICL-10 18-030-000         -00-00 74 SHERLL-LINN PK SU 0000-000         -00-00 75 SHERLL-LINN PK SU 0000-000         -00-00 76 SHERLL-LINN PK SU 0000-000         -00-00 77 SHERLL-LINN PK SU 0000-000         -00-00 70 SHERLL-LINN PK SU 0000-000         -00-00 77 SHERLL-LINN PK SU 0000-000         -00-00 77 SHERLL-LINN PK SU 0000-000         -00-00 70 SHERLL-LINN PK SU 0000-000         -00-00 70 SHERLL-LINN PK SU 0000-000         -00-00 70 SHERLL-LINN PK SU 000-000         -00-00 70 SHERLL-LINN PK SU 000-000         -00-00 70 SHERLL-LINN PK SU 000-000         -00-00 70 75 SHERLL-LINN PK SU 0000-0000         -00-00 70 75 SHERLL-LINN PK SU 0		1,010	00	1,010	Cardina Contractor				1	
NH 2 (2001 150)       MRC 1.100       No.1       No.1 <td< td=""><td></td><td></td><td></td><td></td><td></td><td></td><td></td><td></td><td></td><td></td></td<>										
ARCEL-10 19-034-06000.000 HOTELTO 18-034-06000.000 HOTELTO 18-034-06000.000 HOTELTO 18-034-06000.000 HOTELTO 18-034-0600.000 HOTELTO 18-034-0600.000 HOTELTO 18-034-0700.000 HOTELTO 18-034-0	RT. 2 BOX 196	BNO. 1								
PARKET WICHAEL D. & CORDINY 1.010        O-000 75 SHERILL-LINN PK SU 0000.00A        O-000 75 S				E 510						
TAX NUCLARL D. & DURATING       10-00 77 SHERILL-LINN PK SU         MACEL-10 LI-S. 0400 4566-700 0000.000 A RES USE CODE S00       1.010 00 1.010         MACEL-10 LI-S. 0400 4566-700 76 SHERILL-LINN PK SU       1.010 00 1.010         MACEL-10 LI-S. 0400 4566-700 76 SHERILL-LINN PK SU       1.010 00 1.010         MACEL-10 LI-S. 0400 4566-700 76 SHERILL-LINN PK SU       1.010 00 1.010         MACEL-10 LI-S. 0400 4566-700 76 SHERILL-LINN PK SU       1.010 00 1.010         MACEL-10 LI-S. 0400 4566-700 76 SHERILL-LINN PK SU       1.010 00 1.010         MACEL-10 LI-S. 0400 4566-700 1000.000 A RES USE CODE 500       1.010 00 1.010         MACEL-10 LI-S. 0400 4566-700 1000.000 A RES USE CODE 500       1.010 00 1.010         MACEL-10 LI-S. 0400 4566-700 1000.000 A RES USE CODE 500       1.010 00 1.010         MACEL-10 LI-S. 0400 4566-700 1000.000 A RES USE CODE 500       1.010 00 1.010         MACEL-10 LI-S. 0400 4566-700 1000       1.010 00 1.010         MACEL-10 LI-S. 0400 4566-700 1000       1.010 00 1.010         MACEL-10 LI-S. 0400 4566-700       1.010 00 1.010         MACEL-10 LI-S. 0400 4566-700 77 SHERILL-LINN PK SU       1.010 00 1.010         MACEL-10 LI-S. 0400 4566-700       1.010	the second second second	HOMESITE VA	ALUE LISTED BEL	19,820 DW						
TexAB, MICHAELD, C. BORDHY        00-00 75 SHERILL-LINN PK 50		1,010	18,810	19,820						
PROCTORVILLE, OHIO 45609-000 ILOIO 00 1,010 ILOIO 00 1,010	TEWART, MICHAEL D. & DOROTHY RT. 2 BOX 196	-00-00 75 BND. 1	SHERILL-LINN P	K SU				•••••	•••••••••••	••••
Louid         0.00         1.010         0.00         1.010           TEAANT, MICHAEL D.: LODROTHY         -00-00 76 SHERILL-LINN PK SU MBC. I	PROCTORVILLE, OHIO 45669-000	A00.0000	RES USE COD	E 500						
TEANAT, MICHAEL D. & DOROTHY       -00-00 76 SHERILL-LINN PK SU 980.1         MREELFUL HOW SAGED-000       000.000.000       RESUSE CODE 500         MREELFUL HOW SAGED-000       000.000.000       RESUSE CODE 500         MREELFUL HOW SAGED-000       000.000       RESUSE CODE 500         MREELFUL HOW SAGED-0000       1.010       00       1.010         VE BUCKRU LL & NORMA MREELFUL HOW SAGED-0000       -00-00 79 SHERILL-LINN PK SU 000.000       -00-00 79 SHERILL-LINN PK SU 0000.000       -00-00 79 SHERILL-LINN PK SU 00000.000       -00-00 79 SHERILL-LINN PK SU 0000.000		1,010	00	1,010						
T.Y. 2. BOX 196       BNO. 1         MRECTORVILLE, ONED 4560-000       0000.000         RECETORVILLE, ONED 45609       0000.000         NO. 1       000         OVE SUPERD L. 1 NERAM       -00-00 78 SHERILL-LINN PK SU         NUC. 10000       00         NUC. 10000       1000         NUC. 10000       1000         NUC. 10000       1000         NUC. 10000       1000         NUC. 100000       1000										
ARCEL-1D 18-034-0800.000         1.010         00         1.010         00         1.010           TEXARGT, MICHAEL D. & DURDHY NT, Z. BOX 165         -00-00 77 SHEELLL-LINN PK SU BACCTORVILLE, DURD 456.00         -00-00 77 SHEELLL-LINN PK SU BACCTORVILLE, DURD 456.00         -00-00 78 SHEELLL-LINN PK SU BACCTORVILLE, DURD 456.00         -00-00 79 SHEELL-LINN PK SU BACCTORVILLE, DURD 456.00         -00-00 70 SU SHEELL 450 SHEEL	RT. 2 BOX 196 B	3NO. 1								
TAX RATE 3.0.         COUNTY SHERILL-LINN PK SU MOD 1         COUNTY SHERILL-LINN PK SU MOD 1<			RES USE CODI	E 500				122		
VIT. 2. BOX 196       BOO. 1         MACTOR VILLE, DHIO 4.566-000       BOO. 1         NY. 2. BOX 200       RESUSE CODE 500         NY. 2. BOX 200       BOO. 1         STA FARE 300       BOO. 1         STA FARE 300       BOO. 1         STA FARE 300       GENERAL TAX LIST AND DUPLICAL OF REAL AND PUBLIC UTILITY PROPERTY       TAX PARE 1888         MARCEL-10 18-034-1000 000       LAMPENCE       BENERAL TAX LIST AND DUPLICAL OF REAL AND PUBLIC UTILITY PROPERTY       TAX PARE 1888         MARCEL-10 18-034-1000 000       LAMPENCE       BENERAL TAX LIST AND DUPLICAL OF REAL AND PUBLIC UTILITY PROPERTY       TAX YEAR 1888         MARCEL-10 18-034-1100.000       LAMPENCE       LAMPENCE TAX LIST AND DUPLICAL OF REAL AND PUBLIC UTILITY PROPERTY       TAX YEAR 1888 </td <td></td> <td>1,010</td> <td>00</td> <td>1,010</td> <td></td> <td></td> <td></td> <td></td> <td></td> <td></td>		1,010	00	1,010						
VIT. 2. BOX 196       BOO. 1         MACTOR VILLE, DHIO 4.566-000       BOO. 1         NY. 2. BOX 200       RESUSE CODE 500         NY. 2. BOX 200       BOO. 1         STA FARE 300       BOO. 1         STA FARE 300       BOO. 1         STA FARE 300       GENERAL TAX LIST AND DUPLICAL OF REAL AND PUBLIC UTILITY PROPERTY       TAX PARE 1888         MARCEL-10 18-034-1000 000       LAMPENCE       BENERAL TAX LIST AND DUPLICAL OF REAL AND PUBLIC UTILITY PROPERTY       TAX PARE 1888         MARCEL-10 18-034-1000 000       LAMPENCE       BENERAL TAX LIST AND DUPLICAL OF REAL AND PUBLIC UTILITY PROPERTY       TAX YEAR 1888         MARCEL-10 18-034-1100.000       LAMPENCE       LAMPENCE TAX LIST AND DUPLICAL OF REAL AND PUBLIC UTILITY PROPERTY       TAX YEAR 1888 </td <td>TEWART, MICHAEL D. &amp; DOROTHY</td> <td>-00-00 77</td> <td>SHERILL-LINN P</td> <td>su.</td> <td>••••••</td> <td>••••••</td> <td>••••••</td> <td></td> <td></td> <td></td>	TEWART, MICHAEL D. & DOROTHY	-00-00 77	SHERILL-LINN P	su.	••••••	••••••	••••••			
ARCEL-10         10-034-0960.000         1.010         1.010         1.010         1.0	RT. 2 BOX 196 B	3NO. 1						-		
DVF BUFORD L. G NORMA TYL 2 BUK 200         DOO 70 35 HERILL-LINN PK SU 0000.00A         DOO 10 RES USE CODE 500           VVF. BUFORD L. 6 NURMA KKEL-10 IB-034-10CC.000         -00-00 79 SHERILL-LINN PK SU 0000.00A         DOO 19 SHERILL-LINN PK SU 0120/99         TXX YEAR 1988 INTEREST RATE PAGE NO 2591           TAX RATE3.         DOR 10 STRICT         GENERAL TAX LIST AND DUPLICA OF REAL AND PUBLIC UTILITY PROPERTY TXX DISTRICT         TXX YEAR 1988 INTEREST RATE PAGE NO 2591         INTEREST RATE PAGE NO 2591           WORKEY SMARES         DOC 00 SI SHERILL-LINN PK SU BNO.1         DOC 00 SI SHERILL-LINN PK SU BNO.1         TXX SC PENALTY         TXX SC PENALTY         TXX SC PENALTY         DOI 10 INTEREST RATE PAGE NO 2591           VARCEL-10 19-034-1160.000         1,010         00								-		
NT. 2. BUX 200       BND. 1       BND.		11010	00	1,010						
PROCTORVILLE, OHIO 45669 0000.004 RES USE CODE 500 1,010 00 1,010 000.004 RES USE CODE 500 1,010 00 1,010 0000.004 RES USE CODE 500 0000.004 RES USE CODE 500 01/20/89 REALLY USE RATE 01/20/89 REALLY USE RATE 01/20/89 REALLY USE RATE 01/20/89 REALLY USE RATE 01/20/89 REALLY USE RATE 01/20/80 REALLY USE RATE 00/00 REALLY USE RATE 00/00 REALLY USE RATE 00/00 REALLY USE RATE	DVE BUFORD L. & NORMA	-00-00 78	SHERILL-LINN P	< SU	•••••••••••••••••••••••••••••••••••••••		••••••	•••••	•••••••••••••••••••••••••••••••••••••••	••••
I.0.10         0.0         1,010         0.0         1,010         0.0         1,010           UVE, BUFORD L. & NORMA NT. 2 BOX 200 PROCTOR VILLE, OHID 45669         -00-00 79 SHERILL-LINN PK SU BND. 1         -00-00 70 SHERILL-LINN PK SU BND. 1         -00-00 70 SHERILL-LINN PK SU BND. 1         -00-00 70 SHERILL-LINN PK SU BND. 1         -00-00 80 SHERILL-LINN PK SU BND. 1         -00-00 10 80 SHERILL-LINN PK SU BND. 1         -00-00 10 80 SHE	PROCTORVILLE, OHIO 45669		RES USE CODI	E 500						
DVE F, BUFCRD L, E NORMA PROCIORVILLE, OHIO 45669 PROCIORVILLE, OHIO 45669 TAX RATE 3 ADC TAX RATE 3 ADC		1,010	00	1,010						
NT. 2         BOX. 1         DODO. 00A         RES         USE CODE         Soo           PROCIDEVILLE, OHID         45669         0000.00A         RES         USE CODE         Soo           TAX RATE         GENERAL TAX LIST AND DUPLICA         OF REAL AND PUBLIC UTILITY PROPERTY COUNTY REAL ESTATE TAXES AND SPECIAL ASSESSMENTS         TAX YEAR 1988           MARED FACTOR 04.0546 OTH RED FACTOR 05.2538         LAWRENCE TAX DISTRICT         GENERAL TAX LIST AND DUPLICA         OF REAL AND PUBLIC UTILITY PROPERTY COUNTY REAL ESTATE TAXES AND SPECIAL ASSESSMENTS         01/20/89         INTEREST RATE PAGE NO 2591           OWNER'S NAME MARING ADDRESS         DESCRIPTION DESCRIPTION         TAXES CHARGED         DESCRIPTION TAXES         <										
TAX RATE SOL A/R REDEFACTOR 04.0546 OTH RED FACTOR 04.0546 OTH RED FACTOR 04.0546 OTH RED FACTOR 04.0546 OTH RED FACTOR 05.2538     LAWRENCE TAX DISTRICT     GENERAL TAX LIST AND DUPLICA OF REAL AND PUBLIC UTILITY PROPERTY COUNTY REAL ESTATE TAXES AND SPECIAL ASSESSMENTS DI/20/89     TAX YEAR 1988 INTEREST RATE PAGE NO 2591       OWNER'S NAME MAINO ADDRESS     COUNTY REAL ESTATE TAXES AND SPECIAL ASSESSMENTS DI/20/89     DI/20/89     TAX YEAR 1988 INTEREST RATE PAGE NO 2591       OWNER'S NAME MAINO ADDRESS     COUNTY REAL ESTATE TAXES CHARGED     OECEMBER TAXES     DI/20/89     TAX YEAR 1988 INTEREST RATE PAGE NO 2591       OWNER'S NAME MAINO ADDRESS     COUSCIDENTIAL VALUE INFROVEMENTS TOTAL VALUE     TAXES CHARGED     OECEMBER TAXES     PENALTY     JUNE DI/20/89     TAX YEAR 1988 INTEREST RATE PAGE NO 2591       OWNER'S NAME MAINO ADDRESS     COUSCIDENTIAL VALUE INFROVEMENTS TOTAL VALUE     TAXES CHARGED     OECEMBER TAXES     PENALTY     JUNE TAXES     PENALTY     DUINE TAXES     MENO TAXES       OWNER'S NAME MAINO ADDRESS     COUNTY REAL ESTATE TAXES CHARGED     TAXES CHARGED     TAXES     MENO TAXES     INTEREST RATE PAGE NO 2591       OUVER BUFCKD L. & NORMA PROCTORVILLE, OHIO 45669 HONE 110     TO, 7960     18,970 HONE 116     TO, 7960     18,970 HONE 116     TO, 7960     18,970 HONE 116     TO 100     TO 100     TO 100     TO 100     TO 100	RT. 2 BOX 200 B	3NO. 1		and the second						
AIR RED FACTOR 04.0546 OTH RED FACTOR 05.2538       LAWRENCE TAX DISTRICT       COUNTY REAL ESTATE TAXES AND SPECIAL ASSESSMENTS       INTEREST RATE PAGE NO 2581         OWNER'S NAME MAILING ADDRESS       DESCRIPTION       TAXES CHARGED       DECEMBER TAXES       PENALTY       JUNE TAXES       PENALTY       TOTAL DELINQUENT       C.D. DATE       MEMO         OWNER'S NAME MAILING ADDRESS       DESCRIPTION       TAXES CHARGED       DECEMBER TAXES       PENALTY       JUNE TAXES       PENALTY       TOTAL DELINQUENT       C.D. DATE       MEMO         PARCEL - ID 18-034-1100.000       1,010       00       1,010       0       1,010       Image: Colored table ta	PROCTORVILLE, OHIO 45669	0000.00A	RES USE CODI	E 500		1				
AIR RED FACTOR 04.0546 OTH RED FACTOR 05.2538       LAWRENCE TAX DISTRICT       COUNTY REAL ESTATE TAXES AND SPECIAL ASSESSMENTS       INTEREST RATE PAGE NO 2581         OWNER'S NAME MAILING ADDRESS       DESCRIPTION       TAXES CHARGED       DECEMBER TAXES       PENALTY       JUNE TAXES       PENALTY       TOTAL DELINQUENT       C.D. DATE       MEMO         OWNER'S NAME MAILING ADDRESS       DESCRIPTION       TAXES CHARGED       DECEMBER TAXES       PENALTY       JUNE TAXES       PENALTY       TOTAL DELINQUENT       C.D. DATE       MEMO         OVER US & NORMA RT. 2 BOX 200 PROCIDRVILLE, DHID 45669 PARCEL-ID 18-034-1200.000       -00-00 80 SHERILL-LINN PK SU BNO. 1       -00-00 80 SHERILL-LINN PK SU						-				
AIR RED FACTOR 04.0546 OTH RED FACTOR 05.2538       LAWRENCE TAX DISTRICT       COUNTY REAL ESTATE TAXES AND SPECIAL ASSESSMENTS       INTEREST RATE PAGE NO 2581         OWNER'S NAME MAILING ADDRESS       DESCRIPTION       TAXES CHARGED       DECEMBER TAXES       PENALTY       JUNE TAXES       PENALTY       TOTAL DELINQUENT       C.D. DATE       MEMO         OWNER'S NAME MAILING ADDRESS       DESCRIPTION       TAXES CHARGED       DECEMBER TAXES       PENALTY       JUNE TAXES       PENALTY       TOTAL DELINQUENT       C.D. DATE       MEMO         PARCEL - ID 18-034-1100.000       1,010       00       1,010       0       1,010       Image: Colored table ta										
AIR RED FACTOR 04.0546 OTH RED FACTOR 05.2538       LAWRENCE TAX DISTRICT       COUNTY REAL ESTATE TAXES AND SPECIAL ASSESSMENTS       INTEREST RATE PAGE NO 2581         OWNER'S NAME MAILING ADDRESS       DESCRIPTION       TAXES CHARGED       DECEMBER TAXES       PENALTY       JUNE TAXES       PENALTY       TOTAL DELINQUENT       C.D. DATE       MEMO         OWNER'S NAME MAILING ADDRESS       LAND       IMPROVEMENTS       TOTAL VALUE       TAXES CHARGED       DECEMBER TAXES       PENALTY       JUNE TAXES       PENALTY       TOTAL DELINQUENT       C.D. DATE       MEMO         OVER BUFCRD L. & NORMA RT. 2 BOX 200 PARCEL-ID 18-034-1200.000       -00-00 80 SHER ILL-LINN PK SU BNO. 1       -00-00 80 SHER ILL-LINN PK SU		_								
AIR RED FACTOR 04.0546 OTH RED FACTOR 05.2538       LAWRENCE TAX DISTRICT       COUNTY REAL ESTATE TAXES AND SPECIAL ASSESSMENTS       INTEREST RATE 01/20/89       INTEREST RATE PAGE NO 2581         OWNER'S NAME MAILING ADDRESS       DESCRIPTION       TAXES CHARGED       DECEMBER TAXES       PENALTY       JUNE TAXES       PENALTY       TOTAL DELINQUENT       C.D. DATE       MEMO         OWNER'S NAME MAILING ADDRESS       DESCRIPTION       TAXES CHARGED       DECEMBER TAXES       PENALTY       JUNE TAXES       PENALTY       TOTAL DELINQUENT       C.D. DATE       MEMO         OWNER'S NAME MAILING ADDRESS       DESCRIPTION       TAXES CHARGED       DECEMBER TAXES       PENALTY       JUNE TAXES       PENALTY       DUNE TAXES       DECEMBER TAXES       PENALTY       DUNE TAXES       DECEMBER TAXES       PENALTY       TAXES       PENALTY       DUNE TAXES       DECEMBER TAXES       PENALTY       TAXES       DECEMBER TAXES       PENALTY       TAXES       PENALTY       DUNE TAXES       DECEMBER TAXES       PENALTY       TAXES       PENALTY       DECEMBER TAXES       PENALTY       TAXES										
AIR RED FACTOR 04.0546 OTH RED FACTOR 05.2538       LAWRENCE TAX DISTRICT       COUNTY REAL ESTATE TAXES AND SPECIAL ASSESSMENTS       INTEREST RATE PAGE NO 2581         OWNER'S NAME MAILING ADDRESS       DESCRIPTION       TAXES CHARGED       DECEMBER TAXES       PENALTY       JUNE TAXES       PENALTY       TOTAL DELINQUENT       C.D. DATE       MEMO         OWNER'S NAME MAILING ADDRESS       DESCRIPTION       TAXES CHARGED       DECEMBER TAXES       PENALTY       JUNE TAXES       PENALTY       TOTAL DELINQUENT       C.D. DATE       MEMO         OVER US & NORMA RT. 2 BOX 200 PROCIDRVILLE, DHID 45669 PARCEL-ID 18-034-1200.000       -00-00 80 SHERILL-LINN PK SU BNO. 1       -00-00 80 SHERILL-LINN PK SU			and the second		-				11 100	1
AIR RED FACTOR 04.0546 OTH RED FACTOR 05.2538       LAWRENCE TAX DISTRICT       COUNTY REAL ESTATE TAXES AND SPECIAL ASSESSMENTS       INTEREST RATE 01/20/89       INTEREST RATE PAGE NO 2581         OWNER'S NAME MAILING ADDRESS       DESCRIPTION       TAXES CHARGED       DECEMBER TAXES       PENALTY       JUNE TAXES       PENALTY       TOTAL DELINQUENT       C.D. DATE       MEMO         OWNER'S NAME MAILING ADDRESS       DESCRIPTION       TAXES CHARGED       DECEMBER TAXES       PENALTY       JUNE TAXES       PENALTY       TOTAL DELINQUENT       C.D. DATE       MEMO         OWNER'S NAME MAILING ADDRESS       DESCRIPTION       TAXES CHARGED       DECEMBER TAXES       PENALTY       JUNE TAXES       PENALTY       DUNE TAXES       DECEMBER TAXES       PENALTY       DUNE TAXES       DECEMBER TAXES       PENALTY       TAXES       PENALTY       DUNE TAXES       DECEMBER TAXES       PENALTY       TAXES       DECEMBER TAXES       PENALTY       TAXES       PENALTY       DUNE TAXES       DECEMBER TAXES       PENALTY       TAXES       PENALTY       DECEMBER TAXES       PENALTY       TAXES	6									6
OTH RED FACTOR 05.2538     TAX DISTRICT     18-ROME TWP-FAIRLAND S.D.     01/20/89     PAGE NO 2581       OWNER'S NAME MAILING ADDRESS     DESCRIPTION     TAXES CHARGED     DECEMBER TAXES     PENALTY     JUNE TAXES     PENALTY     TOTAL DELINQUENT     C.D. DATE     MEMO       PARCEL-ID 18-034-1100.000     1,010     00     1,010     00     1,010     00     1,010     00     1,010     00     1,010     00     1,010     00     1,010     00     1,010     00     1,010     00     1,010     00     1,010     00     1,010     00     1,010     00     1,010     0000.00A     RES USE CODE     0000.00A     RES USE CODE     0000.00A     1,010     17,960     18,970     10										38
MAILING ADDRESS     LAND     IMPROVEMENTS     TOTAL VALUE     TAXES     PENALTY     TAXES     PENALTY     Date       VARCEL-ID 18-034-1100.000     1,010     00     1,010     00     1,010 <td< td=""><td></td><td></td><td></td><td></td><td></td><td>PECIAL ASSE</td><td>SSMENTS</td><td></td><td></td><td>31</td></td<>						PECIAL ASSE	SSMENTS			31
MAILING ADDRESS         LAND         IMPROVEMENTS         TOTAL VALUE         TAXES         DELINCUENT         DATE           PARCEL-ID 18-034-1100.000         1,010         00         1,010         00         1,010 <td>OWNER'S NAME</td> <td>ile to the second second</td> <td></td> <td>Line S. D</td> <td>TAXES CHARGED</td> <td></td> <td>PENALTY</td> <td>JUNE PENALT</td> <td></td> <td>D. MEMO</td>	OWNER'S NAME	ile to the second second		Line S. D	TAXES CHARGED		PENALTY	JUNE PENALT		D. MEMO
ARCEL-ID 18-034-1100.000       1,010       00       1,010         I,010       00       1,010       1,010         LOVE, BUFGRD L. & NORMA RT. 2 BOX 200       -00-00 80 SHERILL-LINN PK SU BNO. 1       -00-00 80 SHERILL-LINN PK SU BNO. 1         PROCTORVILLE, OHIO 45669 PARCEL-ID 18-034-1200.000       0000.00A       RES USE CODE 510         I,010       17,960       18,970         HOMESITE VALUE LISTED BELOW       HOMESITE VALUE LISTED BELOW	MAILING ADDRESS	LAND	IMPROVEMENTS TOTA	LVALUE		TAXES		TAALO	DECINGUENT	
1,010         00         1,010           LOVE, BUFCRD L. & NORMA RT. 2 BOX 200 PROCTORVILLE, OHIO 45669 PARCEL-ID 18-034-1200.000         -00-00 80 SHERILL-LINN PK SU BNO. 1           0000.00A         RES USE CODE 510	PARCEL-ID 18-034-1100.000				a to a second second second					
-00-00 80 SHERILL-LINN PK SU RT. 2 BOX 200 PROCTORVILLE, DHIO 45669 PARCEL-ID 18-034-1200.000 1,010 17,960 18,970 HOMESITE VALUE LISTED BELOW		1,010	00	1,010						
RT. 2         BOX 200         BNO. 1           PROCTORVILLE, OHIO 45669         0000.00A         RES USE CODE 510           PARCEL-ID 18-034-1200.000         1,010         17,960         18,970           HOMESITE VALUE LISTED BELOW         HOMESITE VALUE LISTED BELOW         Image: Content of the second secon	The second se	-00-00 80	SHERILL-LINN P	K SU	•••••	•••••	•••••	•••••		•••
PARCEL-ID 18-034-1200.000 1,010 17,960 18,970 HOMESITE VALUE LISTED BELOW				Coldares -						1
HOMESITE VALUE LISTED BELOW	RT. 2 BOX 200	BNO. 1	RES USE CODI	510						
	RT. 2 BOX 200	BNG. 1 0000.00A		10.1.1.						

-

ARCEL-ID 18-034-1300.000		
	1,130 26,200 27,330 HDMESITE VALUE LISTED BELOW 1,130 26,200 27,330	
	1,130 26,200 27,330	
AYRE, LEC RAY & ELIZABETH JAN	-00-00 82 SHERILL-LINN PK SU BNO. 1	
PROCTORVILLE, OHIO	0000.00A RES USE CODE 500	
	1,130 00 1,130	
AYRE, LEC R. & ELIZABETH J.	-00-00 83 SHERILL-LINN PK SU	
ATT D DOX 201	BNO. 1 0000.00A RES USE CODE 500	
ARCEL-ID 18-034-1500.000	1,010 00 1,010	
	······································	
	-00-00 84 SHERILL-LINN PK SU	
022	0000.00A RES USE CODE 510 1,010 15,030 16,040	
REAL ESTATE TAX SERVICE	HOMES ITE VALUE LISTED BELOW	
ARCEL-ID 18-034-1600.000	1,010 15,030 16,040	
ALDWELL . FOWARD W. & CLOE ANN	-00-00 85 SHERILL-LINN PK SU	
022 C/D TRANSAMERICA	BNO. 1 0000.00A RES USE CODE 500	
REAL ESTATE TAX SERVICE	1,010 00 1,010	
COLUMBUS. OHIO 43229 PARCEL-ID 18-034-1700.000	00.00.94 SHERILL-LINN PK SU	
FTRY. FRANKLIN LERGY & LOUISA	-00-00 86 SHERICE CLARK CO	
006 COLLICOR REALTY TAX SERVICE	BNO. 1 0000.00A RES USE CODE 510	
24650 CENTER RIDGE RD. SUITE 245	1,010 14,950 15,960	
PETRY, FRANKLIN L & LOUISA R	-00-00 87 SHERILL-LINN PK SU	
C/O TICOR REALTY TAX SERVICE	BND. 1 0000.00A RES USE CODE 500	

TAX RATE 37:10 A/R RED FACTOR 04.0546	LAWRENCE	GENERAL	TAX LIST A	ND DUPLICATE OF REAL	AND PUBLIC	UTILITY PRO	PERTY	TAX YEAR	1988
OWNER'S NAME	TAX DISTRICT	18-ROME TWP-F	AIRLAND	AL ESTATE TAXES AND SI S.D.	PECIAL ASSE	SSMENTS	01/20/89	INTEREST RATE	
MAILING ADDRESS	LAND	DESCRIPTION MPROVEMENTS TO	TAL VALUE	TAXES CHARGED	DECEMBER TAXES	PENALTY	JUNE TAXES PEN	NALTY TOTAL DELINQUENT	C.D.
24650 CENTER RIDGE RD.				No. In Street of Street				DELINQUENT	DATE MEMO
SUITE 245 WESTLAKE, OHIO 44145-562	1,010	00	1,010		Les De	1			
ARCEL-ID 18-035-0100.000									
ZOLA DRIVE	-00-00 88 BNO. 1	SHERILL-LINN	PK SU		••••••	•••••••	•••••••	•••••	•••••
RT. 2 BOX 208 PROCTORVILLE, OH. 45669	0000.00A	RES USE CO	DE 510		1.22				
ARCEL-ID 18-035-0200.000	1,010 HOMESITE VA 1,010	LUE LISTED BE	13,950 LOW 13,950					1708	
PEARS, HERMAN L., JR.	-00-00 89	SHERILL-LINN	PK SU	••••••	•••••				
RT.2 BOX 208	BND. 1 0000.00A	RES USE CO		1.35					
PROCTORVILLE, OHIO 45669-000 ARCEL-ID 18-035-0300.000	0 1,010	00	1,010						
ALYER, GARY W. & BEULAH M.	-00-00 90	SHERILL-LINN	PK SU	••••••	•••••	•••••••	•••••		
PROCTORVILLE, OHIO	BND. L 0000.00A	RES USE CO							
ARCEL-ID 18-035-0400.000	1,010	13,170	14,180	11					
	HUMESITE VA 1,010	LUE LISTED BE 13,170	LOW 14,180						
ALYER, GARY W. & BEULAH M.	-00-00 91	SHERILL-LINN		••••••	•••••	•••••••	•••••	•••••	
PROCTORVILLE, OHIO	BND. 1 0000.00A	RES USE CO	200						
ARCEL-ID 18-035-0500.000	1,010	00	1,010						
INVAN. THOMAS D ST W									
	BNO. 1	SHERILL-LINN	and the second second					0- 2 8-	
HUNTINGTEN, WV 25705 ARCEL-ID 18-035-0600.000	0000.00A 1,010	RES USE CO	DE 500	Maurian a 11	and	Reauto		RT. 3 Box PROD	OH.
				Maurice a W	maa	Drown	c - Clauc	lε Ε. 4 DeβB	ie A: Martin _
	-00-00 93 BNO. 1	SHERILL-LINN	PK SU						
HUNTINGTON, WV 25705 ARCEL-ID 18-035-0700.000	A00.0000	RES USE CO	DE 500	- Same -			THE REAL PROPERTY.		
	1,010	00	1,010	Durne				-SA me_	
UNYAN, THOMAS R ET AL		SHERILL-LINN	PK SU	•••••	•••••	••••••••		•••••	
HUNTINGTON, WV 25705-000	BND. 1 0000.00A	RES USE CO	DE 500	James Clayton +	) the		wp.		
ARCEL-ID 18-035-0800.000	1,010	00	1,010	Sames Chaquent	LOREINA	ay 2 - Im	22		
UNYAN, THOMAS R ET AL	-00-00 95	SHERILL-LINN	PK SU	••••••	• • • • • • • • • • •	••••••	•••••	••••	
202 CHESTNUT STREET HUNTINGTON, WV 25705	BND. 1 0000.00A	RES USE CO		sa mã	-				
ARCEL-ID 18-035-0900.000	1,010	00	1,010						
							231640		
			-						
								-	
		-							
•									0
6						0			6
TAX RATE 3	LAUDENCE			ND DUPLICA OF REAL A			PERTY		1988
A/R RED FACTOR 04.0546 OTH RED FACTOR 05.2538	LAWRENCE TAX DISTRICT	18-ROME TWP-F	AIRLAND	AL ESTATE TAXES AND SP S.D.	ECIAL ASSE	SSMENTS	01/20/89	INTEREST RATE PAGE NO	2583
OWNER'S NAME MAILING ADDRESS	LAND L	DESCRIPTION		TAXES CHARGED	DECEMBER TAXES	PENALTY	JUNE TAXES PEN		C.D. MEMO
MALING ADDITESS	LAND IN	IPROVEMENTS TO	TAL VALUE						
UNYAN THOMAS O ST AT	-00-00-04	SHER TI I -I TANK	PK SI			•••••	••••••		
	BNO. 1	SHERILL-LINN	S. 11 1						
HUNTINGTON, WV 25705 PARCEL-ID 18-035-1000.000	0000.00A	RES USE CO		- same	-				
		13,140 LUE LISTED BE							
		13,140	14,150			••••••	•••••		•••••
RT. 1	BNO. 1	SHERILL-LINN							
APPLE GROVE, W. VA. PARCEL-ID 18-035-1100.000	0000.00A 1,010	RES USE CO	1.1.1	The second second					
			11,450						

	1,010 10,440 11,		
NKUM, IRIS G.	-00-00 W 10FT LOT 98		
I. 2 BOX 203		500	
POCTORVILLE, OHIO			
ROCTORVILLE, OHIO RCEL-ID 18-035-1201.000	00 00	00	11
-08-88 TRNSF TO 18-035-12	201.000 DUNKUM, JAMES BURTON		
		•••••	
INKUM, JAMES BURTON	-00-00 W 10FT LOT 98 0000.00A RES USE CODE	500	
T. 2 BOX 203	0000.00A RES USE CODE	500	
PROCTORVILLE OHIO			
ARCEL-ID 18-035-1201.000	240 00	240	
	AND DUNKUM TOTS C.		
3-08-88 TRNSF FROM 18-035-1.	201.000 DUNKUM, 1815 0.		
TTERSON, ARNOLD E.	-00-00 98 SHERILL-LINN PK S		
	BND. 1 PT. 30' E PT.		
APPLE GROVE, W. VA.	0000.00A RES USE CODE	500	
ARCEL-10 18-035-1300.000	The second s		
ANCEL-10 10-033 13001000	770 00	770	
ATERSON, ARNOLD E.	UNION ROME SUB SEWER ASSESSME		
RT 1	T DEC HEF CODE	500	
APPLE GROVE. WV	RES USE CODE		
ARCEL-ID 18-035-1300.222	00 00	00	
	00 00		
		•••••••••••••••••••••••••••••••••••••••	
	-00-00 99 SHERILL-LINN PK S	U I	
UNKUM, JAMES BURTON	0.00 1		
RI. 2 BOX 203 PROCTORVILLE, OHIO	0000.00A RES USE CODE	510	
ARCEL-ID 18-035-1400.000			
AKCEL-10 18-035 14001000	1,010 14,270 15,	280	
	HOMESITE VALUE LISTED BELOW		
	1,010 14,270 15,	280	
3-08-88 TRNSF FROM 18-035-1	400.000 DUNKUM, IRIS G.		
	20.00 00 SHEPTIL-LINN PK		11
UNKUM. IRIS G.	-00-00 44 SULVILL FILM		
RT. 2 BOX 203	BND. 1 0000.00A RES USE CODE	510	
PROCTORVILLE, OHIO	0000.00A RES USE CODE		
ARCEL-ID 18-035-1400.000	00 00	00	
	00 00		

TAX RATE 37:10 A/R RED FACTOR 04.0546	GENERAL TAX LIST AN	D DUPLICATE OF REAL A			0
	LAWRENCE TAX DISTRICT 18-ROME TWP-FAIRLAND S DESCRIPTION	L ESTATE TAXES AND SP	ECIAL ASSESSMENTS	INTERE	XX YEAR 1988 ST RATE AGE NO 2584
MAILING ADDRESS	LAND IMPROVEMENTS TOTAL VALUE	TAXES CHARGED	DECEMBER TAXES PENALTY	JUNE PENALTY DE	TOTAL C.D. INQUENT DATE MEMO
03-08-88 TRNSF TC. 18-035-14	00.000 DUNKUM, JAMES BURTON				INQUENT DATE MEMO
RT. 2 BOX 203	-00-00 100 SHERILL-LINN PARK SUBDIV. ND. 1				••••••
PROCTORVILLE, OHIO PARCEL-ID 18-035-1500.000	0000.00A RES USE CODE 500				
	1,010 00 1,010				
03-08-88 TRNSF FROM 18-035-15					
DUNKUM, IRIS G.	-00-00 100 SHERILL-LINN PARK	••••••	•••••••••••••••••••••••••••••••••••••••		
PROCTORVILLE, OHIO	SUBDIV. ND. 1 0000.00A RES USE CODE 500				
PARCEL-ID 18-035-1500.000	00 00 00				
03-08-88 TRNSF TO 18-035-15	00.000 DUNKUM, JAMES BURTON				
DEARFIELD, FRED V. & EDITH L.	-00-00 101 SHERILL-LINN PARK	•••••••••••••••••••••••••••••••••••••••	•••••••		
PROCTORVILLE, OHIO 45669-000	SUBDIV. NO. 1 0000.00A RES USE CODE 500				
PARCEL-ID 18-035-1600.000	1,130 00 1,130				
RT. 2 BOX 202	-00-00 102 SHERILL-LINN PARK			•••••	••••••
PROCTORVILLE, DHIO 45669-000 PARCEL-ID 18-035-1700.000	0000.00A RES USE CODE 510				
	1,010 10,380 11,390 HOMESITE VALUE LISTED BELOW				
	1,010 10,380 11,390				
VAN HOOSE, MARK STEVEN & CAROI YN SUE	-00-00 103 SHERILL-LINN PARK SUBDIV. NO. 1				••••••
RT. 2 BOX 199 PROCTORVILLE, OHIO 45669	0000.00A RES USE CODE 500				
\$57,900 SALE-2 PARC-2/24/86 PARCEL-ID 18-035-1800.000	1,010 00 1,010				
	UNION ROME SUB SEWER ASSESSMEN	••••••			
RT 2 BOX 199 PROCTORVILLE, OHIO 45669	T RES USE CODE 500				
PARCEL-ID 18-035-1800.222	00 00 00				
VAN HOOSE, MARK STEVEN & CAROL YN SUE	-00-00 104 SHERILL-LINN PARK SUBDIV. NO. 1			••••••	••••••••••••
RT. 2 BOX 199 PROCTORVILLE, OHIO 45669	0000.00A RES USE CODE 510				
\$57,900 SALE-2 PARC-2/24/86 PARCEL-ID 18-036-0100.000	1,010 19,680 20,690 HOMESITE VALUE LISTED BELOW				
	1,010 19,680 20,690				
	UNION ROME SUB SEWER ASSESSMEN				
PROCTORVILLE, OHIO 45669 PARCEL-ID 18-036-0100.222	RES USE CODE 500				
FANGEL-10 10-030-0100.222	00 00 00				
					e
6					6
TAX RATE 3 0		D DUPLICA OF REAL AN		PERTY TA	X YEAR 1988
A/R RED FACTOR 04.0546 OTH RED FACTOR 05.2538	LAWRENCE TAX DISTRICT 18-RDME TWP-FAIRLAND S.	L ESTATE TAXES AND SPE • D•	CIAL ASSESSMENTS		AGE NO 2585
OWNER'S NAME MAILING ADDRESS		TAXES CHARGED	DECEMBER TAXES PENALTY	JUNE PENALTY DEL	OTAL C.D. MEMO
MAILING ADDITESS	LAND IMPROVEMENTS TOTAL VALUE				
The second second second second		State of the state			
SOWARDS, IRA R. & LIESEL	-00-00 105 SHERILL-LINN PARK	•••••••••••••••••••••••••••••••••••••••	•••••••••••••••••••••••••••••••••••••••		
C/O MCLENDON MORTGAGE CO. 006	SUBDIV. NO. 1 0000.00A RES USE CODE 510	and the second second			
C/O TICOR REALTY TAX SERVICE 24650 CENTER RIDGE RD.	1,010 18,690 19,700				
SUITE 245 WESTLAKE, OHIO 44145-56	HOMESITE VALUE LISTED BELOW 20 1,010 18,690 19,700	A CONTRACTOR OF A			
PARCEL-ID 18-036-0200.000					
SOWARDS, IRA R. & LIESEL M. C/O MCLENDON MORTGAGE CO.	-00-00 106 SHERILL-LINN PARK SUBDIV. ND. 1				
006 C/O TICOR REALTY TAX SERVICE	0000.00A RES USE CODE 500				

4650 CENTER RIDGE RD.	1,010 00 1,010	
SUITE 245		
NESTLAKE, OHIO 44145-5620		
ARCEL-ID 18-036-0300.000		
	A AA AA AA SUCRETIL - ITNN PARK	
DLEY, JAMES K. & JUDY	-00-00 107 SHERILL-LINN PARK SUBDIV. NO. 1	
T. 2 BCX 197	SUBDIV. NO. 1	
PROCTORVILLE, OHIO 45669-000	0000.00A RES USE CODE 510	
ARCEL-ID 18-036-0400.000	1,050 11,010 12,060	
	HOMESITE VALUE LISTED BELOW	
	1,050 11,010 12,060	
DLEY, JAMES K. & JUDY	-00-00 108 SHERILL-LINN PARK	
RT. 2 BOX 197	SUBDIV. NO. 1	
PROCTORVILLE, OHIO 45669-000	0000.00A RES USE CODE 500	
ARCEL-ID 18-036-0500.000	1 010 00 1 010	
	1,010 00 1,010	
and the second	and and the second s	
	-00-00 W20 LOT 109	
AMES, RONALD H. & JACQUELINE	-00-00 #20 201 107	
082	0000.00A RES USE CODE SOU	
C/O FIRST NATIONAL BANK	530 00 530	
OF IRONTON	530 00 530	
P. C. BOX 707		
IRONTON. OHIO 45638-070		
10051 10 19-036-0601-000		
	AND AND SHEPTILL -I INN PARK	
DIEY. JAMES K. & JUDY	-UU-UU IUS SHERICE CINA FARM	
PROCTORVILLE, OHIO 45669-000	0000.00A RES USE CODE 500	
ARCEL-ID 18-036-0700.000		
	530 00 530	
AMES, RCNALD H. & JACQUELINE	-00-00 110 Sheare -	
082		
C/O FIRST NATIONAL BANK	0000.00A RES USE CODE 510	
OF IRONTON	1 010 13.300 14.310	
P. D. BCX 707	1,010 13,300 14,310	
P. 0. BCX 707 IRONTON, OHIO 45638-070	THOMESITE VALUE LISTED BELOW	
	20-00 111 SHERILI -LINN PARK	
AMES. RONALD H. & JACQUELINE	-00-00 III Silenie	
082		
C/O FIRST NATIONAL BANK	0000.00A RES USE CODE 500	
CF IRONTON		
Cr Inchitch		
A REAL PROPERTY AND A REAL		

DUSH, JOHN A. SR. & IDA L.         RT. 2 BOX 161         PROCTORVILLE, OHIO 45669         ARCEL-ID 18-036-1000.000         DUSH, JOHN A. SR. & IDA L.         RT. 2 BOX 161         PROCTORVILLE, OHIO 45669         RCEL-ID 18-036-1000.000         DUSH, JOHN A. SR. & IDA L.         RT. 2 BOX 161         PROCTORVILLE, OHIO 45669         RCEL-ID 18-036-1100.000         RCEL-ID 18-036-1100.000         RCEL-ID 18-036-1300.000         RCEL-ID 18-036-1300.000         RCEL-ID 18-036-1400.000         RCEL-ID 18-036-1400.000         RCEL-ID 18-036-1400.000         RCEL-ID 18-036-1400.000         RCEL-ID 18-036-1400.000	1,010 00 -00-00 112 SHERILL-LI SUBDIV. NO. 1 0000.00A RES USE 1,130 00 -00-00 113 SHERILL-LI SUBDIV. NO. 1 0000.00A RES USE 1,010 00 -00-00 1 GARDNER TERR 0000.00A RES USE 1,090 15,890 HOMESITE VALUE LISTED 1,090 15,890 -00-00 2 GARDNER TERR 0000.00A RES USE 1,090 00 -00-00 3 GARDNER TERR 0000.00A RES USE 1,090 00	CODE 500 1,130 INN PARK CODE 500 1,010 RACE CODE 510 16,980 BELOW 16,980 RACE CODE 500 1,090	TAXES CHARGED	D DECEMBER TAXES		O1/20/89	PAGE NO 2584	.D.
IRONTON, OHIO       45638-0707         ARCEL-ID       18-036-0900.000         DUSH, JCHN A. SR. & IDA L.       SI         RT. 2       BOX 161       SI         PROCTORVILLE, OHIO       45669         ARCEL-ID       18-036-1000.000         DUSH, JCHN A. SR. & IDA L.       SI         PROCTORVILLE, OHIO       45669         ARCEL-ID       18-036-1000.000         DUSH, JCHN A. SR. & IDA L.       SI         PROCTORVILLE, OHIO       45669         ARCEL-ID       18-036-1100.000         CDDLE, EILLIE & MARY FAYE       SI         T. 4       BOX 364         PROCTORVILLE, OHIO       SI         ARCEL-ID       18-036-1300.000         HODLE, EILLIE & MARY FAYE       SI         T. 4       BOX 364       SI         PROCTORVILLE, OHIO       SI         RCEL-ID       18-036-1400.000       HO         HORNTON, PAUL DAVID &       SI         TALEAN       GO       GO         OG4       T. 4       BOX 383         ROCTORVILLE, OHIO       45669-0000         RCEL-ID       18-036-1500.000	-00-00 112 SHERILL-LI SUBDIV. NO. 1 0000.00A RES USE 0 1,130 00 -00-00 113 SHERILL-LI SUBDIV. NO. 1 0000.00A RES USE 0 1,010 00 -00-00 1 GARDNER TERM 0000.00A RES USE 0 1,090 15,890 1,090 15,890 -00-00 2 GARDNER TERM 0000.00A RES USE 0 1,090 00 -00-00 3 GARDNER TERM 0000.00A RES USE 0 1,090 00	INN PARK CODE 500 1,130 INN PARK CODE 500 1,010 RACE CODE 510 16,980 BELOW 16,980 BELOW 16,980 RACE CODE 500 1,090 RACE CODE 510						
RT. 2       BOX 161       SI         PROCTORVILLE, OHIO       45669         ARCEL-ID       18-036-1000.000         OUSH, JOHN A. SR. & IDA L.         RT. 2       BOX 161         PROCTORVILLE, OHIO       45669         ARCEL-ID       18-036-1100.000         IDDLE, BILLIE & MARY FAYE       SI         RT. 4       BOX 364         PROCTORVILLE, OHIO       ARCEL-ID         ARCEL-ID       18-036-1300.000         HODLE, BILLIE & MARY FAYE       SI         ARCEL-ID       18-036-1300.000         HODLE, BILLIE & MARY FAYE       SI         ARCEL-ID       18-036-1400.000         HODLE, BILLIE & MARY FAYE       SI         ARCEL-ID       18-036-1400.000         HORNTON, PAUL DAVID & STALEAN       SI         O64       SI         AT. 4       BOX 383         PROCTORVILLE, OHIO       45669-0000         ARCEL-ID       18-036-1500.000	SUBDIV. NO. 1           0000.00A         RES USE           1,130         00           -00-00 113 SHERILL-LIN           SUBDIV. NO. 1           0000.00A         RES USE           1,010         00           -00-00 1 GARDNER TERR           0000.00A         RES USE           1,010         00           -00-00 1 GARDNER TERR           0000.00A         RES USE           1,090         15,890           HOMESITE VALUE LISTED           1,090         15,890           -00-00 2 GARDNER TERR           0000.00A         RES USE           1,090         15,890           -00-00 3 GARDNER TERR           0000.00A         RES USE           1,090         00           -00-00 3 GARDNER TERR           0000.00A         RES USE           1,090         15,060	CODE 500 1,130 INN PARK CODE 500 1,010 RACE CODE 510 16,980 BELOW 16,980 RACE CODE 500 1,090 RACE CODE 510						
ARCEL-ID 18-036-1000.000 ARCEL-ID 18-036-1000.000 ARCEL-ID 18-036-1100.000 ARCEL-ID 18-036-1100.000 ARCEL-ID 18-036-1100.000 ARCEL-ID 18-036-1300.000 HU ARCEL-ID 18-036-1300.000 HU ARCEL-ID 18-036-1400.000 ARCEL-ID 18-036-1400.000 HU ARCEL-ID 18-036-1400.000 HU ARCEL-ID 18-036-1400.000 HU ARCEL-ID 18-036-1400.000 HU ARCEL-ID 18-036-1400.000 HU ARCEL-ID 18-036-1500.000 HU ARCEL-ID 18-036-1500.000	1,130 00 -00-00 113 SHERILL-LI SUBDIV. NO. 1 0000.00A RES USE 0 1,010 00 -00-00 1 GARDNER TERM 0000.00A RES USE 0 1,090 15,890 1,090 15,890 -00-00 2 GARDNER TERM 0000.00A RES USE 0 1,090 00 -00-00 3 GARDNER TERM 0000.00A RES USE 0 1,090 15,060	1,130 INN PARK CODE 500 1,010 RACE 510 BELOW 16,980 BELOW 16,980 RACE 500 1,090						
R1. 2       2       BOX 161       SI         PROCTORVILLE, OHIO       45669       ARCEL-ID       18-036-1100.000         IDDLE, BILLIE & MARY FAYE       RT. 4       BOX 364       G         PROCTORVILLE, OHIO       ARCEL-ID       18-036-1300.000       HG         IDDLE, BILLIE & MARY FAYE       G       G       G         RT. 4       BOX 364       G       G         PROCTORVILLE, OHIO       ARCEL-ID       18-036-1400.000       HG         ARCEL-ID       18-036-1400.000       G       G         HORNICN, PAUL DAVID & STALEAN       G       G       G         Q64       RT. 4       BOX 383       PROCTORVILLE, OHIO       45669-0000         ARCEL-ID       18-036-1500.000       G       G	-00-00 113 SHERILL-LI SUBDIV. NO. 1 0000.00A RES USE 1 1,010 00 -00-00 1 GARDNER TERM 0000.00A RES USE 1 1,090 15,890 HOMESITE VALUE LISTED 1 1,090 15,890 -00-00 2 GARDNER TERM 0000.00A RES USE 1 1,090 00 -00-00 3 GARDNER TERM 0000.00A RES USE 1 1,090 15,060	INN PARK CODE 500 1,010 RACE CODE 510 16,980 BELOW 16,980 RACE CODE 500 1,090 RACE CODE 510						
ARCEL-ID 18-036-1100.000         IDDLE, BILLIE & MARY FAYE         RT. 4       BOX 364         PROCTORVILLE, OHIO         ARCEL-ID 18-036-1300.000         HODLE, BILLIE & MARY FAYE         RT. 4       BOX 364         PROCTORVILLE, OHIO         ARCEL-ID 18-036-1400.000         HORNTON, PAUL DAVID &	1,010 00 -00-00 1 GARDNER TERM 0000.00A RES USE 0 1,090 15,890 1,090 15,890 -00-00 2 GARDNER TERM 0000.00A RES USE 0 1,090 00 -00-00 3 GARDNER TERM 0000.00A RES USE 0 1,090 15,060	1,010 RACE CODE 510 16,980 BELOW 16,980 RACE CODE 500 1,090 RACE CODE 510						• • •
RT. 4       BOX 364       0         PROCTORVILLE, OHIO       ARCEL-ID 18-036-1300.000       HO         IDDLE, BILLIE & MARY FAYE       -         RT. 4       BOX 364       0         PROCTORVILLE, OHIO       ARCEL-ID 18-036-1400.000       HO         HORNTON, PAUL DAVID & -       -         STALEAN       0       64         RT. 4       BOX 383       PROCTORVILLE, OHIO 45669-0000         ARCEL-ID 18-036-1500.000       ARCEL-ID 18-036-1500.000	-00-00 1 GARDNER TERR 0000.00A RES USE 0 1,090 15,890 00MESITE VALUE LISTED 1 1,090 15,890 -00-00 2 GARDNER TERR 0000.00A RES USE 0 1,090 00 -00-00 3 GARDNER TERR 0000.00A RES USE 0 1,090 15,060	RACE CODE 510 16,980 BELOW 16,980 RACE CODE 500 1,090 RACE CODE 510						
PROCTORVILLE, OHIO         ARCEL-ID 18-036-1300.000         H0         IDDLE, BILLIE & MARY FAYE         RT. 4         BOX 364         PROCTORVILLE, OHIO         ARCEL-ID 18-036-1400.000         H0RNTON, PAUL DAVID &         STALEAN         064         RT. 4       BOX 383         PROCTORVILLE, OHIO         45669-0000         ARCEL-ID 18-036-1500.000	1,090 15,890 HUMESITE VALUE LISTED 1,090 15,890 -00-00 2 GARDNER TERR 0000.00A RES USE 1,090 00 -00-00 3 GARDNER TERR 0000.00A RES USE 1,090 15,060	16,980 BELOW 16,980 RACE CODE 500 1,090 RACE CODE 510						• • •
IDDLE, BILLIE & MARY FAYE RT. 4 BOX 364 PROCTORVILLE, OHIO ARCEL-ID 18-036-1400.000 HORNTON, PAUL DAVID & STALEAN 064 RT. 4 BOX 383 PROCTORVILLE, OHIO 45669-0000 ARCEL-ID 18-036-1500.000	-00-00 2 GARDNER TERR 0000.00A RES USE 1,090 00 -00-00 3 GARDNER TERR 0000.00A RES USE 1,090 15,060	RACE CODE 500 1,090 RACE CODE 510						
ARCEL-ID 18-036-1400.000 HORNTON, PAUL DAVID & STALEAN 064 RT. 4 BOX 383 PROCTORVILLE, OHIO 45669-0000 ARCEL-ID 18-036-1500.000	-00-00 3 GARDNER TERR 0000.00A RES USE 1,090 15,060	RACE CODE 510						
HORNTON, PAUL DAVID & STALEAN 064 RT. 4 BOX 383 PROCTORVILLE, OHIO 45669-0000 ARCEL-ID 18-036-1500.000	-00-00 3 GARDNER TERR, 0000.00A RES USE 0 1,090 15,060	CODE 510						
PROCTORVILLE, OHIO 45669-0000 ARCEL-ID 18-036-1500.000		16,150					1	
	-00-00 4 GARDNER TERR							
HORNTON, PAUL DAVID & STALEAN 064	0000.00A RES USE			•••••	•••••	•••••		• • •
RT. 4 BOX 383 PROCTORVILLE, OHIO 45669-0000HC ARCEL-ID 18-036-1600.000		BELOW						
HORNTON, PAUL D. & ESXALEM UNI RT 4 BOX 383 PROCTORVILLE, OHIO 45669	NION ROME SUB SEWER AS	SSESSMEN			•••••			•••
Y ARCEL-ID 18-036-1600.222	00 00	00						
AGGONER, LESLIE M.	-00-00 5 GARDNER TERRA 0000.00A RES USE							•••
ARCEL-ID 18-036-1700.000	1,090 00							
AGGONER, LESLIE M. RT. 4 BOX 363 PROCTORVILLE, OHIO 45669	-00-00 6 GARDNER TERR. 0000.00A RES USE 0	CODE 500						
ARCEL-ID 18-036-1800.000	1,090 00	1,090						
-	A REPORT OF							
								0
TAX RATE 3 A/R RED FACTOR 04.0546 OTH RED FACTOR 05.2538 TAX		COUNTY REA	AL ESTATE TAXES A	REAL AND PUBLIC U AND SPECIAL ASSES	SSMENTS		TAX YEAR 1988 EREST RATE PAGE NO 2587	
OWNER'S NAME MAILING ADDRESS	DESCRIPTION	TOTAL VALUE	TAXES CHARGED	D DECEMBER TAXES	PENALTY JI	UNE PENALTY	TOTAL C.D DELINQUENT DAT	D. MEMO
PROCTORVILLE, OHIO 45669	0000.00A RES USE	RACE CODE 500 1,090						
EARNETT, MICHAEL L. & JOYCE G.	-00-00 8 GARDNER TERR 0000.00A RES USE	RACE						••

ARNETT, MICHAEL L. & JOYCE G.	-00-00 9 GARDNER 1	ERRACE			
P.C. BOX 147	0000.00A RES L	JSE CODE 510			
DEOCTORVILLE OHIO 45669		10.150			
ARCEL-ID 18-037-0300.000	2,170 9,980	12,150			
CARBERRY, LANIER BOWEN	-00-00 10 GARDNER	TERRACE			
P O BOX 206	0000.00A RES U	ISE CODE 510			
PROCTORVILLE, OHIO 45669		12 200			
ARCEL-ID 18-037-0400.000	1,090 12,300	13,390			
	HOMESITE VALUE LIST 1,090 12,300	ED BELOW	A Real Property and the second s		
	1,090 12,500	15,550			• • • • • • • •
CARBERRY, LANIER BOWEN	-00-00 11 GARDNER	TERRACE			
P O BOX 206	0000.00A RES L	JSE CODE 500			
ADACTODULUE OUTO 45660					
ARCEL-ID 18-037-0500.000	1,090 00	1,090			
and the second se		10 1 1 1 1 1 1 1 1 1 1 1 1 1 1 1 1 1 1			
DKINS, DAVID & DONNA	-00-00 12 GARDNER	IERRALE			
RT. 4 BOX 213AA	0000.00A RES U	JSE CODE SOU			
PROCTORVILLE, OHIO 45669	20 01	00			
ARCEL-ID 18-037-0600.000	00 00				
3-04-88 TRNSF TO 18-037-060	A ANA RICE. JANET	LEE			
3-04-88 IKNSF TU 10-031-000	0.000				
ICE, JANET LEE ROUTE 4 GARDENER TERRACE	-00-00 12 GARDNER	TERRACE			
POUTE 4 GARDENER TERRACE	0000.00A RES 1	JSE CODE 500			
PROCTORVILLE, OHIO 45669					
ARCEL-ID 18-037-0600.000	1,090 00	1,090			
	ADKINS - DAV	ID & DONNA			
3-04-88 TRNSF FROM 18-037-060	0.000 ADKINS, DAV				
TT THE REAL PROPERTY AND					
DKINS, DAVID & DONNA					
RT. 4 BOX 213AA	0000.00A RES (	JSE CODE 500			
PROCTORVILLE, OHIO 45669	and the second state of th	and the second se			
ARCEL-ID 18-037-0600.000	00 00	0 00	Service and and a service and a service and		
03-04-88 TRNSF TO 18-037-060	0.000 RICE, JANEI	LEE	North Contraction of Contraction of Contraction		
	-00-00 13 GARDNER	TERRACE			
	0000.00A RES	ISE CODE 500			
RT. 4 BOX 213 AA	structure in a state of the structure of the state of the				
PROCTORVILLE, OHIO 45669 PARCEL-ID 18-037-0700.000	00 00	0 00			
ARCEL-ID 18-051-0100.000					
				and the second se	
					i i
		and the second se			I I





OWNER'S NAME MAILING ADDRESS	DESCRIPTION			The Party of the P		
	LAND IMPROVEMENTS TOTAL VALUE	TAXES CHARGED	DECEMBER TAXES PENALTY	JUNE TAXES PENALTY	TOTAL C.D. DELINQUENT DATE	МЕМО
3-04-88 TRNSF TO 18-037-070	0.000 RICE, JANET LEE					
ICE, JANET LEE	-00-00 13 GARDNER TERRACE		• • • • • • • • • • • • • • • • • • • •			
PROCTORVILLE, OHIO 45669	0000.00A RES USE CODE 500					
ARCEL-ID 18-037-0700.000	810 00 810					
3-04-88 TRNSF FROM 18-037-070	0.000 ADKINS, DAVID & DONNA					
RT. 4 BOX 213 AA	-00-00 13 GARDNER TERRACE 0000.00A RES USE CODE 500				*******	
PROCTORVILLE, OHIO 45669 ARCEL-ID 18-037-0700.000	00 00 00					
3-04-88 TRNSF TO 18-037-0700						
ASTINGS, FLORENCE M.	-00-00 14 GARDNER TERRACE					
013 C/O CITYFED MORTGAGE COMPANY	0000.00A RES USE CODE 500					
ATTM TAX DEPARTMENT	560 00 560					
30 WARDER STREET SPRINGFIELD, OHIO 45501						
ARCEL-ID 18-037-0800.000						
ASTINGS, FLORENCE M. 013	-00-00 15 GARDNER TERRACE			• • • • • • • • • • • • • • • • • • • •	•••••	
C/O CITYFED MORTGAGE COMPANY	0000.00A RES USE CODE 510					
ATTM TAX DEPARIMENT 30 WARDER STREET	1,050 13,830 14,880 HOMESITE VALUE LISTED BELOW					
SPRINGFIELD, OHIO 45501 ARCEL-ID 18-037-0900.000	1,050 13,830 14,880					
ILLIS, GARY P. & KAREN L. RT. 4 BOX 410	-00-00 16 GARDNER TERRACE 0000.00A RES USE CODE 500					
PROCTORVILLE, OHIO 45669 ARCEL-ID 18-037-1000.000	1,050 00 1,050					
ILLIS, GARY P. & KAREN L.	-00-00 17 GARDNER TERRACE		••••••	•••••••••••••••••		
RT. 4 BOX 410 PROCTORVILLE, OHIO 45669	0000.00A RES USE CODE 510					
ARCEL-ID 18-037-1100.000	1,050 15,130 16,180					
	HOMESITE VALUE LISTED BELOW 1,050 15,130 16,180					
ILLIS, KAREN LEE & GARY PAUL	-00-00 18 GARDNER TERRACE		• • • • • • • • • • • • • • • • • • • •	•••••••••••••••••••••••••••••••••••••••		
RT 4 BOX 410 PROCTORVILLE OHIO 45669	0000.00A RES USE CODE 500					
	1,050 00 1,050					
ILLIS, KAREN LEE & GARY PAUL	19 GARDNER TERRACE LESS 5' X 1					
PROCTORVILLE, OHIO 45669	RES USE CODE 500					
ARCEL-ID 18-037-1300.000	1,050 00 1,050					
6						
TAX RATE 3 AAAAAAAAAAAAAAAAAAAAAAAAAAAAAAAAAA	GENERAL TAX LIST AND LAWRENCE COUNTY REAL	D DUPLICATE OF REAL			TAX YEAR 1988	
	TAX DISTRICT 18-ROME TWP-FAIRLAND S.	•D•	E UNE NOVEDENIE	01/20/89	PAGE NO 2589	
OWNER'S NAME	DESCRIPTION	TAXES CHARGED	DECEMBER TAXES PENALTY	JUNE TAXES PENALTY	TOTAL C.D. DELINQUENT DATE	мемо
MAILING ADDRESS	LAND IMPROVEMENTS TOTAL VALUE	A CONTRACTOR OF CONTRACTOR	TAXES	TAALS		
TULL, GRACIE ROSALIE	19 GARDEN TERRACE 5 FT' X 110					
RT 2 BOX 44	ET	2. 1 1. 101				
PROCTORVILLE, OHIO 45669 PARCEL-ID 18-037-1300.001	RES USE CODE 500	REA Box 420 Proc. Sharow Kny Bu	OL	CT		
	140 00 140	Sharow KAY BU	allen y Mary	Aller Snith		
	THIS PARCEL DUPLICATION OF 18-		chird in the second	•••••••••••••••••	••••••	
	037-1300.001					
	RES USE CODE 500					

ARCEL-ID 18-037-1300.003	7-1300							11	
INCLE ID IS USI ISCOLL		RES USE COD	JE 500						
	00	00	00						
		GARDNER TERRAC		• • • • • • • • • • • • • • • • • • • •	••••••				
ULL, GRACIE ROSALIE RT. 2 BOX 44 PROCTORVILLE, OHIO	0000.00A	RES USE COD	DE 500				OT		
ARCEL-ID 18-037-1400.000	810	00	810	Sharon KAY Buc	Klup Mar	y Aluce Sr	ridk		
ULL, GRACIE ROSALIE	-00-00 21	GARDNER TERRAC	CE						
RI. 2 BOX 44 PROCTORVILLE, OHIO	A00.0000			Same-					
ARCEL-ID 18-037-1500.000	1,050	00	1,050	Gune					
ROWN, JEFFREY W. & DEBRA L.	-00-00 27	GARDNER TERRAC	CE						
RT. 4 BOX 441 A	0000.00A		JE 500						
PROCTORVILLE, OHIO 45669 \$8000 SALE-2 PARC-6/27/86	1,050	13,570	14,620			Sal Marthalaty			
PARCEL-ID 18-037-1600.000									
BROWN, JEFFREY W. & DEBRA L.	-00-00 23	GARDNER TERRAC RES USE COD	JE 500			away and the state	-		
RI. 4 BOX 441 A PROCIDEVILLE. OHIO 45669	A00.0000								
\$8000 SALE-2 PARC-6/27/86 PARCEL-ID 18-037-1700.000	1,050		1,050						
NIDAY, THOMAS G. & NELZENA	-00-00 24	CARDNER TERRAC	CE		ACG				
RT. 4 BOX 414 PROCTORVILLE, OHIO 45669-000	000	NES OSE EL	1 050	MELTENA NIC	ALLANT				
PARCEL-ID 18-037-1800.000	1,050	00	1,050	MELZENA Nid					
NIDAY, THOMAS G. & MELZENA	-00-00 25	5 GARDNER TERRAC	CE						
RT. 4 BOX 414	0000.00A		JE 510						
PROCTORVILLE, OHIO 45669-000 PARCEL-ID 18-038-0100.000		14,000 VALUE LISTED BEL	15,050	SAME-					
	1.050	14,000	15,050						
	-00-00 20	6 GARDNER TERRAC	CE						
SPURLOCK, INEZ M. RT. 4 BCX 415	A00.0000		JE 500						
PROCTORVILLE, OHIO 45669 PARCEL-IC 18-038-0200.000	1,050	00	1,050						
					The second second	-	17 52 232		

OWNER'S NAME	TAX DISTRICT 18-ROM				01/20/89 INTEREST RA PAGE M	NO 2590
MAILING ADDRESS	LAND IMPROVEMEN		TAXES CHARGED	DECEMBER TAXES PENALTY	JUNE PENALTY TOTAL	L C.D. MEMO
URLOCK, INEZ M. T. 4 BOX 415	-00-00 27 GARDNEI 0000.00A RES	ER TERRACE S USE CODE 510	••••••	••••••		
RCCTORVILLE, OHIO 45669 RCEL-ID 18-038-0300.000	1,050 8,61					
	HOMESITE VALUE LIS 1,050 8,68	ISTED BELOW				
ARK, ART E. & BETTIE L. T. 3, GARDNER TERRACE	-00-00 28 GARDNE	ER TERRACE				
RCEL-ID 18-038-0400.000	0000.00A RES					
		00 1,950				
ARK, ART E. & BETTIE L. T. 3, GARDNER TERRACE	-00-00 29 GARDNER	ER TERRACE S USE CODE 500			•••••••••••••••••••••••••••••••••••••••	••••
ROCTORVILLE, OHIO RCEL-ID 18-038-0500.000		00 780				
ARK, ART E. & BETTIE L. T. 3, GARDNER TERRACE ROCTORVILLE, OHIO	-00-00 30 GARDNE	R TERRACE USE CODE 510				
RCEL-ID 18-038-0600.000	1,050 10,77 HOMESITE VALUE LIS	770 11,820 ISTED BELOW				
	1,050 10,7	770 11,820				
LEN, JOHN P. & JULIA G. 010	-00-00 31 GARDNER	ER TERRACE S USE CODE 500			••••••	•••••••
/O BANCOHIO MORTGAGE COM. 1 NORTH HIGH STREET		00 1,050				
OLUMBUS, OHIO 43251 RCEL-ID 18-038-0700.000				1		
LEN, JOHN P. & JULIA G. 010	-00-00 32 GARDNER	ER TERRACE	••••••	••••••••••••	••••••	
/O BANCOHIO MORTGAGE COM. 1 NORTH HIGH STREET	0000.00A RES 1,050 16,73	S USE CODE 510 730 17,780				
OLUMBUS, OHIO         43251           RCEL-ID         18-038-0800.000	HOMESITE VALUE LIS 1,050 16,73	ISTED BELOW 730 17,780				
LEN, JCHN P. & JULIA G.	-00-00 33 GARDNER	ER TERRACE		••••••		
010 /O BANCOHIO MORTGAGE COM.	0000.00A RES	S USE CODE 500				
1 NORTH HIGH STREET OLUMBUS, OHIO 43251 RCEL-ID 18-038-0900.000	1,050 0	00 1,050				
ISER, EDWIN L. AND EVELYN L.	- 00-00 36 GARDNER	TERRACE				
T. 4, BOX 385 ROCTORVILLE, OHIO 45669	0000.00A RES	S USE CODE 500				
RCEL-ID 18-038-1000.000		00 00				
-06-88 TRNSF TC 18-038-100						
LIS, BUDDY AND BETTY COLLEEN	N -00-00 36 GARDNE	ER TERRACE	••••••		••••••	
T. 4, BOX 385 ROCTORVILLE, OHIO 45669 RCEL-ID 18-038-1000.000	0000.00A RES					
CEL-10 18-038-1000.000	1,050	00 1,050				
	-	and the second				
	1					
			•			
TAX RATE 3	G	TAX LIST AN	ND DUPLICA OF REAL A	DUBLIC UTILITY PRO		AR 1988
A/R RED FACTOR 04.0546	GE LAWRENCE TAX DISTRICT 18-ROM	COUNTY REAL	AL ESTATE TAXES AND SPI		INTEREST RAT	
OWNER'S NAME MAILING ADDRESS	DESCRIPTI	TION	TAXES CHARGED	DECEMBER PENALTY	JUNE DENALTY TOTAL	
MAILING ADDRESS	LAND IMPROVEMEN	ENTS TOTAL VALUE	TARES STATES	TAXES	TAXES PENALTY DELINQUEN	T DATE
5-06-88 TRNSF FROM 18-038-100	0.000 KAISER, ED	WIN L. AND EVEL				
2-09-88 41.10 AISER, EDWIN L. AND EVELYN L.						/
	0000.00A RES	S USE CODE 510				
ARCEL-ID 18-038-1100.000		00 00	And Contract of the			
5-06-88 TRNSF TO 18-038-110	0.000 ELLIS, BUD	DY AND BETTY CU				

	HOMESITE VALUE LISTED BELOW			
-04-99 TRASE EROM 18-038-110	1,050 18,600 19,650 0.000 KAISER, EDWIN L. AND EVEL			
7/7 /7			and the second sec	
		•••••••••••••••••••••••••••••••••••••••		
LLIS, BUDDY AND BETTY COLLEEN	0000.00A RES USE CODE 500			
ROUTE 4 BCX 385	UUUU.UUA NES OSE CODE SOC			
ARCEL-ID 18-038-1200.000	1,050 00 1,050			
	.000 KAISER, EDWIN L. AND EVEL			
2-09-88 41.10			••••••••••••••••••••••	
ATCED CONTAL AND EVELVN I	-00-00 34 GARDNER LERRACE			
GARDEN TERRACE	0000.00A RES USE CODE SOU			
PROCTORVILLE, OHIO 45669	00 00 00			
5-06-88 TRNSF TO 18-038-120	0.000 ELLIS, BUDDY AND BETTY CO			
			••••	
HARRIS, DAVID L. & PAMELA J.	-00-00 37 GARDNER TERRACE			
013	0000.00A RES USE CODE 510			
C/D CITYFED MORTGAGE COMPANY	1,050 23,580 24,630			
ATTH TAX DEFAILT	HOMESITE VALUE LISTED BELOW			
SPRINGEIELD. OHIO 45501	1,050 23,580 24,630			
			••••	
ARRIS, DAVID L. & PAMELA J.	-00-00 38 GARDNER TERRACE			
013	0000.00A RES USE CODE 500			
CID CITYFED MORTGAGE COMPANY	1,050 00 1,050			
ATTM TAX DEPARTMENT	1,050 00 1,050			
30 WARDER STREET SPRINGFIELD, OHIO 45501				
			••••••••••••••••••••••••••	
	-00-00 39 GARDNER TERRACE			
ANGELO, TUNY D. & DUNNA	W1/2 20' DN GARDNER DRADJ. LO 0000.00A RES USE CODE 500			
RT. 4 BOX 390 GARDNER T	T 0000.00A RES USE CODE 500			
PROCTORVILLE, OHIO 45669	530 00 530	A REAL PROPERTY AND A REAL		
PARCEL-ID 18-038-1500.000	550			
	-00-00 39 GARDNER TERRACE			
ANGELO, TONY & DUNNA	LESS HI12 201 GARONER DR. ADJ	and the second se		
R. 4 BOX 390	LESS W1/2 20° GARDNER DR. ADJ 0000.00A RES USE CODE 500			
PROCIORVILLE, UNIC 49009				
and the second se				
	And the second			

-

OWNER'S NAME	A COLUMN TWO IS NOT					01/2	0/89 INTEREST R/ PAGE	NO 2592
MAILING ADDRESS	LAND	DESCRIPTION IPROVEMENTS T	OTAL VALUE	TAXES CHARGED	DECEMBER TAXES PE	NALTY JUNE TAXES	PENALTY TOTAL DELINQUE	CO.
PARCEL-ID 18-038-1600.000	530	00	530					
NGELO, TONY D. & DONNA L.	-00-00 40							
/O TONY D. ANGELO RT. 4 BOX 390 GARDNER T	0000.00A	GARDNER TERR RES USE C						•••••••
PROCTORVILLE, OHIO 45669 ARCEL-ID 18-038-1700.000	1,050	00	1,050					
NGELC, TONY D. & DONNA /O TONY D. ANGELO	-00-00 41 0000.00A	GARDNER TERR	ACE ODE 510	•••••••••••••••••••••••••••••••••••••••	•••••••	•••••	•••••••••••••••••••••••••••••••••••••••	••••
RT. 4 BOX 390 GARDNER T PROCTORVILLE, OHIO BAD CHECK TAX RESTORED 9-19-8	HOMESITE VA	18,900 LUE LISTED B			S Z I C	30 5300		
ARCEL-ID 18-038-1800.000		18,900						
RT. 4 BOX 391 PROCTORVILLE, OHIO 45669	-00-00 42 0000.00A	GARDNER TERR	ACE ODE 510					
ARCEL-ID 18-039-0100.000	1.050 HOMESITE VA	LUE LISTED B		Phyllis J. Thacke	R			
UFFMAN, LINDA L.	1,050	16,860 GARDNER TERR	111910					
PROCTORVILLE, OHIO 45669	0000.00A	RES USE CI	DDE 500					
ARCEL-ID 18-039-0200.000	1,090	00	1,090	- SAMe -				
UFFMAN, LINDA L. RT. 4 BOX 391	-00-00 44 0000.00A	GARDNER TERR	AC E		•••••••	•••••	•••••••••••••••••	
PROCTORVILLE, OHIO 45669 ARCEL-ID 18-039-0300.000	1,090	00	1,090	-SAMe-				
DNNETT, RICHARD B. & KATHLEEN	-00-00 45	GARDNER TERR	ACE					
RT. 4 BOX 393 PROCTORVILLE, OHIO 45669-0000	A00.0000	RES USE CO	DDE 500					
ARCEL-ID 18-039-0400.000	480	00	480		Definited -			
DNNETT, RICHARD Β. & KATHLEEN RT. 4 BOX 393	-00-00 46	GARDNER TERR	ACE		•••••••••	•••••	•••••••••••••••••	•••••••
PROCTORVILLE, OHIO 45669 ARCEL-ID 18-039-0500.000	1,050	RES USE CI	CONTRACTOR OF THE OWNER OF					
	HOMESITE VAL	LUE LISTED BI	18,900 ELOW 18,900					
ONNETT, RICHARD B. & KATHLEEN				••••••	•••••••••••	•••••	•••••••••••••••••	
RT. 4 BOX 393 PROCTORVILLE, DHIO 45669-0000		RES USE CO	1000					
		00						
DNNETT, RICHARD B. & KATHLEEN RT. 4 BOX 393	-00-00 48 0000.00A	CARDNER TERRA	ACE	••••••	•••••••••••	•••••	•••••••	
PROCTORVILLE, OHIO 45669-0000		00	1,050			al Massi		
DNNETT, RICHARD B. AND K. A.	-00-00 49	GARDNER TERR	ACE					
A REAL PROPERTY AND A REAL								
				Contraction of				
								6
								6
TAX RATE 3 A/R RED FACTOR 04.0546 OTH RED FACTOR 05.2538			OUNTY REAL	D DUPLICA OF REAL			TAX YE/ INTEREST RA	
OWNER'S NAME MAILING ADDRESS		DESCRIPTION	DTAL VALUE	TAXES CHARGED	DECEMBER TAXES PEI	NALTY JUNE TAXES	PENALTY TOTAL DELINQUE	C.D. HENO
	IN							
/O R. B. AND K. A. BONNETT RT. 4 BOX 393 PROCTORVILLE, DHIO 45669-0000		RES USE CO	DE 500					
ARCEL-ID 18-039-0800.000	-00-00 50	GARDNER TERRA	ACE		•••••••		••••••	
UDREY C/O CITIZEN MTG. CORP. 019	A00.0000	RES USE CO	ODE 500					
C/O FIREMAN'S FUND MORT. CORP 27555 FARMINGTON ROAD	1,050	00	1,050					
P. O. BOX 1800 FARMINGTON HILLS, M 48018								
ARCEL-ID 18-039-0900.000							A CONTRACTOR OF A CONTRACTOR OFTA CONTRACTOR O	

CITIZENS MORTGAGE CORP.	0000.00A	RES USE COD	E 510				CONTRACTOR OF THE		
EISSS I AMILIATO I CHI MONO		15,930 LUE LISTED BEL 15,930							
P. C. BOX 1800 FARMINGTON HILLS, M 48018 PARCEL-ID 18-039-1000.000	TY REAL PROPERTY								-
NEFF, CARL B. & HELEN G. RT. 4, BOX 402	-00-00 52	GARDNER TERRAC RES USE COD	E						
		00							
	-00-00 53	GARDNER TERRAC	F	••••••					
RT. 4, BOX 402	A00.0000	RES USE COD	E 500			1-1			
PARCEL-ID 18-039-1200.000									
R. 4 BOX 384	-00-00 54 0000.00A	RES USE COD	E 500						
PARCEL-ID 18-039-1300.000		00							
R. 4 BOX 384	-00-00 33	GARDNER TERRAC RES USE COD	-						
PROCTORVILLE, OHIO 45669 PARCEL-ID 18-039-1400.000	HOMESITE VA	10,810 LUE LISTED BEL	CW		R. March	ALC: No.			-
	1,050	10,810	11,860					••••••	
HARRIS, RICK & LINDA	-00-00 56	GARDNER TERRAC RES USE COD	E						-
PROCTORVILLE, OHIO 45669 PARCEL-ID 18-039-1500.000	1,050		1,050						
WEBB, SCOTT JR. AND DANNIS J. C/O FULTON AND GOSS INC.		GARDNER TERRAC RES USE COD							
021 C/O SOUTHMARK MORTGAGE CORP. CUSTOMER SERVICE DEPT.	1,050	00	1,050						
COSTOMER SERVICE DEFIN P. O. BOX 353 LOUISVILLE, KY. 40201-997 PARCEL-ID 18-039-1600.000	6								
							20 2.72		-
	Part Part Part Part								

C-23582 AIP ۴

	LAND IMPROVEMENTS TOTAL VALUE	TAXES CHARGED	DECEMBER	PENALTY JUI	NE PENALTY	TOTAL DELINQUENT	C.D. DATE	MEMO
WEBB, SCOTT JR. AND DANNIS J.	-00-00 58 GARDNER TERRACE							
C/O FULTON AND GOSS INC. 021 C/O SCUTHMARK MORTGAGE CORP.	0000.00A RES USE CODE 51							
CUSTOMER SERVICE DEPT. P. O. BOX 353	HOMESITE VALUE LISTED BELOW 1,050 14,470 15,52					90.000		
LOUISVILLE, KY. 40201-997 PARCEL-ID 18-039-1700.000								
WEBB, SCOTT JR. AND DANNIS J. C/O FULTON AND GOSS INC. 021	-00-00 59 GARDNER TERRACE 0000.00A RES USE CODE 50	0		•••••	•••••	••••••	•••••	
C/O SOUTHMARK MORTGAGE CORP. CUSTOMER SERVICE DEPT.	1,170 00 1,17	0						
P. C. BCX 353 LOUISVILLE, KY. 40201-997 PARCEL-ID 18-039-1800.000	6							
HOOVER, DAVY L.	-00-00 60 GARDNER TERRACE	•••••••••••••••••••••••••••••••••••••••	•••••••					
RT. 4 BOX 406 PROCIORVILLE, DHIO 45669-000 PARCEL-ID 18-040-0100.000	DODD DOA DES USE CODE ED					1 200		
		0						
HOOVER, DAVY L. RT. 4 BOX 406 PROCTORVILLE, OHIO 45669-000	-00-00 61 GARDNER TERRACE 0000.00A RES USE CODE 51	0			•••••	•••••	•••••	
PARCEL-ID 18-040-0200.000	1,050 13,600 14,65 HOMESITE VALUE LISTED BELOW	0						
COVER, DAVY L.	1,050 13,600 14,65							
PROCTORVILLE, OHIO 45669-000	-00-00 62 GARDNER TERRACE 0000.00A RES USE CODE 50	0						
ARCEL-ID 18-040-0300.000	1,050 00 1,05	0	-					
RT. 4 BOX 405	-00-00 63,64 GARDNER TERRACE 0000.00A RES USE CODE 51	0	••••••	•••••	•••••	••••••	•••••	
PROCTORVILLE, OH. 45669-000 PARCEL-ID 18-040-0400.000	0 1,050 14,160 15,21	VI STANDARD				196.7		
	HOMESITE VALUE LISTED BELOW 1,050 14,160 15,21	0						
	UNION ROME SUB SEWER ASSESSMEN T RES USE CODE 50							
PARCEL-ID 18-040-0400.222	00 00 00 0							
NEFF, CARL B. & HELEN G. PROCTORVILLE, OHIO PARCEL-ID 18-040-0500.000	-00-00 65 GARDNER TERRACE 0000.00A RES USE CODE 50	0				Barne in		
	1,050 00 1,05	0						
NEFF, CARL B. & HELEN G. RT. 4, BOX 402	-00-00 66 GARDNER TERRACE 0000.00A RES USE CODE 51	0	••••••	••••	•••••	••••••	•••••	
PROCTORVILLE, DHID ARCEL-ID 18-040-0600.000	1,050 13,040 14,09		14.		1987 (307)	1.1.200		
		AND DUPLICA OF REAL					988	
A/R RED FACTOR 04.0546 OTH RED FACTOR 05.2538		REAL ESTATE TAXES AND S	PECIAL ASSES	SSMENTS 01	INT	EREST RATE PAGE NO	2595	NENO
A/R RED FACTOR 04.0546	LAWRENCE TAX DISTRICT 18-ROME TWP-FAIRLAN	REAL ESTATE TAXES AND S		SMENTS	INT	EREST RATE PAGE NO		мемо
A/R RED FACTOR 04.0546 OTH RED FACTOR 05.2538	LAWRENCE TAX DISTRICT 18-ROME TWP-FAIRLAN DESCRIPTION	REAL ESTATE TAXES AND S D S.D. TAXES CHARGED	DECIAL ASSES	SSMENTS 01	INT	EREST RATE PAGE NO	2595	мемо
A/R RED FACTOR 04.0546 OTH RED FACTOR 05.2538	LAWRENCE TAX DISTRICT 18-ROME TWP-FAIRLAN DESCRIPTION LAND IMPROVEMENTS TOTAL VALUE HDMESITE VALUE LISTED BELOW	REAL ESTATE TAXES AND S	DECIAL ASSES	SSMENTS 01	INT	EREST RATE PAGE NO	2595	мемо
A/R RED FACTOR 04.0546 OTH RED FACTOR 05.2538 OWNER'S NAME MAILING ADDRESS	LAWRENCE TAX DISTRICT 18-ROME TWP-FAIRLAN DESCRIPTION LAND IMPROVEMENTS TOTAL VALUE HDMESITE VALUE LISTED BELOW 1,050 13,430 14,48 -00-00 67 GARDNER TERRACE	TAXES CHARGED	DECIAL ASSES	SSMENTS 01	INT	EREST RATE PAGE NO	2595	мемо
A/R RED FACTOR 04.0546 OTH RED FACTOR 05.2538 OWNER'S NAME MAILING ADDRESS NEFF, CARL B. & HELEN G. RT. 4, BOX 402 PROCTORVILLE, OHIO PARCEL-ID 18-040-0700.000 BURCHAM, RAYNOR V. & VIRGINIA	LAWRENCE TAX DISTRICT 18-ROME TWP-FAIRLAN DESCRIPTION LAND IMPROVEMENTS TOTAL VALUE HOMESITE VALUE LISTED BELOW 1,050 13,430 14,48 -00-00 67 GARDNER TERRACE 0000.00A RES USE CODE 50 1,050 00 1,05 -00-00 68 GARDNER TERRACE	TAXES CHARGED	DECIAL ASSES	SSMENTS 01	INT	EREST RATE PAGE NO	2595	мемо
A/R RED FACTOR 04.0546 OTH RED FACTOR 05.2538 OWNER'S NAME MAILING ADDRESS NEFF, CARL B. & HELEN G. RI. 4, BOX 402 PROCTORVILLE, OHIO PARCEL-ID 18-040-0700.000 BURCHAM, RAYNOR V. & VIRGINIA P.O. BOC 677 PROCTORVILLE, OHIO 45669	LAWRENCE TAX DISTRICT 18-ROME TWP-FAIRLAN DESCRIPTION LAND IMPROVEMENTS TOTAL VALUE HDMESITE VALUE LISTED BELOW 1,050 13,430 14,48 -00-00 67 GARDNER TERRACE 0000.00A RES USE CODE 50 1,050 00 1,05 -00-00 68 GARDNER TERRACE 0000.00A RES USE CODE 50	TAXES CHARGED TAXES CHARGED Reger W.+ Sandra L	DECIAL ASSES	SSMENTS 01	INT	EREST RATE PAGE NO	2595	MEMO
A/R RED FACTOR 04.0546 OTH RED FACTOR 05.2538 OWNER'S NAME MAILING ADDRESS NEFF, CARL B. & HELEN G. RT. 4, BOX 402 PROCTORVILLE, OHIO PARCEL-ID 18-040-0700.000 EURCHAM, RAYNOR V. & VIRGINIA P.O. BOC 677	LAWRENCE TAX DISTRICT 18-ROME TWP-FAIRLAN DESCRIPTION LAND IMPROVEMENTS TOTAL VALUE HDMESITE VALUE LISTED BELOW 1,050 13,430 14,48 -00-00 67 GARDNER TERRACE 0000.00A RES USE CODE 50 1,050 00 1,05 -00-00 68 GARDNER TERRACE 0000.00A RES USE CODE 50	TAXES CHARGED TAXES CHARGED Reger W.+ Sandra L	DECIAL ASSES	SSMENTS 01	INT	EREST RATE PAGE NO	2595	мемо
A/R RED FACTOR 04.0546 OTH RED FACTOR 05.2538 OWNER'S NAME MAILING ADDRESS NEFF, CARL B. & HELEN G. RT. 4, BOX 402 PROCTORVILLE, OHIO PARCEL-ID 18-040-0700.000 BURCHAM, RAYNOR V. & VIRGINIA P.O. BOC 677 PROCTORVILLE, OHIO 45669 PARCEL-ID 18-040-0800.000	LAWRENCE TAX DISTRICT 18-ROME TWP-FAIRLAN DESCRIPTION LAND IMPROVEMENTS TOTAL VALUE HDMESITE VALUE LISTED BELOW 1,050 13,430 14,48 -00-00 67 GARDNER TERRACE 0000.00A RES USE CODE 50 1,050 00 1,05 -00-00 68 GARDNER TERRACE 0000.00A RES USE CODE 50 750 00 75	TAXES CHARGED TAXES CHARGED Reger W.+ Sandra L	DECIAL ASSES	SSMENTS 01	INT	EREST RATE PAGE NO	2595	мемо
A/R RED FACTOR 04.0546 OTH RED FACTOR 05.2538 OWNER'S NAME MAILING ADDRESS NEFF, CARL B. & HELEN G. RI. 4, BOX 402 PROCTORVILLE, OHIO PARCEL-ID 18-040-0700.000 BURCHAM, RAYNOR V. & VIRGINIA P.O. BOC 677 PROCTORVILLE, OHIO 45669 PARCEL-ID 18-040-0800.000 BURCHAM, RAYNOR V. & VIRGINIA P.O. BOX 677 PROCTORVILLE, OHIO 45669	LAWRENCE TAX DISTRICT 18-ROME TWP-FAIRLAN DESCRIPTION LAND IMPROVEMENTS TOTAL VALUE HOMESITE VALUE LISTED BELOW 1,050 13,430 14,48 -00-00 67 GARDNER TERRACE 0000.00A RES USE CODE 50 1,050 00 1,05 -00-00 68 GARDNER TERRACE 0000.00A RES USE CODE 50 750 00 75 -00-00 69 GARDNER TERRACE 0000.00A RES USE CODE 50	TAXES CHARGED TAXES CHARGED Reger W.+ Sandra L	DECIAL ASSES	SSMENTS 01	INT	EREST RATE PAGE NO	2595	мемо
A/R RED FACTOR 04.0546 OTH RED FACTOR 05.2538 OWNER'S NAME MAILING ADDRESS NEFF, CARL B. & HELEN G. RT. 4, BOX 402 PROCTORVILLE, OHIO PARCEL-ID 18-040-0700.000 EURCHAM, RAYNOR V. & VIRGINIA P.O. BOC 677 PROCTORVILLE, OHIO 45669 PARCEL-ID 18-040-0800.000	LAWRENCE TAX DISTRICT 18-ROME TWP-FAIRLAN DESCRIPTION LAND IMPROVEMENTS TOTAL VALUE HOMESITE VALUE LISTED BELOW 1,050 13,430 14,48 -00-00 67 GARDNER TERRACE 0000.00A RES USE CODE 50 1,050 00 1,05 -00-00 68 GARDNER TERRACE 0000.00A RES USE CODE 50 750 00 75 -00-00 69 GARDNER TERRACE	TAXES CHARGED TAXES CHARGED Reger W.+ Sandra L	DECIAL ASSES	SSMENTS 01	INT	EREST RATE PAGE NO	2595	MEMO
A/R RED FACTOR 04.0546 OTH RED FACTOR 05.2538 OWNER'S NAME MAILING ADDRESS NEFF, CARL B. & HELEN G. RT. 4, BOX 402 PROCTORVILLE, OHIO PARCEL-ID 18-040-0700.000 BURCHAM, RAYNOR V. & VIRGINIA P.O. BOC 677 PROCTORVILLE, OHIO 45669 PARCEL-ID 18-040-0800.000 BURCHAM, RAYNOR V. & VIRGINIA P.O. BOX 677 PROCTORVILLE, OHIO 45669 PARCEL-ID 18-040-0900.000	LAWRENCE TAX DISTRICT         COUNTY I 18-ROME TWP-FAIRLAN           DESCRIPTION           LAND         IMPROVEMENTS         TOTAL VALUE           HOMESITE         VALUE LISTED BELOW         1,050         13,430         14,48           -00-00         67         GARDNER TERRACE         0000.00A         RES         USE         CODE         50           1,050         00         1,055         00         1,055         1,055         00         1,055           -00-00         68         GARDNER         TERRACE         0000.00A         RES         USE         CODE         50           -00-00         69         GARDNER         TERRACE         0000.00A         75           -00-00         69         GARDNER         TERRACE         50           -00-00         75         00         75           -00-00         70         GARDNER         TERRACE	TAXES CHARGED TAXES CHARGED CO CO CO CO CO CO CO CO CO CO	DECIAL ASSES	SSMENTS 01	INT	EREST RATE PAGE NO	2595	MEMO
A/R RED FACTOR 04.0546 OTH RED FACTOR 05.2538 OWNER'S NAME MAILING ADDRESS NEFF, CARL B. & HELEN G. RT. 4, BOX 402 PROCTORVILLE, OHIO PARCEL-ID 18-040-0700.000 EURCHAM, RAYNOR V. & VIRGINIA P.O. BOC 677 PROCTORVILLE, OHIO 45669 PARCEL-ID 18-040-0800.000 BURCHAM, RAYNOR V. & VIRGINIA P.O. BOX 677 PROCTORVILLE, OHIO 45669 PARCEL-ID 18-040-0900.000 BURCHAM, RAYNOR V. & VIRGINIA P.O. BOX 677 PROCTORVILLE, OHIO 45669	LAWRENCE TAX DISTRICT         COUNTY I 18-ROME TWP-FAIRLAN           DESCRIPTION           LAND         IMPROVEMENTS         TOTAL VALUE           HOMESITE         VALUE LISTED BELOW         1,050         13,430         14,48           -00-00         67         GARDNER TERRACE         0000.00A         RES         USE         CODE         50           1,050         00         1,050         00         1,050         1,050           -00-00         68         GARDNER TERRACE         0000.00A         RES         USE         CODE         50           -00-00         69         GARDNER TERRACE         00         75         750         00         75           -00-00         69         GARDNER TERRACE         50         750         00         75           -00-00         70         GARDNER TERRACE         50         75         50         75	TAXES CHARGED TAXES CHARGED Roger W.+ Sandra L Roger - same	DECIAL ASSES	SSMENTS 01	INT	EREST RATE PAGE NO	2595	MEMO
A/R RED FACTOR 04.0546 OTH RED FACTOR 05.2538 OWNER'S NAME MAILING ADDRESS NEFF, CARL B. & HELEN G. RT. 4, BOX 402 PROCTORVILLE, OHIO PARCEL-ID 18-040-0700.000 BURCHAM, RAYNOR V. & VIRGINIA P.O. BOC 677 PROCTORVILLE, OHIO 45669 PARCEL-ID 18-040-0800.000 BURCHAM, RAYNOR V. & VIRGINIA P.O. BOX 677 PROCTORVILLE, OHIO 45669 PARCEL-ID 18-040-0900.000	LAWRENCE TAX DISTRICT         COUNTY I 18-ROME TWP-FAIRLAN           DESCRIPTION           LAND         IMPROVEMENTS         TOTAL VALUE           HOMESITE         VALUE LISTED BELOW         1,050         13,430         14,48           -00-00         67         GARDNER TERRACE         0000.00A         RES         USE         CODE         50           1,050         00         1,055         00         1,055         1,055         00         1,055           -00-00         68         GARDNER         TERRACE         0000.00A         RES         USE         CODE         50           -00-00         69         GARDNER         TERRACE         0000.00A         75           -00-00         69         GARDNER         TERRACE         50           -00-00         75         00         75           -00-00         70         GARDNER         TERRACE	TAXES CHARGED TAXES CHARGED Roger W.+ Sandra L Roger - same	DECIAL ASSES	SSMENTS 01	INT	EREST RATE PAGE NO	2595	MEMO
A/R RED FACTOR 04.0546 OTH RED FACTOR 05.2538 OWNER'S NAME MAILING ADDRESS NEFF, CARL B. & HELEN G. RT. 4, BOX 402 PROCTORVILLE, OHIO PARCEL-ID 18-040-0700.000 BURCHAM, RAYNOR V. & VIRGINIA P.O. BOC 677 PROCTORVILLE, OHIO 45669 PARCEL-ID 18-040-0800.000 BURCHAM, RAYNOR V. & VIRGINIA P.O. BOX 677 PROCTORVILLE, OHIO 45669 PARCEL-ID 18-040-0900.000 BURCHAM, RAYNOR V. & VIRGINIA P.O. BOX 677 PROCTORVILLE, OHIO 45669 PARCEL-ID 18-040-0900.000	LAWRENCE TAX DISTRICT         COUNTY I 18-ROME TWP-FAIRLAN           DESCRIPTION           LAND         IMPROVEMENTS         TOTAL VALUE           HOMESITE         VALUE LISTED BELOW         1,050         13,430         14,48           -00-00         67         GARDNER TERRACE         0000.00A         RES         USE         CODE         50           1,050         00         1,050         00         1,055         00         1,055           -00-00         68         GARDNER TERRACE         0000.00A         RES         USE         CODE         50           -00-00         69         GARDNER TERRACE         0000.00A         RES         USE         CODE         50           -00-00         69         GARDNER TERRACE         0000.00A         RES         USE         CODE         50           -00-00         70         GARDNER TERRACE         0000.00A         75         00         75           -00-00         70         GARDNER TERRACE         0000.00A         RES         USE         CODE         50           750         00         75         00         75         75         75         75         75         75         75         75 </td <td>TAXES CHARGED TAXES CHARGED CO CO CO CO CO CO CO CO CO CO</td> <td>DECIAL ASSES</td> <td>SSMENTS 01</td> <td>INT</td> <td>EREST RATE PAGE NO</td> <td>2595</td> <td>MEMO</td>	TAXES CHARGED TAXES CHARGED CO CO CO CO CO CO CO CO CO CO	DECIAL ASSES	SSMENTS 01	INT	EREST RATE PAGE NO	2595	MEMO
A/R RED FACTOR 04.0546 OTH RED FACTOR 05.2538 OWNER'S NAME MAILING ADDRESS NEFF, CARL B. & HELEN G. RT. 4, BOX 402 PROCTORVILLE, OHIO PARCEL-1D 18-040-0700.000 EURCHAM, RAYNOR V. & VIRGINIA P.O. BOC 677 PROCTORVILLE, OHIO 45669 PARCEL-ID 18-040-0800.000 BURCHAM, RAYNOR V. & VIRGINIA P.O. BOX 677 PROCTORVILLE, OHIO 45669 PARCEL-ID 18-040-0900.000 BURCHAM, RAYNOR V. & VIRGINIA P.O. BOX 677 PROCTORVILLE, OHIO 45669 PARCEL-ID 18-040-0900.000	LAWRENCE TAX DISTRICT         COUNTY I 18-ROME TWP-FAIRLAN           DESCRIPTION           LAND         IMPROVEMENTS         TOTAL VALUE           HOMESITE         VALUE LISTED BELOW         1,050         13,430         14,48           -00-00         67         GARDNER TERRACE         0000.00A         RES         USE         CODE         50           1,050         00         1,050         00         1,050         1,050           -00-00         68         GARDNER TERRACE         0000.00A         RES         USE         CODE         50           -00-00         69         GARDNER TERRACE         000         75         750         00         75           -00-00         70         GARDNER TERRACE         0000.00A         RES         USE         CODE         50           750         00         75         00         75         75         75         75           -00-00         70         GARDNER         TERRACE         0000.00A         RES         USE         CODE         50           -00-00         71         GARDNER         TERRACE         50         75         75         75         75         75         75         75 </td <td>TAXES CHARGED TAXES CHARGED TAXES CHARGED Roger W.+ Sandra L Roger - same</td> <td>DECIAL ASSES</td> <td>SSMENTS 01</td> <td>INT</td> <td>EREST RATE PAGE NO</td> <td>2595</td> <td>MEMO</td>	TAXES CHARGED TAXES CHARGED TAXES CHARGED Roger W.+ Sandra L Roger - same	DECIAL ASSES	SSMENTS 01	INT	EREST RATE PAGE NO	2595	MEMO
A/R RED FACTOR 04.0546 OTH RED FACTOR 05.2538 OWNER'S NAME MAILING ADDRESS NEFF, CARL B. & HELEN G. RT. 4, BOX 402 PROCTORVILLE, OHIO PARCEL-ID 18-040-0700.000 BURCHAM, RAYNOR V. & VIRGINIA P.O. BOC 677 PROCTORVILLE, OHIO 45669 PARCEL-ID 18-040-0800.000 BURCHAM, RAYNOR V. & VIRGINIA P.O. BOX 677 PROCTORVILLE, OHIO 45669 PARCEL-ID 18-040-0900.000 BURCHAM, RAYNOR V. & VIRGINIA P.O. BOX 677 PROCTORVILLE, OHIO 45669 PARCEL-ID 18-040-1000.000 JOHNSON RENTAL, INC. P. O. BOX 469 PROCTORVILLE, OH. 45669-00 PARCEL-ID 18-040-1100.000	LAWRENCE TAX DISTRICT         COUNTY I 18-ROME TWP-FAIRLAN           DESCRIPTION           LAND         IMPROVEMENTS         TOTAL VALUE           HOMESITE         VALUE LISTED BELOW 1,050         13,430         14,48           -00-00         67         GARDNER TERRACE         0000.00A         RES         USE         CODE         50           1,050         00         1,050         00         1,050 <td< td=""><td>REAL ESTATE TAXES AND S D S.D. TAXES CHARGED Roger W. + Sandra L Roger W. + Sandra L Roger Same</td><td>DECIAL ASSES</td><td>SSMENTS 01</td><td>INT</td><td>EREST RATE PAGE NO</td><td>2595</td><td>MEMO</td></td<>	REAL ESTATE TAXES AND S D S.D. TAXES CHARGED Roger W. + Sandra L Roger W. + Sandra L Roger Same	DECIAL ASSES	SSMENTS 01	INT	EREST RATE PAGE NO	2595	MEMO
A/R RED FACTOR 04.0546 OTH RED FACTOR 05.2538 OWNER'S NAME MAILING ADDRESS NEFF, CARL B. & HELEN G. RT. 4, BOX 402 PROCTORVILLE, OHIO PARCEL-ID 18-040-0700.000 BURCHAM, RAYNOR V. & VIRGINIA P.O. BOC 677 PROCTORVILLE, OHIO 45669 PARCEL-ID 18-040-0800.000 BURCHAM, RAYNOR V. & VIRGINIA P.O. BOX 677 PROCTORVILLE, OHIO 45669 PARCEL-ID 18-040-0900.000 BURCHAM, RAYNOR V. & VIRGINIA P.O. BOX 677 PROCTORVILLE, OHIO 45669 PARCEL-ID 18-040-1000.000 JOHNSON RENTAL, INC. P. O. BOX 469 PARCEL-ID 18-040-1100.000 JOHNSON, RICHARD R. BOX 469	LAWRENCE TAX DISTRICT         COUNTY I 18-ROME TWP-FAIRLAN           DESCRIPTION           LAND         IMPROVEMENTS         TOTAL VALUE           HOMESITE         VALUE LISTED BELOW         1,050         13,430         14,48           -00-00         67         GARDNER TERRACE         0000.00A         RES         USE         CODE         50           1,050         00         1,050         00         1,050         1,050           -00-00         68         GARDNER TERRACE         0000.00A         RES         USE         CODE         50           -00-00         69         GARDNER TERRACE         000         75         00         75           -00-00         69         GARDNER TERRACE         0000.00A         RES         USE         CODE         50           750         00         75         00         75         75         00         75           -00-00         70         GARDNER TERRACE         0000.00A         RES         USE         CODE         50           -00-00         71         GARDNER TERRACE         0000.00A         RES         USE         CODE         50           -00-00         71         GARDNER TERRACE	REAL ESTATE TAXES AND S D S.D. TAXES CHARGED Roger W. + Sandra L Roger W. + Sandra L Roger Same	DECIAL ASSES	SSMENTS 01	INT	EREST RATE PAGE NO	2595	MEMO
A/R RED FACTOR 04.0546 OTH RED FACTOR 05.2538 OWNER'S NAME MAILING ADDRESS NEFF, CARL B. & HELEN G. RT. 4, BOX 402 PROCTORVILLE, OHIO PARCEL-ID 18-040-0700.000 BURCHAM, RAYNOR V. & VIRGINIA P.O. BOC 677 PROCTORVILLE, OHIO 45669 PARCEL-ID 18-040-0800.000 BURCHAM, RAYNOR V. & VIRGINIA P.O. BOX 677 PROCTORVILLE, OHIO 45669 PARCEL-ID 18-040-0900.000 BURCHAM, RAYNOR V. & VIRGINIA P.O. BOX 677 PROCTORVILLE, OHIO 45669 PARCEL-ID 18-040-1000.000 JOHNSON RENTAL, INC. P. O. BOX 469 PARCEL-ID 18-040-1100.000 JOHNSON, RICHARD R. BOX 469 PROCTORVILLE, OHIO PARCEL-ID 18-040-1200.000	LAWRENCE TAX DISTRICT         COUNTY I 18-ROME TWP-FAIRLAN           DESCRIPTION           LAND         IMPROVEMENTS         TOTAL VALUE           HOMESITE         VALUE LISTED BELOW         1,050         13,430         14,48           -00-00         67         GARDNER TERRACE         0000.00A         RES         USE         CODE         50           1,050         00         1,050         00         1,050         1,050           -00-00         68         GARDNER TERRACE         0000.00A         RES         USE         CODE         50           -00-00         69         GARDNER TERRACE         000         75         750         00         75           -00-00         70         GARDNER TERRACE         0000.00A         RES         USE         CODE         50           750         00         75         00         75         75         75         75           -00-00         70         GARDNER         TERRACE         0000.00A         RES         USE         CODE         50           -00-00         71         GARDNER         TERRACE         0000.00A         RES         USE         CODE         50           000	TAXES CHARGED TAXES CHARGED TAXES CHARGED Roger W. + Sandra L Roger W. + Sandra L - same - same	DECIAL ASSES	SSMENTS 01	INT	EREST RATE PAGE NO	2595	MEMO
A/R RED FACTOR 04.0546 OTH RED FACTOR 05.2538 OWNER'S NAME MAILING ADDRESS NEFF, CARL B. & HELEN G. RT. 4, BOX 402 PROCTORVILLE, OHIO PARCEL-ID 18-040-0700.000 BURCHAM, RAYNOR V. & VIRGINIA P.O. BOC 677 PROCTORVILLE, OHIO 45669 PARCEL-ID 18-040-0800.000 BURCHAM, RAYNOR V. & VIRGINIA P.O. BOX 677 PROCTORVILLE, OHIO 45669 PARCEL-ID 18-040-0900.000 BURCHAM, RAYNOR V. & VIRGINIA P.O. BOX 677 PROCTORVILLE, OHIO 45669 PARCEL-ID 18-040-1000.000 JOHNSON RENTAL, INC. P.O. BOX 469 PROCTORVILLE, OHI 45669-000 PARCEL-ID 18-040-1000.000 JOHNSON, RICHARD R. BOX 469 PROCTORVILLE, OHIO PARCEL-ID 18-040-1200.000 OZ-10-88 TRNSF TO 18-040-12	LAWRENCE TAX DISTRICT         COUNTY I 18-ROME TWP-FAIRLAN           DESCRIPTION           LAND         IMPROVEMENTS         TOTAL VALUE           HOMESITE         VALUE LISTED BELOW 1,050         13,430         14,488           -00-00         67         GARDNER TERRACE 0000.00A         SEC CODE         50           1,050         00         1,055         00         1,055           -00-00         68         GARDNER TERRACE 0000.00A         RES USE CODE         50           -00-00         69         GARDNER TERRACE 0000.00A         75         00         75           -00-00         750         00         75         750         00         75           -00-00         70         GARDNER TERRACE 0000.00A         RES USE CODE         50           750         00         75         750         75           -00-00         71         GARDNER TERRACE 0000.00A         75           -00-00         71         GARDNER TERRACE 0000.00A         75           -00-00         72         GARDNER TERRACE 0000.00A         75           -00-00         72         GARDNER TERRACE 0000.00A         75           -00-00         72         GARDNER TERRACE 0000.00A <t< td=""><td>TAXES CHARGED TAXES CHARGED TAXES CHARGED Roger W. + Sandra L Roger W. + Sandra L TAXES CHARGED TAXES CHARGED TAXES CHARGED</td><td>DECIAL ASSES</td><td>SSMENTS 01</td><td>INT</td><td>EREST RATE PAGE NO</td><td>2595</td><td>MEMO</td></t<>	TAXES CHARGED TAXES CHARGED TAXES CHARGED Roger W. + Sandra L Roger W. + Sandra L TAXES CHARGED TAXES CHARGED TAXES CHARGED	DECIAL ASSES	SSMENTS 01	INT	EREST RATE PAGE NO	2595	MEMO
A/R RED FACTOR 04.0546 OTH RED FACTOR 05.2538 WNER'S NAME MAILING ADDRESS NEFF, CARL B. & HELEN G. RT. 4, BOX 402 PROCTORVILLE, OHIO PARCEL-ID 18-040-0700.000 BURCHAM, RAYNOR V. & VIRGINIA P.O. BOC 677 PROCTORVILLE, OHIO 45669 PARCEL-ID 18-040-0800.000 BURCHAM, RAYNOR V. & VIRGINIA P.O. BOX 677 PROCTORVILLE, OHIO 45669 PARCEL-ID 18-040-0900.000 BURCHAM, RAYNOR V. & VIRGINIA P.O. BOX 677 PROCTORVILLE, OHIO 45669 PARCEL-ID 18-040-1000.000 JOHNSON RENTAL, INC. P. O. BOX 469 PARCEL-ID 18-040-100.000 JOHNSON, RICHARD R. BOX 469 PROCTORVILLE, OHI 45669-00 PARCEL-ID 18-040-1200.000 JOHNSON, RICHARD R. BOX 469 PROCTORVILLE, OHIO PARCEL-ID 18-040-1200.000 O2-10-88 TRNSF TO 18-040-12	LAWRENCE TAX DISTRICT         COUNTY I 18-ROME TWP-FAIRLAN           DESCRIPTION           LAND         IMPROVEMENTS         TOTAL VALUE           HOMESITE         VALUE LISTED BELOW 1,050         13,430         14,48           -00-00         67         GARDNER TERRACE 0000.00A         RES USE CODE         50           1,050         00         1,05         00         1,05           -00-00         68         GARDNER TERRACE 0000.00A         RES USE CODE         50           750         00         75         00         75           -00-00         69         GARDNER TERRACE 0000.00A         RES USE CODE         50           750         00         75         00         75           -00-00         70         GARDNER TERRACE         50           0000.00A         RES         USE CODE         50           750         00         75         50         75           -00-00         71         GARDNER TERRACE         50           0000.00A         RES         USE CODE         50           -00-00         72         GARDNER TERRACE         50           000         00         00         00         00	REAL ESTATE TAXES AND S TAXES CHARGED $a = \frac{1}{2} $	DECIAL ASSES	SSMENTS 01	INT	EREST RATE PAGE NO	2595	
A/R RED FACTOR 04.0546 OTH RED FACTOR 05.2538 WNER'S NAME MAILING ADDRESS NEFF, CARL B. & HELEN G. RT. 4, BOX 402 PROCTORVILLE, OHIO PARCEL-ID 18-040-0700.000 BURCHAM, RAYNOR V. & VIRGINIA P.O. BOC 677 PROCTORVILLE, OHIO 45669 PARCEL-ID 18-040-0800.000 BURCHAM, RAYNOR V. & VIRGINIA P.O. BOX 677 PROCTORVILLE, OHIO 45669 PARCEL-ID 18-040-0900.000 BURCHAM, RAYNOR V. & VIRGINIA P.O. BOX 677 PROCTORVILLE, OHIO 45669 PARCEL-ID 18-040-1000.000 JOHNSON RENTAL, INC. P. O. BOX 469 PROCTORVILLE, OH. 45669-00 PARCEL-ID 18-040-1100.000 JOHNSON, RICHARD R. BOX 469 PROCTORVILLE, OHIO PARCEL-ID 18-040-1200.000 OZ-10-88 TRNSF TO 18-040-12	LAWRENCE TAX DISTRICT         COUNTY I 18-ROME TWP-FAIRLAN           DESCRIPTION           LAND         IMPROVEMENTS         TOTAL VALUE           HOMESITE         VALUE LISTED BELOW 1,050         13,430         14,48           -00-00         67         GARDNER TERRACE 0000.00A         RES USE CODE         50           -00-00         68         GARDNER TERRACE 0000.00A         RES USE CODE         50           -00-00         69         GARDNER TERRACE 0000.00A         RES USE CODE         50           750         00         75           -00-00         70         GARDNER TERRACE 0000.00A         FES USE CODE         50           750         00         75         75         75         75           -00-00         70         GARDNER TERRACE         50         75           -00-00         70         GARDNER TERRACE         50           0000.00A         RES         USE CODE         50           750         00         1,05         75           -00-00         71         GARDNER TERRACE         50           000         1,050         00         1,05           -00-00         72         GARDNER TERRACE         50	REAL ESTATE TAXES AND S D S.D. TAXES CHARGED Roger W. + Sandra L Roger W. + Sandra L Roger Same Same Same Same Same Same Same	DECIAL ASSES	SSMENTS 01	INT	EREST RATE PAGE NO	2595	
A/R RED FACTOR 04.0546 OTH RED FACTOR 05.2538 OWNER'S NAME MAILING ADDRESS NEFF, CARL B. & HELEN G. RT. 4, BOX 402 PROCTORVILLE, OHIO PARCEL-ID 18-040-0700.000 BURCHAM, RAYNOR V. & VIRGINIA P.O. BOC 677 PROCTORVILLE, OHIO 45669 PARCEL-ID 18-040-0800.000 BURCHAM, RAYNOR V. & VIRGINIA P.O. BOX 677 PROCTORVILLE, OHIO 45669 PARCEL-ID 18-040-0900.000 BURCHAM, RAYNOR V. & VIRGINIA P.O. BOX 677 PROCTORVILLE, OHIO 45669 PARCEL-ID 18-040-1000.000 JOHNSON RENTAL, INC. P. O. BOX 469 PARCEL-ID 18-040-1000.000 JOHNSON, RICHARD R. BOX 469 PROCTORVILLE, OHIO 45669-000 PARCEL-ID 18-040-1200.000 O2-10-88 TRNSF TO 18-040-12 LUTZ, HARRIET ROUTE 4 GARDENER TERRACE PROCTORVILLE, OHIO 45669 PARCEL-ID 18-040-1200.000 02-10-88 TRNSF FROM 18-040-12	LAWRENCE TAX DISTRICT         COUNTY I 18-ROME TWP-FAIRLAN           DESCRIPTION           LAND           IMPROVEMENTS           TOTAL VALUE           HOMESITE VALUE LISTED BELOW           1,050           1,050           0000.00A           RES USE CODE           0000.00A           RES USE CODE           000           1,050           000           1,050           000           1,050           000           750           00           750           000           750           1,050           000           1,050           1,050           1,050           00           00           1,050           1,050           1,050           1,050           1,050	REAL ESTATE TAXES AND S D S.D. TAXES CHARGED O O O O O O O O	DECIAL ASSES	SSMENTS 01	INT	EREST RATE PAGE NO	2595	
A/R RED FACTOR 04.0546 OTH RED FACTOR 05.2538 WAILING ADDRESS NEFF, CARL B. & HELEN G. RT. 4, BOX 402 PROCTORVILLE, OHIO PARCEL-ID 18-040-0700.000 BURCHAM, RAYNOR V. & VIRGINIA P.O. BOC 677 PROCTORVILLE, OHIO 45669 PARCEL-ID 18-040-0800.000 BURCHAM, RAYNOR V. & VIRGINIA P.O. BOX 677 PROCTORVILLE, OHIO 45669 PARCEL-ID 18-040-0900.000 BURCHAM, RAYNOR V. & VIRGINIA P.O. BOX 677 PROCTORVILLE, OHIO 45669 PARCEL-ID 18-040-1000.000 JOHNSON RENTAL, INC. P. O. BOX 467 PROCTORVILLE, OHIC 45669 PARCEL-ID 18-040-1000.000 JOHNSON, RICHARD R. BOX 469 PROCTORVILLE, OHIC 45669-00 PARCEL-ID 18-040-1200.000 JCHNSON, RICHARD R. BOX 469 PROCTORVILLE, OHIC 45669 PROCTORVILLE, OHIC 45669 PARCEL-ID 18-040-1200.000 02-10-88 TRNSF TO 18-040-12 LUTZ, HARRIET ROUTE 4 GARDENER TERRACE PROCTORVILLE, OHIC 45669 PARCEL-ID 18-040-1200.000 02-10-88 TRNSF FROM 18-040-12 JCHNSON, RICHARD R.	LAWRENCE TAX DISTRICT         COUNTY I 18-ROME TWP-FAIRLAN           DESCRIPTION           LAND           IMPROVEMENTS           TOTAL VALUE           HOMESITE VALUE LISTED BELOW 1,050           10,000,000           TOTAL VALUE           HOMESITE VALUE LISTED BELOW 1,050           10,000,000           TOTAL VALUE           HOMESITE VALUE LISTED BELOW 1,050           10,000,000           TERRACE 0000,000           OO           TOTAL VALUE           HOMESITE VALUE LISTED BELOW 1,050           TOTAL VALUE           HOMESITE VALUE LISTED BELOW 1,050           OO           TOTAL VALUE           OO           TOTAL VALUE </td <td>REAL ESTATE TAXES AND S TAXES CHARGED <math>a = \frac{1}{2} </math></td> <td>DECIAL ASSES</td> <td>SSMENTS 01</td> <td>INT</td> <td>EREST RATE PAGE NO</td> <td>2595</td> <td></td>	REAL ESTATE TAXES AND S TAXES CHARGED $a = \frac{1}{2} $	DECIAL ASSES	SSMENTS 01	INT	EREST RATE PAGE NO	2595	
A/R RED FACTOR 04.0546 OTH RED FACTOR 05.2538 WNER'S NAME MAILING ADDRESS NEFF, CARL B. & HELEN G. RT. 4, BOX 402 PROTORVILLE, OHIO PARCEL-ID 18-040-0700.000 BURCHAM, RAYNOR V. & VIRGINIA P.O. BOC 677 PROCTORVILLE, OHIO 45669 PARCEL-ID 18-040-0800.000 BURCHAM, RAYNOR V. & VIRGINIA P.O. BOX 677 PROCTORVILLE, OHIO 45669 PARCEL-ID 18-040-0900.000 BURCHAM, RAYNOR V. & VIRGINIA P.O. BOX 677 PROCTORVILLE, OHIO 45669 PARCEL-ID 18-040-1000.000 JOHNSON RENTAL, INC. P. O. BOX 469 PARCEL-ID 18-040-1000.000 JOHNSON, RICHARD R. BOX 469 PROCTORVILLE, OHIO 45669-00 PARCEL-ID 18-040-1200.000 02-10-88 TRNSF TO 18-040-12 JULIZ, HARRIET ROUTE 4 GARDENER TERRACE PROCTORVILLE, OHIO 45669 PARCEL-ID 18-040-1200.000 02-10-88 TRNSF FROM 18-040-12 JULISON, RICHARD R.	LAWRENCE TAX DISTRICT         18-ROME TWP-FAIRLAN           DESCRIPTION           LAND         IMPROVEMENTS         TOTAL VALUE           HOMESITE VALUE LISTED BELOW 1,050           1,050         13,430         14,48           -00-00 67 GARDNER TERRACE 0000.00A         RES USE CODE         50           -00-00 68 GARDNER TERRACE 0000.00A         RES USE CODE         50           -00-00 69 GARDNER TERRACE 0000.00A         RES USE CODE         50           -00-00 69 GARDNER TERRACE 0000.00A         RES USE CODE         50           -00-00 70 GARDNER TERRACE 0000.00A         RES USE CODE         50           -00-00 71 GARDNER TERRACE 0000.00A         RES USE CODE         50           -00-00 71 GARDNER TERRACE 0000.00A         RES USE CODE         50           -00-00 72 GARDNER TERRACE 0000.00A         00         1,05           -00-00 72 GARDNER TERRACE 0000.00A         50           -00-00 73 GARDNER TERRACE 0000.00A         50           -0	TAXES CHARGED TAXES CHARGED TAXES CHARGED Roger W.+ Sandra L Roger - same Sam Same	DECIAL ASSES	SSMENTS 01	INT	EREST RATE PAGE NO	2595	
A/R RED FACTOR 04.0546 OTH RED FACTOR 05.2538 WAILING ADDRESS NEFF, CARL B. & HELEN G. RT. 4, BOX 402 PROCTORVILLE, OHIO PARCEL-ID 18-040-0700.000 BURCHAM, RAYNOR V. & VIRGINIA P.O. BOC 677 PROCTORVILLE, OHIO 45669 PARCEL-ID 18-040-0800.000 BURCHAM, RAYNOR V. & VIRGINIA P.O. BOX 677 PROCTORVILLE, OHIO 45669 PARCEL-ID 18-040-0900.000 BURCHAM, RAYNOR V. & VIRGINIA P.O. BOX 677 PROCTORVILLE, OHIO 45669 PARCEL-ID 18-040-1000.000 JOHNSON RENTAL, INC. P. O. BOX 467 PROCTORVILLE, OHIC 45669 PARCEL-ID 18-040-1000.000 JOHNSON, RICHARD R. BOX 469 PROCTORVILLE, OHIC 45669-00 PARCEL-ID 18-040-1200.000 JCHNSON, RICHARD R. BOX 469 PROCTORVILLE, OHIC 45669 PROCTORVILLE, OHIC 45669 PARCEL-ID 18-040-1200.000 02-10-88 TRNSF TO 18-040-12 LUTZ, HARRIET ROUTE 4 GARDENER TERRACE PROCTORVILLE, OHIC 45669 PARCEL-ID 18-040-1200.000 02-10-88 TRNSF FROM 18-040-12 JCHNSON, RICHARD R.	LAWRENCE TAX DISTRICT         COUNTY I 18-ROME TWP-FAIRLAN           DESCRIPTION           LAND         IMPROVEMENTS         TOTAL VALUE           HOMESITE         VALUE         LISTED         BELOW           1,050         13,430         14,48           -00-00         67         GARDNER         TERRACE           0000.00A         RES         USE         CODE           0000.00A         RES         USE         CODE           -00-00         68         GARDNER         TERRACE           0000.00A         RES         USE         CODE           -00-00         69         GARDNER         TERRACE           0000.00A         RES         USE         CODE           -00-00         70         GARDNER         TERRACE           0000.00A         RES         USE         CODE           -00-00         70         GARDNER         TERRACE           0000.00A         RES         USE         CODE           -00-00         71         GARDNER         TERRACE           0000.00A         RES         USE         CODE           -00-00         72         GARDNER         TERRACE           0	TAXES CHARGED TAXES CHARGED TAXES CHARGED Roger W.+ Sandra L Roger - same Sam Same	DECIAL ASSES	SSMENTS 01	INT	EREST RATE PAGE NO	2595	
A/R RED FACTOR 04.0546 OTH RED FACTOR 05.2538 WNER'S NAME MAILING ADDRESS NEFF, CARL B. & HELEN G. RT. 4, BOX 402 PROTORVILLE, OHIO PARCEL-ID 18-040-0700.000 BURCHAM, RAYNOR V. & VIRGINIA P.O. BOC 677 PROCTORVILLE, OHIO 45669 PARCEL-ID 18-040-0800.000 BURCHAM, RAYNOR V. & VIRGINIA P.O. BOX 677 PROCTORVILLE, OHIO 45669 PARCEL-ID 18-040-0900.000 BURCHAM, RAYNOR V. & VIRGINIA P.O. BOX 677 PROCTORVILLE, OHIO 45669 PARCEL-ID 18-040-1000.000 JUHNSON RENTAL, INC. P. O. BOX 469 PARCEL-ID 18-040-1000.000 JUHNSON, RICHARD R. BOX 469 PROCTORVILLE, OHIO 45669-00 PARCEL-ID 18-040-1200.000 02-10-88 TRNSF TO 18-040-12 LUTZ, HARRIET ROUTE 4 GAR DENER TERRACE PROCTORVILLE, OHIO 45669 PARCEL-ID 18-040-1200.000 02-10-88 TRNSF FROM 18-040-12 JUHNSON, RICHARD R. BOX 469 PARCEL-ID 18-040-1200.000	LAWRENCE TAX DISTRICT         COUNTY I 18-ROME TWP-FAIRLAN           DESCRIPTION           LAND         IMPROVEMENTS         TOTAL VALUE           HOMESITE         VALUE         LISTED         BELOW           1,050         13,430         14,48           -00-00         67         GARDNER         TERRACE           0000.00A         RES         USE         CODE           0000.00A         RES         USE         CODE           -00-00         68         GARDNER         TERRACE           0000.00A         RES         USE         CODE           -00-00         69         GARDNER         TERRACE           0000.00A         RES         USE         CODE           -00-00         70         GARDNER         TERRACE           0000.00A         RES         USE         CODE           -00-00         70         GARDNER         TERRACE           0000.00A         RES         USE         CODE           -00-00         71         GARDNER         TERRACE           0000.00A         RES         USE         CODE           -00-00         72         GARDNER         TERRACE           0	TAXES CHARGED TAXES CHARGED TAXES CHARGED Roger W.+ Sandra L Roger - same Sam Same	DECIAL ASSES	SSMENTS 01	INT	EREST RATE PAGE NO	2595	

OWNER'S NAME MAILING ADDRESS	DESCRIPTION	TAXES CHARGE	DECEMBER DENN	01/20/89	PAGE NO 2596	
	IMPROVEMENTS TOTA	AL VALUE	TAXES PENAL	TY JUNE TAXES PENAL	TY TOTAL C.D. DELINQUENT DATE	MEMO
UTZ, HARRIET	-00-00 73 GARDNER TERRAC					
ROUTE 4 GARDENER TERRACE PROCTORVILLE, OHIO 45669	0000.00A RES USE COD	E 500			••••••••••••••	
ARCEL-ID 18-040-1300.000	1,050 00	1.050				
2-10-88 TRNSF FROM 18-040-130	0.000 JOHNSON, RICHARD R					
UTZ, HARRIETT ROUTE 4 GARDENER TERRACE	-00-00 74 GARDNER TERRAC 0000.00A RES USE COD	E				
PROCTORVILLE, OHIO 45669 ARCEL-ID 18-040-1400.000	1,250 27,330					
2-10-88 TRNSF FROM 18-040-140						
DHNSON, RICHARD R. BOX 469	-00-00 74 GARDNER TERRAC	E	••••••	•••••••••••••••••••••••••••••••••••••••	••••••••	
PROCTORVILLE, OHIO	0000.00A RES USE COD	E 510				
ARCEL-ID 18-040-1400.000		00	1. 1. 1. 1. 1. 1. 1. 1. 1. 1. 1. 1. 1. 1			
2-10-88 TRNSF TO 18-040-140	0.000 LUTZ, HARRIETT					
CHNSON, RICHARD R.	UNION ROME SUB SEWER ASSES	SMEN	•••••			
BOX 469 PROCTORVILLE, OHIO 45669	T RES USE COD					
ARCEL-ID 18-040-1400.222	Contraction of the second states of	Constant of the second s				
	00 00	00				
DLAN, WAYNE A. & BRENDA L.	-00-00 75 GARDNER TERRAC		••••••	•••••••••••••••••••••••••••••••••••••••	••••••	
002 PROCTORVILLE, OHIO	0000.00A RES USE COD	E 510				
ARCEL-ID 18-040-1500.000	1,250 17,420 HOMESITE VALUE LISTED BEL	18,670 OW				
	1,250 17,420	18,670				
DLAN, WAYNE A. & BRENDA L. 002	-00-00 76 GARDNER TERRAC	E		•••••••••••••••••••••••••••••••••••••••	•••••••	
ROCTORVILLE, OHIO ARCEL-ID 18-040-1700.000	0000.00A RES USE COD	E 500				
ACCEL-10 18-040-1700.000	280 00	280				
ACKSON, KAREN F. 26 HICKORY DR.	-00-00 76 GARDNER TERRAC E 10'	E				
ARBORSVILLE, W. VA 25504 ARCEL-ID 18-040-1800.000	0000.00A RES USE COD	E 500	IN THE PARTY OF THE PARTY	N REAL PROPERTY		
0-12-88 TRNSF TO 18-040-180	00 00 0.000 LINCOLN SAVINGS &	00 MAN AS				
			ESTA DECEMBER OF	N DAMES OF		
INCOLN SAVINGS & LOAN ASSOCIA				•••••••••••••••••••••••••••••••••••••••		
20 PARK AVENUE	0000.00A RES USE COD	E 500				
IRONTON, OHIO 45638 ARCEL-ID 18-040-1800.000	280 00	280				
0-12-88 TRNSF FROM 18-040-180	0.000 JACKSON, KAREN F.			-		
and the state of the						
		-			-	
		-				
~					6	
TAX RATE 3 5		X LIST AND DUPLICA			TAX YEAR 1988	
A/R RED FACTOR 04.0546 OTH RED FACTOR 05.2538	LAWRENCE COU TAX DISTRICT 18-ROME TWP-FA	UNTY REAL ESTATE TAXES / IRLAND S.D.	AND SPECIAL ASSESSMEN	TS 01/20/89	PAGE NO 2597	
OWNER'S NAME	DESCRIPTION	TAXES CHARGED	DECEMBER PENAL	Y JUNE PENALT	TY TOTAL C.D. DELINQUENT DATE	MEMO
MAILING ADDRESS	LAND IMPROVEMENTS TOTA	AL VALUE	TAXES	TAXES	DELINQUENT DATE	
ACKSON, KAREN F. 26 HICKROY DR.	-00-00 77 GARDNER TERRAC					
BARBORSVILLE, W. VA 25504	00 00	00				
ARCEL-ID 18-041-0500.000						
0-12-88 TRNSF TO 18-041-050	U.UUU LINCULN SAVINGS &	LUAN AJ				
	-00-00 77 GARDNER TERRAC	E				
TION OF IRONTON	0000.00A RES USE COD	5 510				

0-12-88 TRNSF FROM 18-041-050						
	A _00_00 78 GARDNER TERRA	ACE				
INCOLN SAVINGS & LOAN ASSOCIA	PT S 10'	ACE				
INCUEN SAVINGS & LUAN ASSOCIA ION OF IRONTON 420 PARK AVE.	0000.00A RES USE C	ODE 500				
IRUNIUN. UHIU 40000						
ARCEL-ID 18-041-0600.000	280 00	280				
		and the second				
0-12-88 TRNSF FROM 18-041-060	00.000 JACKSON, KAREN F	•			11	
	TO CARDNER TERP					
ACKSCN, KAREN F.	-00-00 78 GARDNER IERKA	ACE				
26 HICKORY DR.	PT S 10" PES USE C	ODE 500				
BARBORSVILLE, W. VA 25504	0000.00A RES 052 0	JUL JUU	and the second se			
PARCEL-ID 18-041-0600.000	00 00	00				
10-12-88 TRNSF TO 18-041-060	CO. DOD LINCOLN SAVINGS	& LOAN AS				
			and the second second			
ACKSON. KAREN F.	UNION ROME SUB SEWER ASSE	ESSMEN				
THE HICKORY DRIVE	T					
BARBORSVILLE, WV 25504	RES USE CO	ODE 500				
ARCEL-ID 18-041-0600.222		00				
	00 00	00				
		ACE				
CCLUNG, RAY N. & BARBARA L.	E301				11	
C/O RAYMOND & BARBARA MCCLURG	0000.00A RES USE CO	ODE 500	Tentis all looks V			
RT. 4 BOX 399 PROCTORVILLE, OHIO						
PARCEL-ID 18-041-0700.000	810 00	810				
MCCLUNG. RAY N. & BARBARA L.	-00-00 13 04.012	ACE FIG	State of the second sec			
C/O RAYMOND & BARBARA MCCLURG	0000.00A RES USE C	ODE STO				
RT. 4 BOX 399	1,050 13,270	14.320	and the second se			
PROCIORVILLE, OHIO	HOMESITE VALUE LISTED BI	FLOW				
PARCEL-ID 18-041-0800.000	1,050 13,270	14,320	and the second second			
				••••••		
THEIMA H.						
MILLER, ROY D. & THELMA H.	0000.00A RES USE CI	CDE 510	and the second second second			
GARDNER TERR. PROCTORVILLE, OHIO 45669-000	000					
PARCEL-ID 18-041-0900.000		20,200		and a second s		
ARCEL-ID IS SIL TIT	HOMESTTE VALUE LISTED BI	ELOW 200				
	1,050 19,150	20,200				
	A SCHOOL STATE OF A SCHOOL STATE					
			A STATE OF STATE OF STATE			
		And the second s				

-

TAX RATE 37.10	
A/R RED FACTOR OTH RED FACTOR	

白

C-27682 AIF

100

÷

6

E.

E.

E

6

6

6

6

.

.

08802

.

6

4

-6

.

COUNTY REAL ESTATE TAXES AND SPECIAL ASSESSMENTS TAX DISTRICT 18-ROME TWP-FAIRLAND S.D. 01/20

TAX YEAR 1988 INTEREST RATE

-

Litter, MC 10. C FIELRA H.	OWNER'S NAME MAILING ADDRESS	LAND	DESCRIPTION	TOTAL VALUE	TAXES CHARGED	DECEMBER TAXES	PENALTY	JUNE TAXES	PENALTY	PAGE NO		T BRANCH
ALCONG WILLS, OND SAGE-ODD         0.0900 AL CARDIER TERACE           OPCCTORVILLE, OND SAGE-ODD         0.0500 OD           ARCEL-TO 18-04-1000.000         1.050 OD           ILLER, RCY G. C THELMA H.         -00-00 22 CARDIER TERACE           ARCEL-TO 18-04-1100.000         1.050 OD           ILLER, RCY G. C THELMA H.         -00-00 22 CARDIER TERACE           ARCEL-TO 18-04-1100.000         1.050 OD           ILLER, RCY G. C THELMA H.         -00-00 22 CARDIER TERACE           STER, MASSEL CARDIE         0000.000 ARES USE CODE 500           RCETORVILLE, OHIO         0000.000 ARES USE CODE 500           MCCTORVILLE, OHIO         0000.000 ARES USE CODE 510           MCCTORVILLE, OHIO         1.050 OD           MCCTORVILLE, OHIO         0000.000 RES USE CODE 510           MCCTORVILLE, OHIO         0000.000 RES USE CODE 500           MCCTORVILLE, OHIO         0000.000 RES USE CODE 510           MCCTORVILLE, OHIO SAGE-PONO         1.050 OD 1.050           LION, BILLY MACK & DELEPMIR         -00-00 SE CARDIER TERACE           MCCTORVILLE, OHIO SAGE-PONO         1.050 OD 1.050           LION, BILLY MACK & DELEPMIR         -00-00 SE CARDIER TERACE           MCCTORVILLE, OHIO SAGE-PONO         1.050 OD 1.050           ACTORVILLE, OHIO SAGE-PONO         1.050 OD 1.050								TAXES		DELINQUENT	DATE	МЕМО
PACTEVALLE, OND \$460-000         1.050         1.050           ARCEL-10 1-00-1100.000         1.050         1.050           ARCEL-10 1-00-1100.000         1.050         0           ARCEL-10 1-00-1100.000         RES USE CODE 510           ARCEL-10 1-00-1100.000         RES USE CODE 510           ARCEL-10 1-00-01-1300.000         RES USE CODE 510           ARCEL-10 1-00-01-1300.000         1.050         1.3390           ARCEL-10 1-00-01-1300.000         1.050         1.050           ARCEL-10 1-00-01-1300.000         1.050         1.050           ARCEL-10 1-00-000         1.050         1.050           ARCEL-10 1-00-000         1.050         1.050           ARCEL-10 1-00-000         1.050         1.050	ILLER, ROY D. & THELMA H.	-00-00 81	GARDNER TE	ERRACE							11	
ARCEL-10 18-04-1000.000       1.050       0       1.050         ILLES, ROY G. C THELMA H.       -00-00 22 GARNERS TERREE       0000.000       0000.000         ARCEL-10 18-041-100.000       1.050       0000.000       0.050         ARCEL-10 18-041-100.000       1.050       0       1.050         ARCEL-10 18-041-100.000       0.050       0.050       0         ARCEL-10 18-041-100.000       1.050       0       1.050         MARCEL-10 18-041-100.000       1.050       0       0.050         MARCEL-10 18-041-1200.000       1.050       0       1.050         MARCEL-10 18-041-1400.000       1.050       0       1.050         MARCEL-10 18-041-1400.000       1.050       0       1.050         MARCEL-10 18-041-1400.000       1.050       0       1.050         MARCEL-10 18-041-1500.000       1.050       0       1.050         MARCEL-10 18-041-1500.000       1.050       0       1.050         MARCEL-10 18-041-1500.000       1.050       0       1.050	PROCTORVILLE, OHIO 45669-000	A00-0000	RES USE	CODE 500								
ILLER, RUY D. 5. THELAN N.       -00-00 12 GARDAGE TIRACE         GARDARK TERK.       -00-00 12 GARDAGE TIRACE         GARDARK TERK.       -00-00 31 GARDAGE TIRACE         MACEL-D 14-0-1-100,000       1,050         ARECLANDIALS       -00-00 30 GARDAGE TIRACE         MACEL-D 18-0-1-100,000       1,050         MACEL-D 18-0-1-100,000       1,050         MACEL-D 18-0-1-1200,000       1,050         MACEL-D 18-0-1-1200,000       1,050         MACEL-D 18-0-1-1200,000       1,050         MACEL-D 18-0-1-1200,000       1,050         MACEL-D 18-0-1-1300,000       RES USE CODE 510         MACEL-D 18-0-1-1300,000       1,050         MACEL-D 18-0-01-1300,000       1,050         MACEL-D 18-0-01-1300,000       1,050         MACEL-D 18-0-01-1300,000       1,050         MACEL-D 18-0-01-1300,000       1,050         MACO-WILLY AKCK & DELEPHIN       -00-0-03 & GARDAGE TERACE         0000,000       RES USE CODE 510         MACO-WILLY AKCK & DELEPHIN       -00-0-03 & GARDAGE TERACE         0000,000       RES USE CODE 510         MACO-WILLY AKCK & DELEPHIN       -00-0-03 & GARDAGE TERACE         0000,000       RES USE CODE 510         MACO-WILLY AKCK & DELEPHIN       -00-0-03 & GARDAGE TERACE <td>PARCEL-ID 18-041-1000.000</td> <td>and the second se</td> <td>00</td> <td>1,050</td> <td></td> <td></td> <td></td> <td></td> <td></td> <td></td> <td></td> <td></td>	PARCEL-ID 18-041-1000.000	and the second se	00	1,050								
LLLER, RCY D. G. TPELNA H.       -00-00 32 CARDIER TERACE         0000000 RES USE CODE 500       0000000 RES USE CODE 500         ARCEL-10 L8-041-1100.000       1.050       00         ARCEL-10 L8-041-1100.000       1050       0000000 RES USE CODE 500         ARCEL-10 L8-041-1200.000       10.550       00         ARCEL-10 L8-041-1200.000       10.550       10.550         ARCEL-10 L8-041-1200.000       10.550       10.550         ARCEL-10 L8-041-1200.000       10.550       10.550         ARCEL-10 L8-041-1200.000       10.550       10.550         ARCEL-10 L8-041-1200.000       10.550       10.590         ARCEL-10 L8-041-1200.000       10.550       13.930         MCCTONVILLE, ONIO       -00-00 SG GADDEE TERACE       13.930         MCCTONVILLE, ONIO       -00-00 SG GADDEE TERACE       1000-00A         RECLE-10 L8-041-1400.000       10.550       10.550         ALTON, ELLLY MACK & DELEPHINE       -50-00 SG GADDEE TERACE       1000-00A         MCCTONVILLE, ONIO       -50-00 SG GADDEE TERACE       1000-00A         MCCTONVILLE, ONIO       -50-00 SG GADDEE TERACE       1000-00A         MCCTONVILLE, ONIO 45669-0000       10.550       11.750         MCCTONVILLE, ONIO 45669-0000       10.550       11.750 <td></td> <td>The second second</td>												The second second
DOUDTONAL         RES USE CODE 500           ARCEL-10 18-041-100.000         1.050           ARCEL-10 18-041-100.000	AILLER, ROY D. & THELMA H.	-00-00 82	GARDNER TE	ERRACE			••••••	••••••				
ARCEL-10 18-041-1100.000  1:050 00 1:050 00 1:050 00 0:00-00 30 0ADDER INSALUE  ARTER, HAYSE C CARRIE 0:00-00 30 0ADDER INSALUE  ARTER, HAYSE C CARRIE 0:00-00 40 GARDNER INSALUE  ARTER, HAYSE C CARRIE 0:000-00A RES USE CODE 500 RECEION 1:00 0:000-00A RES USE CODE 510 0:000-00A RES USE CODE 500 RECEION 1:00:00 1:050 0:000-00A RES USE CODE 500 RECEION 1:00:000 1:050 0:000-00A RES USE CODE 500 RECEION 1:00:000 1:050 0:000-00A RES USE CODE 500 RECEION 1:000 1:050 0:000-00A RES USE CODE 500 RECEION 1:00:000 1:050 0:00	PROCTORVILLE, OHIO 45669-000	0	RES USE	CODE 500		100000	1					
AT. * BOX 50       -00-00 B3 GARDNER TERRACE         0000.000 RES USE CODE 500         ARCEL-10 18-041-1200.000       1,050         ARCEL-10 18-041-1200.000 <td>ARCEL-ID 18-041-1100.000</td> <td></td> <td>00</td> <td>1,050</td> <td></td> <td></td> <td></td> <td></td> <td>12.000</td> <td></td> <td></td> <td></td>	ARCEL-ID 18-041-1100.000		00	1,050					12.000			
AT. * BOX 50     -00-00 B3 GARDNER TERRACE     0000.00 RES USE CODE 500       ARCEL-10 18-041-1200.000     1,050     0001.000       ARCEL-10 18-041-1200.000     1,050     1,050       ARCEL-10 18-041-1200.000     1,050     00       ARCEL-10 18-041-1200.000     1,050     00       ARCEL-10 18-041-1200.000     1,050     00       ARCEL-10 18-041-1200.000     1,050     00       ARCEL-10	ARTER HAVE -						-					
PROCTORVILLE, OHIO       INTER ALCOURS ON CONSTRUCT         ARTER, HAYSE & CARRIE       -00-00       #1.050         ARTON, BILLY MACK & DELEPHINE       -00-00       #1.050         ALTON, BILLY MACK & DELEPHINE       -00-00       #5.040000         -00-00       #5.040000       1.050         ALTON, BILLY MACK & DELEPHINE       -00-00       #5.040000         -00-00       #6 GARDINER TERACE       -00-00 & #6 GARDINER TERACE         0000.00A       RES USE CODE 510         ALTON, BILLY MACK & DELEPHINE       -00-00 & #6 GARDINER TERACE         0000.00A       RES USE CODE 510         NITO, # BILY MACK & DELEPHINE       -00-00 & #6 GARDINER TERACE         0000.00A       RES USE CODE 510         NITO, # BILY MACK & DELEPHINE       -00-00 & #6 GARDINER TERACE         0000.00A       RES USE CODE 510         NGCTORVILLE, OHIO       -00-00 & #7 GARDINER TERACE         0000.00A       RES USE CODE 510         NGCTORVILLE, OHIO       -00-00 & #7 GARDINER TERACE <td< td=""><td>RT. 4 BOX 403</td><td>-00-00 83</td><td>GARDNER TE</td><td>RRACE</td><td></td><td></td><td></td><td>••••••</td><td></td><td></td><td></td><td>•</td></td<>	RT. 4 BOX 403	-00-00 83	GARDNER TE	RRACE				••••••				•
ATTAS, HOXE & GARRIE         -00-00 84 GARDNER TERAGE           RT, *, HOXE & GARRIE         -00-00 84 GARDNER TERAGE           RT, *, HOXE & GARRIE         -00-00 84 GARDNER TERAGE           PROCTORVILLE, OHIO         -00-00 84 GARDNER TERAGE           RECEL-TD 18-041-1300.000         1:050 12:340 13:390           ATTAS, HOXE & DELEPHINE         -00-00 85 GARDNER TERAGE           PROCTORVILLE, OHIO 45649         -00-00 86 GARDNER TERAGE           PROCTORVILLE, OHIO 45649         -00-00 86 GARDNER TERAGE           NT, * BULV MACK & DELEPHINE         -00-00 86 GARDNER TERAGE           OUDO-00A         RES USE CODE 510           RECEL-TD 18-041-1400.000         1.050 00 1.050           ATTA & BULV MACK & DELEPHINE         -00-00 86 GARDNER TERAGE           OUDO-00A         RES USE CODE 510           RECEL-TD 18-041-150.0000         1.050 00 1.050           RECEL-TD 18-041-160.0000         1.050 00 1.050           RECEL-TD 18-041-160.0000         1.050 00 1.050           RECEL-TD 18-041-1800.0000         1.050 00 1.050           RECEL-TD 18-041-1800.0000         1.050 00 1.050           REGUETORVILLE, OHIO 45669-0000         1.050 00 1.050           RECEL-TD 18-041-1800.000         1.050 00 1.050           RECEL-TD 18-041-1800.000         1.050 00 1.050           RAS, SH	PROCTORVILLE, OHIO											
ARTER, HAYSE & CARRIE       -00-00 84 GARDNER TERRACE         RECEI-10 18-041-1300.000       1.050 12,340 13,390         ALTON, BILLY MACK & DELEPHINE       -00-00 85 GARDNER TERRACE         0000.000       RESUSE CODE 510         ALTON, BILLY MACK & DELEPHINE       -00-00 85 GARDNER TERRACE         0000.000       RESUSE CODE 510         ALTON, BILLY MACK & DELEPHINE       -00-00 86 GARDNER TERRACE         0000.000       RESUSE CODE 510         RECEL-10 18-041-1500.000       1,050 00 1,050         RECEL-10 18-041-1500.000       1,050 10,740 11,790         HOMESTIFE VALUE LISTED BELON       -00-00 86 GARDNER TERRACE         0000.000       RESUSE CODE 510         RECEL-10 18-041-1500.000       1,050 10,740 11,790         HOMESTIFE VALUE LISTED BELON       -00-00 86 GARDNER TERRACE         0000.000       RES USE CODE 500         RECEL-10 18-041-1500.000       1,050 00 1,050         BA, SHAMKEY E. 6 LENA 8.       -00-00 86 GARDNER TERRACE         0000.000       RES USE CODE 500         RECEL-10 18-041-1700.000       1,050 00 1,050         BA, SHAMKEY E. 6 LENA 8.       -00-00 86 GARDNER TERRACE         0000.000       1,050 00 1,050         BA, SHAMKEY E. 6 LENA 8.       -00-00 86 GARDNER TERRACE         0000.000       1,0	A second s	1,050	00	1,050								
NT. 4 B0X 403 PROCTORVILLE, OHID       0000.00A       RES USE CODE 510 HOHESTIE VALUE LISTED BLEDW 1.050         ALTON, BILLY MACK & DELEPHINE TAT. 4 BCX 404       1.050       12,340       13,390         ALTON, BILLY MACK & DELEPHINE TAT. 4 BCX 404       0000.00A       RES USE CODE 500 RECORD VILLE, OHID 45669 RECEL-10 18-041-1400.000       1.050       1.050         ALTON, BILLY MACK & DELEPHINE TAT. 4 BCX 404       -00-00 86 GARDMER TERAACE 0000.00A       00       1.050         ARTON, BILLY MACK & DELEPHINE TAT. 4 BCX 404       -00-00 86 GARDMER TERAACE 0000.00A       1.050       1.050         ARTON, BILLY MACK & DELEPHINE TA. 4 BCX 404       -00-00 86 GARDMER TERAACE 0000.00A       1.050       1.050         PROCTORVILLE, OHID 45669 RECEL-10 18-041-1500.000       1.050       1.0740       11.790         NAM KEY E. 6 LENA 8.       -00-00 88 GARDMER TERAACE 0000.00A       RES USE CODE 500         RECEL-10 18-041-1600.0000       1.050       0       1.050         REAL 407       0000.00A       RES USE CODE 500       000.00A         RES USE CODE 500       000.00A       RES USE CODE 500       000.00A         REAL 51 ABCK 407       0000.00A       RES USE CODE 500       0000.00A         RES USE CODE 500       0000.00A       RES USE CODE 500       0000.00A         RAS MAMKEY E. 6 LENA 8.       -00-00 89 GARDMER TER	ARTER. HAYSE & CARRIE	-00.00										
RECEL-TD 18-041-1300.000       1.050       12,340       13,390         ALTON, BILLY MACK & DELEPHINK       -00-00 35 GARDNER TERRACE       0000.00A       RES USE CODE 500         ALTON, BILLY MACK & DELEPHINK       -00-00 35 GARDNER TERRACE       0000.00A       RES USE CODE 500         ARCEL-TD 18-041-1400.000       1,050       1,050       1,050       1.050         ARCEL-TD 18-041-1400.000       1,050       1,050       1,050       1.050         ARCEL-TD 18-041-1400.000       1,050       1,050       1,050       1.050         ARCEL-TD 18-041-1400.000       1,050       10,740       11,790         MARCEL-TD 18-041-1500.000       1,050       10,740       11,790         MBA, SHAMKEY E. & LENA B.       -00-00 87 GARDNER TERRACE       0000.00A       RES USE CODE 500         MRCEL-TD 18-041-1500.000       1,050       00       1,050       1,050         MBA, SHAMKEY E. & LENA B.       -00-00 87 GARDNER TERRACE       0000.00A       RES USE CODE 500         MRCEL-TD 18-041-1300.000       1,050       00       1,050       1,050         MBA, SHAMKEY E. & LENA B.       -00-00 89 GARDNER TERRACE       0000.00A       RES USE CODE 500       0000.00A         MRCTORVILLE, OHIO 45669-0000       1,050       0       1,050       1,050	RT. 4 BOX 403	-00-00 84 0000.00A	RES USE	CODE 510								
HOMESITE VALUE LISTED BELDING         1,050       12,340         1,050       13,390         ALTON, BILLY MACK & DELEPHINE       -00-00.85 GARDNER TERRACE         0000.00.0       RES USE CODE 500         NRCOTRVILLE, OHLD 45669       1,050         ARTON, BILLY MACK & DELEPHINE       -00-00.86 GARDNER TERRACE         0000.000       1,050         NRTAN, BILLY MACK & DELEPHINE       -00-00.86 GARDNER TERRACE         0000.000       1,050         NRTON, BILLY MACK & DELEPHINE       -00-00.86 GARDNER TERRACE         0000.000       1,050         NRTAN, BILLY MACK & DELEPHINE       -00-00.87 GARDNER TERRACE         0000.000       1,050         NRCEL-10 18-041-1500.000       1,050         NRAKEY E. & LENA B.       -00-00.87 GARDNER TERRACE         0000.000       1,050         NRAKEY E. & LENA B.       -00-00.87 GARDNER TERRACE         0000.000       1,050         NRACEL-10 18-041-1600.000       1,050         NRAKEY E. & LENA B.       -00-00.88 GARDNER TERRACE         0000.000       1,050       0         NRAKEY E. & LENA B.       -00-00.08 GARDNER TERRACE         0000.000       1,050       0         NRAKEY E. & LENA B.       -00-00.08 GARDNER TERRACE	PROCTORVILLE, OHIO ARCEL-ID 18-041-1300.000										11	The same same
1,050         12,340         13,390           ALTON, BILLY MACK & DELEPHINE         -00-00 85 GARDNER TERRACE           PROCTORVILLE, ONTIG VS649         1,050         1,050           ALTON, BILLY MACK & DELEPHINE         -00-00 86 GARDNER TERRACE         0000.00A           RES USE CODE 510         0000.00A         RES USE CODE 510           ALTON, BILLY MACK & DELEPHINE         -00-00 86 GARDNER TERRACE         0000.00A           0000.00A         RES USE CODE 510           PROCTORVILLE ONTO 45669         10,740         11,790           HOMESTIE VALUE LISTED BELOW         -00-00 87 GARDNER TERRACE         0000.00A           NEGSTORVILLE, ONTO 45669-0000         -00-00 87 GARDNER TERRACE         0000.00A           RES USE CODE 500         -00-00 87 GARDNER TERRACE         0000.00A           RES USE CODE 500         -00-00 88 GARDNER TERRACE         0000.00A           RES USE CODE 500         000.00A         RES USE CODE 500           RECEL-10 18-041-1600.000         1,050         0         1,050           RACTORVILLE, ONTO 45669-0000         RES USE CODE 500         0000.00A         RES USE CODE 500           RACTORVILLE, ONTO 45669-0000         1,050         0         1,050         1,050           RACTORVILLE, ONTO 45669-00000         RES USE CODE 500         000		HOMESITE VA	LUE LISTED	13,390 BELOW								
ALTON, BILLY MACK & DELEPHINE       -00-00 85 GARDNER TERRACE 0000.00A       000.00A       RES USE CODE 500         ARCEL-ID 18-041-1400.000       1,050       0       1,050       0       1,050         ALTON, BILLY MACK & DELEPHINE       -00-00 86 GARDNER TERRACE 0000.00A       -00-00 86 GARDNER TERRACE 0000.00A       0000.00A       RES USE CODE 510         ALTON, BILLY MACK & DELEPHINE       -00-00 86 GARDNER TERRACE 0000.00A       -00-00 86 GARDNER TERRACE 0000.00A       0000.00A       RES USE CODE 510         PROCTORVILLE, OHIO 45669       1,050       10,740       11,790       0000.00A       RES USE CODE 500         NBA, SHAWKEY E, 6 LENA B.       -00-00 87 GARDNER TERRACE 0000.00A       -00-00       1,050       0       1,050         NBA, SHAWKEY E, 6 LENA B.       -00-00 87 GARDNER TERRACE 0000.00A       -00-00       1,050       0       1,050         NBA, SHAWKEY E, 6 LENA B.       -00-00 89 GARDNER TERRACE 0000.00A       -00-00       1,050       0       1,050         NBA, SHAWKEY E, 6 LENA B.       -00-00 89 GARDNER TERRACE 00000.00A       -00-00       1,050       0       1,050         NBA, SHAWKEY E, 6 LENA B.       -00-00 89 GARDNER TERRACE 00000.00A       -00-00       1,050       0       1,050         NBA, SHAWKEY E, 6 LENA B.       -00-00 89 GARDNER TERRACE 00000.00A       -00-00 <td< td=""><td></td><td>1,050</td><td>12,340</td><td>13,390</td><td></td><td></td><td></td><td></td><td></td><td></td><td></td><td></td></td<>		1,050	12,340	13,390								
AL 4 90X 404       0000.00A       RES USE CODE 500         MARCOCORVILLE, OHIO 45669       1,050       000.00A         ARCOLLE, OHIO 45669       1,050       000.00A         RECEL-ID 18-041-1600.000       1,050       000.00A         RES USE CODE 510       1,050       1,050         RECEL-ID 18-041-1500.000       1,050       11,790         NBA, SHAKKEY E. 6 LENA B.       -00-00 87 GARDNER TERRACE       0000.00A         NRCETORVILLE, OHIO 45669-0000       1,050       0000.00A         RES USE CODE 500       1,050       11,790         NBA, SHAKKEY E. 6 LENA B.       -00-00 87 GARDNER TERRACE       0000.00A         NRCETORVILLE, OHIO 45669-0000       1,050       0       1,050         RECEL-ID 18-041-1600.000       1,050       0       1,050         NRCETORVILLE, OHIO 45669-0000       1,050       0       1,050         RECEL-ID 18-041-1700.000       1,050       0       1,050         NRCETORVILLE, OHIO 45669-0000       1,050       0       1,050         RECEL-ID 18-041-1800.000       1,050       0       1,050         RECEL-ID 18-041-1800.000       1,050       0       1,050         RECEL-ID 18-041-1800.000       1,050       0       1,050	ALTON, BILLY MACK & DELEPHINE	-00-00 85	GARDNER TE	RRACE	••••••	••••••						
ARCEL-ID 18-041-1400.000       1,050       00       1,050         ALTON, BILLY MACK & DELEPHING TXT. 4 B0X 404       -00-00 86 GARDNER TERRACE 0000.00A       -00-00 86 GARDNER TERRACE 0000.00A       -00-00 87 GARDNER TERRACE 0000.00A       -00-00 88 GARDNER TERRACE 0000.00A       -00-00 90 GARDNER TERRACE 0000.00A       -00-00 90 GARDNER TERRACE 0000.00A       -00-00 90 GARDNER TERRACE 0000.00A       -00-00 90 GARDNER TERRACE 0000.00A       -00-00 86 GARDNER TERRACE 0000.00A       -00-00 90 GARDNER TERRACE 00000.00A       -00-00 90 GARDNER TERRACE 00000.00A	PROCTORVILLE, OHIO 45669	0000.00A	RES USE	CODE 500		131.33						
ALTON, BILLY MACK & DELEPHINE TR. 4 B0X 404       -00-00 86 GARDNER TERRACE 0000.00A RES USE CODE 510         PROCTORVILLE, OHIO 45669 RRCEL-ID 18-041-1500.000       10,740       11,790         NBA, SHANKEY E. & LENA B.       -00-00 87 GARDNER TERRACE 0000.00A RES USE CODE 500       -00-00 87 GARDNER TERRACE 0000.00A RES USE CODE 500         NBA, SHANKEY E. & LENA B.       -00-00 88 GARDNER TERRACE 0000.00A RES USE CODE 500       -00-00 88 GARDNER TERRACE 0000.00A RES USE CODE 500         NBA, SHANKEY E. & LENA B.       -00-00 88 GARDNER TERRACE 0000.00A RES USE CODE 500       -00-00 88 GARDNER TERRACE 0000.00A RES USE CODE 500         NBA, SHANKEY E. & LENA B.       -00-00 89 GARDNER TERRACE 0000.00A RES USE CODE 500       -00-00 89 GARDNER TERRACE 0000.00A RES USE CODE 500         NBA, SHANKEY E. & LENA B.       -00-00 89 GARDNER TERRACE 0000.00A RES USE CODE 500       -00-00 89 GARDNER TERRACE 0000.00A RES USE CODE 500         NBA, SHANKEY E. & LENA B.       -00-00 89 GARDNER TERRACE 0000.00A RES USE CODE 500       -00-00 89 GARDNER TERRACE 00000.00A RES USE CODE 500         NBA, SHANKEY E. & LENA B.       -00-00 90 GARDNER TERRACE 0000.00A RES USE CODE 510       -00-00 90 GARDNER TERRACE 0000.00A RES USE CODE 510         NBA, SHANKEY E. & LENA B.       -00-00 90 GARDNER TERRACE 0000.00A RES USE CODE 510       -00-00 91 (0,50 14,560 15,610	ARCEL-ID 18-041-1400.000	1,050	00	1,050		1.5.1						
ALTON, BILLY MACK & DELEPHINE       -00-00 86 GARDNER TERRACE         0000.00A       RES USE CODE 510         NRCCEL-ID 18-041-1500.000       1.050         1.050       10.740         1.050       10.740         1.050       10.740         1.050       10.740         1.050       10.740         1.050       10.740         1.050       10.740         1.050       10.740         1.050       10.740         1.050       10.740         1.050       10.740         1.050       10.740         1.050       10.740         1.050       10.740         1.050       11.790         MBA. SHAWKEY E. & LENA B.       -00-00 87 GARDNER TERRACE         0000.00A       RES USE CODE 500         RCCTERVILLE, OHIO 45669-0000       1.050         RCCTERVILLE, OHIO 45669-0000       1.050         RECEL-ID 18-041-1800.000       1.050         1.050       00       1.050         RECEL-ID 18-041-1800.000       1.050         1.050       00       1.050         1.050       00       1.050         1.050       00       1.050         1.05												
A1. 4       BUX 404       0000.00A       REE USE CODE 510         MCCTCRVILLE; OHIO 45669       1,050       10,740       11,790         MBA, SHAKKEY E. 6 LENA B.       -00-00 87 GARDNER TERRACE       0000.00A       RES USE CODE 500         NRCEL-ID 18-041-1500.000       1,050       00       10,740       11,790         MBA, SHAKKEY E. 6 LENA B.       -00-00 87 GARDNER TERRACE       0000.00A       RES USE CODE 500         NRCEL-ID 18-041-1600.000       1,050       00       1,050         NBA, SHAKKEY E. 6 LENA B.       -00-00 98 GARDNER TERRACE       0000.00A       RES USE CODE 500         NRCEL-ID 18-041-1600.000       1,050       00       1,050       1,050         NBA, SHAKKEY E. 6 LENA B.       -00-00 98 GARDNER TERRACE       0000.00A       RES USE CODE 500         NRCEL-ID 18-041-1700.000       1,050       00       1,050       1,050         NBA, SHAKKEY E. 6 LENA B.       -00-00 99 GARDNER TERRACE       0000.00A       RES USE CODE 500         NRCELTID 18-041-1800.000       1,050       00       1,050       1,050         NBA, SHAKKEY E. 6 LENA B.       -00-00 90 GARDNER TERRACE       0000.00A       RES USE CODE 510         NRA, SHAKKEY E. 6 LENA B.       -00-00 90 GARDNER TERRACE       0000.000       0000.000       1,050	ALTON, BILLY MACK & DELEPHINE				••••••	••••••	•••••	••••••	•••••			•
ARCEL-ID 18-041-1500.000       1,050       10,740       11,790         HOMESITE VALUE LISTED BELOW 1,050       10,770       11,790         NBA, SHAWKEY E. & LENA B.       -00-00 87 GARDNER TERRACE 0000.00A       -00-00 87 GARDNER TERRACE 0000.00A       -00-00         RCCEL-ID 18-041-1600.000       1,050       00       1,050         NBA, SHAWKEY E. & LENA B.       -00-00 88 GARDNER TERRACE 0000.00A       RES USE CODE 500         NRCEL-ID 18-041-1600.000       1,050       00       1,050         NBA, SHAWKEY E. & LENA B.       -00-00 88 GARDNER TERRACE 0000.00A       RES USE CODE 500         NRCEL-ID 18-041-1700.000       1,050       00       1,050         NBA, SHAWKEY E. & LENA B.       -00-00 89 GARDNER TERRACE 0000.00A       RES USE CODE 500         NRCEL-ID 18-041-1800.000       1,050       00       1,050         NBA, SHAWKEY E. & LENA B.       -00-00 90 GARDNER TERRACE 0000.00A       1,050         NBA, SHAWKEY E. & LENA B.       -00-00 90 GARDNER TERRACE 0000.00A       1,050         NBA, SHAWKEY E. & LENA B.       -00-00 90 GARDNER TERRACE 0000.00A       1,050         NBA, SHAWKEY E. & LENA B.       -00-00 90 GARDNER TERRACE 0000.00A       1,050         NBA, SHAWKEY E. & LENA B.       -00-00 90 GARDNER TERRACE 0000.00A       1,050         NBA, SHAWKEY E. & LENA B. <td< td=""><td>PROCTORVILLE, OHIO 45669</td><td></td><td></td><td></td><td></td><td>ALC: NOT</td><td></td><td></td><td>1999</td><td></td><td></td><td></td></td<>	PROCTORVILLE, OHIO 45669					ALC: NOT			1999			
HOMESITE VALUE LISTED BELOM 1,050       10,740       11,790         ABA, SHAWKEY E. & LENA B.       -00-00 87 GARDNER TERRACE 0000.00A       -00-00 87 GARDNER TERRACE 0000.00A       -00-00 87 GARDNER TERRACE 0000.00A       -00-00 87 GARDNER TERRACE 0000.00A       -00-00 88 GARDNER TERRACE 0000.00A       -00-00 89 GARDNER TERRACE 0000.00A       -00-00 90 GA	ARCEL-ID 13-041-1500.000					1					11	
ABA, SHAWKEY E. & LENA B.       -00-00 87 GARDNER TERRACE 0000.00A       -00-00 87 GARDNER TERRACE 0000.00A       -00-00 87 GARDNER TERRACE 0000.00A         ORGETORVILLE, OHIO 45669-0000       1,050       0       1,050         NBA, SHAWKEY E. & LENA B.       -00-00 88 GARDNER TERRACE 0000.00A       -00-00 1,050         NBA, SHAWKEY E. & LENA B.       -00-00 88 GARDNER TERRACE 0000.00A       -00-00 1,050         NBA, SHAWKEY E. & LENA B.       -00-00 89 GARDNER TERRACE 0000.00A       -00-00 1,050         NBA, SHAWKEY E. & LENA B.       -00-00 89 GARDNER TERRACE 0000.00A       -00-00 89 GARDNER TERRACE 0000.00A         REGEL-ID 18-041-1700.000       1,050       0       1,050         NBA, SHAWKEY E. & LENA B.       -00-00 99 GARDNER TERRACE 0000.00A       -00-00 1,050         NBA, SHAWKEY E. & LENA B.       -00-00 90 GARDNER TERRACE 0000.00A       -00-00 1,050         NBA, SHAWKEY E. & LENA B.       -00-00 90 GARDNER TERRACE 0000.00A       -00-00 90 GARDNER TERRACE 0000.00A         NBA, SHAWKEY E. & LENA B.       -00-00 90 GARDNER TERRACE 0000.00A       -00-00 90 GARDNER TERRACE 0000.00A       -00-00 90 GARDNER TERRACE 0000.00A         REGEL-ID 18-042-0100.000       1,050       1,050       1,050       -00-00 90 GARDNER TERRACE         RCEL-ID 18-042-0100.000       1,050       1,050       1,050       1,050       -00-00 90 GARDNER TERRACE <td></td> <td></td> <td></td> <td>BELOW</td> <td></td> <td></td> <td>1000000000</td> <td></td> <td>1</td> <td></td> <td>11</td> <td></td>				BELOW			1000000000		1		11	
ABA, SHAKKEY E. & LENA B.       -00-00 87 GARDNER TERRACE 0000.00A       -00-00 87 GARDNER TERRACE 0000.00A       -00-00 87 GARDNER TERRACE 0000.00A       -00-00 87 GARDNER TERRACE 0000.00A         NBA, SHAWKEY E. & LENA B.       -00-00 88 GARDNER TERRACE 0000.00A       -00-00 88 GARDNER TERRACE 0000.00A       -00-00 88 GARDNER TERRACE 0000.00A         NRGEL-ID 18-041-1700.000       1,050       00       1,050         NRGEL-ID 18-041-1700.000       1,050       00       1,050         NRA, SHAWKEY E. & LENA B.       -00-00 89 GARDNER TERRACE 0000.00A       -00-00 89 GARDNER TERRACE 0000.00A       -00-00 89 GARDNER TERRACE 0000.00A         NRA, SHAWKEY E. & LENA B.       -00-00 89 GARDNER TERRACE 0000.00A       -00-00 1,050         NRA, SHAWKEY E. & LENA B.       -00-00 90 GARDNER TERRACE 00000.00A       -00-00 1,050         NRA, SHAWKEY E. & LENA B.       -00-00 90 GARDNER TERRACE 00000.00A       -00-00 90 GARDNER TERRACE 00000.00A         NBA, SHAWKEY E. & LENA B.       -00-00 90 GARDNER TERRACE 00000.00A       -00-00 90 GARDNER TERRACE 00000.00A         NRCEL-ID 18-042-0100.000       1,050       14,560       15,610												
RCCTORVILLE, OHIO 45669-0000       1,050       00       1,050         RRCEL-ID 18-041-1600.000       1,050       00       1,050         NBA, SHAWKEY E. & LENA B.       -00-00 88 GARDNER TERRACE       0000.00A       RES USE CODE 500         NRCEL-ID 18-041-1700.000       1,050       00       1,050         NBA, SHAWKEY E. & LENA B.       -00-00 89 GARDNER TERRACE       0000.00A       RES USE CODE 500         NRCEL-ID 18-041-1700.000       1,050       00       1,050         NBA, SHAWKEY E. & LENA B.       -00-00 89 GARDNER TERRACE       0000.00A       RES USE CODE 500         NRCEL-ID 18-041-1800.000       1,050       00       1,050       1,050         NBA, SHAWKEY E. & LENA B.       -00-00 90 GARDNER TERRACE       0000.00A       RES USE CODE 500         NRCEL-ID 18-041-1800.000       1,050       00       1,050         NBA, SHAWKEY E. & LENA B.       -00-00 90 GARDNER TERRACE       0000.00A       RES USE CODE 510         NBA, SHAWKEY E. & LENA B.       -00-00 90 GARDNER TERRACE       0000.00A       RES USE CODE 510         NBCCTORVILLE, OHIO 45669-0000       1,050       14,560       15,610	RT. 4 BOX 407	-00-00 87 0000.00A	GARDNER TEI	RRACE								
ABA, SHAWKEY E. & LENA B.       -00-00 BB GARDNER TERRACE 0000.00A       -00-00 BB GARDNER TERRACE 0000.00A       -00-00 BB GARDNER TERRACE 0000.00A         ORCEL-ID 18-041-1700.000       1.050       00       1.050         ABA, SHAWKEY E. & LENA B.       -00-00 B9 GARDNER TERRACE 0000.00A       -00-00 B9 GARDNER TERRACE 0000.00A       -00-00 B9 GARDNER TERRACE 0000.00A         RCEL-ID 18-041-1800.000       1.050       00       1.050         RCEL-ID 18-041-1800.000       1.050       00       1.050         BBA, SHAWKEY E. & LENA B.       -00-00 90 GARDNER TERRACE 0000.00A       RES USE CODE 500         RCEL-ID 18-041-1800.000       1.050       00       1.050         RCEL-ID 18-041-1800.000       1.050       00       1.050         RCEL-ID 18-042-0100.000       1.050       1.050       1.050         RCEL-ID 18-042-0100.000       1.050       14,560       15,610	PROCTORVILLE, OHIO 45669-0000	0		1911			1000					No. of Concession, Name
NBA, SHAWKEY E. & LENA B.       -00-00 88 GARDNER TERRACE 0000.00A       0000.00A       RES USE CODE 500         NRCCTCRVILLE, OHIO 45669-0000       1,050       00       1,050         NRAKEY E. & LENA B.       -00-00 89 GARDNER TERRACE 0000.00A       000.00A       RES USE CODE 500         NRAKEY E. & LENA B.       -00-00 89 GARDNER TERRACE 0000.00A       000.00A       RES USE CODE 500         NRCCTORVILLE, OHIO 45669-0000       1,050       00       1,050         NRAKEY E. & LENA B.       -00-00 90 GARDNER TERRACE 0000.00A       1,050       00         NRAKEY E. & LENA B.       -00-00 90 GARDNER TERRACE 0000.00A       1,050       1,050         NRAKEY E. & LENA B.       -00-00 90 GARDNER TERRACE 0000.00A       000       1,050         NBA, SHAWKEY E. & LENA B.       -00-00 90 GARDNER TERRACE 0000.00A       NES USE CODE 510         NRACEL-ID 18-042-0100.000       1,050       14,560       15,610	10-041-1600.000	1,050	00	1,050								and the second s
NBA, SHAWKEY E. & LENA B.       -00-00 88 GARDNER TERRACE 0000.00A       0000.00A       RES USE CODE 500         NRCCEL-ID 18-041-1700.000       1,050       00       1,050         NRAKEY E. & LENA B.       -00-00 89 GARDNER TERRACE 0000.00A       000.00A       RES USE CODE 500         NRAKEY E. & LENA B.       -00-00 89 GARDNER TERRACE 0000.00A       000.00A       RES USE CODE 500         NRAKEY E. & LENA B.       -00-00 89 GARDNER TERRACE 0000.00A       000 1,050       1000         NRCCTORVILLE, OHIO 45669-0000       1,050       00       1,050         NRAKEY E. & LENA B.       -00-00 90 GARDNER TERRACE 0000.00A       1,050       1,050         NRAKEY E. & LENA B.       -00-00 90 GARDNER TERRACE 0000.00A       000       1,050         NRAKEY E. & LENA B.       -00-00 90 GARDNER TERRACE 0000.00A       0000.00A       RES USE CODE 510         NRAKEY E. & LENA B.       -00-00 90 GARDNER TERRACE 0000.00A       1000.00A       RES USE CODE 510         NRACEL-ID 18-042-0100.000       1,050       14,560       15,610												
PROCTORVILLE, OHIO       45669-0000       1,050       00       1,050         NBA, SHAWKEY E. & LENA B.       -00-00 89 GARDNER TERRACE       0000.00A       RES USE CODE       500         NBA, SHAWKEY E. & LENA B.       -00-00 89 GARDNER TERRACE       0000.00A       RES USE CODE       500         NBCEL-ID       18-041-1800.000       1,050       00       1,050         NBA, SHAWKEY E. & LENA B.       -00-00 90 GARDNER TERRACE       000       1,050         NBA, SHAWKEY E. & LENA B.       -00-00 90 GARDNER TERRACE       0000.00A       RES USE CODE         NBA, SHAWKEY E. & LENA B.       -00-00 90 GARDNER TERRACE       0000.00A       RES USE CODE         NBA, SHAWKEY E. & LENA B.       -00-00 90 GARDNER TERRACE       0000.00A       RES USE CODE       510         NBA, SHAWKEY E. & LENA B.       -00-00 90 GARDNER TERRACE       0000.00A       RES USE CODE       510         NRCECLORVILLE, OHIO       45669-0000       1,050       14,560       15,610	ABA, SHAWKEY E. & LENA B. RT. 4 BOX 407	-00-00 88	GARDNER TE	RRACE		1720 199						
ABA, SHAWKEY E. & LENA B.       -00-00 89 GARDNER TERRACE 0000.00A       -00-00 89 GARDNER TERRACE 0000.00A         RCCEL-ID 18-041-1800.000       1,050       00       1,050         ABA, SHAWKEY E. & LENA B.       -00-00 90 GARDNER TERRACE 0000.00A       -00-00 90 GARDNER TERRACE 0000.00A       -00-00 90 GARDNER TERRACE 0000.00A         ABA, SHAWKEY E. & LENA B.       -00-00 90 GARDNER TERRACE 0000.00A       RES USE CODE 510         PROCTORVILLE, OHIO 45669-0000 RCCEL-ID 18-042-0100.000       1,050       14,560       15,610	PROCTORVILLE, OHIO 45669-0000	0										
NBA, SHAWKEY E. & LENA B.       -00-00 89 GARDNER TERRACE         0000.00A       RES USE CODE 500         PROCTORVILLE, OHIO 45669-0000       1,050         RCEL-ID 18-041-1800.000       1,050         0000.00A       RES USE CODE 510         NBA, SHAWKEY E. & LENA B.       -00-00 90 GARDNER TERRACE         0000.00A       RES USE CODE 510         RCCEL-ID 18-042-0100.000       1,050         IRCEL-ID 18-042-0100.000       1,050	10 10-041-1700.000	1,050	00	1,050		1000000						States and states and
RT. 4 BOX 407       0000.00A       RES USE CODE 500         RCCTORVILLE, OHIO 45669-0000       1,050       00         RCEL-ID 18-041-1800.000       1,050       00         IBA, SHAWKEY E. & LENA B.       -00-00 90 GARDNER TERRACE         OT. 4 BOX 407       0000.00A       RES USE CODE 510         PROCTORVILLE, OHIO 45669-0000       RES USE CODE 510         PROCTORVILLE, OHIO 45669-0000       1,050       14,560         RCEL-ID 18-042-0100.000       1,050       14,560												
PROCTORVILLE, OHIO       45669-0000         IRCEL-ID       18-041-1800.000         1,050       00         IRCEL-ID       18-041-1800.000         1,050       00         IRCEL-ID       18-041-1800.000         1,050       00         IRCEL-ID       18-041-1800.000         IRCEL-ID       18-041-1800.000         IRCEL-ID       18-041-1800.000         IRCEL-ID       18-042-0100.000         IRCEL-ID       18-042-0100.000         IRCEL-ID       18-042-0100.000         IRCEL-ID       19-042-0100.000         IRCEL-ID       19-042-0100.000	ABA, SHAWKEY E. & LENA B. RT. 4 BOX 407							-				
ABA, SHAWKEY E. & LENA B00-00 90 GARDNER TERRACE T. 4 BOX 407 0000.00A RES USE CODE 510 RROCTORVILLE, DHID 45669-0000 RCEL-ID 18-042-0100.000 1,050 14,560 15,610	PROCTORVILLE, OHIO 45669-0000	D									11	
ABA, SHAWKEY E. & LENA B.       -00-00 90 GARDNER TERRACE         AT. 4 BOX 407       0000.00A         RCCTORVILLE, OHIO       45669-0000         RCEL-ID       18-042-0100.000         1,050       14,560	10 18-041-1800.000	1,050	00	1,050								
AT. 4     BOX 407     0000.00A     RES USE CODE 510       PROCTORVILLE, 0HI0     45669-0000       IRCEL-ID     18-042-0100.000     1,050       14,560     15,610	ARA, SHAWKEY E. F LENA D											
PROCTORVILLE, OHIO         45669-0000           IRCEL-ID         18-042-0100.000         1,050         14,560         15,610	RT. 4 BOX 407	A00.0000										
	PROCTORVILLE, OHIO 45669-0000	)										
						1						
		LILL TA	110120									
				A CONTRACTOR								
									L		11	
		and the second		11 - 1 - 1 - 1 - 1 - 1 - 1 - 1 - 1 - 1	-	and the second						
	0											6
	TAV DATE 2			TANLING		ND DUDU IS	THIT	DREDTY		TAX VELS	989	
	A/R RED FACTOR 04.0546	LAWRENCE		COUNTY REA	AL ESTATE TAXES AND SF				INTER	REST RATE		
A/B BED FACTOR 04+0546 LAWRENCE COUNTY REAL ESTATE TAXES AND SPECIAL ASSESSMENTS INTEREST BATE			18-ROME TWO				3	01/20/8		PAGE NO 2	599	
A/R RED FACTOR 04.0546 LAWRENCE COUNTY REAL ESTATE TAXES AND SPECIAL ASSESSMENTS INTEREST RATE	OWNER'S NAME	a sectored	DESCRIPTION	Charles and	TAXES CHARGED	DECEMBER	PENALTY	JUNE	ENALTY	TOTAL	C.D.	мемо
A/R RED FACTOR 04.0546 OTH RED FACTOR 05.2538 LAWRENCE TAX DISTRICT 18-ROME TWP-FAIRLAND S.D. OWNER'S NAME DESCRIPTION TAXES CHARGED DECEMBER PENALTY JUNE PENALTY TOTAL C.D. MEMO	MAILING ADDRESS	LAND	MPROVEMENTS	TOTAL VALUE	TARES CHANGED	TAXES		TAXES		ELINQUENT	DATE	And the second second second
A/R RED FACTOR 04.0546 OTH RED FACTOR 05.2538       LAWRENCE TAX DISTRICT       COUNTY REAL ESTATE TAXES AND SPECIAL ASSESSMENTS 18-ROME TWP-FAIRLAND S.D.       INTEREST RATE 01/20/89       INTEREST RATE PAGE NO         OWNER'S NAME MAILING ADDRESS       DESCRIPTION       TAXES CHARGED       DECEMBER TAXES       PENALTY       TOTAL DELINQUENT       C.D. DATE       MEMO		Sec. State										
A/R RED FACTOR 04.0546 OTH RED FACTOR 05.2538       LAWRENCE TAX DISTRICT       COUNTY REAL ESTATE TAXES AND SPECIAL ASSESSMENTS DI/20/89       INTEREST RATE PAGE NO       2599         OWNER'S NAME MAILING ADDRESS       DESCRIPTION       TAXES CHARGED       DECEMBER TAXES       PENALTY       TOTAL DELINQUENT       C.D. DATE       MEMO	and the second	1,050	14,560	15,610							1	
A/R RED FACTOR 04.0546 OTH RED FACTOR 05.2538       LAWRENCE TAX DISTRICT       COUNTY REAL ESTATE TAXES AND SPECIAL ASSESSMENTS D1/20/89       INTEREST RATE PAGE NO       2599         OWNER'S NAME MAILING ADDRESS       DESCRIPTION       TAXES CHARGED       DECEMBER TAXES       PENALTY       TOTAL       C.D. DATE       MEMO         1,050       14,560       15,610       15,610       Image: County Real estate taxes and special assessments       Image: County Real estate taxes       Image: County Real estate taxe	SMITH, ROBERT L. & GLACYS G.	-00-00 91	GARDNER TER	RRACE								
A/R RED FACTOR 04.0546 OTH RED FACTOR 05.2538 LAWRENCE TAX DISTRICT 18-ROME TWP-FAIRLAND S.D. TAXES AND SPECIAL ASSESSMENTS OWNER'S NAME MAILING ADDRESS DESCRIPTION TAXES CHARGED DECEMBER TAXES PENALTY TOTAL C.D. DATE MEMO 1,050 14,560 15,610 TAX VALUE 1,050 14,560 15,610 TAXES CHARGED DECEMBER 1,050 14,560 15,610 TAXES CHARGED TAXES OF TAXES	RT. 4 BOX 411	0000.00A							NTY OF	States.		
A/R RED FACTOR 04.0546 OTH RED FACTOR 05.2538 LAWRENCE TAX DISTRICT 18-ROME TWP-FAIRLAND S.D. TAXES AND SPECIAL ASSESSMENTS OWNER'S NAME MAILING ADDRESS DESCRIPTION TAXES CHARGED DECEMBER TAXES PENALTY TOTAL C.D. DATE MEMO 1.050 14,560 15,610 TAXES CHARGED DECEMBER 1.050 14,560 15,610 TAXES CHARGED TAXES PENALTY TOTAL C.D. DATE MEMO TAXES PENALTY TOTAL C.D. DATE MEMO	PROCTORVILLE, OHIO PARCEL-ID 18-042-0200.000	1,850	00	1,850								
A/R RED FACTOR 04.0546 OTH RED FACTOR 05.2538 LAWRENCE TAX DISTRICT 18-ROME TWP-FAIRLAND S.D. TAXES AND SPECIAL ASSESSMENTS OWNER'S NAME MAILING ADDRESS DESCRIPTION TAXES CHARGED DECEMBER TAXES PENALTY TOTAL C.D. TAXES PENALTY TOTAL C.D. TAXES PENALTY TOTAL C.D. DATE MEMO DELINQUENT DATE TAXES PENALTY TOTAL C.D. DATE MEMO MEMO TAXES PENALTY TOTAL C.D. DATE DELINQUENT DATE TAXES PENALTY TOTAL C.D. DATE DELINQUENT DATE DECEMBER TAXES PENALTY TOTAL C.D. DATE DELINQUENT DATE DATE DATE DATE DATE DATE DATE DATE												
A/R RED FACTOR 04.0546 OTH RED FACTOR 05.2538 LAWRENCE TAX DISTRICT 18-ROME TWP-FAIRLAND S.D. 10/20/89 INTEREST RATE PAGE NO 2599 OWNER'S NAME MAILING ADDRESS DESCRIPTION LAND IMPROVEMENTS TOTAL VALUE 1,050 14,560 15,610 MITH, ROBERT L. & GLADYS G. RT. 4 BOX 411 PROCTOR VILLE, OHIO ARCEL-ID 18-042-0200.000 1,850 00 1,850 LAWRENCE TWP-FAIRLAND S.D. 10/20/89 INTEREST RATE PAGE NO 2599 INTEREST RATE INTEREST RATE INTEREST RATE INTEREST RATE INTEREST RATE INTEREST RATE INTEREST RATE INTEREST RATE	MITH, ROBERT L. & GLADYS G.									12365	11	
A/R RED FACTOR 04.0546 OTH RED FACTOR 05.2538       LAWRENCE TAX DISTRICT       COUNTY REAL ESTATE TAXES AND SPECIAL ASSESSMENTS       DI/20/89       INTEREST RATE PAGE NO 2599         OWNER'S NAME MAILING ADDRESS       DESCRIPTION       TAXES CHARGED       DECEMBER TAXES       PENALTY       TOTAL DELINQUENT       C.D. DATE       MEMO         Improvements       TOTAL VALUE       TAXES CHARGED       DECEMBER TAXES       PENALTY       TOTAL DELINQUENT       C.D. DATE       MEMO         Improvements       TOTAL VALUE       TAXES CHARGED       DECEMBER TAXES       PENALTY       TOTAL DELINQUENT       C.D. DATE       MEMO         Improvements       TOTAL VALUE       TAXES CHARGED       DECEMBER TAXES       PENALTY       TOTAL DELINQUENT       C.D. DATE       MEMO         Improvements       TOTAL VALUE       TAXES CHARGED       DECEMBER TAXES       PENALTY       TOTAL DELINQUENT       C.D. DATE       MEMO         IMITH, ROBERT L. & GLACYS G. RT. 4 BOX 411 PROCTORVILLE, DHID ARCEL-ID 18-042-0200.000       Improvement TERRACE 0000.000       Improvement TERRACE 0000.000       Improvement TERRACE 0000.000       Improvement TERRACE 0000.000       Improvement TERRACE 0000.000       Improvement TERRACE 0000.000       Improvement TERRACE       Improvement TERRACE       Improvement TERRACE       Improvement TERRACE       Improvement TERRACE       Improvement TERRACE       Improvement	RT. 4 BOX 411											
AIR RED FACTOR 04.0546 OTH RED FACTOR 05.2538       LAWRENCE TAX DISTRICT       COUNTY REAL ESTATE TAXES AND SPECIAL ASSESSMENTS       01/20/89       INTEREST RATE PAGE NO 2599         OWNER'S NAME MAILING ADDRESS       DESCRIPTION       TAXES CHARGED       DECEMBER TAXES       PENALTY       JUNE TAXES       PENALTY       TOTAL       C.D. DATE       MEMO         MITH, ROBERT L. & GLADYS G. RT. 4 BOX 411       -00-00 91 GARDNER TERRACE 0000.00A       1,850       00       1,850       00       1,850       01/20/89       Improvements	PROGIORVILLE, OHIO										1 1	
AIR RED FACTOR 04.0546 OTH RED FACTOR 05.2538       LAWRENCE TAX DISTRICT       COUNTY REAL ESTATE TAXES AND SPECIAL ASSESSMENTS       DI/20/89       INTEREST RATE PAGE NO 2599         OWNER'S NAME MAILING ADDRESS       DESCRIPTION       TAXES CHARGED       DECEMBER TAXES       PENALTY       TOTAL DELINQUENT       C.D. OATE       MEMO         INTH, ROBERT L. & GLADYS G. RT. 4 BOX 411 PROCTORVILLE, DHID ARCEL-ID 18-042-0200.000       -00-00 91 GARDNER TERRACE 0000.00A       FERALES       -00-00 92 GARDNER TERRACE 0000.00A       Improvement Terrace       Improvement Terrace         MITH, ROBERT L. & GLADYS G.       -00-00 91 GARDNER TERRACE 0000.00A       1,850       00       1,850       Improvement Terrace       Imp	ARCEL-ID 18-042-0300.000								1000	2416	11	

ARCEL-ID 18-042-0300.000	1,050 13,070 HOMESITE VALUE LISTED 1 1,050 13,070	14,120 BELOW 14,120				
ETZ, WALTON LEE & READITH LAU	-00-00 93 GARDNER TER	RRACE		•••••	•••••	
RT. 4 BOX 413 PROCTORVILLE, OHIO ARCEL-ID 18-042-0400.000	0000.00A RES USE	CODE 500				
ETZ, WALTCN LEE & READITH LAU	1 -00-00 94 GARDNER TER	RACE				
RT. 4 BOX 413	0000.00A RES USE	CUDE 510				
ARCEL-ID 18-042-0500.000	1,050 13,060 HOMESITE VALUE LISTED	BELOW				
1	1.050 13.060	14,110				
METZ, WALTON LEE & READITH LAU RT. 4 BOX 413	-00-00 95 GARDNER TER 0000.00A RES USE	RACE CODE 500				
PROCIDEVILLE, 0410 ARCEL-ID 18-042-0600.000	1,050 00	1,050				
TTT HALTON LEE & READITH LAU				••••		
PT. 4 BOX 413	0000.00A RES USE	RACE CODE 500				
PROCTORVILLE, OHIO PARCEL-ID 18-042-0700.000						
				••••		
METZ, WALTON LEE & READITH LAU	0000.00A RES USE	CODE 500				
ARCEL-ID 18-042-0800.000	970 00	970				
	-00-00 98 GARDNER TER		••••••			
SABA, SHAWKEY E. & LENA B.	0000.00A RES USE	CODE 500				
PROCTORVILLE, DHIO 45669-000 PARCEL-ID 18-042-0900.000	1,050 00	1,050				
			••••••	••••		
SABA, SHAWKEY E. & LENA B.	0000.00A RES USE	CODE 500				
PROCTORVILLE, OHIO 45669-000 PARCEL-ID 18-042-1000.000	00 1,050 00	1,050				
BT. 4 BOX 419 GARDNER T	-00-00 100 GARDNER TE 0000.00A RES USE	CODE 500				
PROCTORVILLE, OHIO PARCEL-ID 18-042-1100.000	1,050 00	1,050	and a second			
						1000

TAX RATE 37.10	
A/R RED FACTOR OTH RED FACTOR	

Ø

6

LAWRENCE TAX DISTRICT GENERAL TAX LIST AND DUPLICATE OF REAL AND PUBLIC UTILITY PROPERTY COUNTY REAL ESTATE TAXES AND SPECIAL ASSESSMENTS 18-ROME TWP-FAIRLAND S.D. 01/20

01/20/89 TAX YEAR 1988

6

OWNER'S NAME MAILING ADDRESS	DESCRIPTION LAND IMPROVEMENTS TOTAL VALUE	TAXES CHARGED DECEMBE TAXES		ENALTY TOTAL C.D. ME	MO
DAWSON, JACK C. & LINDA LOU RT. 4 BOX 419 GARDNER T	-00-00 101 GARDNER TERRACE 0000.00A RES USE CODE 510	•••••••••••••••••••••••••••••••••••••••	•••••••••••••••••••••••••••••••••••••••		
PROCTORVILLE, OHIC PARCEL-ID 18-042-1200.000	1,050 17.090 18.140		5		
	HOMESITE VALUE LISTED BELOW 1,050 17,090 18,140				
010	-00-00 102 GARDNER TERRACE	•••••••••••••••••••••••••••••••••••••••	•••••••••••••••••••••••••••••••••••••••		
C/O BANCOHIO MORTGAGE COM. 51 NORTH HIGH STREET					
COLUMBUS, CHIO 43251 10,000.00 2 PARCELS	1,050 18,210 19,260				
PARCEL-ID 18-042-1300.000					
CAMEY, L. RANDALL AND HELEN 010 C/C BANCOHIO MORTGAGE COM.	-00-00 103 GARDNER TERRACE 0000.00A RES USE CODE 500			•••••	
51 NORTH HIGH STREET COLUMBUS, OHIO 43251	1,050 00 1,050				
10,000.00 2 PARCELS ARCEL-ID 18-042-1400.000			1.5.5		
CSTER, RUBY LEE	-00-00 104 GARDNER TERRACE	•••••••			
RT. 4 BOX 194 PROCTORVILLE, OHIO	0000.00A RES USE CODE 500				
ARCEL-ID 18-042-1500.000	1,050 00 1,050				
USIER, KUBY LEE	-00-00 105 GARDNER TERRACE	•••••••••••••••••••••••••••••••••••••••			
RT. 4 BOX 194 PROCTORVILLE, OHID ARCEL-ID 18-042-1600.000	0000.00A RES USE CODE 500				
	1,050 00 1,050				
ITCHEM, ALBERT E. SRS. & LEOR	-00-00 106 GARDNER TERRACE 0000.00A RES USE CODE 510	••••••	•••••••••••••••••••••••••••••••••••••••	•••••	
RT. 4 BOX 128 PROCTORVILLE, DHIO 45669	1,050 12,270 13,320				
ARCEL-ID 18-042-1700.000	HOMESITE VALUE LISTED BELOW 1,050 12,270 13,320				
ITCHEM, ALBERT E. SR. & LEORA	-00-00 107 GARDNER TERRACE	••••••	••• ••••• •••••		
RT. 4 BOX 128 PROCTORVILLE, OHIO 45669	0000.00A RES USE CODE 500				
ARCEL-ID 18-042-1800.000	1,050 00 1,050				
ITCHEM, ALBERT E. SR. & LEORAL	INION ROME SUB SEWER ASSESSMEN	••••••	•••••••••••••••••••••••••••••••••••••••	•••••	
RT 4 BOX 128 PROCTORVILLE, OHIO 45669 ARCEL-ID 18-042-1800.222	RES USE CODE 500				
ANGEL-10 10-042-1000.222	00 00 00				
RUMFIELD, ARVEL L. & BIRDIE F	-00-00 108 GARDNER TERRACE	•••••••••••••••••••••••••••••••••••••••			
RT. 4 BOX 424 PROCTORVILLE, OHIO 45669	0000.00A RES USE CODE 500				
ARCEL-ID 18-043-0100.000	1,050 00 1,050				
			1000 000000		
TAX RATE 3 A/R RED FACTOR 04.0546 OTH RED FACTOR 05.2538	GENERAL TAX LIST / LAWRENCE COUNTY RE AX DISTRICT 18-ROME TWP-FAIRLAND	AND DUPLICA OF REAL AND PUBLI AL ESTATE TAXES AND SPECIAL ASS S.D.	C UTILITY PROPERTY SESSMENTS 01/20/89	TAX YEAR 1988 INTEREST RATE PAGE NO 2601	
A/R RED FACTOR 04-0546 OTH RED FACTOR 05-2538 T. OWNER'S NAME	LAWRENCE COUNTY RE	AL ESTATE TAXES AND SPECIAL ASS S.D. DECEMBEI	SESSMENTS 01/20/89	INTEREST RATE PAGE NO 2601	мо
A/R RED FACTOR 04.0546 OTH RED FACTOR 05.2538 T.	LAWRENCE COUNTY RE AX DISTRICT 18-ROME TWP-FAIRLAND	AL ESTATE TAXES AND SPECIAL AS S.D.	SESSMENTS 01/20/89	INTEREST RATE PAGE NO 2601	мо
A/R RED FACTOR 04.0546 OTH RED FACTOR 05.2538 T. OWNER'S NAME MAILING ADDRESS	LAWRENCE AX DISTRICT 18-ROME TWP-FAIRLAND DESCRIPTION LAND IMPROVEMENTS TOTAL VALUE	AL ESTATE TAXES AND SPECIAL ASS S.D. DECEMBEI	SESSMENTS 01/20/89	INTEREST RATE PAGE NO 2601	мо
A/R RED FACTOR 04.0546 OTH RED FACTOR 05.2538 T. OWNER'S NAME MAILING ADDRESS RUMFIELD, AVRIL L. RI. 4 BOX 424 PROCTORVILLE. ONLO 45669	LAWRENCE COUNTY RE AX DISTRICT 18-RDME TWP-FAIRLAND DESCRIPTION LAND IMPROVEMENTS TOTAL VALUE -00-00 109 GARDNER TERRACE 0000.00A RES USE CODE 500	AL ESTATE TAXES AND SPECIAL ASS S.D. DECEMBEI	SESSMENTS 01/20/89	INTEREST RATE PAGE NO 2601	мо
A/R RED FACTOR 04.0546 OTH RED FACTOR 05.2538 T. OWNER'S NAME MAILING ADDRESS BRUMFIELD, AVRIL L. RT. 4 BOX 424 PROCTORVILLE, OHIO 45669	LAWRENCE AX DISTRICT 18-RDME TWP-FAIRLAND DESCRIPTION LAND IMPROVEMENTS TOTAL VALUE -00-00 109 GARDNER TERRACE	AL ESTATE TAXES AND SPECIAL ASS S.D. DECEMBEI	SESSMENTS 01/20/89	INTEREST RATE PAGE NO 2601	мо
A/R RED FACTOR 04.0546 OTH RED FACTOR 05.2538 T. OWNER'S NAME MAILING ADDRESS RUMFIELD, AVRIL L. RT. 4 BOX 424 PROCTORVILLE, OHIO 45669 PARCEL-ID 18-043-0200.000	LAWRENCE COUNTY RE AX DISTRICT 18-RDME TWP-FAIRLAND DESCRIPTION LAND IMPROVEMENTS TOTAL VALUE -00-00 109 GARDNER TERRACE 0000.00A RES USE CODE 500 1,050 00 1,050 -00-00 110 GARDNER TERRACE	AL ESTATE TAXES AND SPECIAL ASS S.D. DECEMBEI	SESSMENTS 01/20/89	INTEREST RATE PAGE NO 2601	MO
A/R RED FACTOR 04.0546 OTH RED FACTOR 05.2538 T. OWNER'S NAME MAILING ADDRESS ORUMFIELD, AVRIL L. RT. 4 BOX 424 PROCTORVILLE, OHIO 45669 OARCEL-ID 18-043-0200.000 ORUMFIELD, AVRIL L. RT. 4 BOX 424 PROCTORVILLE, OHIO 45669	LAWRENCE COUNTY RE AX DISTRICT 18-ROME TWP-FAIRLAND DESCRIPTION LAND IMPROVEMENTS TOTAL VALUE -00-00 109 GARDNER TERRACE 0000.00A RES USE CODE 500 1,050 00 1,050 -00-00 110 GARDNER TERRACE 0000.00A RES USE CODE 510	AL ESTATE TAXES AND SPECIAL ASS S.D. DECEMBEI	SESSMENTS 01/20/89	INTEREST RATE PAGE NO 2601	MO
A/R RED FACTOR 04.0546 OTH RED FACTOR 05.2538 T. OWNER'S NAME MAILING ADDRESS ORUMFIELD, AVRIL L. RT. 4 BOX 424 PROCTORVILLE, OHIO 45669 OARCEL-ID 18-043-0200.000 ORUMFIELD, AVRIL L. RT. 4 BOX 424 PROCTORVILLE, OHIO 45669	LAWRENCE COUNTY RE AX DISTRICT 18-RDME TWP-FAIRLAND DESCRIPTION LAND IMPROVEMENTS TOTAL VALUE -00-00 109 GARDNER TERRACE 0000.00A RES USE CODE 500 1,050 00 1,050 -00-00 110 GARDNER TERRACE 0000.00A RES USE CODE 510 1,010 16,330 17,340 HOMESITE VALUE LISTED BELOW	AL ESTATE TAXES AND SPECIAL ASS S.D. DECEMBEI	SESSMENTS 01/20/89	INTEREST RATE PAGE NO 2601	MO
A/R RED FACTOR 04.0546 OTH RED FACTOR 05.2538 T. OWNER'S NAME MAILING ADDRESS BRUMFIELD, AVRIL L. RT. 4 BOX 424 PROCTORVILLE, OHIO 45669 PARCEL-ID 18-043-0200.000 BRUMFIELD, AVRIL L. RT. 4 BOX 424 PROCTORVILLE, OHIO 45669 PARCEL-ID 18-043-0300.000	LAWR ENCE         COUNTY RE 18-RDME TWP-FAIRLAND           DESCRIPTION         DESCRIPTION           LAND         IMPROVEMENTS         TOTAL VALUE           -00-00 109 GARDNER TERRACE         0000.00A         RES USE CODE         500           1,050         00         1,050         1,050           -00-00 110 GARDNER TERRACE         0000.00A         RES USE CODE         510           1,010         16,330         17,340           HOMESITE VALUE LISTED BELOW         1,010         16,330         17,340           -00-00         111 GARDNER TERRACE         000-00         10	AL ESTATE TAXES AND SPECIAL ASS S.D. TAXES CHARGED DECEMBEI TAXES	SESSMENTS 01/20/89	INTEREST RATE PAGE NO 2601	MO
A/R RED FACTOR 04.0546 OTH RED FACTOR 05.2538 T. OWNER'S NAME MAILING ADDRESS BRUMFIELD, AVRIL L. RT. 4 BOX 424 PROCTORVILLE, OHIO 45669 PARCEL-ID 18-043-0200.000 BRUMFIELD, AVRIL L. RT. 4 BOX 424 PROCTORVILLE, OHIO 45669 PARCEL-ID 18-043-0300.000 BRUMFIELD, AVRIL L. RT. 4 BOX 424 PROCTORVILLE, OHIO 45669	LAWRENCE         COUNTY RE AX DISTRICT         18-RDME         TWP-FAIRLAND           DESCRIPTION           LAND         IMPROVEMENTS         TOTAL VALUE           -00-00         109         GARDNER         TERRACE           0000.00A         RES         USE         CODE         500           1,050         00         1,050         1,050           -00-00         110         GARDNER         TERRACE           0000.00A         RES         USE         CODE         510           1,010         16,330         17,340           HOMESITE         VALUE         LISTED         BELOW           1,010         16,330         17,340           -00-00         111         GARDNER         TERRACE           0000.00A         RES         USE         CODE	AL ESTATE TAXES AND SPECIAL ASS	SESSMENTS 01/20/89	INTEREST RATE PAGE NO 2601	MO
A/R RED FACTOR 04.0546 OTH RED FACTOR 05.2538 T. OWNER'S NAME MAILING ADDRESS RUMFIELD, AVRIL L. RT. 4 BOX 424 PROCTORVILLE, OHIO 45669 ARCEL-ID 18-043-0200.000 BRUMFIELD, AVRIL L. RT. 4 BOX 424 PROCTORVILLE, OHIO 45669 PARCEL-ID 18-043-0300.000 BRUMFIELD, AVRIL L. RT. 4 BCX 424 PROCTORVILLE, OHIO 45669 PARCEL-ID 18-043-0400.000	LAWR ENCE AX DISTRICT         COUNTY RE 18-RDME TWP-FAIRLAND           DESCRIPTION         DESCRIPTION           LAND         IMPROVEMENTS         TOTAL VALUE           -00-00 109 GARDNER TERRACE 0000.00A         RES USE CODE         500           1,050         00         1,050           -00-00 110 GARDNER TERRACE 0000.00A         RES USE CODE         510           -00-00 110 GARDNER TERRACE 0000.00A         17,340           HOMESITE VALUE LISTED BELOW 1,010         16,330         17,340           -00-00 111 GARDNER TERRACE 0000.00A         RES USE CODE         500           890         00         890	AL ESTATE TAXES AND SPECIAL ASS	SESSMENTS 01/20/89	INTEREST RATE PAGE NO 2601	MO
A/R RED FACTOR 04.0546 OTH RED FACTOR 05.2538 T. OWNER'S NAME MAILING ADDRESS RUMFIELD, AVRIL L. RT. 4 BOX 424 PROCTORVILLE, OHIO 45669 PARCEL-ID 18-043-0200.000 BRUMFIELD, AVRIL L. RT. 4 BOX 424 PROCTORVILLE, OHIO 45669 PARCEL-ID 18-043-0300.000 BRUMFIELD, AVRIL L. & BIRDIE F	LAWRENCE COUNTY RE AX DISTRICT 18-ROME TWP-FAIRLAND DESCRIPTION LAND IMPROVEMENTS TOTAL VALUE -00-00 109 GARDNER TERRACE 0000.00A RES USE CODE 500 1,050 00 1,050 -00-00 110 GARDNER TERRACE 0000.00A RES USE CODE 510 1,010 16,330 17,340 HOMESITE VALUE LISTED BELOW 1,010 16,330 17,340 -00-00 111 GARDNER TERRACE 0000.00A RES USE CODE 500 890 00 890	AL ESTATE TAXES AND SPECIAL ASS	SESSMENTS 01/20/89	INTEREST RATE PAGE NO 2601	MO
A/R RED FACTOR 04.0546 OTH RED FACTOR 05.2538 T. OWNER'S NAME MAILING ADDRESS RUMFIELD, AVRIL L. RT. 4 BOX 424 PROCTORVILLE, OHIO 45669 PARCEL-ID 18-043-0200.000 BRUMFIELD, AVRIL L. RT. 4 BOX 424 PROCTORVILLE, OHIO 45669 PARCEL-ID 18-043-0300.000 BRUMFIELD, AVRIL L. RT. 4 BOX 424 PROCTORVILLE, OHIO 45669 PARCEL-ID 18-043-0400.000 BRUMFIELD, AVRIL L. & BIRDIE F RT. 4 BOX 424 PROCTORVILLE, OHIO 45669 PARCEL-ID 18-043-0400.000	LAWR ENCE         COUNTY RE AX DISTRICT         18-ROME TWP-FAIRLAND           DESCRIPTION           LAND         IMPROVEMENTS         TOTAL VALUE           -00-00 109         GARDNER TERRACE         0000.00A           RES         USE CODE         500           1,050         00         1,050           -00-00 110         GARDNER TERRACE         0000.00A           -00-00 110         GARDNER TERRACE         510           1,010         16,330         17,340           HOMESITE VALUE LISTED BELOW         1,010         16,330         17,340           -00-00         111         GARDNER TERRACE         500           890         00         890	AL ESTATE TAXES AND SPECIAL ASS	SESSMENTS 01/20/89	INTEREST RATE PAGE NO 2601	MO
A/R RED FACTOR 04.0546 OTH RED FACTOR 05.2538 T. OWNER'S NAME MAILING ADDRESS RUMFIELD, AVRIL L. RT. 4 BOX 424 PROCTORVILLE, OHIO 45669 PARCEL-ID 18-043-0200.000 BRUMFIELD, AVRIL L. RT. 4 BOX 424 PROCTORVILLE, OHIO 45669 PARCEL-ID 18-043-0300.000 BRUMFIELD, AVRIL L. RT. 4 BOX 424 PROCTORVILLE, OHIO 45669 PARCEL-ID 18-043-0400.000 BRUMFIELD, AVRIL L. & BIRDIE F RT. 4 BOX 424 PROCTORVILLE, OHIO 45669 PARCEL-ID 18-043-0500.000	LAWR ENCE AX DISTRICT         COUNTY RE 18-RDME TWP-FAIRLAND           DESCRIPTION           LAND         IMPROVEMENTS         TOTAL VALUE           -00-00 109 GARDNER TERRACE 0000.00A         RES USE CODE         500           1,050         00         1,050           -00-00 110 GARDNER TERRACE 0000.00A         RES USE CODE         510           -00-00 110 GARDNER TERRACE 0000.00A         16,330         17,340           -00-00 111 GARDNER TERRACE 0000.00A         RES USE CODE         500           890         00         890           -00-00 112 GARDNER TERRACE 0000.00A         S00         500           440         00         440	AL ESTATE TAXES AND SPECIAL ASS	SESSMENTS 01/20/89	INTEREST RATE PAGE NO 2601	MO
A/R RED FACTOR 04.0546 OTH RED FACTOR 05.2538 T. OWNER'S NAME MAILING ADDRESS RUMFIELD, AVRIL L. RT. 4 BOX 424 PROCTORVILLE, OHIO 45669 PARCEL-ID 18-043-0200.000 BRUMFIELD, AVRIL L. RT. 4 BOX 424 PROCTORVILLE, OHIO 45669 PARCEL-ID 18-043-0300.000 BRUMFIELD, AVRIL L. RT. 4 BOX 424 PROCTORVILLE, OHIO 45669 PARCEL-ID 18-043-0400.000 BRUMFIELD, AVRIL L. & BIRDIE F RT. 4 BOX 424 PROCTORVILLE, OHIO 45669 PARCEL-ID 18-043-0500.000 BRUMFIELD, AVRIL L. & BIRDIE F RT. 4 BOX 424 PROCTORVILLE, OHIO 45669 PARCEL-ID 18-043-0500.000 TURNER, EDWARD & BARBARA 068	LAWR ENCE AX DISTRICT         COUNTY RE 18-RDME TWP-FAIRLAND           DESCRIPTION           LAND         IMPROVEMENTS         TOTAL VALUE           -00-00 109 GARDNER TERRACE 0000.00A         RES USE CODE         500           1,050         00         1,050           -00-00 110 GARDNER TERRACE 0000.00A         RES USE CODE         510           -00-00 110 GARDNER TERRACE 0000.00A         RES USE CODE         510           1,010         16,330         17,340           HOMESITE VALUE LISTED BELOW 1,010         16,330         17,340           -00-00 111 GARDNER TERRACE 0000.00A         RES USE CODE         500           890         00         890           -00-00 112 GARDNER TERRACE 0000.00A         500           440         00         440	AL ESTATE TAXES AND SPECIAL ASS	SESSMENTS 01/20/89	INTEREST RATE PAGE NO 2601	MO
A/R RED FACTOR 04.0546 OTH RED FACTOR 05.2538 T. OWNER'S NAME MAILING ADDRESS RUMFIELD, AVRIL L. RT. 4 BOX 424 PROCTORVILLE, OHIO 45669 PARCEL-ID 18-043-0200.000 BRUMFIELD, AVRIL L. RT. 4 BOX 424 PROCTORVILLE, OHIO 45669 PARCEL-ID 18-043-0300.000 BRUMFIELD, AVRIL L. RT. 4 BOX 424 PROCTORVILLE, OHIO 45669 PARCEL-ID 18-043-0400.000 BRUMFIELD, AVRIL L. & BIRDIE F RT. 4 BOX 424 PROCTORVILLE, OHIO 45669 PARCEL-ID 18-043-0400.000 BRUMFIELD, AVRIL L. & BIRDIE F RT. 4 BOX 424 PROCTORVILLE, OHIO 45669 PARCEL-ID 18-043-0500.000 TURNER, EDWARD & BARBARA 068 C/O FLEET FUNDING CORP. TAX DEPT	LAWRENCE COUNTY RE AX DISTRICT 18-ROME TWP-FAIRLAND DESCRIPTION LAND IMPROVEMENTS TOTAL VALUE -00-00 109 GARDNER TERRACE 0000.00A RES USE CODE 500 1,050 00 1,050 -00-00 110 GARDNER TERRACE 0000.00A RES USE CODE 510 1,010 16,330 17,340 HOMESITE VALUE LISTED BELOW 1,010 16,330 17,340 -00-00 111 GARDNER TERRACE 0000.00A RES USE CODE 500 890 00 890 -00-00 112 GARDNER TERRACE 0000.00A RES USE CODE 500 890 00 890 -00-00 113 GARDNER TERRACE 0000.00A RES USE CODE 500 000.00A RES USE CODE 500 00	AL ESTATE TAXES AND SPECIAL ASS	SESSMENTS 01/20/89	INTEREST RATE PAGE NO 2601	MO
A/R RED FACTOR 04.0546 OTH RED FACTOR 05.2538 T. OWNER'S NAME MAILING ADDRESS RUMFIELD, AVRIL L. RT. 4 BOX 424 PROCTORVILLE, OHIO 45669 ARCEL-ID 18-043-0200.000 BRUMFIELD, AVRIL L. RT. 4 BOX 424 PROCTORVILLE, OHIO 45669 PARCEL-ID 18-043-0300.000 BRUMFIELD, AVRIL L. RT. 4 BOX 424 PROCTORVILLE, OHIO 45669 PARCEL-ID 18-043-0300.000 BRUMFIELD, AVRIL L. & BIRDIE F RT. 4 BOX 424 PROCTORVILLE, OHIO 45669 PARCEL-ID 18-043-0400.000 BRUMFIELD, AVRIL L. & BIRDIE F RT. 4 BOX 424 PROCTORVILLE, OHIO 45669 PARCEL-ID 18-043-0500.000 TURNER, EDWARD & BARBARA 068 C/O FLEET FUNDING CORP. TAX DEPT P. G. DRAWER F 20 FLORENCE, SO. CAROL 29051	LAWR ENCE AX DISTRICT         COUNTY RE 18-RDME TWP-FAIRLAND           DESCRIPTION         DESCRIPTION           LAND         IMPROVEMENTS         TOTAL VALUE           -00-00 109 GARDNER TERRACE 0000.00A         RES USE CODE         500           1,050         00         1,050           -00-00 110 GARDNER TERRACE 0000.00A         RES USE CODE         510           -00-00 110 GARDNER TERRACE 0000.00A         RES USE CODE         510           1,010         16,330         17,340           HOMESITE VALUE LISTED BELOW 1,010         16,330         17,340           -00-00 111 GARDNER TERRACE 0000.00A         RES USE CODE         500           890         00         890           -00-00 112 GARDNER TERRACE 0000.00A         500           440         00         440           -00-00 113 GARDNER TERRACE 0000.00A         500	AL ESTATE TAXES AND SPECIAL ASS	SESSMENTS 01/20/89	INTEREST RATE PAGE NO 2601	MO
A/R RED FACTOR 04.0546 OTH RED FACTOR 05.2538 T. OWNER'S NAME MAILING ADDRESS RUMFIELD, AVRIL L. RT. 4 BOX 424 PROCTORVILLE, OHIO 45669 PARCEL-ID 18-043-0200.000 BRUMFIELD, AVRIL L. RT. 4 BOX 424 PROCTORVILLE, OHIO 45669 PARCEL-ID 18-043-0300.000 BRUMFIELD, AVRIL L. RT. 4 BOX 424 PROCTORVILLE, OHIO 45669 PARCEL-ID 18-043-0400.000 BRUMFIELD, AVRIL L. & BIRDIE F RT. 4 BOX 424 PROCTORVILLE, OHIO 45669 PARCEL-ID 18-043-0400.000 INUMFIELD, AVRIL L. & BIRDIE F RT. 4 BOX 424 PROCTORVILLE, OHIO 45669 PARCEL-ID 18-043-0500.000 TURNER, EDMARD & BARBARA 068 C/O FLEET FUNDING CORP. TAX DEPT P. O. DRAWER F 20 FLORENCE, SO. CAROL 29051 PARCEL-ID 18-043-0600.000	LAWR ENCE AX DISTRICT 18-ROME TWP-FAIRLAND DESCRIPTION LAND IMPROVEMENTS TOTAL VALUE -00-00 109 GARDNER TERRACE 0000.00A RES USE CODE 500 1,050 00 1,050 -00-00 110 GARDNER TERRACE 0000.00A RES USE CODE 510 1,010 16,330 17,340 HOMESITE VALUE LISTED BELOW 1,010 16,330 17,340 -00-00 111 GARDNER TERRACE 0000.00A RES USE CODE 500 890 00 890 -00-00 112 GARDNER TERRACE 0000.00A RES USE CODE 500 890 00 890 -00-00 113 GARDNER TERRACE 0000.00A RES USE CODE 500 1,050 00 1,050 1,050 00 1,050	AL ESTATE TAXES AND SPECIAL ASS S.D. TAXES CHARGED DECEMBEI TAXES	SESSMENTS 01/20/89	INTEREST RATE PAGE NO 2601	MO
A/R RED FACTOR 04.0546 OTH RED FACTOR 05.2538 T. OWNER'S NAME MAILING ADDRESS RUMFIELD, AVRIL L. RT. 4 BOX 424 PROCTORVILLE, OHIO 45669 PARCEL-ID 18-043-0200.000 BRUMFIELD, AVRIL L. RT. 4 BOX 424 PROCTORVILLE, OHIO 45669 PARCEL-ID 18-043-0300.000 BRUMFIELD, AVRIL L. RT. 4 BOX 424 PROCTORVILLE, OHIO 45669 PARCEL-ID 18-043-0300.000 BRUMFIELD, AVRIL L. & BIRDIE F RT. 4 BOX 424 PROCTORVILLE, OHIO 45669 PARCEL-ID 18-043-0400.000 BRUMFIELD, AVRIL L. & BIRDIE F RT. 4 BOX 424 PROCTORVILLE, OHIO 45669 PARCEL-ID 18-043-0500.000 TURNER, EDWARD & BARBARA 068 C/O FLEET FUNDING CORP. TAX DEPT P. 0. DRAWER F 20 FLORENCE, SO. CAROL 29051 PARCEL-ID 18-043-0600.000 TURNER, EDWARD & BARBARA 068 C/O FLEET FUNDING CORP.	LAWR ENCE AX DISTRICT         COUNTY RE 18-RDME TWP-FAIRLAND           DESCRIPTION         DESCRIPTION           LAND         IMPROVEMENTS         TOTAL VALUE           -00-00 109 GARDNER TERRACE 0000.00A         RES USE CODE         500           1,050         00         1,050           -00-00 110 GARDNER TERRACE 0000.00A         RES USE CODE         510           -00-00 110 GARDNER TERRACE 0000.00A         RES USE CODE         510           1,010         16,330         17,340           -00-00 111 GARDNER TERRACE 0000.00A         RES USE CODE         500           890         00         890           -00-00 112 GARDNER TERRACE 0000.00A         RES USE CODE         500           890         00         890         00           -00-00 112 GARDNER TERRACE 0000.00A         RES USE CODE         500           440         00         440           -00-00 113 GARDNER TERRACE 0000.00A         500           1,050         00         1,050           1,050         00         1,050	AL ESTATE TAXES AND SPECIAL ASS	SESSMENTS 01/20/89	INTEREST RATE PAGE NO 2601	MO
A/R RED FACTOR 04.0546 OTH RED FACTOR 05.2538 T. OWNER'S NAME MAILING ADDRESS RUMFIELD, AVRIL L. RT. 4 BOX 424 PROCTORVILLE, OHIO 45669 PARCEL-ID 18-043-0200.000 BRUMFIELD, AVRIL L. RT. 4 BOX 424 PROCTORVILLE, OHIO 45669 PARCEL-ID 18-043-0300.000 BRUMFIELD, AVRIL L. RT. 4 BOX 424 PROCTORVILLE, OHIO 45669 PARCEL-ID 18-043-0300.000 BRUMFIELD, AVRIL L. & BIRDIE F RT. 4 BOX 424 PROCTORVILLE, OHIO 45669 PARCEL-ID 18-043-0400.000 BRUMFIELD, AVRIL L. & BIRDIE F RT. 4 BOX 424 PROCTORVILLE, OHIO 45669 PARCEL-ID 18-043-0500.000 TURNER, EDWARD & BARBARA 068 C/O FLEET FUNDING CORP. TAX DEPT P. 0. DRAWER F 20 FLORENCE, SD. CAROL 29051 PARCEL-ID 18-043-0600.000 TURNER, EDWARD & BARBARA 068 C/O FLEET FUNDING CORP. TAX DEPT P. 0. DRAWER F 20 FLORENCE, SD. CAROL 29051 PARCEL-ID 18-043-0600.000	LAWR ENCE AX DISTRICT 18-ROME TWP-FAIRLAND DESCRIPTION LAND IMPROVEMENTS TOTAL VALUE -00-00 109 GARDNER TERRACE 0000.00A RES USE CODE 500 1,050 00 1,050 -00-00 110 GARDNER TERRACE 0000.00A RES USE CODE 510 1,010 16,330 17,340 HOMESITE VALUE LISTED BELOW 1,010 16,330 17,340 -00-00 111 GARDNER TERRACE 0000.00A RES USE CODE 500 890 00 890 -00-00 112 GARDNER TERRACE 0000.00A RES USE CODE 500 440 00 440 -00-00 113 GARDNER TERRACE 0000.00A RES USE CODE 500 1,050 00 1,050 1,050 00 1,050	AL ESTATE TAXES AND SPECIAL ASS S.D. TAXES CHARGED DECEMBEL TAXES	SESSMENTS 01/20/89	INTEREST RATE PAGE NO 2601	MO
A/R RED FACTOR 04.0546 OTH RED FACTOR 05.2538 T. OWNER'S NAME MAILING ADDRESS RUMFIELD, AVRIL L. RT. 4 BOX 424 PROCTORVILLE, OHIO 45669 PARCEL-ID 18-043-0200.000 RUMFIELD, AVRIL L. RT. 4 BOX 424 PROCTORVILLE, OHIO 45669 PARCEL-ID 18-043-0300.000 BRUMFIELD, AVRIL L. RT. 4 BOX 424 PROCTORVILLE, OHIO 45669 PARCEL-ID 18-043-0300.000 BRUMFIELD, AVRIL L. & BIRDIE F RT. 4 BOX 424 PROCTORVILLE, OHIO 45669 PARCEL-ID 18-043-0400.000 BRUMFIELD, AVRIL L. & BIRDIE F RT. 4 BOX 424 PROCTORVILLE, OHIO 45669 PARCEL-ID 18-043-0500.000 TURNER, EDWARD & BARBARA 068 C/O FLEET FUNDING CORP. TAX DEPT P. 0. DRAWER F 20 FLORENCE, SO. CAROL 29051 PARCEL-ID 18-043-0600.000 TURNER, EDWARD & BARBARA 068 C/O FLEET FUNDING CORP. TAX DEPT P. 0. DRAWER F 20 FLORENCE, SO. CAROL 29051 PARCEL-ID 18-043-0700.000	LAWR ENCE AX DISTRICT 18-ROME TWP-FAIRLAND DESCRIPTION LAND IMPROVEMENTS TOTAL VALUE -00-00 109 GARDNER TERRACE 0000.00A RES USE CODE 500 1,050 00 1,050 -00-00 110 GARDNER TERRACE 0000.00A RES USE CODE 510 1,010 16,330 17,340 HOMESITE VALUE LISTED BELOW 1,010 16,330 17,340 -00-00 111 GARDNER TERRACE 0000.00A RES USE CODE 500 890 00 890 -00-00 112 GARDNER TERRACE 0000.00A RES USE CODE 500 440 00 440 -00-00 113 GARDNER TERRACE 0000.00A RES USE CODE 500 1,050 00 1,050 1,050 00 1,050 1,050 15,170 16,220 HOMESITE VALUE LISTED BELOW 1,050 15,170 16,220 HOMESITE VALUE LISTED BELOW 1,050 15,170 16,220	AL ESTATE TAXES AND SPECIAL ASS S.D. TAXES CHARGED DECEMBEL TAXES	SESSMENTS 01/20/89	INTEREST RATE PAGE NO 2601	MO
A/R RED FACTOR 04.0546 OTH RED FACTOR 05.2538 T. OWNER'S NAME MAILING ADDRESS RUMFIELD, AVRIL L. RT. 4 BOX 424 PROCTORVILLE, OHIO 45669 PARCEL-ID 18-043-0200.000 BRUMFIELD, AVRIL L. RT. 4 BOX 424 PROCTORVILLE, OHIO 45669 PARCEL-ID 18-043-0300.000 BRUMFIELD, AVRIL L. RT. 4 BOX 424 PROCTORVILLE, OHIO 45669 PARCEL-ID 18-043-0300.000 BRUMFIELD, AVRIL L. & BIRDIE F RT. 4 BOX 424 PROCTORVILLE, OHIO 45669 PARCEL-ID 18-043-0400.000 BRUMFIELD, AVRIL L. & BIRDIE F RT. 4 BOX 424 PROCTORVILLE, OHIO 45669 PARCEL-ID 18-043-0400.000 TURNER, EDWARD & BARBARA 068 C/O FLEET FUNDING CORP. TAX DEPT P. 0. DRAWER F 20 FLORENCE, SO. CAROL 29051 PARCEL-ID 18-043-0600.000 TURNER, EDWARD & BARBARA 068 C/O FLEET FUNDING CORP. TAX DEPT P. 0. DRAWER F 20 FLORENCE, SO. CAROL 29051 PARCEL-ID 18-043-0700.000 TURNER, EDWARD & BARBARA 068 C/O FLEET FUNDING CORP. TAX DEPT P. 0. DRAWER F 20 FLORENCE, SO. CAROL 29051 PARCEL-ID 18-043-0700.000 TURNER, EDWARD & BARBARA 068	LAWRENCE COUNTY RE AX DISTRICT 18-ROME TWP-FAIRLAND DESCRIPTION LAND IMPROVEMENTS TOTAL VALUE -00-00 109 GARDNER TERRACE 0000.00A RES USE CODE 500 1,050 00 1,050 -00-00 110 GARDNER TERRACE 0000.00A RES USE CODE 510 1,010 16,330 17,340 HOMESITE VALUE LISTED BELOW 1,010 16,330 17,340 -00-00 111 GARDNER TERRACE 0000.00A RES USE CODE 500 890 00 890 -00-00 112 GARDNER TERRACE 0000.00A RES USE CODE 500 890 00 890 -00-00 113 GARDNER TERRACE 0000.00A RES USE CODE 500 1,050 00 1,050 1,050 00 1,050 1,050 15,170 16,220 HOMESITE VALUE LISTED BELOW 1,050 15,170 16,220	AL ESTATE TAXES AND SPECIAL ASS S.D. TAXES CHARGED DECEMBEL TAXES	SESSMENTS 01/20/89	INTEREST RATE PAGE NO 2601	MO
A/R RED FACTOR 04.0546 OTH RED FACTOR 05.2538 T. OWNER'S NAME MAILING ADDRESS RUMFIELD, AVRIL L. RT. 4 BOX 424 PROCTORVILLE, OHIO 45669 ARCEL-ID 18-043-0200.000 BRUMFIELD, AVRIL L. RT. 4 BOX 424 PROCTORVILLE, OHIO 45669 PARCEL-ID 18-043-0300.000 BRUMFIELD, AVRIL L. RT. 4 BOX 424 PROCTORVILLE, OHIO 45669 PARCEL-ID 18-043-0400.000 BRUMFIELD, AVRIL L. & BIRDIE F RT. 4 BOX 424 PROCTORVILLE, OHIO 45669 PARCEL-ID 18-043-0400.000 IURNER, EDWARD & BARBARA 068 C/O FLEET FUNDING CORP. TAX DEPT P. 0. DRAWER F 20 FLORENCE, SO. CAROL 29051 PARCEL-ID 18-043-0600.000 TURNER, EDWARD & BARBARA 068 C/O FLEET FUNDING CORP. TAX DEPT P. 0. DRAWER F 20 FLORENCE, SO. CAROL 29051 PARCEL-ID 18-043-0600.000 TURNER, EDWARD & BARBARA 068 C/O FLEET FUNDING CORP. TAX DEPT P. 0. DRAWER F 20 FLORENCE, SO. CAROL 29051 PARCEL-ID 18-043-0700.000 TURNER, EDWARD & BARBARA 068 C/O FLEET FUNDING CORP. TAX DEPT P. 0. DRAWER F 20 FLORENCE, SO. CAROL 29051 PARCEL-ID 18-043-0700.000 TURNER, EDWARD & BARBARA 068 C/O FLEET FUNDING CORP. TAX DEPT P. 0. DRAWER F 20 FLORENCE, SO. CAROL 29051 PARCEL-ID 18-043-0700.000 TURNER, EDWARD & BARBARA 068 C/O FLEET FUNDING CORP. TAX DEPT P. 0. DRAWER F 20 FLORENCE, SO. CAROL 29051 PARCEL-ID 18-043-0700.000	LAWR ENCE AX DISTRICT 18-ROME TWP-FAIRLAND DESCRIPTION LAND IMPROVEMENTS TOTAL VALUE -00-00 109 GARDNER TERRACE 0000.00A RES USE CODE 500 1,050 00 1,050 -00-00 110 GARDNER TERRACE 0000.00A RES USE CODE 510 1,010 16,330 17,340 HOMESITE VALUE LISTED BELOW 1,010 16,330 17,340 -00-00 111 GARDNER TERRACE 0000.00A RES USE CODE 500 890 00 890 -00-00 112 GARDNER TERRACE 0000.00A RES USE CODE 500 890 00 890 -00-00 113 GARDNER TERRACE 0000.00A RES USE CODE 500 1,050 00 1,050 -00-00 113 GARDNER TERRACE 0000.00A RES USE CODE 500 1,050 00 1,050 1,050 00 1,050 -00-00 16,220 HOMESITE VALUE LISTED BELOW 1,050 15,170 16,220	AL ESTATE TAXES AND SPECIAL ASS S.D. TAXES CHARGED DECEMBEL TAXES	SESSMENTS 01/20/89	INTEREST RATE PAGE NO 2601	MO
A/R RED FACTOR 04.0546 OTH RED FACTOR 05.2538 T. RUMFIELD, AVRIL L. RT. 4 BOX 424 PROCTORVILLE, OHIO 45669 PARCEL-ID 18-043-0200.000 RUMFIELD, AVRIL L. RT. 4 BOX 424 PROCTORVILLE, OHIO 45669 PARCEL-ID 18-043-0300.000 BRUMFIELD, AVRIL L. RT. 4 BOX 424 PROCTORVILLE, OHIO 45669 PARCEL-ID 18-043-0300.000 BRUMFIELD, AVRIL L. & BIRDIE F RT. 4 BOX 424 PROCTORVILLE, OHIO 45669 PARCEL-ID 18-043-0400.000 BRUMFIELD, AVRIL L. & BIRDIE F RT. 4 BOX 424 PROCTORVILLE, OHIO 45669 PARCEL-ID 18-043-0500.000 TURNER, EDWARD & BARBARA 068 C/O FLEET FUNDING CORP. TAX DEPT P. 0. DRAWER F 20 FLORENCE, SO. CAROL 29051 PARCEL-ID 18-043-0600.000 TURNER, EDWARD & BARBARA 068 C/O FLEET FUNDING CORP. TAX DEPT P. 0. DRAWER F 20 FLORENCE, SO. CAROL 29051 PARCEL-ID 18-043-0700.000 TURNER, EDWARD & BARBARA 068 C/O FLEET FUNDING CORP. TAX DEPT P. 0. DRAWER F 20 FLORENCE, SO. CAROL 29051 PARCEL-ID 18-043-0700.000 TURNER, EDWARD & BARBARA 068 C/O FLEET FUNDING CORP. TAX DEPT P. 0. DRAWER F 20 FLORENCE, SO. CAROL 29051 PARCEL-ID 18-043-0700.000	LAWR ENCE AX DISTRICT         COUNTY RE IB-ROME TWP-FAIRLAND           DESCRIPTION           LAND         IMPROVEMENTS         TOTAL VALUE           -00-00 109 GARDNER TERRACE 0000.00A         RES USE CODE         500           1,050         00         1,050           -00-00 110 GARDNER TERRACE 0000.00A         RES USE CODE         510           -00-00 110 GARDNER TERRACE 0000.00A         RES USE CODE         510           1,010         16,330         17,340           -00-00 111 GARDNER TERRACE 0000.00A         RES USE CODE         500           890         00         890           -00-00 112 GARDNER TERRACE 0000.00A         RES USE CODE         500           890         00         890           -00-00 112 GARDNER TERRACE 0000.00A         RES USE CODE         500           440         00         440           -00-00 113 GARDNER TERRACE 0000.00A         500           1,050         00         1,050           1,050         15,170         16,220           -00-00 115 GARDNER TERRACE 0000.00A         RES USE CODE         500           -00-00 115 GARDNER TERRACE 0000.00A         800         500	AL ESTATE TAXES AND SPECIAL ASS S.D. TAXES CHARGED DECEMBEL TAXES	SESSMENTS 01/20/89	INTEREST RATE PAGE NO 2601	
A/R RED FACTOR 04.0546 OTH RED FACTOR 05.2538 T. OWNER'S NAME MAILING ADDRESS RUMFIELD, AVRIL L. RT. 4 BOX 424 PROCTORVILLE, OHIO 45669 ARCEL-ID 18-043-0200.000 BRUMFIELD, AVRIL L. RT. 4 BOX 424 PROCTORVILLE, OHIO 45669 PARCEL-ID 18-043-0300.000 BRUMFIELD, AVRIL L. RT. 4 BOX 424 PROCTORVILLE, OHIO 45669 PARCEL-ID 18-043-0400.000 BRUMFIELD, AVRIL L. & BIRDIE F RT. 4 BOX 424 PROCTORVILLE, OHIO 45669 PARCEL-ID 18-043-0500.000 TURNER, EDWARD & BARBARA 068 C/O FLEET FUNDING CORP. TAX DEPT P. 0. DRAWER F 20 FLORENCE, SO. CAROL 29051 PARCEL-ID 18-043-0500.000 TURNER, EDWARD & BARBARA 068 C/O FLEET FUNDING CORP. TAX DEPT P. 0. DRAWER F 20 FLORENCE, SO. CAROL 29051 PARCEL-ID 18-043-0700.000 TURNER, EDWARD & BARBARA 068 C/O FLEET FUNDING CORP. TAX DEPT P. 0. DRAWER F 20 FLORENCE, SO. CAROL 29051 PARCEL-ID 18-043-0700.000 TURNER, EDWARD & BARBARA 068 C/O FLEET FUNDING CORP. TAX DEPT P. 0. DRAWER F 20 FLORENCE, SO. CAROL 29051 PARCEL-ID 18-043-0700.000 TURNER, EDWARD & BARBARA 068 C/O FLEET FUNDING CORP. TAX DEPT P. 0. DRAWER F 20 FLORENCE, SO. CAROL 29051 PARCEL-ID 18-043-0700.000 TURNER, EDWARD & BARBARA 068 C/O FLEET FUNDING CORP. TAX DEPT P. 0. DRAWER F 20 FLORENCE, SO. CAROL 29051 PARCEL-ID 18-043-0800.000	LAWR ENCE AX DISTRICT 18-ROME TWP-FAIRLAND DESCRIPTION LAND IMPROVEMENTS TOTAL VALUE -00-00 109 GARDNER TERRACE 0000.00A RES USE CODE 500 1,050 00 1,050 -00-00 110 GARDNER TERRACE 0000.00A RES USE CODE 510 1,010 16,330 17,340 HOMESITE VALUE LISTED BELOW 1,010 16,330 17,340 -00-00 111 GARDNER TERRACE 0000.00A RES USE CODE 500 890 00 890 -00-00 112 GARDNER TERRACE 0000.00A RES USE CODE 500 440 00 440 -00-00 113 GARDNER TERRACE 0000.00A RES USE CODE 500 1,050 00 1,050 1,050 15,170 16,220 HOMESITE VALUE LISTED BELOW 1,050 15,170 16,220 -00-00 115 GARDNER TERRACE 0000.00A RES USE CODE 500 1,050 00 1,050 -00-00 115 GARDNER TERRACE 0000.00A RES USE CODE 500 1,050 00 1,050 -00-00 10 10 00 00 00 00 00 00 00 00 00 00 0	AL ESTATE TAXES AND SPECIAL ASS S.D. TAXES CHARGED DECEMBEL TAXES	SESSMENTS 01/20/89	INTEREST RATE PAGE NO 2601	
A/R RED FACTOR 04.0546 OTH RED FACTOR 05.2538 T. OWNER'S NAME MAILING ADDRESS RUMFIELD, AVRIL L. RT. 4 BOX 424 PROCTORVILLE, OHIO 45669 PARCEL-ID 18-043-0200.000 RUMFIELD, AVRIL L. RT. 4 BOX 424 PROCTORVILLE, OHIO 45669 PARCEL-ID 18-043-0300.000 BRUMFIELD, AVRIL L. RT. 4 BOX 424 PROCTORVILLE, OHIO 45669 PARCEL-ID 18-043-0400.000 BRUMFIELD, AVRIL L. & BIRDIE F RT. 4 BOX 424 PROCTORVILLE, OHIO 45669 PARCEL-ID 18-043-0400.000 TURNER, EDWARD & BARBARA 068 C/O FLEET FUNDING CORP. TAX DEPT P. 0. DRAWER F 20 FLORENCE, SO. CAROL 29051 PARCEL-ID 18-043-0600.000 TURNER, EDWARD & BARBARA 068 C/O FLEET FUNDING CORP. TAX DEPT P. 0. DRAWER F 20 FLORENCE, SO. CAROL 29051 PARCEL-ID 18-043-0700.000 TURNER, EDWARD & BARBARA 068 C/O FLEET FUNDING CORP. TAX DEPT P. 0. DRAWER F 20 FLORENCE, SO. CAROL 29051 PARCEL-ID 18-043-0700.000 TURNER, EDWARD & BARBARA 068 C/O FLEET FUNDING CORP. TAX DEPT P. 0. DRAWER F 20 FLORENCE, SO. CAROL 29051 PARCEL-ID 18-043-0700.000 TURNER, EDWARD & BARBARA 068 C/O FLEET FUNDING CORP. TAX DEPT P. 0. DRAWER F 20 FLORENCE, SO. CAROL 29051 PARCEL-ID 18-043-0700.000 TURNER, EDWARD & BARBARA 068 C/O FLEET FUNDING CORP. TAX DEPT P. 0. DRAWER F 20 FLORENCE, SO. CAROL 29051 PARCEL-ID 18-043-0700.000 TURNER, EDWARD & BARBARA 068 C/O FLEET FUNDING CORP. TAX DEPT P. 0. DRAWER F 20 FLORENCE, SO. CAROL 29051 PARCEL-ID 18-043-0700.000 TURNER, EDWARD & BARBARA 068 C/O FLEET FUNDING CORP. TAX DEPT P. 0. DRAWER F 20 FLORENCE, SO. CAROL 29051 PARCEL-ID 18-043-0700.000 TURNER, EDWARD & BARBARA 068	LAWR ENCE AX DISTRICT 18-ROME TWP-FAIRLAND DESCRIPTION LAND IMPROVEMENTS TOTAL VALUE -00-00 109 GARDNER TERRACE 0000.00A RES USE CODE 500 1,050 00 1,050 -00-00 110 GARDNER TERRACE 0000.00A RES USE CODE 510 1,010 16,330 17,340 HOMESITE VALUE LISTED BELOW 1,010 16,330 17,340 -00-00 111 GARDNER TERRACE 0000.00A RES USE CODE 500 890 00 890 -00-00 112 GARDNER TERRACE 0000.00A RES USE CODE 500 440 00 440 -00-00 113 GARDNER TERRACE 0000.00A RES USE CODE 500 1,050 00 1,050 -00-00 114 GARDNER TERRACE 0000.00A RES USE CODE 500 1,050 00 1,050 -00-00 115 GARDNER TERRACE 0000.00A RES USE CODE 510 1,050 15,170 16,220 HOMESITE VALUE LISTED BELOW 1,050 15,170 16,220 -00-00 115 GARDNER TERRACE 0000.00A RES USE CODE 510 1,050 00 1,050 -00-00 115 GARDNER TERRACE 0000.00A RES USE CODE 500 1,050 00 1,050 -00-00 100 1,050 -00-00 100 GARDNER TERRACE 0000.00A RES USE CODE 500 1,050 00 1,050 -00-00 100 1,050 -00-00 1,050 -00-00 1,050 -00-00 1,050 -00-00 1,050 -00-00 1,050 -00-00 1,050 -00-00 1,050 -00	AL ESTATE TAXES AND SPECIAL AS S.D. TAXES CHARGED DECEMBEI TAXES 	SESSMENTS 01/20/89	INTEREST RATE PAGE NO 2601	MO
A/R RED FACTOR 04.0546 OTH RED FACTOR 05.2538 T. OWNER'S NAME MAILING ADDRESS RUMFIELD, AVRIL L. RT. 4 BOX 424 PROCTORVILLE, OHIO 45669 PARCEL-ID 18-043-0200.000 BRUMFIELD, AVRIL L. RT. 4 BOX 424 PROCTORVILLE, OHIO 45669 PARCEL-ID 18-043-0300.000 BRUMFIELD, AVRIL L. RT. 4 BOX 424 PROCTORVILLE, OHIO 45669 PARCEL-ID 18-043-0400.000 BRUMFIELD, AVRIL L. & BIRDIE F RT. 4 BOX 424 PROCTORVILLE, OHIO 45669 PARCEL-ID 18-043-0500.000 TURNER, EDWARD & BARBARA 068 C/O FLEET FUNDING CORP. TAX DEPT P. 0. DRAWER F 20 FLORENCE, SO. CAROL 29051 PARCEL-ID 18-043-0500.000 TURNER, EDWARD & BARBARA 068 C/O FLEET FUNDING CORP. TAX DEPT P. 0. DRAWER F 20 FLORENCE, SO. CAROL 29051 PARCEL-ID 18-043-0700.000 TURNER, EDWARD & BARBARA 068 C/O FLEET FUNDING CORP. TAX DEPT P. 0. DRAWER F 20 FLORENCE, SO. CAROL 29051 PARCEL-ID 18-043-0700.000 TURNER, EDWARD & BARBARA 068 C/O FLEET FUNDING CORP. TAX DEPT P. 0. DRAWER F 20 FLORENCE, SO. CAROL 29051 PARCEL-ID 18-043-0700.000 TURNER, EDWARD & BARBARA 068 C/O FLEET FUNDING CORP. TAX DEPT P. 0. DRAWER F 20 FLORENCE, SO. CAROL 29051 PARCEL-ID 18-043-0700.000 TURNER, EDWARD & BARBARA 068 C/O FLEET FUNDING CORP. TAX DEPT P. 0. DRAWER F 20 FLORENCE, SO. CAROL 29051 PARCEL-ID 18-043-0800.000 TURNER, EDWARD & BARBARA 068 C/O FLEET FUNDING CORP. TAX DEPT P. 0. DRAWER F 20 FLORENCE, SO. CAROL 29051 PARCEL-ID 18-043-0700.000	LAWR ENCE COUNTY RE AX DISTRICT 18-ROME TWP-FAIRLAND DESCRIPTION LAND IMPROVEMENTS TOTAL VALUE -00-00 109 GARDNER TERRACE 0000.00A RES USE CODE 500 1,050 00 1,050 -00-00 110 GARDNER TERRACE 0000.00A RES USE CODE 510 1,010 16,330 17,340 HOMESITE VALUE LISTED BELOW 1,010 16,330 17,340 -00-00 111 GARDNER TERRACE 0000.00A RES USE CODE 500 890 00 890 -00-00 112 GARDNER TERRACE 0000.00A RES USE CODE 500 440 00 440 -00-00 113 GARDNER TERRACE 0000.00A RES USE CODE 500 1,050 00 1,050 1,050 00 1,050 -00-00 114 GARDNER TERRACE 0000.00A RES USE CODE 500 1,050 00 1,050 -00-00 115 GARDNER TERRACE 0000.00A RES USE CODE 500 1,050 15,170 16,220 HOMESITE VALUE LISTED BELOW 1,050 15,170 16,220 1,050 00 1,050 1,050 00 1,050 000.00A RES USE CODE 500 1,050 00 1,050 -00-00 115 GARDNER TERRACE 0000.00A RES USE CODE 500 1,050 00 1,050 1,050 00 1,050 1,050 00 1,050 00 1,	AL ESTATE TAXES AND SPECIAL AS S.D. TAXES CHARGED DECEMBEI TAXES 	SESSMENTS 01/20/89	INTEREST RATE PAGE NO 2601	
A/R RED FACTOR 04.0546 OTH RED FACTOR 05.2538 T. OWNER'S NAME MAILING ADDRESS RUMFIELD, AVRIL L. RT. 4 BOX 424 PROCTORVILLE, OHIO 45669 PARCEL-ID 18-043-0200.000 BRUMFIELD, AVRIL L. RT. 4 BOX 424 PROCTORVILLE, OHIO 45669 PARCEL-ID 18-043-0300.000 BRUMFIELD, AVRIL L. RT. 4 BOX 424 PROCTORVILLE, OHIO 45669 PARCEL-ID 18-043-0400.000 BRUMFIELD, AVRIL L. & BIRDIE F RT. 4 BOX 424 PROCTORVILLE, OHIO 45669 PARCEL-ID 18-043-0400.000 TURNER, EDWARD & BARBARA 068 C/O FLEET FUNDING CORP. TAX DEPT P. 0. DRAWER F 20 FLORENCE, SO. CAROL 29051 PARCEL-ID 18-043-0700.000 TURNER, EDWARD & BARBARA 068 C/O FLEET FUNDING CORP. TAX DEPT P. 0. DRAWER F 20 FLORENCE, SO. CAROL 29051 PARCEL-ID 18-043-0700.000 TURNER, EDWARD & BARBARA 068 C/O FLEET FUNDING CORP. TAX DEPT P. 0. DRAWER F 20 FLORENCE, SO. CAROL 29051 PARCEL-ID 18-043-0700.000 TURNER, EDWARD & BARBARA 068 C/O FLEET FUNDING CORP. TAX DEPT P. 0. DRAWER F 20 FLORENCE, SO. CAROL 29051 PARCEL-ID 18-043-0700.000 TURNER, EDWARD & BARBARA 068 C/O FLEET FUNDING CORP. TAX DEPT P. 0. DRAWER F 20 FLORENCE, SO. CAROL 29051 PARCEL-ID 18-043-0700.000 TURNER, EDWARD & BARBARA 068 C/O FLEET FUNDING CORP. TAX DEPT P. 0. DRAWER F 20 FLORENCE, SO. CAROL 29051 PARCEL-ID 18-043-0800.000 TURNER, EDWARD & BARBARA 068 C/O FLEET FUNDING CORP. TAX DEPT P. 0. DRAWER F 20 FLORENCE, SO. CAROL 29051 PARCEL-ID 18-043-0800.000 TURNER, EDWARD & BARBARA 068 C/O FLEET FUNDING CORP. TAX DEPT P. 0. DRAWER F 20 FLORENCE, SO. CAROL 29051 PARCEL-ID 18-043-0800.000 TURNER, EDWARD & BARBARA 068 C/O FLEET FUNDING CORP. TAX DEPT P. 0. DRAWER F 20 FLORENCE, SO. CAROL 29051 PARCEL-ID 18-043-0800.000 TURNER, EDWARD & BARBARA 068 C/O FLEET FUNDING CORP. TAX DEPT P. 0. DRAWER F 20 FLORENCE, SO. CAROL 29051 PARCEL-ID 18-043-0800.000 TURNER, EDWARD & BARBARA	LAWR ENCE AX DISTRICT 18-ROME TWP-FAIRLAND DESCRIPTION LAND IMPROVEMENTS TOTAL VALUE -00-00 109 GARDNER TERRACE 0000.00A RES USE CODE 500 1,050 00 1,050 -00-00 110 GARDNER TERRACE 0000.00A RES USE CODE 510 1,010 16,330 17,340 HOMESITE VALUE LISTED BELOW 1,010 16,330 17,340 -00-00 111 GARDNER TERRACE 0000.00A RES USE CODE 500 890 00 890 -00-00 112 GARDNER TERRACE 0000.00A RES USE CODE 500 440 00 440 -00-00 113 GARDNER TERRACE 0000.00A RES USE CODE 500 1,050 00 1,050 1,050 00 1,050 -00-00 114 GARDNER TERRACE 0000.00A RES USE CODE 500 1,050 15,170 16,220 HOMESITE VALUE LISTED BELOW 1,050 15,170 16,220 -00-00 115 GARDNER TERRACE 0000.00A RES USE CODE 500 1,050 00 1,050 -00-00 10 GARDNER TERRACE 0000.00A RES USE CODE 500 1,050 15,170 16,220 -00-00 10 GARDNER TERRACE 0000.00A RES USE CODE 500 1,050 00 1,050 -00-00 10 GARDNER TERRACE 0000.00A RES USE CODE 500 1,050 00 1,050 -00-00 10 GARDNER TERRACE 0000.00A RES USE CODE 500 1,050 15,170 16,220 -00-00 10 GARDNER TERRACE 0000.00A RES USE CODE 500 1,050 00 1,050 -00-00 10 GARDNER TERRACE 0000.00A RES USE CODE 500 1,050 00 1,050 -00-00 10 GARDNER TERRACE 0000.00A RES USE CODE 500 000 0,00A RES USE CODE 500 0000.00A RES USE CODE 500 1,050 00 1,050	AL ESTATE TAXES AND SPECIAL AS S.D. TAXES CHARGED DECEMBEI TAXES 	SESSMENTS 01/20/89	INTEREST RATE PAGE NO 2601	
A/R RED FACTOR 04.0546 OTH RED FACTOR 05.2538 T. OWNER'S NAME MAILING ADDRESS BRUMFIELD, AVRIL L. RT. 4 BOX 424 PROCTORVILLE, OHIO 45669 PARCEL-ID 18-043-0200.000 BRUMFIELD, AVRIL L. RT. 4 BOX 424 PROCTORVILLE, OHIO 45669 PARCEL-ID 18-043-0300.000 BRUMFIELD, AVRIL L. & BIRDIE F RT. 4 BOX 424 PROCTORVILLE, OHIO 45669 PARCEL-ID 18-043-0400.000 BRUMFIELD, AVRIL L. & BIRDIE F RT. 4 BOX 424 PROCTORVILLE, OHIO 45669 PARCEL-ID 18-043-0500.000 TURNER, EDWARD & BARBARA 068 C/O FLEET FUNDING CORP. TAX DEPT P. 0. DRAWER F 20 FLORENCE, SO. CAROL 29051 PARCEL-ID 18-043-0500.000 TURNER, EDWARD & BARBARA 068 C/O FLEET FUNDING CORP. TAX DEPT P. 0. DRAWER F 20 FLORENCE, SO. CAROL 29051 PARCEL-ID 18-043-0700.000 TURNER, EDWARD & BARBARA 068 C/O FLEET FUNDING CORP. TAX DEPT P. 0. DRAWER F 20 FLORENCE, SO. CAROL 29051 PARCEL-ID 18-043-0700.000 TURNER, EDWARD & BARBARA 068 C/O FLEET FUNDING CORP. TAX DEPT P. 0. DRAWER F 20 FLORENCE, SO. CAROL 29051 PARCEL-ID 18-043-0700.000 TURNER, EDWARD & BARBARA 068 C/O FLEET FUNDING CORP. TAX DEPT P. 0. DRAWER F 20 FLORENCE, SO. CAROL 29051 PARCEL-ID 18-043-0800.000 TURNER, EDWARD & BARBARA 068 C/O FLEET FUNDING CORP. TAX DEPT P. 0. DRAWER F 20 FLORENCE, SO. CAROL 29051 PARCEL-ID 18-043-0900.000 TURNER, EDWARD & BARBARA 068 C/O FLEET FUNDING CORP. TAX DEPT P. 0. DRAWER F 20 FLORENCE, SO. CAROL 29051 PARCEL-ID 18-043-0900.000 TURNER, EDWARD & BARBARA 068 C/O FLEET FUNDING CORP. TAX DEPT P. 0. DRAWER F 20 FLORENCE, SO. CAROL 29051 PARCEL-ID 18-043-0900.000 TURNER, EDWARD & BARBARA 068 C/O FLEET FUNDING CORP. TAX DEPT P. 0. DRAWER F 20 FLORENCE, SO. CAROL 29051 PARCEL-ID 18-043-0900.000 TURNER, EDWARD & BARBARA 068 C/O FLEET FUNDING CORP. TAX DEPT P. 0. DRAWER F 20 FLORENCE, SO. CAROL 29051 PARCEL-ID 18-043-0900.000 TURNER, EDWARD & BARBARA 068 C/O FLEET FUNDING CORP. TAX DEPT P. 0. DRAWER F 20 FLORENCE, SO. CAROL 29051 PARCEL-ID 18-043-0900.000	LAWR ENCE COUNTY RE AX DISTRICT 18-RDME TWP-FAIRLAND DESCRIPTION LAND IMPROVEMENTS TOTAL VALUE -00-00 109 GARDNER TERRACE 0000.00A RES USE CODE 500 1,050 00 1,050 -00-00 110 GARDNER TERRACE 0000.00A RES USE CODE 510 1,010 16,330 17,340 HOMESITE VALUE LISTED BELOW 1,010 16,330 17,340 -00-00 111 GARDNER TERRACE 0000.00A RES USE CODE 500 890 00 890 -00-00 112 GARDNER TERRACE 0000.00A RES USE CODE 500 440 00 440 -00-00 113 GARDNER TERRACE 0000.00A RES USE CODE 500 1,050 00 1,050 1,050 15,170 16,220 HOMESITE VALUE LISTED BELOW 1,050 15,170 16,220 -00-00 115 GARDNER TERRACE 0000.00A RES USE CODE 500 1,050 15,170 16,220 -00-00 115 GARDNER TERRACE 0000.00A RES USE CODE 500 1,050 00 1,050 -00-00 10 GARDNER TERRACE 0000.00A RES USE CODE 500 1,050 00 1,050 -00-00 10 GARDNER TERRACE 0000.00A RES USE CODE 500 1,050 00 1,050 -00-00 10 GARDNER TERRACE 0000.00A RES USE CODE 500 1,050 00 1,050 -00-00 10 GARDNER TERRACE 0000.00A RES USE CODE 500 1,050 00 1,050 -00-00 10 GARDNER TERRACE 0000.00A RES USE CODE 500 1,050 00 1,050 -00-00 10 GARDNER TERRACE 0000.00A RES USE CODE 500 1,050 00 1,050 -00-00 10 GARDNER TERRACE 0000.00A RES USE CODE 500 1,050 00 1,050 -00-00 10 GARDNER TERRACE 0000.00A RES USE CODE 500 1,050 00 1,050	AL ESTATE TAXES AND SPECIAL ASS TAXES CHARGED	SESSMENTS 01/20/89	INTEREST RATE PAGE NO 2601	
A/R RED FACTOR 04.0546 OTH RED FACTOR 05.2538 T. OWNER'S NAME MAILING ADDRESS ARUMF IELD, AVRIL L. RT. 4 BOX 424 PROCTORVILLE, OHIO 45669 PARCEL-ID 18-043-0200.000 BRUMF IELD, AVRIL L. RT. 4 BOX 424 PROCTORVILLE, OHIO 45669 PARCEL-ID 18-043-0300.000 BRUMF IELD, AVRIL L. & BIRDIE F RT. 4 BOX 424 PROCTORVILLE, OHIO 45669 PARCEL-ID 18-043-0400.000 BRUMF IELD, AVRIL L. & BIRDIE F RT. 4 BOX 424 PROCTORVILLE, OHIO 45669 PARCEL-ID 18-043-0500.000 TURNER, EDWARD & BARBARA 068 C/O FLEET FUNDING CORP. TAX DEPT P. 0. DRAWER F 20 FLORENCE, SD. CAROL 29051 PARCEL-ID 18-043-0500.000 TURNER, EDWARD & BARBARA 068 C/O FLEET FUNDING CORP. TAX DEPT P. 0. DRAWER F 20 FLORENCE, SD. CAROL 29051 PARCEL-ID 18-043-0700.000 TURNER, EDWARD & BARBARA 068 C/O FLEET FUNDING CORP. TAX DEPT P. 0. DRAWER F 20 FLORENCE, SD. CAROL 29051 PARCEL-ID 18-043-0700.000 TURNER, EDWARD & BARBARA 068 C/O FLEET FUNDING CORP. TAX DEPT P. 0. DRAWER F 20 FLORENCE, SD. CAROL 29051 PARCEL-ID 18-043-0700.000 TURNER, EDWARD & BARBARA 068 C/O FLEET FUNDING CORP. TAX DEPT P. 0. DRAWER F 20 FLORENCE, SD. CAROL 29051 PARCEL-ID 18-043-0800.000 TURNER, EDWARD & BARBARA 068 C/O FLEET FUNDING CORP. TAX DEPT P. 0. DRAWER F 20 FLORENCE, SD. CAROL 29051 PARCEL-ID 18-043-0800.000 TURNER, EDWARD & BARBARA 068 C/O FLEET FUNDING CORP. TAX DEPT P. 0. DRAWER F 20 FLORENCE, SD. CAROL 29051 PARCEL-ID 18-043-0800.000 TURNER, EDWARD & BARBARA 068 C/O FLEET FUNDING CORP. TAX DEPT P. 0. DRAWER F 20 FLORENCE, SD. CAROL 29051 PARCEL-ID 18-043-0800.000 TURNER, EDWARD & BARBARA 068 C/O FLEET FUNDING CORP. TAX DEPT P. 0. DRAWER F 20 FLORENCE, SD. CAROL 29051 PARCEL-ID 18-043-0900.000 TURNER, EDWARD & BARBARA 068 C/O FLEET FUNDING CORP. TAX DEPT P. 0. DRAWER F 20 FLORENCE, SD. CAROL 29051 PARCEL-ID 18-043-0900.000 TURNER, EDWARD & BARBARA 068 C/O FLEET FUNDING CORP. TAX DEPT P. 0. DRAWER F 20 FLORENCE, SD. CAROL 29051 PARCEL-ID 18-043-0900.000 TORNER, EDWARD & BARBARA 068	LAWRENCE COUNTY REACE AX DISTRICT 18-RDME TWP-FAIRLAND DESCRIPTION LAND IMPROVEMENTS TOTAL VALUE -00-00 109 GARDNER TERRACE 0000.00A RES USE CODE 500 1,050 00 1,050 -00-00 110 GARDNER TERRACE 0000.00A RES USE CODE 510 1,010 16,330 17,340 HOMESITE VALUE LISTED BELOW 1,010 16,330 17,340 -00-00 111 GARDNER TERRACE 0000.00A RES USE CODE 500 890 00 890 -00-00 112 GARDNER TERRACE 0000.00A RES USE CODE 500 440 00 440 -00-00 113 GARDNER TERRACE 0000.00A RES USE CODE 500 1,050 00 1,050 -00-00 114 GARDNER TERRACE 0000.00A RES USE CODE 500 1,050 15,170 16,220 HOMESITE VALUE LISTED BELOW 1,050 15,170 16,220 HOMESITE VALUE LISTED BELOW 1,050 15,170 16,220 HOMESITE VALUE LISTED BELOW 1,050 00 1,050 1,050 00 1	AL ESTATE TAXES AND SPECIAL AS TAXES CHARGED	SESSMENTS 01/20/89	INTEREST RATE PAGE NO 2601	
A/R RED FACTOR 04.0546 OTH RED FACTOR 05.2538 T. OWNER'S NAME MAILING ADDRESS RUMFIELD, AVRIL L. RT. 4 BOX 424 PROCTORVILLE, OHIO 45669 PARCEL-ID 18-043-0200.000 BRUMFIELD, AVRIL L. RT. 4 BOX 424 PROCTORVILLE, OHIO 45669 PARCEL-ID 18-043-0300.000 BRUMFIELD, AVRIL L. RT. 4 BOX 424 PROCTORVILLE, OHIO 45669 PARCEL-ID 18-043-0400.000 BRUMFIELD, AVRIL L. & BIRDIE F RT. 4 BOX 424 PROCTORVILLE, OHIO 45669 PARCEL-ID 18-043-0500.000 TURNER, EDWARD & BARBARA 068 C/O FLEET FUNDING CORP. TAX DEPT P. 0. DRAWER F 20 FLORENCE, SO. CAROL 29051 PARCEL-ID 18-043-0600.000 TURNER, EDWARD & BARBARA 068 C/O FLEET FUNDING CORP. TAX DEPT P. 0. DRAWER F 20 FLORENCE, SO. CAROL 29051 PARCEL-ID 18-043-0700.000 TURNER, EDWARD & BARBARA 068 C/O FLEET FUNDING CORP. TAX DEPT P. 0. DRAWER F 20 FLORENCE, SO. CAROL 29051 PARCEL-ID 18-043-0700.000 TURNER, EDWARD & BARBARA 068 C/O FLEET FUNDING CORP. TAX DEPT P. 0. DRAWER F 20 FLORENCE, SO. CAROL 29051 PARCEL-ID 18-043-0700.000 TURNER, EDWARD & BARBARA 068 C/O FLEET FUNDING CORP. TAX DEPT P. 0. DRAWER F 20 FLORENCE, SO. CAROL 29051 PARCEL-ID 18-043-0700.000 TURNER, EDWARD & BARBARA 068 C/O FLEET FUNDING CORP. TAX DEPT P. 0. DRAWER F 20 FLORENCE, SO. CAROL 29051 PARCEL-ID 18-043-0800.000 TURNER, EDWARD & BARBARA 068 C/O FLEET FUNDING CORP. TAX DEPT P. 0. DRAWER F 20 FLORENCE, SO. CAROL 29051 PARCEL-ID 18-043-0800.000 TURNER, EDWARD & BARBARA 068 C/O FLEET FUNDING CORP. TAX DEPT P. 0. DRAWER F 20 FLORENCE, SO. CAROL 29051 PARCEL-ID 18-043-0800.000 TURNER, EDWARD & BARBARA 068 C/O FLEET FUNDING CORP. TAX DEPT P. 0. DRAWER F 20 FLORENCE, SO. CAROL 29051 PARCEL-ID 18-043-0800.000 TURNER, EDWARD & BARBARA 068 C/O FLEET FUNDING CORP. TAX DEPT P. 0. DRAWER F 20 FLORENCE, SO. CAROL 29051 PARCEL-ID 18-043-0900.000 TURNER, EDWARD & BARBARA 068 C/O FLEET FUNDING CORP. TAX DEPT P. 0. DRAWER F 20 FLORENCE, SO. CAROL 29051 PARCEL-ID 18-043-0900.000 TURNER, EDWARD & BARBARA 068 C/O FLEET FUNDING CORP. TAX DEPT	LAWRENCE COUNTY RE AX DISTRICT 18-RDME TWP-FAIRLAND DESCRIPTION LAND IMPROVEMENTS TOTAL VALUE -00-00 109 GARDNER TERRACE 0000.00A RES USE CODE 500 1,050 00 1,050 -00-00 110 GARDNER TERRACE 0000.00A RES USE CODE 510 1,010 16,330 17,340 HOMESITE VALUE LISTED BELOW 1,010 16,330 17,340 -00-00 111 GARDNER TERRACE 0000.00A RES USE CODE 500 890 00 890 -00-00 112 GARDNER TERRACE 0000.00A RES USE CODE 500 440 00 440 -00-00 113 GARDNER TERRACE 0000.00A RES USE CODE 500 1,050 00 1,050 1,050 15,170 16,220 HOMESITE VALUE LISTED BELOW 1,050 15,170 16,220 -00-00 115 GARDNER TERRACE 0000.00A RES USE CODE 500 1,050 00 1,050 -00-00 115 GARDNER TERRACE 0000.00A RES USE CODE 500 1,050 00 1,050 -00-00 100 GARDNER TERRACE 0000.00A RES USE CODE 500 1,050 00 1,050 -00-00 100 GARDNER TERRACE 0000.00A RES USE CODE 500 1,050 00 1,050 -00-00 100 GARDNER TERRACE 0000.00A RES USE CODE 500 1,050 00 1,050 -00-00 100 GARDNER TERRACE 0000.00A RES USE CODE 500 1,050 00 1,050 -00-00 100 GARDNER TERRACE 0000.00A RES USE CODE 500 1,050 00 1,050 -00-00 100 GARDNER TERRACE 0000.00A RES USE CODE 500 1,050 00 1,050 -00-00 100 GARDNER TERRACE 0000.00A RES USE CODE 500 1,050 00 1,050 -00-00 100 GARDNER TERRACE 0000.00A RES USE CODE 500 1,050 00 1,050 -00-00 100 GARDNER TERRACE 0000.00A RES USE CODE 500 1,050 00 1,050 -00-00 100 GARDNER TERRACE 0000.00A RES USE CODE 500 1,050 00 1,050 -00-00 100 GARDNER TERRACE 0000.00A RES USE CODE 500 1,050 00 1,050 -00-00 100 GARDNER TERRACE 0000.00A RES USE CODE 500 1,050 00 1,050 -00-00 100 GARDNER TERRACE 0000.00A RES USE CODE 500 1,050 00 1,050 -00-00 100 GARDNER TERRACE 0000.00A RES USE CODE 500 1,050 00 1,050 -00-00 100 GARDNER TERRACE 0000.00A RES USE CODE 500 1,050 00 1,050 -00-00 100 GARDNER TERRACE 0000.00A RES USE CODE 500 -00-00 100 GARDNER TERRACE 0000.00A RES USE CODE 500 -00-00 100 GARDNER TERRACE 0000.00A RES USE CODE 500 -00-00 100 GARDNER TERRACE	AL ESTATE TAXES AND SPECIAL AS TAXES CHARGED	SESSMENTS 01/20/89	INTEREST RATE PAGE NO 2601	
A/R RED FACTOR 04.0546 OTH RED FACTOR 05.2538 T. OWNER'S NAME MAILING ADDRESS ARUMF IELD, AVRIL L. RT. 4 BOX 424 PROCTORVILLE, OHIO 45669 PARCEL-ID 18-043-0200.000 BRUMF IELD, AVRIL L. RT. 4 BOX 424 PROCTORVILLE, OHIO 45669 PARCEL-ID 18-043-0300.000 BRUMF IELD, AVRIL L. & BIRDIE F RT. 4 BOX 424 PROCTORVILLE, OHIO 45669 PARCEL-ID 18-043-0400.000 BRUMF IELD, AVRIL L. & BIRDIE F RT. 4 BOX 424 PROCTORVILLE, OHIO 45669 PARCEL-ID 18-043-0500.000 TURNER, EDWARD & BARBARA 068 C/O FLEET FUNDING CORP. TAX DEPT P. 0. DRAWER F 20 FLORENCE, SD. CAROL 29051 PARCEL-ID 18-043-0500.000 TURNER, EDWARD & BARBARA 068 C/O FLEET FUNDING CORP. TAX DEPT P. 0. DRAWER F 20 FLORENCE, SD. CAROL 29051 PARCEL-ID 18-043-0700.000 TURNER, EDWARD & BARBARA 068 C/O FLEET FUNDING CORP. TAX DEPT P. 0. DRAWER F 20 FLORENCE, SD. CAROL 29051 PARCEL-ID 18-043-0700.000 TURNER, EDWARD & BARBARA 068 C/O FLEET FUNDING CORP. TAX DEPT P. 0. DRAWER F 20 FLORENCE, SD. CAROL 29051 PARCEL-ID 18-043-0700.000 TURNER, EDWARD & BARBARA 068 C/O FLEET FUNDING CORP. TAX DEPT P. 0. DRAWER F 20 FLORENCE, SD. CAROL 29051 PARCEL-ID 18-043-0800.000 TURNER, EDWARD & BARBARA 068 C/O FLEET FUNDING CORP. TAX DEPT P. 0. DRAWER F 20 FLORENCE, SD. CAROL 29051 PARCEL-ID 18-043-0800.000 TURNER, EDWARD & BARBARA 068 C/O FLEET FUNDING CORP. TAX DEPT P. 0. DRAWER F 20 FLORENCE, SD. CAROL 29051 PARCEL-ID 18-043-0800.000 TURNER, EDWARD & BARBARA 068 C/O FLEET FUNDING CORP. TAX DEPT P. 0. DRAWER F 20 FLORENCE, SD. CAROL 29051 PARCEL-ID 18-043-0800.000 TURNER, EDWARD & BARBARA 068 C/O FLEET FUNDING CORP. TAX DEPT P. 0. DRAWER F 20 FLORENCE, SD. CAROL 29051 PARCEL-ID 18-043-0900.000 TURNER, EDWARD & BARBARA 068 C/O FLEET FUNDING CORP. TAX DEPT P. 0. DRAWER F 20 FLORENCE, SD. CAROL 29051 PARCEL-ID 18-043-0900.000 TURNER, EDWARD & BARBARA 068 C/O FLEET FUNDING CORP. TAX DEPT P. 0. DRAWER F 20 FLORENCE, SD. CAROL 29051 PARCEL-ID 18-043-0900.000 TORNER, EDWARD & BARBARA 068	LAWRENCE COUNTY REACE AX DISTRICT 18-RDME TWP-FAIRLAND DESCRIPTION LAND IMPROVEMENTS TOTAL VALUE -00-00 109 GARDNER TERRACE 0000.00A RES USE CODE 500 1,050 00 1,050 -00-00 110 GARDNER TERRACE 0000.00A RES USE CODE 510 1,010 16,330 17,340 HOMESITE VALUE LISTED BELOW 1,010 16,330 17,340 -00-00 111 GARDNER TERRACE 0000.00A RES USE CODE 500 890 00 890 -00-00 112 GARDNER TERRACE 0000.00A RES USE CODE 500 440 00 440 -00-00 113 GARDNER TERRACE 0000.00A RES USE CODE 500 1,050 00 1,050 -00-00 114 GARDNER TERRACE 0000.00A RES USE CODE 500 1,050 15,170 16,220 HOMESITE VALUE LISTED BELOW 1,050 15,170 16,220 HOMESITE VALUE LISTED BELOW 1,050 15,170 16,220 HOMESITE VALUE LISTED BELOW 1,050 00 1,050 1,050 00 1	AL ESTATE TAXES AND SPECIAL AS TAXES CHARGED	SESSMENTS 01/20/89	INTEREST RATE PAGE NO 2601	

	AX DISTRICT		FAIRLAND S	.0.	SPECIAL ASSE		01/20	/89	PAGE NO	2602	
OWNER'S NAME MAILING ADDRESS	LAND	DESCRIPTION MPROVEMENTS	TOTAL VALUE	TAXES CHARGED	DECEMBER TAXES	PENALTY	JUNE TAXES	PENALTY		C.D.	МЕМО
and a substantion of a substantion of the									DELINGUENT	DATE	Incino
INZ, MEREDITH D. & BETH D.	-00-00 118	GARDNER TER	PACE								
P.O. BOX 678 PROCTORVILLE, DHIO 45669	A00.0000	RES USE C	ODE 500								
ARCEL-ID 18-043-1100.000	1,210	00	1,210								
INZ, MEREDITH & BETH D.	-00-00 119	GARDNER TER	RACE								
ROCTORVILLE, OHIO 45669	0000.00A	RES USE C	ODE 510								
RCEL-ID 18-043-1200.000	1,170 HOMESITE VA	25,670 LUE LISTED B	26,840 ELOW								
INZ, MEREDITH & BETH D.	1,170	25,670	26,840					i la sel	and and		
P. C. BOX 678 PROCTORVILLE, OHIO 45669	0000.00A	GARDNER TER RES USE C	CDE 500							•••••	
RCEL-ID 18-043-1300.000	1,250	00	1,250								
DKIFF, EUGENE & BEATRICE LEE	-00-00 121	CARDNER TER									
T. 4 BOX 418 ROCTORVILLE, OHIO 45669	0000.00A	RES USE C	ODE 510					1000			
RCEL-ID 18-043-1400.000	HOMESITE VA	10,910 LUE LISTED B	ELOW								
	1,170	10,910	12,080								
DKIFF, EUGENE & BEATRICE LEE T. 4 BOX 418	-00-00 122	GARDNER TER RES USE C	RACE			•••••••		••••••	•••••		
RCCTORVILLE, OHIO RCEL-ID 18-043-1500.000	1,170		1,170								
DKIFF, EUGENE & BEATRICE LEE T. 4 BOX 418 ROCTORVILLE, OHIO	-00-00 123 0000.00A	GARDNER TER RES USE C	DDE 500								
RCEL-ID 18-043-1600.000	1,170	00	1,170	1				1			
ANCE, LINDSEY	-00-00 124	GARDNER TER									
RT. 4 BOX 420 PROCTORVILLE, OHIO 45669-0000	0000.00A	RES USE C									
RCEL-ID 18-043-1700.000	1,170	00	1,170								
ANCE, LINDSEY	-00-00 125	GARDNER TER	RACE			••••••					
T. 4 BOX 420 PROCTORVILLE, OHIO 45669-0000	0000.00A	RES USE C						1			
RCEL-ID 18-043-1800.000		00 LUE LISTED B									
	A00.0000	GARDNER TER RES USE C			an los a cardo				Contraction of the		
PROCTORVILLE, OHIO 45669-0000 RCEL-ID 18-044-0100.000		00	1,170					-			
WIS, RONALD K. & MARY RENE 340 3RD. AVE.	-00-00 127 0000.00A				-						
CHESAPEAKE, OHIO 45619											
								1000			
				•							
											+
TAX RAT		CENEDAL	TAX LIST AN				OPEDTY		TAX YEAR		
A/R RED FACTOR 04.0546			COUNTY REAL	ESTATE TAXES AND			01/20	INT	EREST RATE PAGE NO	-	
OWNER'S NAME		DESCRIPTION		TAXES CHARGED	DECEMBER	PENALTY	JUNE	PENALTY	TOTAL	C.D. DATE	мемо
MAILING ADDRESS	LAND	APROVEMENTS T	OTAL VALUE	TAXES CHANGED	TAXES	FENALTT	TAXES	FENAL	DELINQUENT	DATE	Inclusion of the second s
ARCEL-ID 18-044-0200.000	1,170	00	1,170								
	A00.0000	GARDNER TER RES USE C	DDE 500								
CHESAPEAKE, OHIO 25530-000 ARCEL-ID 18-044-0300.000	0 1,290	00	1,290								
EWIS, RONALD K. & MARY RENE	-00-00 120		RACE			••••••	•••••	•••••	•••••		
EWINA RUNALD K. & MARY RENE	-00-00 129	RES USE C	NAGE						and the second se	1 1 1	

	0000.00A RES USE CODE	510		1 1 1 1 1 1 1 1 1 1 1 1 1 1 1 1 1 1 1	
PROCTORVILLE, OHIO 45669-0000	1,050 9,470 10,	520			
	HOMESITE VALUE LISTED BELOW 1,050 9,470 10,	520			
AKE, LARRY LEE & PATRICIA ANN RT. 4 BOX 423	-00-00 131 GARDNER TERRACE 0000.00A RES USE CODE				
PROCTORVILLE, OHIO PARCEL-ID 18-044-0600.000	1,050 00 1,	050			
LAKE, LARRY LEE & PATRICIA ANN	-00-00 132 GARDNER TERRACE		•••••	•••••	•••••
RT. 4 BOX 423	0000.00A RES USE CODE 1,050 00 1,				
				•••••	
ROYCE, ROBERT L. & DONNA S. RT. 4 BOX 425	0000.00A RES USE CODE	500			
ANGLE IN THE AND	1,050 00 1,0				
PT 4 BOX 425	0000.00A RES USE CODE				
	HOMESITE VALUE LISTED BELOW 1.050 14.330 15.1	380			
RT. 4 BOX 425	0000.00A RES USE CODE				
PROCTORVILLE, OHIO 45669-0000 PARCEL-ID 18-044-1000.000	1,370 00 11	and the second se			
ROYCE, ROBERT & DONNA RT. 4 BOX 425	-00-00 136 GARDNER TERRACE 0000.00A RES USE CODE				
PROCIORVILLE, OHIO 45669-0000 PARCEL-ID 18-044-1100.000	970 00				
HARBER, ROBERT J. & CHARLOTTE	-00-00 137 GARDNER TERRACE 0000.00A RES USE CODE				
RT. 4 BCX 426					

C

•

OWNER'S NAME MAILING ADDRESS	DESCRIPTION LAND IMPROVEMENTS TOTAL VALUE	TAXES CHARGED	DECEMBER TAXES PENALTY	01/20/89	PAGE NO 2604	
			TAXES	TAXES PENALTY	TOTAL C.D. DELINQUENT DATE	MEMO
PROCTORVILLE, OHIO 45669-000 ARCEL-ID 18-044-1200.000	0 930 11,570 12,500 HOMESITE VALUE LISTED BELOW					
	930 11,570 12,500					
	-00-00 138 GARDNER TERRACE 0000.00A RES USE CODE 500		••••••	••••••	••••••	
RT. 4 BOX 426 PROCTORVILLE, OHIO 45669-000						
ARCEL-ID 18-044-1300.000						
MITH, HARRY CURTIS & MARY RT. 4 BOX 427	-00-00 139 GARDNER TERRACE PT W1/2		•••••••	••••••	•••••••	
PROCTORVILLE, OHIO 45669 ARCEL-ID 18-044-1400.000	0000.00A RES USE CODE 500		A STATES INCOME			
	440 00 440					
ARBER, ROBERT J. & CHARLOTTE	-00-00 139 GARDNER TERRACE		••••••			
RT. 4 BOX 426	PT E1/2 0000.00A RES USE CODE 500					
PROCTORVILLE, OHIO 45669-000 ARCEL-ID 18-044-1500.000	0 440 00 440					
				1		
T. 4 BOX 427	-00-00 140 GARDNER TERRACE 0000.00A RES USE CODE 510					
PROCTORVILLE, OHIO 45669 ARCEL-ID 18-044-1600.000	970 12,770 13,740					
	HOMESITE VALUE LISTED BELOW 970 12,770 13,740		The second			
MITH, HARRY CURTIS & MARY	-00-00 141 GARDNER TERRACE	••••••	••••••	••••••	•••••	
ROCTORVILLE, OHIO 45669	0000.00A RES USE CODE 500					
ARCEL-ID 18-044-1700.000	1,010 00 1,010					
JE, BOBBY G. & SAVILLA J.	-00-00 142 GARDNER TERRACE	•••••••••••••••••••••••••••••••••••••••	••••••	••••••	••••••	
RT. 4 BOX 458 PROCTORVILLE, OHIO 45669	0000.00A RES USE CODE 510					
ARCEL-ID 18-044-1800.000	1,050 18,190 19,240 HOMESITE VALUE LISTED BELOW 1,050 18,190 19,240					
JE, BOBBY G. & SAVILLA J.	1,050 18,190 19,240					
RT. 4, BOX 428 PROCTORVILLE, OHIO 45669	0000.00A RES USE CODE 500					
ARCEL-ID 18-045-0100.000	1,050 00 1,050					
JE, BCBBY G. & SAVILLA	-00-00 144 GARDNER TERRACE		••••••	•••••		
T. 4, BOX 428 ROCTORVILLE, OHIO 45669	0000.00A RES USE CODE 500					
RCEL-ID 18-045-0200.000	1,050 00 1,050					
E, BOBBY G. AND SAVILLA	-00-00 145- GARDNER TERRACE		••••••	•••••		
T. 4, BOX 428 ROCTORVILLE, OHIO 45669	0000.00A RES USE CODE 500					
RCEL-ID 18-045-0201.000	1,050 00 1,050					
	•••••••••••••••••••••••••••••••••••••••		••••••	•••••		
						0.
TAX RAT	GENERAL TAX LIST AN	ND DUPLICA OF REAL A		OPERTY	TAX YEAR 1988	
A/R RED FACTOR 04.0546		AL ESTATE TAXES AND SP			EREST RATE PAGE NO 2605	
OWNER'S NAME	DESCRIPTION	TAXES CHARGED	DECEMBER TAXES PENALTY	JUNE TAXES PENALTY	TOTAL C.D. DELINQUENT DATE	МЕМО
MAILING ADDRESS	LAND IMPROVEMENTS TOTAL VALUE	Sector States and the second sector second	TAKES	TAKES	DELINGUENT	
EE, ROBERT A. AND LAVERNE LEE		CONTRACTOR OF C		1000		
RT. 4 BOX 395 PROCTORVILLE, OHIO 45669-000						
ARCEL-ID 18-045-0300.000	1,490 00 1,490					
IRST FEDERAL SAVINGS & LOAN A						
415 CENTER ST.	00 00 00					
IRONTON, OHIO 45638						

00-00 147 GARDNER TERACE 100070.00 00       00       00       00         00-00 RESUBE COE SID PACEL-1D 18-045-040.000       00       00       00         000-00 RESUBE COE SID PACEL-1D 18-045-040.000       00       00       00         000-00 RESUBE COE SID PACEL-1D 18-045-040.000       147 GARDNER TERACE 0000-000 RESUBE COE SID PACEL-1D 18-045-040.000       1675 FEBAL FEBAL RESUBE COE SID PACEL-1D 18-045-0400.000       1675 FEBAL FEBAL RESUBE COE SID PACEL-1D 18-045-0500.000         01-05-08 TERNSF FROM 18-045-0500.000       FERST FEDERAL SAVINGS & L         00-00 AR RESUBE COE SID PARCEL-1D 18-045-0500.000       00         00-00 AR RESUBE COE SID PARCEL-1D 18-045-0500.000       00         000-000 AR RESUBE COE SID PARCEL-1D 18-045-0500.000       FIRST FEDERAL SAVINGS & L         000-000 FIRST FEDERAL SAVINGS & L       000         000-000 FIRST FEDERAL SAVINGS & L       00         000-000 FIRST FEDERAL SAVINGS & L       00         000-000 FIRST FEDERAL SAVINGS & L       00         000 OD O					
OACCELTD 18-049-0400.000       00       00       00       00       00         OB-06-088 TRNSF T0       18-045-0400.000       FIRST FEDERAL SAVINGS & L       00       00       00         DRINS, RUSSELL & AUDREY R       -00-00 147 GARDMEN TERRACE       000-000       FIRST FEDERAL SAVINGS & L       00       00         DRINS, RUSSELL & AUDREY R       -00-00 147 GARDMEN TERRACE       000-000       FIRST FEDERAL SAVINGS & L       00       00         D7-05-08 TRNSF FROM 18-045-0400.000       FIRST FEDERAL SAVINGS & L       00       00       00       00         D7-05-08 TRNSF G. & DIANNE       UNION ROAE SUB SEMER       RES USE CODE 500       00       00       00         PETRIE, JAMES G. & DIANNE       UNION ROAE SUB SEMER       RES USE CODE 500       00       00       00       00         00-000 U       00 00       00 <td>-00-00 147 GARDNER TERRACE</td> <td></td> <td></td> <td></td> <td></td>	-00-00 147 GARDNER TERRACE				
AACCEL-1D 18-045-0400.000       00       00       00       00         06-06-88 TRNSF T0       18-045-0400.000       FIRST FEDERAL SAVINGS & L       18000.000       FIRST FEDERAL SAVINGS & L         DXINS, RUSSELL & AUDREY R       00-000.000       FIRST FEDERAL SAVINGS & L       18000.000       FIRST FEDERAL SAVINGS & L         DXINS, RUSSELL & AUDREY R       000-000       1,050       14,560       15,610         17-05-08 TRNSF FROM 18-045-0400.000       FIRST FEDERAL SAVINGS & L       18000.000       FIRST FEDERAL SAVINGS & L         VETRIE, JARES G. & DIANNE       UNION ROME SUB SEVER       RES USE CODE 500       00       00         VETRIE, JARES G. & DIANNE       UNION ROME SUB SEVER       RES USE CODE 500       00       00         PERTIE, JARES G. & DIANNE       -00-00 148 GARONEN TERRACE       000       00       00         000       00       00       00       00       00       00         06-06-88 TRNSF TO       18-045-0500.000       FIRST FEDERAL SAVINGS & L       -00-00 148 GARONEN TERRACE       000.000       FIRST FEDERAL SAVINGS & L         07-05-08 TRNSF TO       18-045-0500.000       FIRST FEDERAL SAVINGS & L       -00-00 148 GARONEN TERRACE       000.000       00       00       00       00       00       00       00       00	0000-00A RES USE CODE 5	10			
ARCEL-10 18-045-0400.000       00       00       00       00       00         6-06-88 TRNSF T0       18-045-0400.000       FIRST FEDERAL SAVINGS & L       00       00       00         0xins, RUSSELL & AUDREY R       00-001047 GARDNER TERRACE       0001040 RES USE CODE 510       000       00         PROCTERVILLE, OHIO 45609       1,050       14,560       15,610       000       00         7-05-88 TRNSF FROM 18-045-0400.000       FIRST FEDERAL SAVINGS & L       00       00       00         eTRIE, JAMES G. & DIANNE       UNION ROME SUB SEVER       RES USE CODE 500       00       00         rectel-10 18-045-0400.000       FIRST FEDERAL SAVINGS & L       00       00       00         eTRIE, JAMES G. & DIANN       -00-00 148 GARDNER TERRACE       00       00       00         rectel-10 18-045-0500.000       00       00       00       00       00       00         eco-88 TRNSF T0 18-045-0500.000       FIRST FEDERAL SAVINGS & L       -00-00 148 GARDNER TERRACE       0000       00	0000.004 1120 002 0002				
6-06-88 TRNSF T0       18-045-0440.000       FIRST FEDERAL SAVINGS & L         DKINS, RUSSELL & AUDREY R       -00-00 147 GARDNER TERRACE       0000.00A       RES USE CODE 510         ROUTE 4 BOX 392       0000.00A       RES USE CODE 510         ARCEL-10 18-045-0440.000       FIRST FEDERAL SAVINGS & L         FTRIE, JAMES G. & DIANNE       UNION ROME SUB SEVER         TROMTON, OHIO       45639         ARCEL-10 18-045-0440.0200       FIRST FEDERAL SAVINGS & L         DOUDON, OA       RES USE CODE 500         ARCEL-10 18-045-0440.222       00         000       00         000       00         000       00         000       00         0000-00A       RES USE CODE 500         ARCEL-10 18-045-050.000       00         000       00         0000-00A       RES USE CODE 500         000					
OKINS, RUSSELL & AUDREY R ROUTE 4 BOX 392         -00-00 147 GARDNER TERRACE DOC000,00A         -00-00 147 GARDNER TERRACE DOC00,00A         -00-00 147 GARDNER TERACE BIN RES USE CODE 510           7-05-88 TRNSF FROM 18-045-040.000         11,050         14,560         15,610           7-05-88 TRNSF FROM 18-045-040.000         FIRST FEDERAL SAVINGS & L         -00-00           ETRIE, JAMES G, & DIANNE TRONTON, OFIO         45638 ARCEL-10 18-045-040.0222         00         00           00         00         00         00         00         00           6-00-88 TRNSF TO         18-045-0500.000         FIRST FEDERAL SAVINGS & L         -00-00 148 GARDNER TERRACE 0000.00A         00           00         00         00         00         00         00         00           6-00-88 TRNSF TO         18-045-0500.000         FIRST FEDERAL SAVINGS & L         -00-00 148 GARDNER TERRACE 0000.00A         00         00           000.000         00         00         00         00         00         00           6-05-88 TRNSF TO         18-045-0500.000         FIRST FEDERAL SAVINGS & L         -00-00 148 GARDNER TERRACE 0000.00A         -00-00 148 GARDN	00 00	00			
OXINS, RUSSELL & AUDREY R DOKITAS, RUSSELL & AUDREY R ROUTE 4 BOX 392         -00-00 147 GARDNER TERRACE DOCUOQUOA RES USE CODE 510           1,050         14,560         15,610           7-05-88 TRNSF FROM 18-045-0400.000         FIRST FEDERAL SAVINGS & L           ETRIE, JAMES G. & DIANNE TRONTON, OFIO         45638 ARCEL-10 18-045-04C0.222         UNION ROME SUB SEKER RES USE CODE 500 00           00         00         00         00           00-00 JA8 GRONER TERRACE 0000.000         00         00           00-00 JA8 GRONER TERRACE 0000.000         00         00           00-00 JA8 GRONER TERRACE 0000.000         00         00           00-00 JA8 RES USE CODE 500         00         00           6-06-88 TRNSF TO 18-045-0500.000         FIRST FEDERAL SAVINGS & L         00           000.000 ARES USE CODE 500         00         00           000.000 AR RES USE CODE 500         00         00           000.000 ARES USE CODE 500         00         00           000.000 RES USE CODE 500         00         00           000.000 RES USE CODE 500         00         00           000.000 RES USE CODE 500         1,050         0           1000.000 RES USE CODE 500         1,050         0           1001CIN.CHUS OFLID 18-045-0500.0000         FIRST FEDERAL SAVINGS C L </td <td>-000 FIRST FEDERAL SAVINGS /</td> <td>4.1</td> <td></td> <td></td> <td></td>	-000 FIRST FEDERAL SAVINGS /	4.1			
DKINS, RUSSELL & AUDREY R.       -00-00 147 GARDIERT TERACE         PROCTERVILLE, OHIO       45649         RES USE CODE       1,050 14,560 15,410         7-05-88 TRNSF FROM 18-045-0400.000       FIRST FEDERAL SAVINOS & L         ETRIE, JAMES G. & DIANNE       UNION ROME SUB SEMER         RACEL-10 18-045-0400,000       FIRST FEDERAL SAVINOS & L         ETRIE, JAMES G. & DIANNE       UNION ROME SUB SEMER         RACEL-10 18-045-0400,000       FIRST FEDERAL SAVINOS & L         O0       00       00         MARCEL-10 18-045-0500,000       -00-00 148 GARDNER TERACE         0000,00A RES USE CODE 500       00         ARCEL-10 18-045-0500,000       00         0000,00A RES USE CODE 500         ARCEL-10 18-045-0500,000       00         0000,00A RES USE CODE 500         ARCEL-11 18-045-0500,000       00         0000,00A RES USE CODE 500         ARCEL-10 18-045-0500,000       FIRST FEDERAL SAVINGS 6 L         0000,00A RES USE CODE 500         YACEL-10 18-045-0500,000       FIRST FEDERAL SAVINGS 6 L         0000,00A RES USE CODE 500         YACEL-10 18-045-0500,000       FIRST FEDERAL SAVINGS 6 L         YACEL-10 18-045-0500,000       FIRST FEDERAL SAVINGS 6 L         YAT       GUNE ASAVINGS 6 LOAN A       -00-00 148 GARDN	.000 1.1.01 1.202.1.12 0.1.12				
DKINS, RUSSELL & AUDREY R.       -00-00 147 GARDINE TERACE         DPROCTEQVILLE, 0HI0 45669       1,050 14,560 15,610         7-05-88 TRNSF FROM 18-045-0400.000       FIRST FEDERAL SAVINGS 6 L         ETRIE, JAMES G. & DIANNE       UNION ROME SUB SEWER         RECEL-10 18-045-0400.000       FIRST FEDERAL SAVINGS 6 L         ETRIE, JAMES G. & DIANNE       UNION ROME SUB SEWER         RECH-10 18-045-0400.000       FIRST FEDERAL SAVINGS 6 L         ETRIE, JAMES G. & DIANN       -00-00 149 GARDNER TERACE         00       00       00         000.000       00       00         6-06-88 TRNSF TO 18-045-0500.000       FIRST FEDERAL SAVINGS 6 L         OKINS, RUSSELL & AUDREY R.       -00-00 148 GARDNER TERACE         0000.000       00       00         6-06-88 TRNSF TO 18-045-0500.000       FIRST FEDERAL SAVINGS 6 L         DKINS, RUSSELL & AUDREY R.       -00-00 148 GARDNER TERACE         0000.000       00       00         0000.000       RES USE CODE 500         ARCEL-10 18-045-0500.000       FIRST FEDERAL SAVINGS 6 L         1183T FEDERAL SAVINGS 6 LOAN A       -00-00 148 GARDNER TERACE         0000.000       FIRST FEDERAL SAVINGS 6 L         1183T FEDERAL SAVINGS 6 LOAN A       -00-00 148 GARDNER TERACE         0000.000					
DKINS, RUSSELL & AUDREY R.       -00-00 147 GARDIER TERACE         PROCTECRVILLE, OHIO 45669       1,050 14,560 15,610         7-05-88 TRNSF FROM 18-045-0400.000       FIRST FEDERAL SAVINGS 6 L         ETRIE, JAMES G. & DIANNE       UNION ROME SUB SEWER         RECEL-10 18-045-0400.000       FIRST FEDERAL SAVINGS 6 L         ETRIE, JAMES G. & DIANNE       UNION ROME SUB SEWER         RECUE-10 18-045-0400.022       00         00       00         00       00         000.00A RES USE CODE 500         ARCEL-10 18-045-0500.000       -00-00 148 GARDNER TERACE         0000.00A RES USE CODE 500         ARCEL-10 18-045-0500.000       00         0000.00A RES USE CODE 500         ARCEL-10 18-045-0500.000       00         0000.00A RES USE CODE 500         ARCEL-10 18-045-0500.000       00         0000.00A RES USE CODE 500         ARCEL-10 18-045-0500.000       1,050         1,050       0       1,050         1,050       0       1,050         1,050       0       1,050         1,050       0       1,050         1,050       0       1,050         1,050       0       1,050         1,050       0       1,050					
ROUTE 4 BOX 392       0000.00A       RES USE CODE 500         ARCEL-1D 18-045-0400.000       1,050       14,560       15,610         7-05-88 TRNSF FRUM 18-045-0400.000       FIRST FEDERAL SAVINGS 6 L       1         ETRIE, JAMES 6. 6 DIANNE       UNION ROME SUB SENER RES USE CODE 500       00       00         FIRET, JAMES 6. 6 DIANNE       UNION ROME SUB SENER RES USE CODE 500       00       00         FIRET, JAMES 6. 6 DIANN       -00-00 148 GARDNER TERRACE       0000.000       00         0000.000       FIRST FEDERAL SAVINGS 6 L       0000.000       00         6-00-88 TRNSF TO       18-045-0500.000       FIRST FEDERAL SAVINGS 6 L       0000.000         0000.000       FIRST FEDERAL SAVINGS 6 L       0000.000       00       00         0000.000       FIRST FEDERAL SAVINGS 6 L       0000.000       FIRST FEDERAL SAVINGS 6 L       0000.000         0000.000       FIRST FEDERAL SAVINGS 6 L       0000.000       FIRST FEDERAL SAVINGS 6 L       0000.000         0000.000       RES USE CODE 500       000       00       00       00         000.000       FIRST FEDERAL SAVINGS 6 L       0000.000       FIRST FEDERAL SAVINGS 6 L       0000.000         000.000       FIRST FEDERAL SAVINGS 6 L       00       00       00       00	00-00 147 CARONER TERRACE				
ROUTE 4 BOX 392       0000.00A       RES USE CUDE 510         PROCTCRVILLE, OHIO 45649       1.050       14,560       15,610         7-05-88 TRNSF FROM 18-045-0400.000       FIRST FEDERAL SAVINGS 6 L       1         ETRIE, JAMES 6. & DIANNE       UNION ROME SUB SEKER RES USE CODE 500       00       00         POD-001 148 GARDNER TERRACE       0000.000       FIRST FEDERAL SAVINGS 6 L       1         ETRIE, JAMES 6. & DIANN       -00-00 148 GARDNER TERRACE       0000.000       00         0000.000       00       00       00       00         ARCEL-1D 18-045-0500.000       00       00       00       00         0000.000       FIRST FEDERAL SAVINGS 6 L       0000.000       00       00         0000.000       FIRST FEDERAL SAVINGS 6 L       0000.000       00       00         0000.000       FIRST FEDERAL SAVINGS 6 L       0000.000       FIRST FEDERAL SAVINGS 6 L       0000.000         0000.000       FIRST FEDERAL SAVINGS 6 L       0000.000       FIRST FEDERAL SAVINGS 6 L       0000.000         0000.000       FIRST FEDERAL SAVINGS 6 L       0000.000       FIRST FEDERAL SAVINGS 6 L       0000.000         1001CH, CHIO       0000.000       FIRST FEDERAL SAVINGS 6 L       0000.000       FIRST FEDERAL SAVINGS 6 L       0000.000	-00-00 141 GARDIER 1005 5				
PROCTORVILLE, OHIO 45649 ARCEL-ID 18-045-0400,000 1,050 14,560 15,610 1,050 14,560 15,610 1,050 14,560 15,610 1,050 14,560 15,610 1,050 14,560 15,610 1,050 14,560 15,610 1,05		10			
17-05-88 TRNSF FROM 18-045-0400.000       FIRST FEDERAL SAVINGS & L         VETRIE, JAMES G. & DIANNE IRONTON, OHIO       45538 RES USE CODE 500         00       00         00       00         00       00         00       00         00       00         00       00         00       00         00       00         00       00         00       00         00       00         000       00         000       00         000       00         000       00         000       00         000       00         000       00         000       00         000       00         000       00         000       00         0000       RES USE CODE 500         000       FIRST FEDERAL SAVINGS & L         0000       FIRST FEDERAL SAVINGS & L         0000       ISS         PROCTURVILLE, OHIO 45669       1,050         1000-000       FIRST FEDERAL SAVINGS & L         0000-000       FIRST FEDERAL SAVINGS & LONA         -000-00148 GARDNER TERACE					
17-05-88 TRNSF FROM 18-045-0400.000       FIRST FEDERAL SAVINGS & L         VETRIE, JAMES G. & DIANNE IRONTON, OHIO       45538 RES USE CODE 500         00       00         00       00         00       00         00       00         00       00         00       00         00       00         00       00         00       00         00       00         00       00         000       00         000       00         000       00         000       00         000       00         000       00         000       00         000       00         000       00         000       00         000       00         0000       RES USE CODE 500         000       FIRST FEDERAL SAVINGS & L         0000       FIRST FEDERAL SAVINGS & L         0000       ISS         PROCTURVILLE, OHIO 45669       1,050         1000-000       FIRST FEDERAL SAVINGS & L         0000-000       FIRST FEDERAL SAVINGS & LONA         -000-00148 GARDNER TERACE	14 540 15.6				
17-05-88 TRNSF FROM 18-045-0400.000       FIRST FEDERAL SAVINGS & L         18       18-045-0400.222         10       00         00       00         00       00         00       00         00       00         00       00         00       00         00       00         00       00         00       00         00       00         00       00         00       00         00       00         00       00         00       00         000       00         000       00         000       00         000       00         000       00         0000.00       RES USE CODE 500         000       00         0000.00       FIRST FEDERAL SAVINGS C         0000.000       FIRST FEDERAL SAVINGS C	1,050 14,560 15,67	10			
17-05-88 TRNSF FROM 18-045-0400.000       FIRST FEDERAL SAVINGS & L         18       18-045-0400.222         10       00         00       00         00       00         00       00         00       00         00       00         00       00         00       00         00       00         00       00         00       00         00       00         00       00         00       00         00       00         00       00         000       00         000       00         000       00         000       00         000       00         0000.00       RES USE CODE 500         000       00         0000.00       FIRST FEDERAL SAVINGS C         0000.000       FIRST FEDERAL SAVINGS C					
ETRIE, JAMES G. & DIANNE IRONTON, OHIO         VMION ROME SUB SEVER RES USE CODE         SOO           IRONTON, OHIO         45638 ARCEL-ID         -00-00         148 GARDNER TERRACE 0000.000         -00-00           IRONTON, OHIO         -00-00         148 GARDNER TERRACE 0000.000         -00-00         148 GARDNER TERRACE 0000.000         -00-00           IRONTON, OHIO         -00-00         148 GARDNER TERRACE 0000.000         -00-00         00         00           IRONTON, OHIO         -00-00         148 GARDNER TERRACE 0000.000         -00-00         00         00           IGO-06-88 TRNSF TO         18-045-0500.000         FIRST FEDERAL SAVINGS & L         -00-00         148 GARDNER TERRACE 0000.00A         -00-00         -00-00         -00-00         -00-00	AND EIRST EEDERAL SAVINGS	1 3			
ETRIE, JARES G. & DIANNE IRRNTON, POID       45638         ARCEL-ID       18-045-04 C0.222         00       00         00       00         00       00         00       00         00       00         00       00         00       00         00       00         00       00         00       00         00       00         00       00         00       00         00       00         00       00         00       00         00       00         00       00         000       00         000       00         000       00         000       00         000       00         000       00         000       00         0000       00         0000       00         180X1NS, RUSSELL & AUDREY R.       -00-00 148 GARDNER TERRACE         0000.00A       RES USE CODE 500         10001,1LE, OHIO 45669       1,050         11051       1,050       00       1,050	.000 FIRST FEDERAL SATINGS				
ETRIE, JAMES G. & DIANNE       OUND NOR SUS EXER         IRONTON, DHIO       45638         ARCEL-ID 18-045-0460.2222       00         00       00         00       00         00       00         00       00         00       00         00       00         00       00         00       00         00       00         00       00         00       00         00       00         00       00         00       00         00       00         00       00         00       00         000       00         000       00         000       00         000       00         000       00         000       00         000       00         0000.000       FIRST FEDERAL SAVINGS & L         0000.000       Instr         PRCTURYLLE, OHLO 45669       0000.000         1,050       00       1,050         07-05-88       TRNSF FROM 18-045-0500.000       FIRST FEDERAL SAVINGS & L         0000.000A					
ETRIE, JAMES G. & DIANNE       OUND NOR SUS EXER         IRONTON, DHIO       45638         ARCEL-ID 18-045-0460.2222       00         00       00         00       00         00       00         00       00         00       00         00       00         00       00         00       00         00       00         00       00         00       00         00       00         00       00         00       00         00       00         00       00         00       00         000       00         000       00         000       00         000       00         000       00         000       00         000       00         0000.000       FIRST FEDERAL SAVINGS & L         0000.000       Instr         PRCTURYLLE, OHLO 45669       0000.000         1,050       00       1,050         07-05-88       TRNSF FROM 18-045-0500.000       FIRST FEDERAL SAVINGS & L         0000.000A					
ETRIE, JAMES G. & DIANNE       OUND NOR SUS EXER         IRONTON, DHIO       45638         ARCEL-ID 18-045-0460.2222       00         00       00         00       00         00       00         00       00         00       00         00       00         00       00         00       00         00       00         00       00         00       00         00       00         00       00         00       00         00       00         00       00         00       00         000       00         000       00         000       00         000       00         000       00         000       00         000       00         0000.000       FIRST FEDERAL SAVINGS & L         0000.000       Instr         PRCTURYLLE, OHLO 45669       0000.000         1,050       00       1,050         07-05-88       TRNSF FROM 18-045-0500.000       FIRST FEDERAL SAVINGS & L         0000.000A	DONE CUD CEWER	AND DECEMBER OF STREET, STREET			
IRCNTON, OHD       45638       RES USE CODE 500         00       00       00         PETRIE, JAMES G. & DIANN       -00-00 148 GARDNER TERRACE         1RONTON, OHD       -00-00 148 GARDNER TERRACE         000.00A       RES USE CODE 500         00       00         00-00       00         00-00       00         00-00       00         00-00       00         00-00       00         00-00       00         00-00       00         00-00       00         00-00       00         00-00       00         00-00       00         00-00       00         00-00       00         0000.000       FIRST FEDERAL SAVINGS 6 L         -00-00 148 GARDNER TERRACE       0000.000         0000.000       1,050         01-05-88 TRNSF FROM 18-045-0500.000       FIRST FEDERAL SAVINGS 6 L         FIRST FEDERAL SAVINGS 6 LOAN A       -00-00 148 GARDNER TERRACE         0000.00A       RES USE CODE 500         007-05-88 TRNSF FROM 18-045-0500.000       FIRST FEDERAL SAVINGS 6 L         FIRST FEDERAL SAVINGS 6 LOAN A       -00-00 148 GARDNER TERRACE         0000.00A	INTUN KUME SUB SEWER				
AARCELL-ID 18-045-04C0.222       00       00       00       00       00         VETRIE, JAMES G. & DIANN IRONTON, OHID ARCEL-ID 18-045-0500.000       -00-00 148 GARDNER TERRACE 0000.000       -00-00 148 GARDNER TERRACE 0000.000       00       00       00         06-06-88 TRNSF T0       18-045-050       0.000       0       00       00       00         07-05-88 TRNSF FROM 18-045-0500.000       FIRST FEDERAL SAVINGS & L       -00-00 148 GARDNER TERRACE 0000.000       -00-00 148 GARDNER TER	RES USE CODE 5	00			
00       00       00       00       00         000       00       00       00       00       00         0000.00A       RES USE CODE 500       00       00       00       00         0000.00A       RES USE CODE 500       00       00       00       00       00         0000.000       FIRST FEDERAL SAVINGS & L       0000.000       FIRST FEDERAL SAVINGS & L       0000.000       00       00         0000.000       00       00       00       00       00       00       00         0000.000       FIRST FEDERAL SAVINGS & L       -00-00 148 GARDNER TERRACE       0000.00A       RES USE CODE 500       00					
00       00       00       00       00         PETRIE, JAMES G. & DIANN       -00-00 148 GARDNER TERRACE       0000.00A       RES USE CODE 500         PARCEL-ID 18-045-0500.000       00       00       00       00         006-06-88 TRNSF T0       18-045-0500.000       FIRST FEDERAL SAVINGS & L       Image: Code 500         ADKINS, RUSSELL & AUDREY R.       -00-00 148 GARDNER TERRACE       0000.00A       RES USE CODE 500         PROUTE 4 BOX 392       -00-00 148 GARDNER TERRACE       0000.00A       RES USE CODE 500         PARCEL-ID 18-045-0500.000       1,050       00       1,050         007-05-88 TRNSF FROM 18-045-05C0.000       FIRST FEDERAL SAVINGS & L       Image: Code 500         FIRST FEDERAL SAVINGS & LOAN A       -00-00 148 GARDNER TERRACE       0000.00A         0000.00A       RES USE CODE 500       Image: Code 500       Image: Code 500         007-05-88 TRNSF FROM 18-045-05C0.000       FIRST FEDERAL SAVINGS & L       Image: Code 500         F1RST FEDERAL SAVINGS & LOAN A       -00-00 148 GARDNER TERRACE       Image: Code 500         0000.00A       RES USE CODE 500       Image: Code 500       Image: Code 500         SSN.       Is CENTER STREET       Image: Code 500       Image: Code 500         115 CENTER STREET       18-045-0500.000       Image:	00				
PETRIE, JAMES G. 6 DIANN       -00-00 148 GARDNER TERRACE         IRONTON, OHID       0000.00A         RECEL-ID 18-045-0500.000       00         00-06-06-88 TRNSF T0       18-045-0500.000         00-00-0148 GARDNER TERRACE       000.00A         00-00-00       148 GARDNER TERRACE         000-00-00       1.050         00-00-00       1.050         00-00-00       1.050         00-00-00       1.050         00-00-00       1.050         00-00-00       1.050         00-00-00       1.050         00-00-00       1.050         00-00-00       1.050         00-00-00       1.050         00-00-00       1.050         00-00-00       1.050         00-00-00       1.050         00-00-00       1.050         00-00-00       1.050         00-00-00       1.050         00-00-00       1.050         00-00-00       1.050         00-00-00       00 </td <td>00 00</td> <td>00</td> <td></td> <td></td> <td></td>	00 00	00			
-00-00 148 GARDNER TERRACE 0000-000 RES USE CODE 500         00       00       00         00       00       00         00       00       00         00       00       00         00       00       00         00       00       00         00       00       00         00       00       00         00       00       00         00       00       00         00       00       00         00       00       00         00       00       00         00       00       00         00       00       00         00       00       00         000       00       00         000       00       00         000       00       00         000       00       1,050         000       00       00       00         000       00       00       00         000       00       00       00         000       00       00       00         000       00       00       00         S				and the second se	
-00-00 148 GARDNER TERRACE 0000-000 RES USE CODE 500         00       00       00         00       00       00         00       00       00         00       00       00         00       00       00         00       00       00         00       00       00         00       00       00         00       00       00         00       00       00         00       00       00         00       00       00         00       00       00         00       00       00         00       00       00         00       00       00         000       00       00         000       00       00         000       00       00         000       00       1,050         000       00       00       00         000       00       00       00         000       00       00       00         000       00       00       00         000       00       00       00         S					
-00-00 148 GARDNER TERRACE 0000-000 RES USE CODE 500         00       00       00         00       00       00         00       00       00         00       00       00         00       00       00         00       00       00         00       00       00         00       00       00         00       00       00         00       00       00         00       00       00         00       00       00         00       00       00         00       00       00         00       00       00         00       00       00         000       00       00         000       00       00         000       00       00         000       00       1,050         000       00       00       00         000       00       00       00         000       00       00       00         000       00       00       00         000       00       00       00         S					
DARCEL-ID 18-045-0500.000       00       00       00       00       00         D6-06-88 TRNSF T0       18-045-0500.000       FIRST FEDERAL SAVINGS & L       Image: Content of the second se	-00-00 148 GARDNER TERRALE				
DARCEL-ID 18-045-0500.000       00       00       00       00       00         D6-06-88 TRNSF T0       18-045-0500.000       FIRST FEDERAL SAVINGS & L       Image: Content of the second se	ADDO DOA RES USE CODE 5	00			
DARCEL-ID 18-045-0500.000       00       00       00       00       00         D6-06-88 TRNSF T0       18-045-0500.000       FIRST FEDERAL SAVINGS & L       -       -         ADKINS, RUSSELL & AUDREY R. ROUTE 4 B0X 392       -00-00 148 GARDNER TERRACE 0000.00A       -       -       -         PARCEL-ID 18-045-0500.000       1,050       0       1,050       0       1,050         D7-05-88 TRNSF FROM 18-045-0500.000       FIRST FEDERAL SAVINGS & L       -       -         FIRST FEDERAL SAVINGS & LOAN A       -00-00 148 GARDNER TERRACE 0000.00A       -       -         000-00A       RES USE CODE 500       -       -       -         18-045-0500.000       FIRST FEDERAL SAVINGS & L       -       -         000-00A       RES USE CODE 500       -       -       -         00-00-001 48 GARDNER TERRACE 0000.00A       -       -       -       -         18-045-0500.000       000.00A       RES USE CODE 500       -       -       -         18-045-0500.000       00       00       00       00       -       -         06-06-88 TRNSF FROM 18-045-0500.000       PETRIE, JAMES G. & DIANN 07-05-88 TRNSF T0       18-045-0500.000       ADKINS, RUSSELL & AUDREY       -	0000.00A NLO 001 001				
006-06-88 TRNSF T0       18-045-050       0.000       FIRST FEDERAL SAVINGS & L         ADKINS, RUSSELL & AUDREY R. ROUTE 4 BOX 392 PROCTORVILLE, OHID 45669       -00-00 148 GARDNER TERRACE 0000.00A       -00-00 148 GARDNER TERRACE 0000.00A       -00-00 148 GARDNER TERRACE 0000.00A         07-05-88 TRNSF FROM 18-045-050       0.000       FIRST FEDERAL SAVINGS & L         FIRST FEDERAL SAVINGS & LOAN A PARCEL-ID 18-045-0500.000       -00-00 148 GARDNER TERRACE 0000.00A       -00-00 148 GARDNER TERRACE 0000.00A         SSN. 415 CENTER STREET IRONTON, CHID PARCEL-ID 18-045-0500.000       00       00         06-06-88 TRNSF FROM 18-045-0500.000       PETRIE, JAMES G. & DIANN ADKINS, RUSSELL & AUDREY       0					
06-06-88 TRNSF T0       18-045-0500.000       FIRST FEDERAL SAVINGS & L         ADKINS, RUSSELL & AUDREY R.       -00-00       148 GARDNER TERRACE         ROUTE 4 80X 392       -00-00       148 GARDNER TERRACE         PROCTOR VILLE, OHIO       45669         PARCEL-ID       18-045-0500.000         1.050       00         0000.000       00         00 </td <td>00 00</td> <td>00</td> <td></td> <td></td> <td></td>	00 00	00			
ADKINS, RUSSELL & AUDREY R. ROUTE 4 B0X 392 PROCTOR VILLE, OHID 45669 PARCEL-ID 18-045-0500.000       -00-00 148 GARDNER TERRACE 0000.00A RES USE CODE 500         07-05-88 TRNSF FROM 18-045-0500.000       1,050         07-05-88 TRNSF FROM 18-045-0500.000       FIRST FEDERAL SAVINGS & L         FIRST FEDERAL SAVINGS & LOAN A SSN. 415 CENTER STREET IRONTON, OHID 45503       -00-00 148 GARDNER TERRACE 0000.00A RES USE CODE 500         00       00       00         00       00       00         00       00       00         00       00       00         00       00       00         00       00       00         00       00       00         00       00       00         00       00       00         00       00       00         00       00       00         00       00       00         00       00       00         00       00       00         00       00       00         00       00       00         00       00       00         00       00       00         00       00       00         07-05-88 TRNSF FO       18-045-0500.000 <td>CLOCT FEDERAL SAVINGS</td> <td>1 3</td> <td></td> <td></td> <td></td>	CLOCT FEDERAL SAVINGS	1 3			
ADKINS, RUSSELL & AUDREY R.       -00-00 148 GARDNER TERRACE 0000.00A       -00-00 00       -00-00       -00-00       -00-00       -00-00       -00-00       -00-00       -00-00       -00-00       -00-00       -00-00	.000 FIRST FEDERAL SATURD				
ADKINS, RUSSELL & AUDREY R.       -00-00 140 GRES USE CODE 500         ROUTE 4 BOX 392       0000.00A         PROCTORVILLE, OHIO 45669       1,050         PARCEL-ID 18-045-0500.000       1,050         07-05-88 TRNSF FROM 18-045-0500.000       FIRST FEDERAL SAVINGS & L					
ADKINS, RUSSELL & AUDREY R.       -00-00 140 GRES USE CODE 500         ROUTE 4 BOX 392       0000.00A         PRCCTORVILLE, OHIO 45669       1,050         PARCEL-ID 18-045-0500.000       1,050         07-05-88 TRNSF FROM 18-045-0500.000       FIRST FEDERAL SAVINGS & L					
ADKINS, RUSSELL & AUDREY R.       -00-00 140 GRES USE CODE 500         ROUTE 4 BOX 392       0000.00A         PROCTORVILLE, OHIO 45669       1,050         PARCEL-ID 18-045-0500.000       1,050         07-05-88 TRNSF FROM 18-045-0500.000       FIRST FEDERAL SAVINGS & L	TERRACE				
R00TE 4 80X 392       0000.00A       NEO OLE COLL         PROCTOR VILLE, OHIO 45669       1,050       00       1,050         PARCEL-ID 18-045-0500.000       1,050       00       1,050         07-05-88 TRNSF FROM 18-045-0500.000       FIRST FEDERAL SAVINGS & L       -00-00 148 GARDNER TERRACE         0000.00A       RES USE CODE 500       -00-00 148 GARDNER TERRACE       -00-00 148 GARDNER TERRACE         0000.00A       RES USE CODE 500       -00       -00-00 148 GARDNER TERRACE         0000.00A       RES USE CODE 500       -00       -00         415 CENTER STREET       000 00       00       -00         1RONTON, CH10       45638       00       00       00         06-06-88 TRNSF FROM 18-045-0500.000       PETRIE, JAMES G. & DIANN       -00-00 ADKINS, RUSSELL & AUDREY       -00-00 ADKINS, RUSSELL & AUDREY	-00-00 148 GARDNER TERRACE				
ROUTE 4 80X 392       0000.00A       REG ONE ONE         PROCIOR VILLE, OHIO       45669       1,050       00       1,050         PARCEL-ID       18-045-0500.000       1,050       00       1,050         07-05-88       TRNSF FROM 18-045-0500.000       FIRST FEDERAL SAVINGS & L	ADDA RES USE CODE 5	00		11	
PROCTOR VILLE, OHIO       45669       1,050       00       1,050         PARCEL-ID       18-045-0500.000       FIRST FEDERAL SAVINGS & L       Image: Comparison of the comparison o	0000.004 120 001				
PARCEL- ID 18-045-0500.000 1,050 00 00 00 07-05-88 TRNSF FROM 18-045-0500.000 FIRST FEDERAL SAVINGS & L FIRST FEDERAL SAVINGS & LOAN A -00-00 148 GARDNER TERRACE 0000.00A RES USE CODE 500 415 CENTER STREET IRONTON, OHIO 45638 PARCEL- ID 18-045-0500.000 PETRIE, JAMES G. & DIANN 07-05-88 TRNSF FROM 18-045-0500.000 PETRIE, JAMES G. & DIANN 07-05-88 TRNSF TO 18-045-0500.000 ADKINS, RUSSELL & AUDREY					
07-05-88 TRNSF FROM 18-045-0500.000 FIRST FEDERAL SAVINGS & L FIRST FEDERAL SAVINGS & LOAN A -00-00 148 GARDNER TERRACE 0000.00A RES USE CODE 500 415 CENTER STREET IRONTON, OHIO 45638 00 00 00 00 06-06-88 TRNSF FROM 18-045-0500.000 PETRIE, JAMES G. & DIANN 07-05-88 TRNSF TO 18-045-0500.000 ADKINS, RUSSELL & AUDREY	1.050 00 1.0	50			
07-05-88 TRNSF FROM 18-045-0500.000 FIRST FEDERAL SAVINGS & L FIRST FEDERAL SAVINGS & LOAN A -00-00 148 GARDNER TERRACE 0000.00A RES USE CODE 500 415 CENTER STREET IRONTON, OHIO 45638 00 00 00 00 06-06-88 TRNSF FROM 18-045-0500.000 PETRIE, JAMES G. & DIANN 07-05-88 TRNSF TO 18-045-0500.000 ADKINS, RUSSELL & AUDREY	IJore				
FIRST FEDERAL SAVINGS & LOAN A       -00-00 148 GARDNER TERRACE 0000.00A       -00-00 148 GARDNER TERRACE 0000.00A       -00-00 148 GARDNER TERRACE 0000.00A         SSN.       0000.00A       RES USE CODE 500       -00-00         415 CENTER STREET       000       00       00         IRONTON, CH10       45638       00       00       00         PARCEL-ID 18-045-0500.000       00       PETRIE, JAMES G. & DIANN 07-05-88 TRNSF FROM 18-045-0500.000       ADKINS, RUSSELL & AUDREY	THE FORDER SAVINGS	C 1			
FIRST FEDERAL SAVINGS & LOAN A -00-00 148 GARDNER TERRACE 0000.00A RES USE CODE 500 415 CENTER STREET IRONTON, OHIO 45638 PARCEL-ID 18-045-0500.000 06-06-88 TRNSF FROM 18-045-0500.000 PETRIE, JAMES G. & DIANN 07-05-88 TRNSF TO 18-045-0500.000 ADKINS, RUSSELL & AUDREY	.000 FIRST FEDERAL SAVINGS				
FIRST FEDERAL SAVINGS & LUAN A -00-00 140 OMBRETERS CODE 500 SSN. 0000.00A RESUSE CODE 500 415 CENTER STREET IRONTON, CHIO 45638 00 00 00 PARCEL-ID 18-045-0500.000 06-06-88 TRNSF FROM 18-045-0500.000 PETRIE, JAMES G. & DIANN 07-05-88 TRNSF TO 18-045-0500.000 ADKINS, RUSSELL & AUDREY					
FIRST FEDERAL SAVINGS & LUAN A -500-00 140 GARGE DE 500 SSN. 0000.00A RES USE CODE 500 415 CENTER STREET IRONTON, CHIO 45638 00 00 00 PARCEL-ID 18-045-0500.000 06-06-88 TRNSF FROM 18-045-0500.000 PETRIE, JAMES G. & DIANN 07-05-88 TRNSF TO 18-045-0500.000 ADKINS, RUSSELL & AUDREY					
FIRST FEDERAL SAVINGS & LUAN A -00-00 140 OMBRUE CODE 500 SSN. 0000.00A RESUSE CODE 500 415 CENTER STREET IRONTON, OHIO 45638 00 00 00 PARCEL-ID 18-045-0500.000 06-06-88 TRNSF FROM 18-045-0500.000 PETRIE, JAMES G. & DIANN 07-05-88 TRNSF TO 18-045-0500.000 ADKINS, RUSSELL & AUDREY					
SSN.     0000.00A     KED OUT COL       415 CENTER STREET     00     00     00       IRONTON, OHIO     45638     00     00     00       pARCEL-ID     18-045-0500.000     PETRIE, JAMES G. & DIANN       006-06-88     TRNSF FROM 18-045-0500.000     PETRIE, JAMES G. & DIANN       007-05-88     TRNSF TO     18-045-0500.000     ADKINS, RUSSELL & AUDREY					
SSN.     0000.00A     Ktd 000.00A       415 CENTER STREET     00     00       IRONTON, OHIO     45638     00     00       PARCEL-ID 18-045-0500.000     00     00       06-06-88 TRNSF FROM 18-045-0500.000     PETRIE, JAMES G. & DIANN       07-05-88 TRNSF TO     18-045-0500.000	RES USE CODE 5	00			
415 CENTER STREET       00       00       00         IRONTON, OFIO       45638       00       00       00         PARCEL-ID 18-045-0500.000       00       00       00       00         06-06-88 TRNSF FROM 18-045-050       0.000       PETRIE, JAMES G. & DIANN       00       00         07-05-88 TRNSF TO       18-045-050       0.000       ADKINS, RUSSELL & AUDREY       00       00	0000.00A RLS 000 000				
IRONTON, OHIO 45638 00 00 00 00 00 00 00 00 00 00 00 00 00					
PARCEL-ID 18-045-0500.000 06-06-88 TRNSF FROM 18-045-0500.000 PETRIE, JAMES G. & DIANN 07-05-88 TRNSF TO 18-045-0500.000 ADKINS, RUSSELL & AUDREY	00 00	00			
PARCEL-ID 18-045-0500.000 06-06-88 TRNSF FROM 18-045-0500.000 PETRIE, JAMES G. & DIANN 07-05-88 TRNSF TO 18-045-0500.000 ADKINS, RUSSELL & AUDREY	00				
06-06-88 TRNSF FROM 18-045-0500.000 PETRIE, JAMES G. & DIANN 07-05-88 TRNSF TO 18-045-0500.000 ADKINS, RUSSELL & AUDREY					
07-05-88 TRNSF TO 18-045-0500.000 ADKING ADDE					
07-05-88 TRNSF TO 18-045-0500.000 ADKING ADDE	DETRIE. JAMES G. & DIA	NN			
07-05-88 TRNSF TO 18-045-0500.000 ABKING NOOL	.000 PEIKILI SHICKELL & AUDR	EV			
	ADKINS, RUSSELL & AUDI				
		00         00         00         00           -00-00         147 GARDNER TERRACE         0000.00A         RES USE CODE         51           1,050         14,560         15,61         50         51           1,050         14,560         15,61         50         50           000         00         FIRST FEDERAL SAVINGS         60           000         00         FIRST FEDERAL SAVINGS         60           000         00         00         00         60           -00-00         148 GARDNER TERRACE         50         50           000         00         00         60           000         00         00         60           000         00         00         60           000         00         00         60           000         00         1,050         1,050           000         00         1,050         1,050           000         00         1,050         1,050           000         00         1,050         1,050           0000.00A         RES         USE CODE         50           0000.00A         RES         USE CODE         50      <	00 00 00 0.000 FIRST FEDERAL SAVINGS & L -00-00 147 GARDNER TERRACE 0000.00A RES USE CODE 510 1,050 14,560 15,610 0.000 FIRST FEDERAL SAVINGS & L INION ROME SUB SEWER RES USE CODE 500 00 00 00 -00-00 148 GARDNER TERRACE 0000.00A RES USE CODE 500 00 00 00 00 00 00 00 00 00 00 00 00 1,050 00 1,050 1,050 00 1,050 0.000 FIRST FEDERAL SAVINGS & L -00-00 148 GARDNER TERRACE 0000.00A RES USE CODE 500 1,050 00 1,050 0.000 FIRST FEDERAL SAVINGS & L -00-00 148 GARDNER TERRACE 0000.00A RES USE CODE 500 1,050 00 1,050 0.000 FIRST FEDERAL SAVINGS & L -00-00 148 GARDNER TERRACE 0000.00A RES USE CODE 500 00 00 00 00 00 00	00       00       00       00         -00-00       147 GARDNER TERRACE       0000.00A       RES USE CODE 510         1,050       14,560       15,610         0.000       FIRST FEDERAL SAVINGS & L       0000.000         NION ROME SUB SEWER       RES USE CODE 500       00         0000.000       FIRST FEDERAL SAVINGS & L       0000.000         -00-00       149 GARDNER TERRACE       0000.000         0000.000       FIRST FEDERAL SAVINGS & L       0000.000         -00-00       149 GARDNER TERRACE       0000.000         0000.000       FIRST FEDERAL SAVINGS & L       0000.000         -00-00       149 GARDNER TERRACE       0000.000         0000.000       FIRST FEDERAL SAVINGS & L       0000.000         -00-00       148 GARDNER TERRACE       0000.000         0000.000       FIRST FEDERAL SAVINGS & L       0000.000         -00-00       148 GARDNER TERRACE       0000.000         0000.000       FIRST FEDERAL SAVINGS & L       0000.000         0000.000       RES USE CODE 500       000         0000.000       RES USE CODE 500       000         0000.000       00       00         0000       000       00         0000 <td>00       <td< td=""></td<></td>	00       00 <td< td=""></td<>

TAX RATE 37.10	
A/R RED FACTOR	04.0546
OTH RED FACTOR	05.2538

0

LAWRENCE TAX DISTRICT B-ROME TWP-FAIRLAND S-D-GENERAL TAX LIST AND DUPLICATE OF REAL AND PUBLIC UTILITY PROPERTY 18-ROME TWP-FAIRLAND S-D-

. TAX YEAR 1988 INTEREST RATE

6

AYMAN, DAVID E. & LORETTA	-00-00 149 GARDNER TERRA	CE	TAXES	PENALTY	JUNE TAXES PENAL	TY TOTAL DELINQUENT	C.D. DATE	МЕМО
RT. 4 BCX 394 PROCTORVILLE, OHIO ARCEL-ID 18-045-0600.000	0000.00A RES USE COD 1,050 13,760	E 510						
	HOMESITE VALUE LISTED BEL 1,050 13,760	OW 14,810						
RT. 4 BOX 394 PROCTORVILLE, OHIO 45669	-00-00 150 GARDNER TERRA 0000.00A RES USE COD	CE		•••••••••••••••••••••••••••••••••••••••	•••••	•••	•••••	
ARCEL-ID 18-045-0700.000		1,050						
063 RT. 4 BOX 395	-00-00 151 GARDNER TERRA 0000.00A RES USE COD	CE		•••••••••••••••••••••••••••••••••••••••			•••••	
PROCTORVILLE, OHIO 45669-000 ARCEL-ID 18-045-0800.000	HOMESITE VALUE LISTED BEL 1,050 17,860	18.910						
063	-00-00 152 GARDNER TERRA 0000.00A RES USE COD	CE	••••••	••••••••	•••••	•••	• • • • • • •	
RT. 4 BOX 395 PROCTORVILLE, OHIO 45669-000 ARCEL-ID 18-045-0900.000		1,050						
EE, ROBERT A & LA VERNE RT 4 BOX 249 PROCTORVILLE, OHIO 45669	UNION ROME SEWER ASSESSMEN RES USE COD	IT	•••••••	•••••••	•••••		•••••	
ARCEL-ID 18-045-0900.222	00 00	00						
ORGAN, FREDERICK & SARA RT. 4 BOX 456 PROCTORVILLE, OHIO 45669	-00-00 153 GARDNER TERRA 0000.00A RES USE COD	CE	••••••	•••••••				
ARCEL-ID 18-045-1000.000	1,050 9,580 HOMESITE VALUE LISTED BEL 1,050 9,580					Subsection of the section of the sec		
ORGAN, FREDERICK & SARA RT. 4 BOX 456	-00-00 154 GARDNER TERRA 0000.00A RES USE COD	CE	••••••	•••••••			• • • • • •	•
PROCTORVILLE, OHIO 45669 ARCEL-ID 18-045-1100.000	1,050 00	1,050						
PITZER, ROBERT & TERRELL RT. 4 BOX 457	-00-00 155 GARDNER TERRA 0000.00A RES USE COD	CE	••••••	•••••••••••••••••••••••••••••••••••••••	•••••		•••••	•
PROCTORVILLE, OHIO 45669 ARCEL-ID 18-045-1200.000	1,050 00	1,050						
PITZER, ROBERT & TERRILL RT 2 BOX 93 ROCTORVILLE, OHIO 45669	UNION ROME SUB SEWER ASSES T RES USE COD	SUCCESSION OF THE SECOND		•••••••	•••••	•••	• • • • • •	•
ARCEL-ID 18-045-1200.222	00 00	00						
PITZER, ROBERT & TERRELL	-00-00 156 GARDNER TERRA 0000.00A RES USE COD		•••••		•••••	••••	•••••	-
ROCTORVILLE, OHIO 45669 ARCEL-ID 18-045-1300.000		17,480						Contractory.
		and the second se						
TAX RAT AX RED FACTOR 04.0546 OTH RED FACTOR 05.2538	LAWRENCE CO	AX LIST AND DUPLICA DUNTY REAL ESTATE TA JURLAND S.D.				TAX YEAR INTEREST RATE PAGE NO		
A/R RED FACTOR 04.0546	LAWRENCE CO TAX DISTRICT 18-ROME TWP-FA DESCRIPTION	UNTY REAL ESTATE TA	AXES AND SPECIAL AS	BESSMENTS		INTEREST RATE PAGE NO		мемо
A/R RED FACTOR 04.0546 OTH RED FACTOR 05.2538	LAWRENCE CO TAX DISTRICT 18-ROME TWP-FA DESCRIPTION LAND IMPROVEMENTS TOTA HOMESITE VALUE LISTED BEL	DUNTY REAL ESTATE TA	AXES AND SPECIAL AS	BESSMENTS	01/20/89	INTEREST RATE PAGE NO	2607 C.D.	мемо
A/R RED FACTOR 04.0546 OTH RED FACTOR 05.2538 OWNER'S NAME MAILING ADDRESS	LAWRENCE CO TAX DISTRICT 18-ROME TWP-FA DESCRIPTION LAND IMPROVEMENTS TOT HOMESITE VALUE LISTED BEL 1,050 16,430 -00-00 157 GARDNER TERRA	DUNTY REAL ESTATE TA AIRLAND S.D. TAXES CI AL VALUE 17,480	AXES AND SPECIAL AS	BESSMENTS	01/20/89	INTEREST RATE PAGE NO	2607 C.D. DATE	мемо
A/R RED FACTOR 04.0546 OTH RED FACTOR 05.2538	LAWRENCE CO TAX DISTRICT 18-ROME TWP-FA DESCRIPTION LAND IMPROVEMENTS TOT HOMESITE VALUE LISTED BEL 1,050 16,430 -00-00 157 GARDNER TERRA	OUNTY REAL ESTATE TA ALVALUE TAXES CI AL VALUE TAXES CI OW 17,480 ACE DE 500	AXES AND SPECIAL AS	BESSMENTS	01/20/89	INTEREST RATE PAGE NO	2607 C.D. DATE	мемо
A/R RED FACTOR 04.0546 OTH RED FACTOR 05.2538 OWNER'S NAME MAILING ADDRESS PPITZER, ROBERT & TERRELL RT. 4 BOX 457 PROCTORVILLE, OHIO 45669 ARCEL-ID 18-045-1400.000	LAWRENCE TAX DISTRICT 18-ROME TWP-FA DESCRIPTION LAND IMPROVEMENTS TOTA HOMESITE VALUE LISTED BEL 1,050 16,430 -00-00 157 GARDNER TERRA 0000.00A RES USE COD 1,050 00	DUNTY REAL ESTATE TA ALVALUE TAXES CI AL VALUE TAXES CI OW 17,480 ACE 0E 500 1,050 ACE	AXES AND SPECIAL AS	BESSMENTS	01/20/89	INTEREST RATE PAGE NO	2607 C.D. DATE	мемо
A/R RED FACTOR 04.0546 OTH RED FACTOR 05.2538 OWNER'S NAME MAILING ADDRESS BPITZER, ROBERT & TERRELL RT. 4 BOX 457 PROCTORVILLE, OHIO 45669 ARCEL-ID 18-045-1400.000 BOSTER, AMOS ETAL 013 RT. 2 BOX 156 PROCTORVILLE, OHIO 45669-000 Y	LAWRENCE TAX DISTRICT 18-ROME TWP-FA DESCRIPTION LAND IMPROVEMENTS TOTA HOMESITE VALUE LISTED BEL 1,050 16,430 -00-00 157 GARDNER TERRA 0000.00A RES USE COD 1,050 00 -00-00 158 GARDNER TERRA 0000.00A RES USE COD	DUNTY REAL ESTATE TA ALVALUE TAXES CI AL VALUE TAXES CI OW 17,480 ACE 0E 500 1,050 ACE	AXES AND SPECIAL AS	BESSMENTS	01/20/89	INTEREST RATE PAGE NO	2607 C.D. DATE	мемо
A/R RED FACTOR 04.0546 OTH RED FACTOR 05.2538 OWNER'S NAME MAILING ADDRESS PITZER, ROBERT & TERRELL RT. 4 BOX 457 PROCTORVILLE, OHIO 45669 ARCEL-ID 18-045-1400.000 BOSTER, AMOS ETAL 013 RT. 2 BOX 156 PROCTORVILLE, OHIO 45669-000	LAWRENCE CO TAX DISTRICT 18-ROME TWP-FA DESCRIPTION LAND IMPROVEMENTS TOTA HOMESITE VALUE LISTED BEL 1,050 16,430 -00-00 157 GARDNER TERRA 0000.00A RES USE COD 1,050 00 -00-00 158 GARDNER TERRA 0000.00A RES USE COD 00 00 00	ALVALUE ALV	AXES AND SPECIAL AS	BESSMENTS	01/20/89	INTEREST RATE PAGE NO	2607 C.D. DATE	MEMO
A/R RED FACTOR 04.0546 OTH RED FACTOR 05.2538 OWNER'S NAME MAILING ADDRESS PPITZER, ROBERT & TERRELL RT. 4 BOX 457 PROCTORVILLE, OHIO 45669 ARCEL-ID 18-045-1400.000 COSTER, AMOS ETAL 013 RT. 2 BOX 156 PROCTORVILLE, OHIO 45669-000 Y PARCEL-ID 18-045-1500.000 O4-06-88 TRNSF TO 18-045-150 EOSTER, AMOS	LAWRENCE TAX DISTRICT 18-ROME TWP-FA DESCRIPTION LAND IMPROVEMENTS TOTA HOMESITE VALUE LISTED BEL 1,050 16,430 -00-00 157 GARDNER TERRA 0000.00A RES USE COD 1,050 00 -00-00 158 GARDNER TERRA 0000.00A RES USE COD 00 00 00 00 00 00	ALVALUE ALV	AXES AND SPECIAL AS	BESSMENTS	01/20/89	INTEREST RATE PAGE NO	2607 C.D. DATE	MEMO
A/R RED FACTOR 04.0546 OTH RED FACTOR 05.2538 OWNER'S NAME MAILING ADDRESS PPITZER, ROBERT & TERRELL RT. 4 BOX 457 PROCTORVILLE, OHIO 45669 PROCTORVILLE, OHIO 45669 OARCEL-ID 18-045-1400.000 BOSTER, AMOS ETAL 013 RT. 2 BOX 156 PROCTORVILLE, OHIO 45669-000 Y PARCEL-ID 18-045-1500.000 D4-06-88 TRNSF TO 18-045-150 BOSTER, AMOS RT. 2 BOX 156 PROCTORVILLE, OHIO 45669-000 Y	LAWRENCE CO TAX DISTRICT 18-ROME TWP-FA DESCRIPTION LAND IMPROVEMENTS TOTA HOMESITE VALUE LISTED BEL 1,050 16,430 -00-00 157 GARDNER TERRA 0000.00A RES USE COD 1,050 00 -00-00 158 GARDNER TERRA 0000.00A RES USE COD 00 00 00	ALVALUE ALV	AXES AND SPECIAL AS	BESSMENTS	01/20/89	INTEREST RATE PAGE NO	2607 C.D. DATE	MEMO
A/R RED FACTOR 04.0546 OTH RED FACTOR 05.2538 OWNER'S NAME MAILING ADDRESS PROTORVILLE, ROBERT & TERRELL RT. 4 BOX 457 PROCTORVILLE, OHIO 45669 ARCEL-ID 18-045-1400.000 PROCTORVILLE, OHIO 45669-000 Y PARCEL-ID 18-045-1500.000 D4-06-88 TRNSF TO 18-045-150 E0STER, AMOS RT. 2 BOX 156	LAWRENCE TAX DISTRICT 18-ROME TWP-FA DESCRIPTION LAND IMPROVEMENTS TOTA HOMES ITE VALUE LISTED BEL 1,050 16,430 -00-00 157 GARDNER TERRA 0000.00A RES USE COD 1,050 00 -00-00 158 GARDNER TERRA 0000.00A RES USE COD 00 00 00	OUNTY REAL ESTATE T/ AIRLAND S.D.           AL VALUE         TAXES C           .0W         17,480           .0E         500           1,050	AXES AND SPECIAL AS	BESSMENTS	01/20/89	INTEREST RATE PAGE NO	2607 C.D. DATE	MEMO
A/R RED FACTOR 04.0546 OTH RED FACTOR 05.2538 OWNER'S NAME MAILING ADDRESS PPITZER, ROBERT 6 TERRELL RT. 4 BOX 457 PROCTORVILLE, OHIO 45669 ARCEL-ID 18-045-1400.000 PROCTORVILLE, OHIO 45669-000 Y PARCEL-ID 18-045-1500.000 04-06-88 TRNSF TO 18-045-150 PROCTORVILLE, OHIO 45669-000 Y PARCEL-ID 18-045-1500.000 04-06-88 TRNSF TO 18-045-150 OARCEL-ID 18-045-1500.000 04-06-88 TRNSF FROM 18-045-151 04-06-88 TRNSF TO 18-045-150	LAWRENCE TAX DISTRICT 18-ROME TWP-FA DESCRIPTION LAND IMPROVEMENTS TOTA HOMESITE VALUE LISTED BEL 1,050 16,430 -00-00 157 GARDNER TERRA 0000.00A RES USE COD 1,050 00 -00-00 158 GARDNER TERRA 0000.00A RES USE COD 00 00 00 -00-00 158 GARDNER TERRA 0000.00A RES USE COD 00 00 00 00 0	OUNTY REAL ESTATE T/ AIRLAND S.D.           AL VALUE         TAXES C           .0W         17,480           17,480	AXES AND SPECIAL AS	BESSMENTS	01/20/89	INTEREST RATE PAGE NO	2607 C.D. DATE	
A/R RED FACTOR 04.0546 OTH RED FACTOR 05.2538 OWNER'S NAME MAILING ADDRESS PPITZER, ROBERT & TERRELL RT. 4 BOX 457 PROCTORVILLE, OHIO 45669 PROCTORVILLE, OHIO 45669 PROCTORVILLE, OHIO 45669-000 Y PARCEL-ID 18-045-1500.000 PARCEL-ID 18-045-1500.000 PA	LAWRENCE TAX DISTRICT 18-ROME TWP-FA DESCRIPTION LAND IMPROVEMENTS TOTA HOMES ITE VALUE LISTED BEL 1,050 16,430 -00-00 157 GARDNER TERRA 0000.00A RES USE COD 1,050 00 -00-00 158 GARDNER TERRA 0000.00A RES USE COD 00 00 00 -00-00 158 GARDNER TERRA 0000.00A RES USE COD 00 00 00 00	OUNTY REAL ESTATE T/ AIRLAND S.D.           AL VALUE         TAXES CI           .0W         17,480           .0E         500           1,050	AXES AND SPECIAL AS	BESSMENTS	01/20/89	INTEREST RATE PAGE NO	2607 C.D. DATE	MEMO
A/R RED FACTOR 04.0546 OTH RED FACTOR 05.2538 OWNER'S NAME MAILING ADDRESS PIITZER, ROBERT 6 TERRELL RT. 4 BOX 457 PROCTORVILLE, OHIO 45669 ARCEL-ID 18-045-1400.000 ROSTER, AMOS ETAL 013 RT. 2 BOX 156 PROCTORVILLE, OHIO 45669-000 Y PARCEL-ID 18-045-1500.000 04-06-88 TRNSF TO 18-045-150 PROCTORVILLE, OHIC 45669-000 Y PARCEL-ID 18-045-1500.000 04-06-88 TRNSF FROM 18-045-150 04-06-88 TRNSF FROM 18-045-150 04-06-88 TRNSF TO 18-045-150 05 05 05 05 05 05 05 05 05 05 05 05 0	LAWRENCE TAX DISTRICT 18-ROME TWP-FA DESCRIPTION LAND IMPROVEMENTS TOTA HOMESITE VALUE LISTED BEL 1,050 16,430 -00-00 157 GARDNER TERRA 0000.00A RES USE COD 1,050 00 -00-00 158 GARDNER TERRA 0000.00A RES USE COD 00 00 00	OUNTY REAL ESTATE T/ AIRLAND S.D.           AL VALUE         TAXES CI           .0W         17,480           .0E         500           1,050	AXES AND SPECIAL AS	BESSMENTS	01/20/89	INTEREST RATE PAGE NO	2607 DATE	
A/R RED FACTOR 04.0546 OTH RED FACTOR 05.2538 OWNER'S NAME MAILING ADDRESS PPITZER, ROBERT & TERRELL RT. 4 BOX 457 PROCTORVILLE, OHIO 45669 ARCEL-ID 18-045-1400.000 OSTER, AMOS ETAL 013 RT. 2 BOX 156 PROCTORVILLE, OHIO 45669-000 Y OARCEL-ID 18-045-1500.000 04-06-88 TRNSF TO 18-045-150 OSTER, AMOS RT. 2 BOX 156 PROCTORVILLE, OHIC 45669-000 Y OARCEL-ID 18-045-1500.000 04-06-88 TRNSF FROM 18-045-150 OCTORVILLE, OHIC 45669-000 Y OARCEL-ID 18-045-1500.000 O4-06-88 TRNSF TO 18-045-150 OCTORVILLE, OHIC 45669 Y OARCEL-ID 18-045-1500.000 O4-06-88 TRNSF FROM 18-045-150 OCTORVILLE, OHIC 45669 Y	LAWRENCE TAX DISTRICT 18-ROME TWP-FA DESCRIPTION LAND IMPROVEMENTS TOTA HOMESITE VALUE LISTED BEL 1,050 16,430 -00-00 157 GARDNER TERRA 0000.00A RES USE COD 1,050 00 -00-00 158 GARDNER TERRA 0000.00A RES USE COD 00 00 00 -00-00 158 GARDNER TERRA 0000.00A RES USE COD 00 00 00 00 0	OUNTY REAL ESTATE T/ AIRLAND S.D.           AL VALUE         TAXES C           .0W         17,480           17,480	AXES AND SPECIAL AS	BESSMENTS	01/20/89	INTEREST RATE PAGE NO	2607 DATE	
A/R RED FACTOR 04.0546 OTH RED FACTOR 05.2538 OWNER'S NAME MAILING ADDRESS PRITZER, ROBERT & TERRELL RT. 4 BOX 457 PROCTORVILLE, OHIO 45669 ARCEL-ID 18-045-1400.000 OSTER, AMOS ETAL 013 RT. 2 BOX 156 PROCTORVILLE, OHIO 45669-000 Y PARCEL-ID 18-045-1500.000 04-06-88 TRNSF TO 18-045-150 OSTER, AMOS RT. 2 BOX 156 PROCTORVILLE, OHIO 45669-000 Y PARCEL-ID 18-045-1500.000 04-06-88 TRNSF FROM 18-045-150 OACCEL-ID 18-045-1500.000	LAWRENCE TAX DISTRICT 18-ROME TWP-FA DESCRIPTION LAND IMPROVEMENTS TOTA HOMESITE VALUE LISTED BEL 1,050 16,430 -00-00 157 GARDNER TERRA 0000.00A RES USE COD 1,050 00 -00-00 158 GARDNER TERRA 0000.00A RES USE COD 00 00 00 00 00	OUNTY REAL ESTATE T/ ALVALUE         TAXES CI           AL VALUE         TAXES CI           .0W         17,480           .0CE         500           .0E         510           .0O         .00           .0E         510           .0O         .00           .0E         510           .0O         .00           .0E         510           .0O         .00           .0ACE         .00	AXES AND SPECIAL AS	BESSMENTS	01/20/89	INTEREST RATE PAGE NO	2607 DATE	
A/R RED FACTOR 04.0546 OTH RED FACTOR 05.2538 OWNER'S NAME MAILING ADDRESS PIITZER, ROBERT & TERRELL RT. 4 BOX 457 PROCTORVILLE, OHIO 45669 ARCEL-ID 18-045-1400.000 PROCTORVILLE, OHIO 45669-000 Y PARCEL-ID 18-045-1500.000 04-06-88 TRNSF TO 18-045-150 PROCTORVILLE, OHIO 45669-000 Y PARCEL-ID 18-045-1500.000 04-06-88 TRNSF FROM 18-045-150 OARCEL-ID 18-045-1500.000 04-06-88 TRNSF FROM 18-045-150 GREEN, HARRY DAVID AND DAWN EN EN ROUTE 4 WEST DRIVE PROCTORVILLE, OHIO 45669 Y PARCEL-ID 18-045-1500.000 04-06-88 TRNSF FROM 18-045-150 GREEN, HARRY DAVID AND DAWN EN EN ROUTE 4 WEST DRIVE PROCTORVILLE, OHIO 45669 Y PARCEL-ID 18-045-1500.000 04-06-88 TRNSF FROM 18-045-150 BOSTER, AMOS RT. 2 BOX 156 PROCTORVILLE, OHIO 45669 Y PARCEL-ID 18-045-1600.000 04-06-88 TRNSF FROM 18-045-160	LAWRENCE TAX DISTRICT 18-ROME TWP-FA DESCRIPTION LAND IMPROVEMENTS TOTA HOMESITE VALUE LISTED BEL 1,050 16,430 -00-00 157 GARDNER TERRA 0000.00A RES USE COD 1,050 00 -00-00 158 GARDNER TERRA 0000.00A RES USE COD 00 00 00 0	OUNTY REAL ESTATE T/ ALVALUE         TAXES CI           AL VALUE         TAXES CI           .0W         17,480           .0E         500           1,050	AXES AND SPECIAL AS	BESSMENTS	01/20/89	INTEREST RATE PAGE NO	2607 DATE	
A/R RED FACTOR 04.0546 OTH RED FACTOR 05.2538 OWNER'S NAME MAILING ADDRESS PIITZER, ROBERT & TERRELL RT. 4 BOX 457 PROCTORVILLE, OHIO 45669 ARCEL-ID 18-045-1400.000 PROCTORVILLE, OHIO 45669-000 Y PARCEL-ID 18-045-1500.000 04-06-88 TRNSF TO 18-045-150 PROCTORVILLE, OHIO 45669-000 Y PARCEL-ID 18-045-1500.000 04-06-88 TRNSF FROM 18-045-150 OARCEL-ID 18-045-1500.000 04-06-88 TRNSF FROM 18-045-150 GREEN, HARRY DAVID AND DAWN EN EN ROUTE 4 WEST DRIVE PROCTORVILLE, OHIO 45669 Y PARCEL-ID 18-045-1500.000 04-06-88 TRNSF FROM 18-045-150 BOSTER, AMOS RT. 2 BOX 156 PROCTORVILLE, OHIO 45669 Y PARCEL-ID 18-045-1500.000 04-06-88 TRNSF FROM 18-045-150 BOSTER, AMOS RT. 2 BOX 156 PROCTORVILLE, OHIO 45669 Y PARCEL-ID 18-045-1600.000 04-06-88 TRNSF FROM 18-045-16 BOSTER, AMOS RT. 2 BOX 156 PROCTORVILLE, OHIO 45669-00 04-06-88 TRNSF FROM 18-045-16 BOSTER, AMOS RT. 2 BOX 156 PROCTORVILLE, OHIO 45669-00 04-06-88 TRNSF FROM 18-045-16 BOSTER, HARRY DAVID AND DAWN	LAWRENCE TAX DISTRICT 18-ROME TWP-FA DESCRIPTION LAND IMPROVEMENTS TOTA HOMESITE VALUE LISTED BEL 1,050 16,430 -00-00 157 GARDNER TERRA 0000.00A RES USE COD 1,050 00 -00-00 158 GARDNER TERRA 0000.00A RES USE COD 00 00 00 -00-00 158 GARDNER TERRA 0000.00A RES USE COD 00 00 00	OUNTY REAL ESTATE T/ AIRLAND S.D.           AL VALUE         TAXES C           .0W         17,480           .0E         500           1,050	AXES AND SPECIAL AS	BESSMENTS	01/20/89	INTEREST RATE PAGE NO	2607 DATE	
A/R RED FACTOR 04.0546 OTH RED FACTOR 05.2538 OWNER'S NAME MAILING ADDRESS PITZER, ROBERT 6 TERRELL RT. 4 BOX 457 PROCTORVILLE, OHIO 45669 ARCEL-ID 18-045-1400.000 ROSTER, AMOS ETAL 013 RT. 2 BOX 156 PROCTORVILLE, OHIO 45669-000 Y PARCEL-ID 18-045-1500.000 04-06-88 TRNSF TO 18-045-150 COSTER, AMOS RT. 2 BOX 156 PROCTORVILLE, OHIO 45669-000 Y PARCEL-ID 18-045-1500.000 04-06-88 TRNSF FROM 18-045-151 COSTER, HARRY DAVID AND DAWN EI EN ROUTE 4 WEST DRIVE PROCTORVILLE, OHIO 45669 Y PARCEL-ID 18-045-1500.000 04-06-88 TRNSF FROM 18-045-151 CREEN, HARRY DAVID AND DAWN EI EN ROUTE 4 WEST DRIVE PROCTORVILLE, OHIO 45669 Y PARCEL-ID 18-045-1500.000 04-06-88 TRNSF FROM 18-045-151 BOSTER, AMOS RT. 2 BOX 156 PROCTORVILLE, OHIO 45669 Y PARCEL-ID 18-045-1600.000 04-06-88 TRNSF FROM 18-045-16 CREENE, HARRY DAVID AND DAWN EI BOSTER, AMOS RT. 2 BOX 156 PROCTORVILLE, OHIO 45669-00 PARCEL-ID 18-045-1600.000 D4-06-88 TRNSF FROM 18-045-16 CREENE, HARRY DAVID AND DAWN LEN ROUTE 4 WEST DRIVE PROCTORVILLE, OHIO 45669-00 PARCEL-ID 18-045-1600.000	LAWRENCE TAX DISTRICT 18-ROME TWP-FA DESCRIPTION LAND IMPROVEMENTS TOTA HOMESITE VALUE LISTED BEL 1,050 16,430 -00-00 157 GARDNER TERRA 0000.00A RES USE COD 1,050 00 -00-00 158 GARDNER TERRA 0000.00A RES USE COD 00 00 00 -00-00 158 GARDNER TERRA 0000.00A RES USE COD 00 00 00 00.000 BOSTER, AMOS -00-00 158 GARDNER TERRA 0000.00A RES USE COD 00 00 00 00 00 00 00.000 BOSTER, AMOS ETAL 0000.00A RES USE COD 1,050 10,080 HOMESITE VALUE LISTED BEL 1,050 10,080 HOMESITE VALUE LISTED BEL 1,050 10,080 HOMESITE VALUE LISTED BEL 1,050 10,080 00 00 00	DUNTY REAL ESTATE T/ ALVALUE       TAXES C         AL VALUE       TAXES C         OW 17,480       1         OW 17,480       00         OE       500         1,050       00         OE       510         OO       00         OE       510         OO       00         OARD       00	AXES AND SPECIAL AS	BESSMENTS	01/20/89	INTEREST RATE PAGE NO	2607 DATE	
A/R RED FACTOR 04.0546 OTH RED FACTOR 05.2538 OWNER'S NAME MAILING ADDRESS PRICTORVILLE, RERELL RI. 4 BOX 457 PROCTORVILLE, OHIO 45669 ARCEL-ID 18-045-1400.000 OSTER, AMOS ETAL 013 RT. 2 BOX 156 PROCTORVILLE, OHIO 45669-000 Y PARCEL-ID 18-045-1500.000 04-06-88 TRNSF TO 18-045-150 OSTER, AMOS RT. 2 BOX 156 PROCTORVILLE, OHIC 45669-000 Y PARCEL-ID 18-045-1500.000 04-06-88 TRNSF FROM 18-045-150 OSTER, HARRY DAVID AND DAWN EN EN ROUTE 4 WEST DRIVE PROCTORVILLE, OHIO 45669 Y PARCEL-ID 18-045-1500.000 04-06-88 TRNSF FROM 18-045-150 OSTER, AMOS RT. 2 BOX 156 PROCTORVILLE, OHIO 45669 Y PARCEL-ID 18-045-1500.000 04-06-88 TRNSF FROM 18-045-150 BOSTER, AMOS RT. 2 BOX 156 PROCTORVILLE, OHIO 45669 Y PARCEL-ID 18-045-1600.000 04-06-88 TRNSF FROM 18-045-16 OB-30-88 TRNSF TO 18-045-16 GREENE, HARRY DAVID AND DAWN LLEN ROUTE 4 WEST DRIVE PROCTORVILLE, OHIO 45669-000 PARCEL-ID 18-045-1600.000 04-06-88 TRNSF TO 18-045-16 OB-30-88 TRNSF TO 18-045-16 GREENE, HARRY DAVID AND DAWN LLEN ROUTE 4 WEST DRIVE PROCTORVILLE, OHIO 45669 PARCEL-ID 18-045-1600.000 04-06-88 TRNSF TO 18-045-16 OB-30-88 TRNSF TO 18-045-16 GREENE, HARRY DAVID AND DAWN LLEN ROUTE 4 WEST DRIVE PROCTORVILLE, OHIO 45669 PARCEL-ID 18-045-1600.000 04-06-88 TRNSF FROM 18-045-16 OR-30-88 TRNSF TO 18-045-16 OR-30-88 TRNSF TO 18-045-16	LAWRENCE TAX DISTRICT 18-ROME TWP-FA DESCRIPTION LAND IMPROVEMENTS TOT HOMESITE VALUE LISTED BEL 1,050 16,430 -00-00 157 GARDNER TERRA 0000.00A RES USE COD 1,050 00 -00-00 158 GARDNER TERRA 0000.00A RES USE COD 00 00 00 -00-00 158 GARDNER TERRA 0000.00A RES USE COD 00 00 00	AL VALUE       TAXES CI         AL VALUE       TAXES CI         AL VALUE       TAXES CI         OW       17,480         AL VALUE       TAXES CI         OW       17,480         AL VALUE       TAXES CI         OW       17,480         AL VALUE       TAXES CI         OW       10,050         ACE       510         OO       00         ACE       510         OO       00         ACE       510         OO       00         ACE       510         II, 130       00         ACE       500         II, 130       00         ACE       500         II, 050       1,050	AXES AND SPECIAL AS	BESSMENTS	01/20/89	INTEREST RATE PAGE NO	2607 DATE	
A/R RED FACTOR 04.0546 OTH RED FACTOR 05.2538 OWNER'S NAME MAILING ADDRESS PIIZER, ROBERT & TERRELL RT. 4 BOX 457 PROCTORVILLE, OHIO 45669 ARCEL-ID 18-045-1400.000 OSTER, AMOS ETAL 013 RT. 2 BOX 156 PROCTORVILLE, OHIO 45669-000 Y PARCEL-ID 18-045-1500.000 04-06-88 TRNSF TO 18-045-150 OSTER, AMOS RT. 2 BOX 156 PROCTORVILLE, OHIO 45669-000 Y PARCEL-ID 18-045-1500.000 04-06-88 TRNSF FROM 18-045-150 O4-06-88 TRNSF TO 18-045-150 OF COLORVILLE, OHIO 45669 Y PARCEL-ID 18-045-1500.000 04-06-88 TRNSF FROM 18-045-150 OF COLORVILLE, OHIO 45669 Y PARCEL-ID 18-045-1500.000 04-06-88 TRNSF FROM 18-045-150 BOSTER, AMOS RT. 2 BOX 156 PROCTORVILLE, OHIO 45669 Y PARCEL-ID 18-045-1600.000 04-06-88 TRNSF FROM 18-045-16 05-00 D4-06-88 TRNSF FROM 18-04	LAWRENCE TAX DISTRICT 18-ROME TWP-FA DESCRIPTION LAND IMPROVEMENTS TOT HOMESITE VALUE LISTED BEL 1,050 16,430 -00-00 157 GARDNER TERRA 0000.00A RES USE COD 1,050 00 -00-00 158 GARDNER TERRA 0000.00A RES USE COD 00 00 00 -00-00 158 GARDNER TERRA 0000.00A RES USE COD 00 00 00 00.000 BOSTER, AMOS -00-00 158 GARDNER TERRA 0000.00A RES USE COD 00 00 00 00 0	AL VALUE       TAXES CI         AL VALUE       TAXES CI         AL VALUE       TAXES CI         OW       17,480         IT,480       Income Ci         OE       500         I,050       Income Ci         OE       510         OO       Income Ci         OE       510         II,130       Income Ci         OE       500         II,130       Income Ci         OE       500         II,130       Income Ci         OE       500         II,050       Income Ci         OE       500         II,050       Income Ci         OE       500         II,050       Income Ci	AXES AND SPECIAL AS	BESSMENTS	01/20/89	INTEREST RATE PAGE NO	2607 DATE	
A/R RED FACTOR 04.0546 OTH RED FACTOR 05.2538 OWNER'S NAME MAILING ADDRESS PPITZER, ROBERT & TERRELL RT. 4 BOX 457 PROCTORVILLE, OHIO 45669 ARCEL-ID 18-045-1400.000 DOSTER, AMOS ETAL 013 RT. 2 BOX 156 PROCTORVILLE, OHIO 45669-000 Y PARCEL-ID 18-045-1500.000 04-06-88 TRNSF TO 18-045-150 PROCTORVILLE, OHIO 45669-000 Y PARCEL-ID 18-045-1500.000 04-06-88 TRNSF FROM 18-045-150 04-06-88 TRNSF FROM 18-045-16 08-30-88 TRNSF TO 18-045-16 08-30-88 TRNSF TO 18-045-16	LAWRENCE TAX DISTRICT 18-ROME TWP-FA DESCRIPTION LAND IMPROVEMENTS TOT HOMESITE VALUE LISTED BEL 1,050 16,430 -00-00 157 GARDNER TERRA 0000.00A RES USE COD 1,050 00 -00-00 158 GARDNER TERRA 0000.00A RES USE COD 00 00 00 -00-00 158 GARDNER TERRA 0000.00A RES USE COD 00 00 00 00.000 BOSTER, AMOS -00-00 158 GARDNER TERRA 0000.00A RES USE COD 00 00 00 00 0	AL VALUE       TAXES CI         AL VALUE       TAXES CI         AL VALUE       TAXES CI         OW       17,480         IT,480       Income Ci         OE       500         I,050       Income Ci         OE       510         OO       Income Ci         OE       510         II,130       Income Ci         OE       500         II,130       Income Ci         OE       500         II,130       Income Ci         OE       500         II,050       Income Ci         OE       500         II,050       Income Ci         OE       500         II,050       Income Ci	AXES AND SPECIAL AS	BESSMENTS	01/20/89	INTEREST RATE PAGE NO	2607 DATE	

-

OWNER'S NAME	DESC	RIPTION			A DESCRIPTION OF TAXABLE PARTY.	-					
MAILING ADDRESS	LAND IMPROVEN		AL VALUE	TAXES CHARGED	DECEMBER TAXES	PENALTY	JUNE TAXES	PENALTY	Y TOTAL DELINQUENT	C.D. DATE	мемо
4-06-88 TRNSF TO 18-045-1600	0.000 BOSTER,	AMOS									
REEN, HARRY CAVID AND DAWN EL	-00-00 160 GAF	ONER TERRA									
ROUTE 4 WEST DRIVE	0000.00A RI	RES USE CODE	500								
PROCTORVILLE. OHIO 45669 ARCEL-ID 18-045-1700.000	1,050	00 1	1,050								
4-06-88 TRNSF FROM 18-045-1700		AMOS									
OSTER, AMOS	-00-00 160 GARI										
PROCTORVILLE, OHIO 45669-0000	0000.00A RE	RES USE CODE	E 500								
4-06-88 TRNSF FROM 18-045-1700	00 0.000 BOSTER. /		00								
4-06-88 TRNSF TO 18-045-1700	000 GREEN, H	ARRY DAVID	AND DA	1							
OSTER, AMOS ETAL	-00-00 160 GARE	RDNER TERRACI	CE								
RT. 2 BOX 156	0000.00A RE	RES USE CODE	E 500								
PROCTORVILLE, OHIO 45669-0000 ARCEL-ID 18-045-1700.000		00	00								
4-06-88 TRNSF TO 18-045-1700	.000 BOSTER,	AMOS									
ORBY, RICHARD E. & WANDA	-00-00 161 GAR	RONER TERRACI	CE	Pinecrest DR		••••••	••••••	••••••		UP.	
RT. 4 BOX 448 PROCTORVILLE, OHIO 45669-0000 ARCEL-10 18-045-1800.000	0000.00A RE	RES USE CODE		////ccrear	BROWN-	Thour	kw.+Ja	nettes			
VDC 345 13 427		00 1	1,050	Ches. D. Maurice & WANda		408 Che	Kellen CN		with		
ORBY, RICHARD E. & WANDA RT. 4 BOX 448	-00-00 162 GARD	RDNER TERRACE	CE								
PROCTORVILLE, OHIO 45669-0000	0 1,050		1,050	- SAM a			SAMe	e			
ARTEN, VIRGIE & VANCE MONA	-00-00 163 GARD	TERRAL									
	0000.00A RE										
ARCEL-ID 18-046-0200.000	1,050 10, HOMESITE VALUE L	LISTED BELO	OW								
ARTEN, VIRGIE & VANCE MONA	1,050 10, -00-00 164 GARE		11,540 CE								
RT. 4, BOX 458-A PROCTORVILLE, OHIO 45669		RES USE CODE		1							
	1,050	00 1	1,050					4			
	-00-00 165 GAR	IDNER TERR P	PT				•••••	•••••	••••••		
/O ALMA SAMMONS RT. 4 BOX 458A PROCTORVILLE, OHIO 45669-0000		RES USE CODE	£ 500								
	1,050	00	1,050	1							
											A REAL PROPERTY
-										6	
				•		5					
TAX RAT A/R RED FACTOR 04.0546 OTH RED FACTOR 05.2538 T/	LAWRENCE TAX DISTRICT 18-RI	COUI	UNTY REA	AND DUPLICA OF REAL A EAL ESTATE TAXES AND SP S.D.					TAX YEAR TEREST RATE PAGE NO	-	
OWNER'S NAME	DESCR			TAXES CHARGED	DECEMBER	PENALTY	JUNE	PENALTY	TOTAL	C.D.	мемо
MAILING ADDRESS		EMENTS TOTAL	AL VALUE	TAXES CHANGED	TAXES	PERAL	TAXES	PENALT	DELINQUENT	DATE	
	20.00 165 GA	TERR /									
GARTEN, VIRGIE & VANCE MONA RT, 4, BOX 458-A PROCTORVILLE, OHIO	-00-00 165 GARI WEST 10' ONLY 0000.00A RI			1							
PARCEL-ID 18-046-0401.000	230	00	230	and the second sec						117	
	HOMESITE VALUE I 230	LISTED BELO	OW								
ROBINSON, ALMA JOYCE	-00-00 166 GAR	RONER TERRACI									
		APP INC. STREET	- 51m		1	1		1	1		
C/O ALMA SAMMONS RT. 4 BOX 458A PROCTORVILLE, OHIO 45669-0000	0000.00A RI		13,080								

					and a second
/O ALMA SAMMONS	-00-00 167 G 0000.00A	RES USE COD	E 500		
RT. 4 BOX 458A PROCTORVILLE, OHIO 45669-0000 ARCEL-ID 18-046-0600.000	1,050	00	1,050		
LOT LOOLIL L	-00-00 168 G 0000.00A	ARDNER TERRA RES USE COD	CE E 500		
ARCEL-ID 18-046-0700.000	1,050	00	1,050		
EST, EUGENE L.	-00-00 169 G 0000.00A	ARDNER TERRA RES USE COD	CE E 500		
PARCEL-ID 18-046-0800.000	1,490	00	1,490		
HUTCHINSON, W. N. & MARY JO R. 3 BOX 371B	-00-00 170 G	ARDNER TERRA RES USE COD	CE E 500		urb.
PROCTORVILLE, DH. 45669-0000 PARCEL-ID 18-046-0900.000	1,490	00	1,490	Davia 1 Darka Makins -	- WIN FON + ETHEI BAUMAN
R. 3 80X 3718	-00-00 171 G 0000.00A	RES USE COD	E 500		- 5ame-
PROCTORVILLE, OH. 45669-0000 PARCEL-ID 18-046-1000.000	1,050			- Samle -	
HUTCHINSON, W. N. & MARY JO R. 3 BOX 371-B	-00-00 172 G	ARDNER TERRA RES USE COD	CE 500	DAVIDA+ DONALA Adkins	- same -
PROCTORVILLE, OH. PARCEL-ID 18-046-1100.000	1,210	00	1,210		
HUTCHINSON, W. N. & MARY JO R. 3 BOX 371-B	-00-00 173 G 0000.00A	ARDNER TERRA RES USE COD	CE		- 50 h 6
	1,290			-same-	- same-
JENKINS, JESSE & MAXINE C/O JESSIE JENKINS	-00-00 174 G 0000.00A	RES USE COD	E 500		
RT.2 BOX 79 PROCTORVILLE, DH.	1,050	00	1,050		

TAX RATE 37.10	
A/R RED FACTOR OTH RED FACTOR	

MAILING ADDRESS	LAND IMI	PROVEMENTS	DTAL VALUE	TAXES CHARGED	DECEMBER	PENALTY	JUNE	PENALTY		2610 C.D	
ARCEL-ID 18-046-1300.000							TAXES		DELINQUENT	DAT	re Memo
ENKINS, JESSE & MAXINE 70 JESSIE JENKINS	-00-00 175 0000.00A	GARDNER TERR RES USE CO	RACE		•••••	••••••					
RT.2 BOX 79 PROCTORVILLE, DH. PARCEL-ID 18-046-1400.000	1,050	00	1,050								
ICHOLS, JACKIE L AND PAMELA	S -00-00 176	GARDNER TERR	RACE								
ROUTE 2 BOX 621 CHESAPEAKE, CHIO 45619 ARCEL-ID 18-046-1500.000	0000.00A	RES USE CO	DE 500								
18-30-88 TRNSF FROM 18-046-15	1,050 00.000 FULLE	00 R, CLIFFORD	1,050 & JUDY								
ULLER, CLIFFORD & JUDY		GARDNER TERR									
P.O. BOX 498 PROCTORVILLE, OH.	0000.00A	RES USE CO									
ARCEL-ID 18-046-1500.000 08-30-88 TRNSF TO 18-046-150	00.000 NICH	00	OO AND PAM								
ICHOLS, JACKIE L & PAMELA S											
ROUTE 2 BOX 621 CHESAPEAKE, OHIO 46519	-00-00 177 0000.00A	RES USE CO				1.0					
ARCEL-ID 18-046-1600.000 8-30-88 TRNSF FROM 18-046-160	1,050		1,050								
ULLER, CLIFFORD & JUDY P.O. BOX 498 PROCTORVILLE, OH.		GARDNER TERR RES USE CC									
ARCEL-ID 18-046-1600.000 8-30-88 TRNSF TO 18-046-160	00	00	00			-			1		
ULLER, RUSSELL, JENKINS OBERT LEE & ERNEST FULLER JR. RT. 1 BOX 631	-00-00 178 0000.00A										
PROCTORVILLE, OHIO ARCEL-ID 18-046-1700.000	1,050	00	1,050								
ULLER, RUSSELL, JENKINS OBERT LEE & ERNEST FULLER JR.	-00-00 179	GARDNER TERR RES USE CO					•••••••		•••••		•••
RT. 1 BOX 631 PROCTORVILLE, OHIO ARCEL-ID 18-046-1800.000	1,050	00	1,050					1 2			
ULLER, RUSSELL, JENKINS	-00-00 180	GARDNER TERP	RACE			••••••	•••••				•••
DBERT LEE & ERNEST FULLER JR. RT. 1 BOX 631 PROCTORVILLE, OHIO	0000.00A		DE 500								
ARCEL-ID 18-047-0100.000		GARDNER TERF									
URD, DALE L. RT. 2 BOX 266 PROCTORVILLE, OHIO 45669	0000.00A	RES USE CO						-			
ARCEL-ID 18-047-0200.000	1,050	00	1,050								
									THE REAL	11	1
		GENERAL					ROPERTY		TAX YEAR	1988	
TAX RAT A/R RED FACTOR 04.0546 OTH RED FACTOR 05.2538	LAWRENCE TAX DISTRICT	C	OUNTY REAL	DUPLICA OF R ESTATE TAXES A					TAX YEAR REST RATE PAGE NO		-
A/R RED FACTOR 04.0546	TAX DISTRICT	C 8-ROME TWP-F	FAIRLAND S	ESTATE TAXES A					REST RATE	2611 C.D.	UFUO
A/R RED FACTOR 04.0546 OTH RED FACTOR 05.2538 OWNER'S NAME	TAX DISTRICT	C 8-ROME TWP-F	OUNTY REAL	ESTATE TAXES A	ND SPECIAL ASSE	SSMENTS	01/20	89	PAGE NO	2611 C.D.	UFUO
A/R RED FACTOR 04.0546 OTH RED FACTOR 05.2538 OWNER'S NAME MAILING ADDRESS	LAND IM	C L8-ROME TWP-F DESCRIPTION PROVEMENTS TO	COUNTY REAL	ESTATE TAXES A	ND SPECIAL ASSE	SSMENTS	01/20	89	PAGE NO	2611 C.D.	UFUO
A/R RED FACTOR 04.0546 OTH RED FACTOR 05.2538 OWNER'S NAME MAILING ADDRESS 09-19-88 17.79 BURD, DALE L. RT. 2, BOX 266A	TAX DISTRICT 1	C L8-ROME TWP-F DESCRIPTION PROVEMENTS TO	COUNTY REAL FAIRLAND S	ESTATE TAXES A	ND SPECIAL ASSE	SSMENTS	01/20	89	PAGE NO	2611 C.D.	UFUO
A/R RED FACTOR 04.0546 OTH RED FACTOR 05.2538 OWNER'S NAME MAILING ADDRESS 09-19-88 17.79 BURD, DALE L. RT. 2, BOX 266A PROCTCRVILLE, OHIO 45669 PARCEL-ID 18-047-0300.000	TAX DISTRICT 1	C 18-ROME TWP-F DESCRIPTION PROVEMENTS TO GARDNER TERF	COUNTY REAL FAIRLAND S	ESTATE TAXES A	ND SPECIAL ASSE	SSMENTS	01/20	89	PAGE NO	2611 C.D.	UFUO
A/R RED FACTOR 04.0546 OTH RED FACTOR 05.2538 OWNER'S NAME MAILING ADDRESS 09-19-88 17.79 BURD, DALE L. RT. 2, BOX 266A PROCTCRVILLE, OHIO 45669	TAX DISTRICT 1	CARDNE TWP-F	COUNTY REAL FAIRLAND S	ESTATE TAXES A	ND SPECIAL ASSE	SSMENTS	01/20	89	PAGE NO	2611 C.D.	UFUO
A/R RED FACTOR 04.0546 OTH RED FACTOR 05.2538 OWNER'S NAME MAILING ADDRESS 09-19-88 17.79 BURD, DALE L. RT. 2, BOX 266A PROCTCRVILLE, OHIO 45669 PARCEL-ID 18-047-0300.000 09-19-88 17.79 BURD, DALE L. RT. 2, BOX 266A PROCTCRVILLE, OHIO 45669-00	TAX DISTRICT 1 LAND IM -00-00 182 0000.00A 1,050 -00-00 183 0000.00A Q0	L8-ROME TWP-F DESCRIPTION PROVEMENTS TO GARDNER TERF RES USE CO 00 GARDNER TERF RES USE CO	COUNTY REAL FAIRLAND S DTAL VALUE RACE DDE 500 1,050 RACE DDE 500	ESTATE TAXES A	ND SPECIAL ASSE	SSMENTS	01/20	89	PAGE NO	2611 C.D.	UFUO
A/R RED FACTOR 04.0546 OTH RED FACTOR 05.2538 OWNER'S NAME MAILING ADDRESS 09-19-88 17.79 BURD, DALE L. RT. 2, BOX 266A PROCICRVILLE, OHIO 45669 PARCEL-ID 18-047-0300.000 09-19-88 17.79 BURD, DALE L. RT. 2, BOX 266A PROCICRVILLE, OHIO 45669-00 PARCEL-ID 18-047-0400.000 09-19-88 17.79	TAX DISTRICT 1 LAND IM -00-00 182 0000.00A 1,050 -00-00 183 0000.00A 00 1,050	CARDNER TERP GARDNER TERP RES USE CO 00 GARDNER TERP RES USE CO 00 GARDNER TERP RES USE CO 00	COUNTY REAL FAIRL AND S DTAL VALUE RACE DDE 500 1,050 RACE DDE 500 1,050	ESTATE TAXES A	ND SPECIAL ASSE	SSMENTS	01/20	89	PAGE NO	2611 C.D.	UFUO
A/R RED FACTOR 04.0546 OTH RED FACTOR 05.2538 WAILING ADDRESS 09-19-88 17.79 SURD, DALE L. RT. 2, BOX 266A PROCTCRVILLE, OHIO 45669 PARCEL-ID 18-047-0300.000 09-19-88 17.79 SURD, DALE L. RT. 2, BOX 266A PROCTCRVILLE, OHIO 45669-00 PARCEL-ID 18-047-0400.000 PARCEL-ID 18-047-0400.000 09-19-88 17.79 MOODYARD, DAVID A., KAREN M., A TOMBLIN, BARBARA	TAX DISTRICT 1 LAND 1M -00-00 182 0000.00A 1,050 -00-00 183 0000.00A 00 1,050	CARDNER TERP RES USE CO 00 GARDNER TERP RES USE CO 00 GARDNER TERP RES USE CO 00	COUNTY REAL FAIRLAND S DTAL VALUE RACE DDE 500 1,050 RACE DDE 500 1,050	ESTATE TAXES A	ND SPECIAL ASSE	SSMENTS	01/20	89	PAGE NO	2611 C.D.	UFUO
A/R RED FACTOR 04.0546 OTH RED FACTOR 05.2538 OWNER'S NAME MAILING ADDRESS 09-19-88 17.79 BURD, DALE L. RT. 2, BOX 266A PROCICRVILLE, OHIO 45669 PARCEL-ID 18-047-0300.000 09-19-88 17.79 BURD, DALE L. RT. 2, BOX 266A PROCICRVILLE, OHIO 45669-00 PARCEL-ID 18-047-0400.000 09-19-88 17.79 WOODYARD, DAVID A., KAREN M., 5 TOMBLIN, BARBARA RT. 4 BOX 465 A PROCTORVILLE, OHIO 45669	TAX DISTRICT 1 LAND 1M -00-00 182 0000.00A 1,050 -00-00 183 0000.00A 00 1,050 -00-00 184 0000.00A 1,050	CARDNER TERP RES USE CO 00 GARDNER TERP RES USE CO 00 GARDNER TERP RES USE CO 00 GARDNER TERP RES USE CO 00 GARDNER TERP RES USE CO 00	COUNTY REAL FAIRLAND S DTAL VALUE RACE DDE 500 1,050 RACE DDE 500 1,050	ESTATE TAXES A	ND SPECIAL ASSE	SSMENTS	01/20	89	PAGE NO	2611 C.D.	UFUO
A/R RED FACTOR 04.0546 OTH RED FACTOR 05.2538 WWNER'S NAME MAILING ADDRESS 09-19-88 17.79 BURD, DALE L. RT. 2, BOX 266A PROCTCRVILLE, OHIO 45669 PARCEL-ID 18-047-0300.000 09-19-88 17.79 BURD, DALE L. RT. 2, BOX 266A PROCTCRVILLE, OHIO 45669-00 PARCEL-ID 18-047-0400.000 09-19-88 17.79 WOODYARD, DAVID A., KAREN M., T TOMBLIN, BARBARA RT. 4 BOX 465 A PROCTORVILLE, OHIO 45669 PARCEL-ID 18-047-0500.000 WCODYARD, DAVID A., KAREN M.,	TAX DISTRICT	CARDNER TERP RES USE CO 00 GARDNER TERP RES USE CO 00 GARDNER TERP RES USE CO 00 GARDNER TERP RES USE CO 00 GARDNER TERP	COUNTY REAL FAIRLAND S DTAL VALUE RACE DDE 500 1,050 RACE DDE 500 1,050 RACE DDE 500 1,050 RACE	ESTATE TAXES A	ND SPECIAL ASSE	SSMENTS	01/20	89	PAGE NO	2611 C.D.	UFUO
A/R RED FACTOR 04.0546 OTH RED FACTOR 05.2538 WWNER'S NAME MAILING ADDRESS D9-19-88 17.79 BURD, DALE L. RT. 2, BOX 266A PROCTCRVILLE, OHIO 45669 PARCEL-ID 18-047-0300.000 D9-19-88 17.79 BURD, DALE L. RT. 2, BOX 266A PROCTCRVILLE, OHIO 45669-00 PARCEL-ID 18-047-0400.000 D9-19-88 17.79 BOODYARD, DAVID A., KAREN M., C TOMBLIN, BARBARA RT. 4 BOX 465 A PROCTORVILLE, OHIO 45669 PARCEL-ID 18-047-0500.000 WCODYARD, DAVID A., KAREN M., E TOMBLIN, BARBARA RT. 4 BOX 465 A PROCTORVILLE, OHIO 45669 PARCEL-ID 18-047-0500.000	TAX DISTRICT	CARDNER TERP GARDNER TERP RES USE CO 00 GARDNER TERP RES USE CO 00 GARDNER TERP RES USE CO 00 GARDNER TERP RES USE CO 00	COUNTY REAL FAIRLAND S DTAL VALUE RACE DDE 500 1,050 RACE DDE 500 1,050 RACE DDE 500 1,050 RACE	ESTATE TAXES A	ND SPECIAL ASSE	SSMENTS	01/20	89	PAGE NO	2611 C.D.	UFUO
A/R RED FACTOR 04.0546 OTH RED FACTOR 05.2538 OWNER'S NAME MAILING ADDRESS D9-19-88 17.79 BURD, DALE L. RT. 2, BOX 266A PROCTCRVILLE, OHIO 45669 PARCEL-ID 18-047-0300.000 D9-19-88 17.79 BURD, DALE L. RT. 2, BOX 266A PROCTCRVILLE, OHIO 45669-00 PARCEL-ID 18-047-0400.000 D9-19-88 17.79 MOODYARD, DAVID A., KAREN M., S TOMBLIN, BARBARA RT. 4 BOX 465 A PROCTORVILLE, OHIO 45669 PARCEL-ID 18-047-0500.000 MCOODYARD, DAVID A., KAREN M., S TOMBLIN, BARBARA RT. 4 BOX 465 A PROCTORVILLE, OHIO 45669 PARCEL-ID 18-047-0500.000 MCOODYARD, DAVID A., KAREN M., S TOMBLIN, BARBARA RT. 4 BOX 465 A PROCTORVILLE, OHIO 45669 PARCEL-ID 18-047-0600.000 FULLER, RUSSELL, JENKINS	TAX DISTRICT 1 LAND 1M -00-00 182 0000.00A 1,050 -00-00 183 0000.00A 00 1,050 -00-00 184 0000.00A 1,050 -00-00 185 0000.00A 1,050	CARDNER TERP GARDNER TERP RES USE CO 00 GARDNER TERP RES USE CO 00	COUNTY REAL FAIRL AND S DTAL VALUE RACE DDE 500 1,050 RACE DDE 500 1,050 RACE DDE 500 1,050 RACE DDE 500 6,040 RACE	ESTATE TAXES A	ND SPECIAL ASSE	SSMENTS	01/20	89	PAGE NO	2611 C.D.	UFUO
A/R RED FACTOR 04.0546 OTH RED FACTOR 05.2538 WWNER'S NAME MAILING ADDRESS D9-19-88 17.79 BURD, DALE L. RT. 2, BOX 266A PROCTCRVILLE, OHIO 45669 PARCEL-ID 18-047-0300.000 D9-19-88 17.79 BURD, DALE L. RT. 2, BOX 266A PROCTCRVILLE, OHIO 45669-00 PARCEL-ID 18-047-0400.000 D9-19-88 17.79 WOODYARD, DAVID A., KAREN M., S TOMBLIN, BARBARA RT. 4 BOX 465 A PROCTORVILLE, OHIO 45669 PARCEL-ID 18-047-0500.000 WCODYARD, DAVID A., KAREN M., S TOMBLIN, BARBARA RT. 4 BOX 465 A PROCTORVILLE, OHIO 45669 PARCEL-ID 18-047-0500.000 WCODYARD, DAVID A., KAREN M., S TOMBLIN, BARBARA RT. 4 BOX 465 A PROCTORVILLE, OHIO 45669 PARCEL-ID 18-047-0600.000 WCODYARD, DAVID A., KAREN M., S TOMBLIN, BARBARA RT. 4 BOX 465 A PROCTORVILLE, OHIO 45669 PARCEL-ID 18-047-0600.000	TAX DISTRICT 1 LAND 1M -00-00 182 0000.00A 1,050 -00-00 183 0000.00A 00 1,050 -00-00 184 0000.00A 1,050 -00-00 185 0000.00A 1,050 -00-00 185 0000.00A	CARDNER TERP RES USE CC 00 GARDNER TERP RES USE CC 00 GARDNER TERP RES USE CC 00 GARDNER TERP RES USE CC 00 GARDNER TERP RES USE CC 4,990	COUNTY REAL FAIRL AND S DOTAL VALUE RACE 500 1,050 RACE 500 1,050 RACE 500 1,050 RACE 500 6,040 RACE 500	ESTATE TAXES A	ND SPECIAL ASSE	SSMENTS	01/20	89	PAGE NO	2611 C.D.	UFUO
A/R RED FACTOR 04.0546 OTH RED FACTOR 05.2538 OWNER'S NAME MAILING ADDRESS 09-19-88 17.79 BURD, DALE L. RT. 2, BOX 266A PROCTCRVILLE, OHIO 45669 PARCEL-ID 18-047-0300.000 09-19-88 17.79 BURD, DALE L. RT. 2, BOX 266A PROCTCRVILLE, OHIO 45669-00 PARCEL-ID 18-047-0400.000 09-19-88 17.79 BURD, DALE L. RT. 2, BOX 266A PROCTCRVILLE, OHIO 45669-00 PARCEL-ID 18-047-0400.000 09-19-88 17.79 BURD, DAVID A., KAREN M., S TOMBLIN, BARBARA RT. 4 BOX 465 A PROCTORVILLE, OHIO 45669 PARCEL-ID 18-047-0500.000 WCODYARD, DAVID A., KAREN M., S TOMBLIN, BARBARA RT. 4 BOX 465 A PROCTORVILLE, OHIO 45669 PARCEL-ID 18-047-0600.000 FULLER, RUSSELL, JENKINS ROBERT LEE & ERNEST FULLER JR RT. 1 BOX 631 PROCTORVILLE, OHIO PARCEL-ID 18-047-0700.000	TAX DISTRICT 1 LAND 1M -00-00 182 0000.00A 1,050 -00-00 183 0000.00A 00 1,050 -00-00 184 0000.00A 1,050 -00-00 185 0000.00A 1,050 -00-00 186 0000.00A 1,050	CARDNER TERP RES USE CO 00 GARDNER TERP RES USE CO 00	COUNTY REAL FAIRL AND S CODE 500 1,050 RACE 500 1,050 RACE 500 1,050 RACE 500 6,040 RACE 500 6,040	ESTATE TAXES A	ND SPECIAL ASSE	SSMENTS	01/20	89	PAGE NO	2611 C.D.	UFUO
A/R RED FACTOR 04.0546 OTH RED FACTOR 05.2538 OWNER'S NAME MAILING ADDRESS 09-19-88 17.79 BURD, DALE L. RT. 2, BOX 266A PROCICRVILLE, OHIO 45669 PARCEL-ID 18-047-0300.000 09-19-88 17.79 BURD, DALE L. RT. 2, BOX 266A PROCICRVILLE, OHIO 45669-00 09-19-88 17.79 BURD, DALE L. RT. 2, BOX 266A PROCICRVILLE, OHIO 45669-00 PARCEL-ID 18-047-0400.000 09-19-88 17.79 WOODYARD, DAVID A., KAREN M., 5 TOMBLIN, BARBARA RT. 4 BOX 465 A PROCTORVILLE, OHIO 45669 PARCEL-ID 18-047-0500.000 WOODYARD, DAVID A., KAREN M., 6 TOMBLIN, BARBARA RT. 4 BOX 465 A PROCTORVILLE, OHIO 45669 PARCEL-ID 18-047-0600.000 FULLER, RUSSELL, JENKINS ROBERT LEE & ERNEST FULLER JR RT. 1 BCX 631 PROCTORVILLE, OHIO PARCEL-ID 18-047-0700.000 FULLER, RUSSELL, JENKINS ROBERT LEE & ERNEST FULLER JR	TAX DISTRICT	CARDNER TERP RES USE CO 00 GARDNER TERP RES USE CO 00	COUNTY REAL FAIRL AND S DTAL VALUE CODE 500 1,050 1,050 1,050 CACE 500 1,050 CACE 500 6,040 CACE 500 1,050 CACE 500 CACE	ESTATE TAXES A	ND SPECIAL ASSE	SSMENTS	01/20	89	PAGE NO	2611 C.D.	UFUO
A/R RED FACTOR 04.0546 OTH RED FACTOR 05.2538 OWNER'S NAME MAILING ADDRESS D9-19-88 17.79 BURD, DALE L. RT. 2, BOX 266A PROCTCRVILLE, OHIO 45669 PARCEL-ID 18-047-0300.000 D9-19-88 17.79 BURD, DALE L. RT. 2, BOX 266A PROCTCRVILLE, OHIO 45669-00 PARCEL-ID 18-047-0400.000 D9-19-88 17.79 WOODYARD, DAVID A., KAREN M., & TOMBLIN, BARBARA RT. 4 BOX 465 A PROCTORVILLE, OHIO 45669 PARCEL-ID 18-047-0500.000 WCODYARD, DAVID A., KAREN M., & TOMBLIN, BARBARA RT. 4 BOX 465 A PROCTORVILLE, OHIO 45669 PARCEL-ID 18-047-0500.000 WCODYARD, DAVID A., KAREN M., & TOMBLIN, BARBARA RT. 4 BOX 465 A PROCTORVILLE, OHIO 45669 PARCEL-ID 18-047-0600.000 FULLER, RUSSELL, JENKINS ROBERT LEE & ERNEST FULLER JR RT. 1 BOX 631 PROCTORVILLE, OHIO PARCEL-ID 18-047-0700.000 FULLER, RUSSELL, JENKINS ROBERT LEE & ERNEST FULLER JR RT. 1 BOX 631 PROCTORVILLE, OHIO PARCEL-ID 18-047-0700.000	TAX DISTRICT 1 LAND 1M -00-00 182 0000.00A 1,050 -00-00 183 0000.00A 00 1,050 -00-00 184 0000.00A 1,050 -00-00 185 0000.00A 1,050 -00-00 186 0000.00A 1,050	CARDNER TERP RES USE CO 00 GARDNER TERP RES USE CO 00	COUNTY REAL FAIRL AND S DAL VALUE RACE 500 1,050 RACE 500 1,050 RACE 500 1,050 RACE 500 1,050 RACE 500 1,050	ESTATE TAXES A	ND SPECIAL ASSE	SSMENTS	01/20	89	PAGE NO	2611 C.D.	UFUO
A/R RED FACTOR 04.0546 OTH RED FACTOR 05.2538 OWNER'S NAME MAILING ADDRESS D9-19-88 17.79 BURD, DALE L. RT. 2, BOX 266A PROCICRVILLE, OHIO 45669 PARCEL-ID 18-047-0300.000 D9-19-88 17.79 BURD, DALE L. RT. 2, BOX 266A PROCICRVILLE, OHIO 45669-00 PARCEL-ID 18-047-0400.000 D9-19-88 17.79 WOODYARD, DAVID A., KAREN M., S TOMBLIN, BARBARA RT. 4 BOX 465 A PROCTORVILLE, OHIO 45669 PARCEL-ID 18-047-0500.000 WCODYARD, DAVID A., KAREN M., S TOMBLIN, BARBARA RT. 4 BOX 465 A PROCTORVILLE, OHIO 45669 PARCEL-ID 18-047-0500.000 WCODYARD, DAVID A., KAREN M., S TOMBLIN, BARBARA RT. 4 BOX 465 A PROCTORVILLE, OHIO 45669 PARCEL-ID 18-047-0600.000 FULLER, RUSSELL, JENKINS ROBERT LEE & ERNEST FULLER JR RT. 1 BOX 631 PROCTORVILLE, OHIO PARCEL-ID 18-047-0700.000 FULLER, RUSSELL, JENKINS ROBERT LEE & ERNEST FULLER JR RT. 1 BOX 631 PROCTORVILLE, OHIO PARCEL-ID 18-047-0700.000 FULLER, RUSSELL, JENKINS ROBERT LEE & ERNEST FULLER JR RT. 1 BOX 631 PROCTORVILLE, OHIO PARCEL-ID 18-047-0800.000	TAX DISTRICT 1 LAND 1M -00-00 182 0000.00A 1,050 -00-00 183 0000.00A 1,050 -00-00 184 0000.00A 1,050 -00-00 185 0000.00A 1,050 -00-00 187 0000.00A 1,050	CARDNER TERP RES USE CO 00 GARDNER TERP RES USE CO 00	COUNTY REAL FAIRL AND S CODE 500 1,050 1,050 1,050 1,050 1,050 CACE 500 1,050 CACE 500 1,050 CACE 500 1,050 CACE 500 1,050 CACE 500 CACE 5	ESTATE TAXES A	ND SPECIAL ASSE	SSMENTS	01/20	89	PAGE NO	2611 C.D.	UFUO
A/R RED FACTOR 04.0546 OTH RED FACTOR 05.2538 OWNER'S NAME MAILING ADDRESS 09-19-88 17.79 BURD, DALE L. RT. 2, BOX 266A PROCICRVILLE, OHIO 45669 PARCEL-ID 18-047-0300.000 09-19-88 17.79 BURD, DALE L. RT. 2, BOX 266A PROCICRVILLE, OHIO 45669-00 PARCEL-ID 18-047-0400.000 09-19-88 17.79 WOODYARD, DAVID A., KAREN M., S TOMBLIN, BARBARA RT. 4 BOX 465 A PROCTORVILLE, OHIO 45669 PARCEL-ID 18-047-0500.000 WOODYARD, DAVID A., KAREN M., S TOMBLIN, BARBARA RT. 4 BOX 465 A PROCTORVILLE, OHIO 45669 PARCEL-ID 18-047-0600.000 FULLER, RUSSELL, JENKINS ROBERT LEE & ERNEST FULLER JR RT. 1 BOX 631 PROCTORVILLE, OHIO PARCEL-ID 18-047-0800.000 FULLER, RUSSELL, JENKINS ROBERT LEE & ERNEST FULLER JR RT. 1 BOX 631 PROCTORVILLE, OHIO PARCEL-ID 18-047-0800.000 FULLER, RUSSELL, JENKINS ROBERT LEE & ERNEST FULLER JR RT. 1 BOX 631 PROCTORVILLE, OHIO PARCEL-ID 18-047-0800.000 FULLER, RUSSELL, JENKINS ROBERT LEE & ERNEST FULLER JR RT. 1 BOX 631 PROCTORVILLE, OHIO PARCEL-ID 18-047-0800.000	TAX DISTRICT 1 LAND 1M -00-00 182 0000.00A 1,050 -00-00 183 0000.00A 1,050 -00-00 184 0000.00A 1,050 -00-00 185 0000.00A 1,050 -00-00 187 0000.00A 1,050 -00-00 187 0000.00A 1,050	CARDNER TERP RES USE CO 00 GARDNER TERP RES USE CO 00	COUNTY REAL FAIRL AND S DTAL VALUE CODE 500 1,050 1,050 1,050 CACE 500 1,050 CACE 500 1,050 CACE 500 1,050 CACE 500 1,050 CACE 500 CACE 50	ESTATE TAXES A	ND SPECIAL ASSE	SSMENTS	01/20	89	PAGE NO	2611 C.D.	UFUO
A/R RED FACTOR 04.0546 OTH RED FACTOR 05.2538 OWNER'S NAME MAILING ADDRESS D9-19-88 17.79 BURD, DALE L. RT. 2, BOX 266A PROCICRVILLE, OHIO 45669 PARCEL-ID 18-047-0300.000 D9-19-88 17.79 BURD, DALE L. RT. 2, BOX 266A PROCICRVILLE, OHIO 45669-00 PARCEL-ID 18-047-0400.000 D9-19-88 17.79 WOODYARD, DAVID A., KAREN M., S TOMBLIN, BARBARA RT. 4 BOX 465 A PROCTORVILLE, OHIO 45669 PARCEL-ID 18-047-0500.000 WOODYARD, DAVID A., KAREN M., S TOMBLIN, BARBARA RT. 4 BOX 465 A PROCTORVILLE, OHIO 45669 PARCEL-ID 18-047-0500.000 WOODYARD, DAVID A., KAREN M., S TOMBLIN, BARBARA RT. 4 BOX 465 A PROCTORVILLE, OHIO 45669 PARCEL-ID 18-047-0600.000 FULLER, RUSSELL, JENKINS ROBERT LEE & ERNEST FULLER JR RT. 1 BOX 631 PROCTORVILLE, OHIO PARCEL-ID 18-047-0800.000 FULLER, RUSSELL, JENKINS ROBERI LEE & ERNEST FULLER JR RT. 1 BOX 631 PROCTORVILLE, OHIO PARCEL-ID 18-047-0800.000 FULLER, RUSSELL, JENKINS ROBERI LEE & ERNEST FULLER JR RT. 1 BOX 631 PROCTORVILLE, OHIO PARCEL-ID 18-047-0800.000 MONTROSO, ERNEST AND FREDA 7945 RACE ROAD N. RIGEVILLE, CHIO 44039 PARCEL-ID 18-047-0900.000	TAX DISTRICT 1 LAND 1M -00-00 182 0000.00A 1,050 -00-00 183 0000.00A 00 1,050 -00-00 184 0000.00A 1,050 -00-00 185 0000.00A 1,050 -00-00 187 0000.00A 1,050 -00-00 187 0000.00A 1,050 -00-00 187 0000.00A 1,050	CARDNER TERP RES USE CO 00 GARDNER TERP	COUNTY REAL FAIRL AND S DE 500 1,050 1,050 1,050 1,050 1,050 CACE 500 1,050 CACE 500 1,050 CACE 500 1,050 CACE 500 1,050 CACE 500 CACE 500	ESTATE TAXES A	ND SPECIAL ASSE	SSMENTS	01/20	89	PAGE NO	2611 C.D.	UFUO
A/R RED FACTOR 04.0546 OTH RED FACTOR 05.2538 OWNER'S NAME MAILING ADDRESS D9-19-88 17.79 SURD, DALE L. RT. 2, BOX 266A PROCTCRVILLE, OHIO 45669 PARCEL-ID 18-047-0300.000 D9-19-88 17.79 SURD, DALE L. RT. 2, BOX 266A PROCTCRVILLE, OHIO 45669-00 PARCEL-ID 18-047-0400.000 D9-19-88 17.79 MOODYARD, DAVID A., KAREN M., S TOMBLIN, BARBARA RT. 4 BOX 465 A PROCTORVILLE, OHIO 45669 PARCEL-ID 18-047-0500.000 MCODYARD, DAVID A., KAREN M., S TOMBLIN, BARBARA RT. 4 BOX 465 A PROCTORVILLE, OHIO 45669 PARCEL-ID 18-047-0500.000 FULLER, RUSSELL, JENKINS ROBERT LEE & ERNEST FULLER JR RT. 1 BOX 631 PROCTORVILLE, OHIO PARCEL-ID 18-047-0700.000 FULLER, RUSSELL, JENKINS ROBERT LEE & ERNEST FULLER JR RT. 1 BOX 631 PROCTORVILLE, OHIO PARCEL-ID 18-047-0700.000 FULLER, RUSSELL, JENKINS ROBERT LEE & ERNEST FULLER JR RT. 1 BOX 631 PROCTORVILLE, OHIO PARCEL-ID 18-047-0800.000 MONTROSO, ERNEST AND FREDA 7945 RACE ROAD N. RIDGEVILLE, OHIO 44039 PARCEL-ID 18-047-0900.000	TAX DISTRICT 1 LAND 1M -00-00 182 0000.00A 1,050 -00-00 183 0000.00A 00 1,050 -00-00 184 0000.00A 1,050 -00-00 185 0000.00A 1,050 -00-00 187 0000.00A 1,050 -00-00 187 0000.00A 1,050 -00-00 187 0000.00A 1,050	CARDNER TERP RES USE CO 00 GARDNER TERP RES USE CO 00	COUNTY REAL FAIRL AND S DE 500 1,050 1,050 1,050 1,050 1,050 CACE 500 1,050 CACE 500 1,050 CACE 500 1,050 CACE 500 1,050 CACE 500 CACE 500	ESTATE TAXES A	ND SPECIAL ASSE	SSMENTS	01/20	89	PAGE NO	2611 C.D.	UFUO
A/R RED FACTOR 04.0546 OTH RED FACTOR 05.2538 OWNER'S NAME MAILING ADDRESS D9-19-88 17.79 BURD, DALE L. RT. 2, BOX 266A PROCTCRVILLE, OHIO 45669 PARCEL-ID 18-047-0300.000 D9-19-88 17.79 BURD, DALE L. RT. 2, BOX 266A PROCTCRVILLE, OHIO 45669-00 PARCEL-ID 18-047-0400.000 D9-19-88 17.79 WOODYARD, DAVID A., KAREN M., A TOMBLIN, BARBARA RT. 4 BOX 465 A PROCTORVILLE, OHIO 45669 PARCEL-ID 18-047-0500.000 MCODYARD, DAVID A., KAREN M., A TOMBLIN, BARBARA RT. 4 BOX 465 A PROCTORVILLE, OHIO 45669 PARCEL-ID 18-047-0500.000 FULLER, RUSSELL, JENKINS ROBERT LEE & ERNEST FULLER JR RT. 1 BOX 631 PROCTORVILLE, OHIO PARCEL-ID 18-047-0700.000 FULLER, RUSSELL, JENKINS ROBERT LEE & ERNEST FULLER JR RT. 1 BOX 631 PROCTORVILLE, OHIO PARCEL-ID 18-047-0700.000 MONTROSO, ERNEST AND FREDA 7945 RACE ROAD N. RIDGEVILLE, OHIO 44039 PARCEL-ID 18-047-0900.000	TAX DISTRICT LAND IM -00-00 182 0000.00A 1,050 -00-00 183 0000.00A 1,050 -00-00 184 0000.00A 1,050 -00-00 185 0000.00A 1,050 -00-00 187 0000.00A 1,050 -00-00 187 0000.00A 1,050 -00-00 187 0000.00A 1,050	CARDNER TERP RES USE CC 00 GARDNER TERP	COUNTY REAL         FAIRL AND         FAIRL AND         STAL VALUE         CACE         DDE         SODE	ESTATE TAXES A	ND SPECIAL ASSE	SSMENTS	01/20	89	PAGE NO	2611 C.D.	UFUO
A/R RED FACTOR 04.0546 OTH RED FACTOR 05.2538 OWNER'S NAME MAILING ADDRESS D9-19-88 17.79 BURD, DALE L. RT. 2, BOX 266A PROCTCRVILLE, OHIO 45669 PARCEL-ID 18-047-0300.000 D9-19-88 17.79 BURD, DALE L. RT. 2, BOX 266A PROTCRVILLE, OHIO 45669-00 PARCEL-ID 18-047-0400.000 D9-19-88 17.79 WOODYARD, DAVID A., KAREN M., & TOMBLIN, BARBARA RT. 4 BOX 465 A PROCTORVILLE, OHIO 45669 PARCEL-ID 18-047-0500.000 WCODYARD, DAVID A., KAREN M., & TOMBLIN, BARBARA RT. 4 BOX 465 A PROCTORVILLE, OHIO 45669 PARCEL-ID 18-047-0500.000 WCODYARD, DAVID A., KAREN M., & TOMBLIN, BARBARA RT. 4 BOX 465 A PROCTORVILLE, OHIO 45669 PARCEL-ID 18-047-0600.000 FULLER, RUSSELL, JENKINS ROBERT LEE & ERNEST FULLER JR RT. 1 BOX 631 PROCTORVILLE, OHIO PARCEL-ID 18-047-0700.000 FULLER, RUSSELL, JENKINS ROBERT LEE & ERNEST FULLER JR RT. 1 BOX 631 PROCTORVILLE, OHIO PARCEL-ID 18-047-0800.000  MONTROSO, ERNEST AND FREDA 7945 RACE ROAD N. RIDGEVILLE, OHIO 44039 PARCEL-ID 18-047-0900.000  MONTROSO, ERNEST AND FREDA 7945 RACE ROAD N. RIDGEVILLE, OHIO 44039 PARCEL-ID 18-047-0900.000  MONTROSO, ERNEST AND FREDA 7945 RACE ROAD N. RIDGEVILLE, OHIO 44039 PARCEL-ID 18-047-1000.000  MONTROSO, ERNEST AND FREDA 7945 RACE ROAD N. RIDGEVILLE, OHIO 44039 PARCEL-ID 18-047-1000.000	TAX DISTRICT LAND IM LAND IM -00-00 1 82 0000.00A 1,050 -00-00 1 83 0000.00A 1,050 -00-00 1 84 0000.00A 1,050 -00-00 1 85 0000.00A 1,050 -00-00 1 85 0000.00A 1,050 -00-00 1 87 0000.00A 1,050 -00-00 1 87 0000.00A 530 -00-00 190 0000.00A	CARDNER TERP RES USE CO 00 GARDNER TERP RES USE CO	COUNTY REAL         FAIRL AND         FAIRL AND         STAL VALUE         DTAL VALUE         CODE       500         I, 050         I, 050         I, 050         RACE       500         I, 050       1,050         RACE       500         I, 050       530         RACE       500         Sao       530         RACE       500         Sao       530         RACE       500         Sao       530	ESTATE TAXES A	ND SPECIAL ASSE	SSMENTS	01/20	89	PAGE NO	2611 C.D.	UFUO
A/R RED FACTOR 04.0546 OTH RED FACTOR 05.2538 OWNER'S NAME MAILING ADDRESS D9-19-88 17.79 BURD, DALE L. RT. 2, BOX 266A PROCTCRVILLE, OHIO 45669 PARCEL-ID 18-047-0300.000 D9-19-88 17.79 BURD, DALE L. RT. 2, BOX 266A PROTCRVILLE, OHIO 45669-00 D9-19-88 17.79 WOOD YARD, DAVID A., KAREN M., & TOMBLIN, BARBARA RT. 4 BOX 465 A PROCTORVILLE, OHIO 45669 PARCEL-ID 18-047-0500.000 WCODYARD, DAVID A., KAREN M., & TOMBLIN, BARBARA RT. 4 BOX 465 A PROCTORVILLE, OHIO 45669 PARCEL-ID 18-047-0500.000 WCODYARD, DAVID A., KAREN M., & TOMBLIN, BARBARA RT. 4 BOX 465 A PROCTORVILLE, OHIO 45669 PARCEL-ID 18-047-0600.000 FULLER, RUSSELL, JENKINS ROBERT LEE & ERNEST FULLER JR RT. 1 BOX 631 PROCTORVILLE, OHIO PARCEL-ID 18-047-0700.000 FULLER, RUSSELL, JENKINS ROBERT LEE & ERNEST FULLER JR RT. 1 BOX 631 PROCTORVILLE, OHIO PARCEL-ID 18-047-0700.000 FULLER, RUSSELL, JENKINS ROBERT LEE & ERNEST FULLER JR RT. 1 BOX 631 PROCTORVILLE, OHIO PARCEL-ID 18-047-0800.000 MONTROSO, ERNEST AND FREDA 7945 RACE ROAD N. RIDGEVILLE, OHIO 44039 PARCEL-ID 18-047-0900.000 MONTROSO, ERNEST AND FREDA 7945 RACE ROAD N. RIDGEVILLE, OHIO 44039 PARCEL-ID 18-047-1000.000 MONTROSO, ERNEST AND FREDA 7945 RACE ROAD N. RIDGEVILLE, OHIO 44039 PARCEL-ID 18-047-0900.000 MONTROSO, ERNEST AND FREDA 7945 RACE ROAD N. RIDGEVILLE, OHIO 44039 PARCEL-ID 18-047-1000.000	TAX DISTRICT LAND LAND IM -00-00 182 0000.00A 1,050 -00-00 183 0000.00A 1,050 -00-00 185 0000.00A 1,050 -00-00 185 0000.00A 1,050 -00-00 187 0000.00A 1,050 -00-00 187 0000.00A 1,050 -00-00 187 0000.00A 1,050 -00-00 187 0000.00A 1,050	CARDNER TERP RES USE CO 00 GARDNER TERP RES USE CO 00	COUNTY REAL         FAIRL AND         FAIRL AND         STAL VALUE         CACE         SODE         SOOE         SOO	ESTATE TAXES A	ND SPECIAL ASSE	SSMENTS	01/20	89	PAGE NO	2611 C.D.	UFUO
A/R RED FACTOR 04.0546 OTH RED FACTOR 05.2538 OWNER'S NAME MAILING ADDRESS D9-19-88 17.79 BURD, DALE L. RT. 2, BOX 266A PROCTCRVILLE, OHIO 45669 PARCEL-ID 18-047-0300.000 D9-19-88 17.79 BURD, DALE L. RT. 2, BOX 266A PROCTCRVILLE, OHIO 45669-00 PARCEL-ID 18-047-0400.000 D9-19-88 17.79 WOODYARD, DAVID A., KAREN M., G TOMBLIN, BARBARA RT. 4 BOX 465 A PROCTORVILLE, OHIO 45669 PARCEL-ID 18-047-0500.000 MCODYARD, DAVID A., KAREN M., G TOMBLIN, BARBARA RT. 4 BOX 465 A PROCTORVILLE, OHIO 45669 PARCEL-ID 18-047-0500.000 FULLER, RUSSELL, JENKINS ROBERT LEE & ERNEST FULLER JR RT. 1 BOX 631 PROCTORVILLE, OHIO PARCEL-ID 18-047-0700.000 FULLER, RUSSELL, JENKINS ROBERT LEE & ERNEST FULLER JR RT. 1 BOX 631 PROCTORVILLE, OHIO PARCEL-ID 18-047-0700.000 FULLER, RUSSELL, JENKINS ROBERT LEE & CHNEST FULLER JR RT. 1 BOX 631 PROCTORVILLE, OHIO PARCEL-ID 18-047-0700.000 MONIROSO, ERNEST AND FREDA 7945 RACE ROAD N. RIDGEVILLE, OHIO 44039 PARCEL-ID 18-047-0900.000 MONIROSO, ERNEST AND FREDA 7945 RACE ROAD N. RIDGEVILLE, OHIO 44039 PARCEL-ID 18-047-0900.000 MONIROSO, ERNEST AND FREDA 7945 RACE ROAD N. RIDGEVILLE, OHIO 44039 PARCEL-ID 18-047-0900.000 MONIROSO, ERNEST AND FREDA 7945 RACE ROAD N. RIDGEVILLE, OHIO 44039 PARCEL-ID 18-047-0900.000	TAX DISTRICT LAND LAND IM -00-00 1 82 0000.00A 1,050 -00-00 1 83 0000.00A 1,050 -00-00 1 84 0000.00A 1,050 -00-00 1 85 0000.00A 1,050 -00-00 1 87 0000.00A 1,050 -00-00 1 87 0000.00A 1,050 -00-00 1 87 0000.00A 1,050 -00-00 1 89 0000.00A 530 -00-00 190 0000.00A	CARDNER TERP RES USE CO 00 GARDNER TERP	COUNTY REAL         FAIRL AND         FAIRL AND         STAL VALUE         DTAL VALUE         CODE       500         I, 050         I, 050         RACE       500         I, 050       1, 050         RACE       500         I, 050       530         RACE       500         S30       530         RACE       500	ESTATE TAXES A	ND SPECIAL ASSE	SSMENTS	01/20	89	PAGE NO	2611 C.D.	UFUO

-

TAX RATE 37:10 A/R RED FACTOR 04.0546	LAWRENCE	GENERAL	TAX LIST AN	D DUPLICATE OF REAL	AND PUBLIC U	TILITY PROPERTY	ТАХ	YEAR 1988	
OTH RED FACTOR 05.2538	TAX DISTRICT	DESCRIPTION	FAIRLAND S		DECEMBER	01/	20/89 INTEREST PAG		
MAILING ADDRESS	LAND IM	PROVEMENTS T	OTAL VALUE	TAXES CHARGED	TAXES	PENALTY JUNE TAXES	PENALTY DELING	AL C.D.	мемо
PROCTORVILLE, OHIO PARCEL-ID 18-047-1200.000	960	00	960						
JENKINS, JESSE & MAXINE RT.2 BOX 79 PROCTORVILLE, OH.	-00-00 192	GARDNER TER RES USE C	RACE	••••••••	••••••	••••••	•••••••••	•••••	
PARCEL-10 18-047-1300.000	1,050								
JENKINS, JESSE & MAXINE RT.2 BOX 79 PROCTORVILLE, DH.	-00-00 193	GARDNER TER RES USE C	RACE			••••••	••••••••••••••••	•••••	
	1,010		1,010						
HEINZ, MEREDITH AND BETH	-00-00 194 0000.00A	GARDNER TER	RACE	••••••••••••••••••••••	•••••••	••••••	••••••••	•••••	
PARCEL-ID 18-047-1500.000	1,050								
P. C. BOX 678 PROCTORVILLE, OHIO 45669	-00-00 195	GARDNER TER RES USE C	RACE		••••••	••••••	•••••••••••••••••••••••••••••••••••••••	•••••	
PARCEL-IC 18-047-1600.000	1,330		1,330						
P.C. BOX 678 PROCTORVILLE, OHIO 45669	-00-00 196 0000.00A	GARDNER TER	RACE		••••••		•••••••••••••••••••••••••••••••••••••••	•••••	
PARCEL-ID 18-047-1700.000			1,330						
FULLER, BARBARA LOU &ERNEST JR RT. 2 BOX 84 PROCTORVILLE, OHIO 45669	-00-00 197	RES USE C	RACE ODE 500 1,290					••••••	
FULLER, BARBARA LOU &ERNEST JR RT. 2 BOX 84	-00-00 198	GARDNER TER	RACE		••••••••			•••••	
PROCTORVILLE, OHIO 45669	0000.00A 1,250	RES USE C	1,250						
FULLER, BARBARA LOU & ERNEST JR RT. 2 BOX 84	-00-00 199		RACE		••••••	•••••	•••••••	•••••	
PROCTORVILLE, OHIO 45669 PARCEL-ID 18-048-0200.000	2,090	00	2,090						
RAMEY, LEWIE & MARJORIE MAE RT. 2 BOX 153	-00-00 1 B	ELLE COURT S	UBDIV.	•••••	••••••	•••••	••••		
PROCTORVILLE, OHIO PARCEL-ID 18-048-0400.000	0000.00A 1,850 HOMESITE VAL	RES USE C 9,760	11,610						
FLAUGHER, EARL A. & BONNIE JUN	1,850	9,760	11,610						
RT. 2 BOX 189 PROCTORVILLE, OHIO 45669-000	NO. 1	RES USE C							
()								۹	
auto									
	LAWRENCE TAX DISTRICT	18-ROME TWP-	COUNTY REAL	D DUPLICATO OF REAL L ESTATE TAXES AND S • D•	SPECIAL ASSES	SMENTS 01/2	INTEREST F 20/89 PAGE	ENO 2613	
OWNER'S NAME MAILING ADDRESS	LAND IM	DESCRIPTION	OTAL VALUE	TAXES CHARGED	DECEMBER TAXES	PENALTY JUNE TAXES	PENALTY DELING	AL C.D. DATE	мемо
PARCEL-ID 18-048-0500.000		10,770 LUE LISTED B 10,770	12,460 ELOW 12,460						
SMITH, JAY ALLEN & CAREY, KIMLEY		ELLE COURT S			•••••••				
RT. 2 BOX 155 PROCTORVILLE, OHIO 45669-000 PARCEL-ID 18-048-0600.000	0000.00A 0 2,250	RES USE C	14,150				0.69		
		LUE LISTED B 11,900							

SMITH, JAY ALLEN & CAREY, KIMLUNION ROME SUB SEWER ASSESSMEN EY RT 2 BOX 155 RES USE CODE 500 . 

RT 2 BOX 155	RES USE CODE	500			
PROCTORVILLE, OHIO 45669 ARCEL-ID 18-048-0600.222	00 00	00			
HOMPSON, DONALD R & KAREN E ROUTE 2 BOX 157	LOT 4 BELLE CT. S.D. #1 RES USE CODE				
PROCTORVILLE, OHIO 45669 PARCEL-ID 18-048-0700.000					
07-05-88 TRNSF FROM 18-048-070	0.000 THOMPSON, JAY GOULD &	NEL			
				••••••	
HOMPSON, JAY GOULD & NELTHA RT. 2 BOX 382	LOT 4 BELLE CT. S.D. #1 RES USE CODE	510			
RT. 2 BOX 382 PROCTORVILLE, OHIO 45669 ARCEL-ID 18-048-0700.000	00 00	00			
7-05-88 TRNSF TO 18-048-070	0.000 THOMPSON, DONALD R &	KARE			
				• • • • • • • • • • • • • • • • • • • •	
DWARDS, ROGER FORD & SUE ELLE	-00-00 5 BELLE COURT SUBDIV	•			
002 PROCTORVILLE, OHIO	NO. 1 0000.00A RES USE CODE				
PARCEL-ID 18-048-0800.000					
	2,250 11,110 13, HOMESITE VALUE LISTED BELOW				
	2,250 11,110 13,	360			
JONES, LARRY NEAL & PAMELA LYN	-00-00 6 BELLE COURT SUBDIV				
N	ND. 1 0000.00A RES USE CODE				
RT. 2 BOX 160 PROCTORVILLE, OHIO 45669					
\$58.900 SALE ON 6/10/85	2,250 18,660 20,	910			
PARCEL- ID 18-048-0900.000	HOMESITE VALUE LISTED BELOW 2,250 18,660 20,	910			
ROUSH, JCHN A. SR. & IDA L.	-00-00 7 BELLE COURT SUBDIV	•			
RT. 2 BOX 161 PROCTORVILLE, OHIO 45669	0000.00A RES USE CODE	510			
PARCEL-ID 18-048-1000.000	2,540 15,000 17,	540	a second and the second se		
	HOMESTTE VALUE LISTED BELOW			and the second s	
	2,540 15,000 17,	540			
	-00-00 8 BELLE COURT SUBDIV				
CURTIS, BOBBY M. & BETTY D. RT. 2 BOX 163	ND. 1				
				State State State	
	Automatical States and				

-

OTH RED FACTOR 05-2538 OWNER'S NAME	TAX DISTRICT		REAL ESTATE TAXES AND SP	LOIAL ASSES			EST RATE PAGE NO 2614	
OWNER'S NAME MAILING ADDRESS	LAND	DESCRIPTION IMPROVEMENTS TOTAL VALUE	TAXES CHARGED	DECEMBER TAXES	PENALTY JI		TOTAL C.D. ELINQUENT DATE MEN	EMO
PROCTORVILLE, OHIO 45669-00 ARCEL-ID 18-048-1100.000	00 0000.00A	A RESUSE CODE 510	0					
	2,540 HOMESITE V	VALUE LISTED BELOW						
HEELER, WILLIAM P. & LORETT	A -00-00 9	9 BELLE COURT SUBDIV.	·······					
RT. 2 PROC., OHIO 45669 ARCEL-ID 18-048-1200.000	NU. 1 0000.00A		0					
		VALUE LISTED BELOW						
ERGUSON, MARK A. & REBECCA	2,540 S00-00 10							
RT. 2 BOX 166 PROCTORVILLE, OHIO 45669-00 ARCEL-ID 18-048-1300.000	-NO. 1		0					
NGCL ID IO OIL		VALUE LISTED BELOW	Mark N. tor	nauma	-			
STEP, ALLAN & MARCELLA G.	2,540	0 12,140 14,680		guin				
022 C/O TRANSAMERICA	•NO• 1 0000.00A		0					
REAL ESTATE TAX SERVICE 5600 BUSCH BLVD,SUITE 221 COLUMBUS. OHIO 43229	2,540 HOMESITE V							
ARCEL-ID 18-048-1400.000	2,540	0 16,590 19,130	د					
CHNEIDER, DAVID A. AND MELIN G. RT 2 BCX 176	ND -00-00 LO BELLE COUR 0000.00A	JRT SUB DIV NO 1						
PROCTORVILLE, DHID 45669 ARCEL-ID 18-048-15 CO.000	2,540							
ENKINS, PAUL EDWARD & JANICE		13 BELLE COURT SUBDIV					••••••	
OME MCRTGAGE, INC. 006 2/0 TICOR REALTY TAX SERVICE			A PROPERTY AND A PROP					
24650 CENTER RIDGE RD. SUITE 245	2,540 HOMESITE V	VALUE LISTED BELOW						
ARCEL-ID 18-048-1600.000	620 2,540		/					
ILLER, WILLIAM L. 020 PROC., OHIO	-00-00 14 •NO• 1 0000•00A	A RES USE CODE 510						
PROC., OHIO ARCEL-ID 18-048-1700.000	2,540	11,740 14,280						
	HOMESITE V 2,540	VALUE LISTED BELOW 11,740 14,280	0					
CCLURE, GIRRARD C. R. 2 BOX 173	•NO. 1	15 BELLE COURT SUBDIV	P.O. Box1688 Loganwik 250	Los Cer	t.			
PROCTORVILLE, OHIO 45669-00 ARCEL-ID 18-048-1800.000	00 0000.00A 2,540		NONAICA D. LIVEN	llure -	+			
		VALUE LISTED BELOW						
	••••••			•••••				
A CASE OF COM								
			•					
1000								
TAX RAT	LAWRENCE		AND DUPLICA OF REAL A		SSMENTS	INTERES	AX YEAR 1988	
OTH RED FACTOR 05.2538	TAX DISTRICT		D S.D.	DEGENOED	C	01/20/89 P	PAGE NO 2615	
OWNER'S NAME MAILING ADDRESS	LAND	DESCRIPTION	TAXES CHARGED	DECEMBER TAXES	PENALTY TA	AXES PENALTY DEL	TOTAL C.D. MEMO	0
BRAMMER, ROBERT PAUL & AUGUS	STE -00-00 16	6 BELLE COURT SUBDIV						
RT. 2, NO. 16, BELLE CT. PROC., OHIO	0000.00A							
PARCEL-ID 18-049-0100.000	2,030 HOMESITE V 2,030	VALUE LISTED BELOW						
BURC GAM, VIRGIL	-00-00 17	17 BELLE COURT SUBDIV	/-			•••••		
RT. 2 BOX 172 PROCTORVILLE, OHIO PARCEL-ID 18-049-0200.000	• ND. 1 0000.00A		A THE REPORT OF A DESCRIPTION					
			0		CONTRACTOR OF			
	2,940 HOMESITE V 2,940	VALUE LISTED BELOW						

AUNDERS, LENORE D 013	-00-00 18 BELLE COURT SUBDIV .NO. 1	Assess and the second	up.	
C/O CITYFED MORTGAGE COMPANY ATTM TAX DEPARTMENT	0000.00A RES USE CODE 510 2,940 8,840 11,780	DAVID G. + Cheryl	J. Walker	
SPRINGFIELD, OHIO 45501	HOMESITE VALUE LISTED BELOW 2,940 8,840 11,780			 
EMLEY, BILLY JOE	-00-00 19 BELLE COURT SUBDIV .NO. 1			
PROC OHIO	0000.00A RES USE CODE 510 2,940 10,870 13,810			
ARCEL-ID 18-049-0400.000	HOMESITE VALUE LISTED BELOW 2,940 10,870 13,810			 
LAZER, CLEDA C/O CLEDA BLAZER	-00-00 20 BELLE COURT SUBDIV .NO. 1			
RT.2 BOX 167	0000.00A RES USE CODE 510			
ARCEL-ID 18-049-0500.000	2,940 11,040 13,980			 
ESER, STAN A & EDNA E	-00-00 21 BELLE COURT SUBDIV NO. 1			
ATTM TAX DEPARTMENT	2,940 12,870 15,810			
ARCEL-ID 18-049-0600.000	2,940 12,010 19,010			 
022	-00-00 22 BELLE COURT SUBDIV .ND. 1 0000.00A RES USE CODE 510			
C/O TRANSAMERICA REAL ESTATE TAX SERVICE 6600 BUSCH BLVD, SUITE 221	2,940 12,170 15,110			
COLUMBUS. 0HIO 43229	HOMESITE VALUE LISTED BELOW 2.940 12,170 15,110			 
OLTER, JANEL P.	-00-00 25 02222 0000		-	
C/O TRANSAMERICA REAL ESTATE TAX SERVICE 6600 BUSCH BLVD, SUITE 221 COLUMBUS. OHIO 43229	•NO. 1 0000.00A RES USE CODE 510 2,940 10,110 13,050	BERNAUL C. + JULIN I. W	chols	

Ale Lie State - March 100         Ale Court 1000000000000000000000000000000000000	OWNER'S NAME MAILING ADDRESS	LAND	DESCRIPTION IMPROVEMENTS TOTAL VALUE	TAXES CHARGED	DECEMBER TAXES	PENALTY	01/20/ JUNE TAXES	PENALTY	PAGE NO	C.D.	мемо
11.1.4. DOL 10.4. AND ALLY AND ALL	RCEL-ID 18-049-0800-000								DELINGUENT	UATE	
No. 100 11 11 11 11 11 11 11 11 11 11 11 11								153572	10000		and the second second
Decide 11.12. Decide 5550         000.000         RES USE CODE 510         RES USE CODE 510           State And ULLS DUCK 5550         2490.0 15.200         10.200         10.200         10.200           State And ULLS DUCK 5550         2490.0 15.200         10.200         10.200         10.200           State And ULLS DUCK 5550         10.200         10.200         10.200         10.200           State And ULLS DUCK 5550         10.100         10.200         10.200         10.200           State And Duck 500         10.200         10.200         10.200         10.200           State And Duck 500	1. Z DUA 190	-00-00 24	A BELLE COURT SUBDIV						• • • • • • • • • • • • •		•
1         2.490         15.200         16.420           1         15.200         16.240         15.200         16.240           1         100.000         15.200         16.240         10.200           1         100.000         MESUBE COST SUBJECT         10.200         10.200           1         100.000         MESUBE COST SUBJECT         10.200         10.200           1         1.200         10.200         NESUBE COST SUBJECT         10.200           1         1.200         10.200         NESUBE COST SUBJECT         10.200           1         1.200         1.200         10.200         NESUBE COST SUBJECT         10.200           1         1.200         1.200         1.200         1.200         1.200         1.200           1         1.200         1.200         1.200         1.200         1.200         1.200           1         1.200         1.200         1.200         1.200         1.200         1.200           1         1.200         1.200         1.200         1.200         1.200         1.200           1.200         1.200         1.200         1.200         1.200         1.200         1.200           1.20	ROCTORVILLE, OHIO 45669		RES USE CODE 510			-		-			
2.2790         16,200         16,200         16,200         16,200           1.10100.1010         110,200         10,200         10,200         10,200         10,200           1.10100.1010         110,200         10,200         10,200         10,200         10,200         10,200           1.10100.1010         1.10100         15,500         11,210         10,500         10,100         10,100         10,100           1.10100.1010         1.10100         15,500         11,210         10,100 <td< td=""><td></td><td>2,940</td><td>15,300 18,240</td><td></td><td></td><td></td><td></td><td></td><td></td><td></td><td></td></td<>		2,940	15,300 18,240								
Difference and a set of the set o		2,940						100	Las.		
3-3.02.1.0114         -1000-100.000         FRS 1032 CODE 510         -1000-100.000         FRS 1032 CODE 510           1.1010         1.1000-100.000         FRS 1032 CODE 510         -1000-100.000         FRS 1032 CODE 510           1.1010         1.1000-100.000         FRS 1032 CODE 510         -1000-100.000         FRS 1032 CODE 510           1.1010         1.1000-100.000         FRS 1032 CODE 510         -1000-100.000         FRS 1032 CODE 510           1.1010         1.1000-000-000         SR01-FRS 100 E00-00-000         SR01-FRS 100 E00-00-000         SR01-FRS 100 E00-00-000           1.1000-000-000         SR01-FRS 100 E00-00-000         SR01-FRS 100 E00-000         -1000-00 E000         -1000-00 E000           713         000         770         00         770         -100-00 E000           713         00         770         -100-00 E000         -1000-00 E000         -1000-00 E000           713         00         770         -100-00 E000         -1000-00 E000         -1000-00 E000           713         00         770         -1000-000         -1000-000         -1000-000           713         00         770         -100-00 E000         -1000-000         -1000-000           710         00         770         -1000-000         -1000-0	OTHERMAN, DALE & WILHELMINE	-00-00 2									
AR 202 SALE-2 PAGC-2 1029-00       1,810       13,500       17,370         Class B 10-00-1030,000       N.200, 810 CARD 8.4 CAUSH, 810 CAUSH 810 V       0000,000       000       00         ADD, 810 CAUSH 81       0.000,000       SUBLE COURT SUBDIV       0.000,000       000       00         No.7 500 K10-0400,000       N.200,000       SUBLE COURT SUBCIV       0.000,000       000       00         No.7 500 K10       0.000,000       SUBLE COURT SUBDIV       0.000,000       000       00         No.7 500 K10       0.000,000       SUBLE COURT SUBDIV       0.000,000       000       00         SUBLE COURT SUBDIV       0.000,000       SUBLE COURT SUBDIV       0.000,000       000       00         NO.7 500,000       T70       00       770       00       770       00       770         SUBJIVE COURT       0.000,000       RES USE COURS 500       770       00       770       00       770         SUBJIVE COURT       0.000,000       RES USE COURS 500       770       00       770       00       770         SUBJIVE COURT       0.000,000       RES USE COURS 500       770       00       770       00       770         SUBJIVE COURDAU       0.000,000       RES USE COURS 500 <td>54 JULIA DRIVE</td> <td>.NO. 1</td> <td></td> <td></td> <td></td> <td></td> <td></td> <td></td> <td></td> <td></td> <td></td>	54 JULIA DRIVE	.NO. 1									
-12-38 TRASF FROM 19-049-102.000 MIXIN, RICHARD B. L. AUDE T. 2 BOL 14 0000.000 A RES USE CODE S10 000.000 A RES USE CODE S10 0000.000 A RES USE CODE S10 0000.0	48,200 SALE-2 PARC-3/10/86							1	C. C. C.		100000
XXX, RICHARD B. C RAUDELLA						1			1 9		
AGN, RELARD B, C ANDELLA S,DO-D 25 BELLE COURT SUBDIV 11, 2 BOL 154 11, 2 BO	-12-00 TRNSF FRUM 18-049-100	0.000 NI	KON, RICHARD B. & MAUD	E		RATES		10.2.8	14-11-14-1		
1.2 2.02.15*       100.102.4 RES USE CODE S10         0.0 00.003. RES USE CODE S10       00         0.1 2.01.15*       00         0.1 2.01.15*       00         0.1 2.01.15*       00         0.1 2.01.15*       00         0.1 2.01.15*       00         0.1 2.01.15*       00         0.1 2.01.15*       00         0.1 2.01.15*       00         0.1 2.01.15*       00         0.1 2.01.15*       00         0.1 2.01.15*       00         0.1 1.01.15*       00         0.1 1.01.15*       00         0.1 1.01.15*       00         0.1 1.01.15*       00         0.2 1.01.15*       000         0.2 1.01.15*       000         0.2 1.01.15*       000         0.2 1.01.15*       000         0.2 1.01.15*       000         0.3 100.15*       0000         0.3 100.15*       0000         0.3 100.15*       0000         0.3 100.15*       00000         0.3 100.15*       00000         0.3 100.15*       000000         0.3 100.15*       000000         0.4 1000000000       000000000000000000000000000000000000	XON, RICHARD B. & MAUDELLA S	-00-00 2	BELLE COURT SUBDIV	•••••••••••••••••••	••••••						
ULA BOIVE ULA BOIVE STORY SECTOR DITEO CONTROL VIEWS RELE 10 18-069-1000.000 -12-218 FT01 18		•NO. 1						-	-		
COUNT         COUNT         COUNT         COUNT           CALL         COUNT         COUN	ULIA DRIVE							12.8			
-12-98 TPNSF T0 18-049-100 0.00 SHOTHERMAN, DALE & HILHEL 007 007 007 007 007 007 007 00	48,200 SALE-2 PARC-3/10/86	00	00 00	100	-						
Miller Miller Jule       00-00 1 Miller Court Subtry       00000000 Res Subtry       00000000 Res Subtry         Miller Jules Office       00000000 Res Subtry       00000000 Res Subtry       00000000 Res Subtry         Miller Jules Office       00000000 Res Subtry       00000000 Res Subtry       00000000 Res Subtry         Miller Jules Office       00000000 Res Subtry       00000000 Res Subtry       00000000 Res Subtry         Miller Jules Office       00000000 Res Subtry       00000000 Res Subtry       00000000 Res Subtry         Miller Jules Office       00000000 Res Subtry       00000000 Res Subtry       00000000 Res Subtry         Miller Jules Office       00000000 Res Subtry       00000000 Res Subtry       00000000 Res Subtry         Miller Jules Office       00000000 Res Subtry       00000000 Res Subtry       00000000 Res Subtry       00000000 Res Subtry         Miller Street Miller Miller Street Miller Street Miller Miller Street Miller Miller Miller Miller Miller Miller M					Mar Kard						
002       NO.2       No.2       No.2         MECLEVILLE       0000.00.0       RESUSE CODE 500       NO.2         770       00       770       00       770         ALESA: LECOM       NO.2       0000.00.0       RESUSE CODE 500         700       00       770       00       770         ALESA: LECOM       NO.2       0000.00.0       RESUSE CODE 500         710       00       770       00       770         0000.00.0       RESUSE CODE 500       10       10       10         01000.00.0       RESUSE CODE 500       10       10       10       10         022       170       00       770       00       770       10       10       10         024       10000.00.0       RESUSE CODE 500       10       10       10       10       10       10       10       10       10	-12-88 TRNSF TO 18-049-100	0.000 SM	THERMAN, DALE & WILHE	L							
002       NO.2       No.2       No.2         MECLEVILLE       0000.00.0       RESUSE CODE 500       NO.2         770       00       770       00       770         ALESA: LECOM       NO.2       0000.00.0       RESUSE CODE 500         700       00       770       00       770         ALESA: LECOM       NO.2       0000.00.0       RESUSE CODE 500         710       00       770       00       770         0000.00.0       RESUSE CODE 500       10       10       10         01000.00.0       RESUSE CODE 500       10       10       10       10         022       170       00       770       00       770       10       10       10         024       10000.00.0       RESUSE CODE 500       10       10       10       10       10       10       10       10       10	MLEY, BILLY JOE	-00-00 1									
NELLE-10       18-04-120.000       170       00       770       00       770         AFS FL CLESA       -00-00 2 BELLE COURT SUBDIV.       -00-00 3 RES USE CODE 500       -00-00 3 REL 00 5 A SUBT       -00-00 3 REL 00 5 A SUBT         Star, STAN A C EDNA E       -00-00 3 RELLE COURT SUBDIV.       -00-00 3 RELLE COURT SUBDIV.       -00-00 3 RELLE COURT SUBDIV.         00 3 0000 A RES USE CODE 500       770       00       770       00       770         Star, STAN A C EDNA E       -00-00 3 RELLE COURT SUBDIV.       -00-00 3 RELLE COURT SUBDIV.       -00-00 3 RELLE COURT SUBDIV.         00 3 00.00 A RES USE CODE 500       -00-00 3 RELLE COURT SUBDIV.       -00-00 3 RELLE COURT SUBDIV.       -00-00 4 REL COURT SUBDIV.         00 3 00.00 A RES USE CODE 500       -00-00 3 REL USE CODE 500       -00-00 4 RES USE CODE 500       -00-00 4 RES USE CODE 500         00 3 00.00 A RES USE CODE 500       -00-00 5 RELLE COURT SUBDIV.       -00-00 5 RELLE COURT SUBDIV.       -00-00 5 RELLE COURT SUBDIV.         00 4 RES USE CODE 500       -00-00 5 RELLE COURT SUBDIV.       -00-00 5 RELLE COURT SUBDIV.       -00-00 5 RELLE COURT SUBDIV.         00 4 RES USE CODE 500       -00-00 5 RELLE COURT SUBDIV.         00 - 00 - 00 - 00 - 00 - 00 - 00 - 00	002	NO. 2				100					
XXX.N.C.LOW.       JU-00 2 SELLE COURT SUBJIV.         V0. 2. 800 107       NO. 200.000 RES USE CODE 500         V0. 100 000 000 RESULE COURT SUBJIV.       NO. 200.000 RESULE COURT SUBJIV.         V0. 101 NT FED NOT CASE COMPANY.       -00-00 3 SELLE COURT SUBJIV.         V0. 101 NT FED NOT CASE COMPANY.       -00-00 3 SELLE COURT SUBJIV.         V0. 101 NT FED NOT CASE COMPANY.       -00-00 4 SELLE COURT SUBJIV.         V0. 101 NT FED NOT CASE COMPANY.       -00-00 4 SELLE COURT SUBJIV.         V0. 101 NT FED NOT CASE COMPANY.       -00-00 4 SELLE COURT SUBJIV.         V0. 101 NT FED NOT CASE COMPANY.       -00-00 4 SELLE COURT SUBJIV.         V0. 101 NT FED NOT CASE COMPANY.       -00-00 4 SELLE COURT SUBJIV.         V0. 101 NT FED NOT CASE COMPANY.       -00-00 4 SELLE COURT SUBJIV.         V0. 101 NT FED NOT CASE COMPANY.       -00-00 4 SELLE COURT SUBJIV.         V0. TANASMERICA       -00-00 5 SELLE COURT SUBJ					11-200			1839			
AZER, CLEDA       -00-00 2 SELLE COURT SUBDIV.         NO.2       0000.00A       RES USE CODE 500         NO.2       0000.00A       RES USE CODE 500         SEA, STAN A & EDNA E       -00-00 3 SELLE COURT SUBDIV.         NO.2       0000.00A       RES USE CODE 500         SEA, STAN A & EDNA E       -00-00 3 SELLE COURT SUBDIV.         NO.2       0000.00A       RES USE CODE 500         SEA, STAN A & EDNA E       -00-00 3 SELLE COURT SUBDIV.         NO.2       0000.00A       RES USE CODE 500         OT CITYFED MAT COAE COMPANY       0000.00A       RES USE CODE 500         OS ALE-3 PAKC-9/9/105       -00-00 4 SELLE COURT SUBDIV.       000.00A         NO.2       000.00A       RES USE CODE 500       000.00A         SCALLS INFORMED       -00-00 4 SELLE COURT SUBDIV.       000.00A       NO.2         002.000.00A       RES USE CODE 500       000.00A       NO.2       0000.00A         002.00A       RES USE CODE 500       000       000.00A       NO.2       0000.00A         002.00A       RES USE CODE 500       NO.2       0000.00A       NO.2       0000.00A         000.00A       RES USE CODE 500       NO.2       000.00A       NO.2       000.00A         0000.00A       RES USE		110	00 770								
VD CLEON PLACER         ND: 2         ODD: 0.00         RES USE CODE 500           VD CLEON PLACER         0000.000         RES USE CODE 500         770           Stel, STAN & CEDNA E         000-0030         RES USE CODE 500         770           Stel, STAN & CEDNA E         000-0030         RES USE CODE 500         770           Stel, STAN & CEDNA E         000-0030         RES USE CODE 500         770           VD CLEON PLACE         0000-000         RES USE CODE 500         770           VD CLEON PLACE         000-000         RES USE CODE 500         770           VD TAN SARRICA         000-000         RES USE CODE 500         770           VD TA TAN DARRICA         000-000         RES USE CODE 500         770           VD TA TAN SARRICA         000-000         RES USE CODE 500         770           VD TA TAN SARRICA         000-000         RES USE CODE 500         770           VD TAN SARRICA         000-000         RES USE CODE 500         770           VD TAN SARRICA         000-000         RES USE CODE SOO         770           VD TAN SARRICA         000-000         RES USE CODE SOO         770           VD TAN SARRICA         000-000         RES USE CODE SOO         770           VD TAN SARRIE CA <td></td> <td>-00-00 2</td> <td>BELLE COURT SUBDIV.</td> <td>••••••••••••••••••</td> <td>••••••••••</td> <td></td> <td>•••••</td> <td></td> <td></td> <td></td> <td></td>		-00-00 2	BELLE COURT SUBDIV.	••••••••••••••••••	••••••••••		•••••				
NOCTREVILLE, ONIO       45699         TTO       00       770         SER, STAN A E EDNA E       -00-00 3 BELLE COURT SUBDIV.         013       -00-00 3 BELLE COURT SUBDIV.         014       0000.00A       RES USE CODE 500         TTM TAX DEPARTIENT       770       00       770         0000.00A       RES USE CODE 500       770       00         770       00       770       00       770         0000.00A       RES USE CODE 500       770       00       770         0000.00A       RES USE CODE 500       770       00       770         002       0000.00A       RES USE CODE 500       770       00       770         022       0000.00A       RES USE CODE 500       770       00       770         023       0000.00A       RES USE CODE 500       770       770       770       770         024       0000.00A       RES USE CODE 500       770		NO. 2		1							
Start       Control       Set Use Court Subply.       Set Use Court Subply.         003.000       RES USE Court Subply.       003.000       RES USE Court Subply.         003.000       RES USE Court Subply.       000.000       RES USE Court Subply.         003.000       RES USE Court Subply.       000.000       RES USE Court Subply.         003.000       RES USE Court Subply.       000.000       RES USE Court Subply.         003.000       RES USE Court Subply.       000.000       RES USE Court Subply.         002.000       RES USE Court Subply.       000.000       RES USE Court Subply.         002.000       RES USE Court Subply.       000.000       RES USE Court Subply.         002.000       RES USE Court Subply.       000.000       RES USE Court Subply.         002.000       RES USE Court Subply.       000.000       RES USE Court Subply.         003.000       RES USE Court Subply.       000.000       RES USE Court Subply.         003.000       RES USE Court Subply.       000.000       RES USE Court Subply.         003.000       RES USE Court Subply.       000.000       RES USE Court Subply.       Interpretation of the court Subply.         003.000       RES USE Court Subply.       000.000       RES USE Court Subply.       Interpretation of the court subply. <td></td> <td></td> <td>and the second second</td> <td></td> <td></td> <td>1</td> <td>enterin</td> <td></td> <td>-</td> <td></td> <td></td>			and the second			1	enterin		-		
013 013 017 01 CITYFED NG TGAGE COMPANY 01 CITYFED NG TGAGE COMPANY 0		110	00 110								Service States
V0 CTYPED MORTGAGE COMPANY ITM TAX DEPARTMENT 9 MARDER STREET       0000.000 RES USE CODE 500 770       00       770       00       770         V1 MAX DEPARTMENT 9 MARDER STREET       770       00       770       00       770         V1 MAX DEPARTMENT 9 MARDER STREET       770       00       770       00       770         V1 MAX DEPARTMENT 90000.000 A RES USE CODE 500       0000.000 A RES USE CODE 500       0000.000 A RES USE CODE 500       0000.000 A RES USE CODE 500         V2 CTRANSAMERICA 500 BUSCH BLV0 JOUTE 221 770       770       00       770       00       770         REL STATE TAX SERVICE 500 BUSCH BLV0 JOUTE 221 70 TAX HAR ARR BETTY I.       -00-00 5 BELLE COURT SUBDIV.       00       00       00       00         V2 ARA ARR DE DACTOR 0 -0.054 01 HED FARTOR 0 -0.055 CAN DESTREET       COMPART AND DUPLICA DE REAL AND PUBLIC UTILITY PROPERTY TAX HAR ARR DE DACTOR 0 -0.054 TAX DESTREET       TAX HAR ARR DE DACTOR 0 -0.05			BELLE COURT SUBDIV.	•••••••••••••••••	•••••••••••	••••••	•••••	••••••	•••••		••
TIM TAX DEPARTMENT       TTO       00       TTO         WADE STREET       TTO       00       TTO         NO HADE STOLED (0100 - 9550)       TTO       00       TTO         WE, JAPES HILLIAM C VICTORIA       -00-00 4 BELLE COURT SUBDIV.       0000.000 A RES USE CODE 500       0000.000 A RES USE CODE 500         OZZ       0000.000 A RES USE CODE 500       0000.000 A RES USE CODE 500       0000.000 A RES USE CODE 500         ARK, BETTY 1.       -00-00 5 BELLE COURT SUBDIV.       0000.000 A RES USE CODE 500       0000.000 A RES USE CODE 500         ARK, BETTY 1.       -00-00 5 BELLE COURT SUBDIV.       0000.000 A RES USE CODE 500       0000.000 A RES USE CODE 500         ARK, BETTY 1.       -00-00 5 BELLE COURT SUBDIV.       0000.000 A RES USE CODE 500       TTO DO TTO RES COUNTY REAL ESTATE TAXES AND SPECIAL ASSESSMENTS DIZO/P9       TTAX YEAR 1988         OWINGER SAMES       LAMRENCE       GENERAL TAX LIST AND DUPLICATOR PREAL ASSESSMENTS DIZO/P9       INTEREST RATE DIZO/P9       INTEREST RATE DIZO/P9         OWINGER SAMES       LAMRENCE       GENERAL TAX VALUE       TAXES CHARGED       PORALY       INTEREST RATE DIZO/P9         OP CAMERS NAME       DUSO.000 A RES USE CODE 500       TAXES CHARGED       PORALY       INTEREST RATE DIZO/P9         OP CAMERS NAME       DUSO.000 A RES USE CODE 500       TAXES CHARGED       PORALY       I			RES USE CODE 500								
PRINGERELD, OHIO       45501         SOLOBOSALE-3 PARC-6/9705       00-00 4 DELLE COUNT SUBDIV.         NO.2       0000.000 A RES USE CODE 500         SOLOBOSALE-STATE TAX SERVICE       0000.000 A RES USE CODE 500         SOLOBOSALE-STATE TAX SERVICE       770       00         SOLOBOSALE-STATE TAX SERVICE       -00-00 5 PELLE COUNT SUBDIV.       -00-00 5 PELLE COUNT SUBDIV.         ARK. BETTY 1.       -00-00 5 PELLE COUNT SUBDIV.       -00-00 5 PELLE COUNT SUBDIV.         ARK. DETTY 1.       -00-00 5 PELLE COUNT SUBDIV.       -00-00 5 PELLE COUNT SUBDIV.         ARK. DETTY 1.       -00-00 5 PELLE COUNT SUBDIV.       -00-00 5 PELLE COUNT SUBDIV.         OTH RED FACTOR 0-0.054       LAWRENCE IB-ROME TAX DUPLICATE TAXES AND SPECIAL ASSESSMENTS       01/20/89         OVERES MARES       LAWRENCE IB-ROME TAX VALUE       TAXES CHARGED       PENALTY OLINOWIN COLUMN CO	TTM TAX DEPARTMENT			-			193				
RCEL-ID 18-049-1400.000       -00-00 4 BELLE COURT SUBDIV.         NO. 2       0000.00A       RES USE CODE 500         VO TRANSAMERICA       0000.00A       RES USE CODE 500         SCAL ESTAIL TAX SERVICE       0000.00A       RES USE CODE 500         UNUMUS, OHIO 40227       770       00       770         NUMUS, OHIO 40227       -00-00 5 BELLE COURT SUBDIV.       -00-00 5 BELLE COURT SUBDIV.         NUMUS, DECTOR 04-0546       LAWEENCE       CENERAL TAX LIST AND DUPLICA OF REAL AND PUBLIC UTILITY PROPERTY COUNTY REAL ESTATE TAXES AND SPECIAL ASSESSMENTS       01/20/81         NTERESTRATE       DE-ROBE TAME COUNTY REAL ESTATE TAXES AND SPECIAL ASSESSMENTS       01/20/81       TAX YEAR 1980         OUT HOR PACTOR 04-0556       LAWEENCE       COUNTY REAL ESTATE TAXES AND SPECIAL ASSESSMENTS       01/20/81       TAX YEAR 1980         OUT HOR PACTOR 04-05560       NO. 2       COUNTY REAL ESTATE TAXES AND SPEC	PRINGFIELD, OHIO 45501										a starting
ME, JAPES HILLIAM & VICTORIA, 002 ZO TRANSAMERICA       -00-00 4 BELLE COURT SUBDIV. 00.2       -00-00 4 BELLE COURT SUBDIV. 00.00.00A       RES USE CODE 500         MO. 2       0000.00A       RES USE CODE 500       770       00       770         MARK. BETTY 1.       -00-00 5 BELLE COURT SUBDIV.         TAX RAT FOR TO ARK. BETTY 1.       -00-00 5 BELLE COURT SUBDIV.       -00-00 5 BELLE COURT SUBDIV.       -00-00 5 BELLE COURT SUBDIV.         TAX RAT FOR TO OTH RED FACTOR 04.0546 OTH RED FACTOR 04.0546 OTH RED FACTOR 04.0546 OTH RED FACTOR 03.2338       LAWRENCE TAX DISTRICT       GENERAL TAX LIST AND DUPLICATOR FREAL AND PUBLIC UTILITY PROPERTY COUNTY REAL ESTATE TAXES AND SPECIAL ASSESSMENTS 01/20/89       TTAX YEAR 1986 OTH RED FACTOR 04.0546 TAX DISTRICT         09 CAMELOT DR. UNITIONT, N.: VA. 25701-000 REEL-10 18-009-100.000       RES USE CODE 500 TATKGS N/: TK, 4-JOAN C(R. H)CKR/G GE BERNICK (R. H)CKR/G GE TAX DISTRICT       TAXES CHARGED ALL COURT SUBDIV. TO 00 770       TAXES CHARGED ALL GE SUBMENTS 01/20/89       MEMO         09 CAMELOT DR. UNITIONTON, N.: VA. 25701-000 REEL-10 18-049-100.000       NO. 2 0000.00A       RES USE CODE 500 TATKGS N/: TK, 4-JOAN C(R. H)CKR/G GE TO 00 770       MARGARET AND TATKGS COURT SUBDIV. TO 00 770       -00-00 6 BELLE COURT SUBDIV. TAXES PENALTY       N:cho/s FORTORY LLE 0HILO 45669 OD00.00A       RES USE CODE 500 RES USE CODE 500       SARKAG GE COURT SUBDIV. TAXES COUNT SUBDIV. TAXES COURT SUBDIV.       N:cho/s FO				TO VALUE AND							1. 1. 1.
70       TAX SAMERICA BALLESTATE TAX SERVICE 600 BUSCH BLVD, SUITE 221 0000.000       0000.00A       RES USE CODE 500       Image: Control of Contro of Control of Control of C				••••••••••••••••••	••••••		•••••				·
EAL ESTATE TAX SERVICE EAL TAX END SUBJECT TAX EAL TAX LIST AND DUPLICATION FRAL AND PUBLIC UTILITY PROPERTY TAX RATION ARK, BETTY I. -00-00 5 BELLE COURT SUBDIV. TAX RATION ARK, BETTY I. -00-00 5 BELLE COURT SUBDIV. TAX RATION ARK ROLD FACTOR 04.0546 COUNTY REAL FAIL AND SUBJECT IN TAX RATION ARK ROLD FACTOR 04.0546 COUNTY REAL FAIL AND SUBJECT IN TAX RATION ARK ROLD FACTOR 04.0546 COUNTY REAL FAIL AND SUBJECT IN TAX RATION ARK ROLD FACTOR 05.2538 TAX DISTRICT IN DESCRIPTION MAILING ADDRESS DIZO/B9 TAX STOLED OD TAX STOLED			RES USE CODE 500						1		
DLUMBUS: OHIO         43229           REEL-1D 18-049-1500.000         -00-00 5 BELLE COURT SUBDIV.           ARK, BETTY I.         -00-00 5 BELLE COURT SUBDIV.           Image: Court of the	EAL ESTATE TAX SERVICE			A CONTRACTOR OF A	No. Con			1	1122		THE THE PARTY OF
ARK, BETTY I. -00-00 5 BELLE COURT SUBDIV. -00-00 6 BELLE COURT	OLUMBUS. OHIO 43229	110	00 110						1. 1. 1. 1. 1. 1. 1. 1. 1. 1. 1. 1. 1. 1		
$\frac{1}{12} = \frac{1}{12} $											
A/R RED FACTOR 04.0546 OTH RED FACTOR 05.2538 LAWEENCE TAX DISTRICT 18-ROME TWP-FAIRLAND S.D. OWNER'S NAME MAILING ADDRESS DESCRIPTION MAILING ADDRESS DESCRIPTION NO. 2 UN TINGTON, W. VA. 25701-000 RCEL-ID 18-049-1600.000 TTO 00 TTO 00 TTO DATE OF TAXES AND SPECIAL ASSESSMENTS 01/20/89 INTEREST RATE PAGE NO 2617 TAXES CHARGED DECEMBER TAXES PENALTY DIAL C.D. OMEMO TAXES PENALTY DIAL C.D. MEMO DECEMBER TAXES PENALTY DIAL C.D. OATE OTAL VALUE NO. 2 0000.00A RES USE CODE 500 TAMES N. JR. J Jane (P. A) dP/d 9 E BERNARD 9 Julia Nichols TO 00 TTO 00 TTO HTTP: VA SIER, AMOS G. & MARGARET ANN -00-00 6 BELLE COURT SUBDIV. NO. 2 SIER, AMOS G. & MARGARET ANN -00-00 6 BELLE COURT SUBDIV. T. 2 BOX 156 ROCTORVILLE, OHID 45669 0000.00A RES USE CODE 500 RES USE CODE 500 TAXES DIAL TO DECEMBER DECEMBER TAXES PENALTY DIAL C.D. MEMO DECEMBER PENALTY DIAL C.D. MEMO DECEMBER PENALTY DIAL C.D. MEMO DECEMBER PENALTY DIAL C.D. MEMO DECEMBER PENALTY DIAL C.D. MEMO MEMO DATE DENALTY COLOR NO. 2 0000.00A RES USE CODE 500 TAMES N.JR. JANE (P. A) dP/d 9 Julia Nichols TO 00 TTO HTTP: VA TAXES DECEMBER PENALTY DIAL VALUE NO. 2 0000.00A RES USE CODE 500 TAMES DIAL TO DECEMBER TAXES PENALTY DIAL VALUE TAXES PENALTY DIAL VALUE TAXES PENALTY DIAL VALUE NO. 2 0000.00A RES USE CODE 500 TAMES DIAL TO DECEMBER TAXES PENALTY DIAL VALUE TAXES PENALTY DIAL VALUE TAXES PENALTY DIAL VALUE TO TAL VALUE TO TAL VALUE TAXES PENALTY DIAL VALUE TO TO TO TAL VALUE TAXES PENALTY DIAL VALUE TO TO TO TAL VALUE TAXES PENALTY DIAL VAL	ARK, BETTY I.	-00-00 5	BELLE COURT SUBDIV.						1000		
A/R RED FACTOR 04.0546 OTH RED FACTOR 05.2538 LAWEENCE TAX DISTRICT 18-ROME TWP-FAIRLAND S.D. OWNER'S NAME MAILING ADDRESS DESCRIPTION MAILING ADDRESS DESCRIPTION NO. 2 UN TINGTON, W. VA. 25701-000 RCEL-ID 18-049-1600.000 TTO 00 TTO 00 TTO DATE OF TAXES AND SPECIAL ASSESSMENTS 01/20/89 INTEREST RATE PAGE NO 2617 TAXES CHARGED DECEMBER TAXES PENALTY DIAL C.D. OMEMO TAXES PENALTY DIAL C.D. MEMO DECEMBER TAXES PENALTY DIAL C.D. OATE OTAL VALUE NO. 2 0000.00A RES USE CODE 500 TAMES N. JR. J Jane (P. A) dP/d 9 E BERNARD 9 Julia Nichols TO 00 TTO 00 TTO HTTP: VA SIER, AMOS G. & MARGARET ANN -00-00 6 BELLE COURT SUBDIV. NO. 2 SIER, AMOS G. & MARGARET ANN -00-00 6 BELLE COURT SUBDIV. T. 2 BOX 156 ROCTORVILLE, OHID 45669 0000.00A RES USE CODE 500 RES USE CODE 500 TAXES DIAL TO DECEMBER DECEMBER TAXES PENALTY DIAL C.D. MEMO DECEMBER PENALTY DIAL C.D. MEMO DECEMBER PENALTY DIAL C.D. MEMO DECEMBER PENALTY DIAL C.D. MEMO DECEMBER PENALTY DIAL C.D. MEMO MEMO DATE DENALTY COLOR NO. 2 0000.00A RES USE CODE 500 TAMES N.JR. JANE (P. A) dP/d 9 Julia Nichols TO 00 TTO HTTP: VA TAXES DECEMBER PENALTY DIAL VALUE NO. 2 0000.00A RES USE CODE 500 TAMES DIAL TO DECEMBER TAXES PENALTY DIAL VALUE TAXES PENALTY DIAL VALUE TAXES PENALTY DIAL VALUE NO. 2 0000.00A RES USE CODE 500 TAMES DIAL TO DECEMBER TAXES PENALTY DIAL VALUE TAXES PENALTY DIAL VALUE TAXES PENALTY DIAL VALUE TO TAL VALUE TO TAL VALUE TAXES PENALTY DIAL VALUE TO TO TO TAL VALUE TAXES PENALTY DIAL VALUE TO TO TO TAL VALUE TAXES PENALTY DIAL VAL							2				
A/R RED FACTOR 04.0546 OTH RED FACTOR 05.2538 LAWEENCE TAX DISTRICT 18-ROME TWP-FAIRLAND S.D. OWNER'S NAME MAILING ADDRESS DESCRIPTION MAILING ADDRESS DESCRIPTION NO. 2 UN TINGTON, W. VA. 25701-000 RCEL-ID 18-049-1600.000 TTO 00 TTO 00 TTO DATE OF TAXES AND SPECIAL ASSESSMENTS 01/20/89 INTEREST RATE PAGE NO 2617 TAXES CHARGED DECEMBER TAXES PENALTY DIAL C.D. OMEMO TAXES PENALTY DIAL C.D. MEMO DECEMBER TAXES PENALTY DIAL C.D. OATE OTAL VALUE NO. 2 0000.00A RES USE CODE 500 TAMES N. JR. J Dane (P. A) dP/d 9 E BERNARD 9 Julia Nichols TO 00 TTO 00 TTO HTTP: VA SIER, AMOS G. & MARGARET ANN -00-00 6 BELLE COURT SUBDIV. NO. 2 SIER, AMOS G. & MARGARET ANN -00-00 6 BELLE COURT SUBDIV. T. 2 BOX 156 ROCTORVILLE, OHID 45669 0000.00A RES USE CODE 500 RES USE CODE 500 TAXES DATE DATE OF TAXES AND SPECIAL ASSESSMENTS 01/20/89 TEREST RATE PAGE NO 2617 TOTAL DELOTOR TAXES PENALTY DIAL C.D. MEMO DECEMBER TAXES PENALTY DIAL N.C.D. DATE DENCH TAXES PENALTY DIAL C.D. MEMO DECEMBER TAXES PENALTY DIAL C.D. MEMO DECEMBER TAXES PENALTY DIAL C.D. MEMO DECEMBER TAXES PENALTY DIAL C.D. MEMO DECEMBER TAXES PENALTY DIAL C.D. MEMO DATE DENCH TAXES PENALTY DIAL C.D. MEMO DATE DECEMBER TAXES PENALTY DIAL C.D. DATE DECEMBER TAXES PENALTY DIAL C.D. MEMO DATE DECEMBER TAXES PENALTY DIAL C.D. DATE DECEMBER TAXES PENALTY DIAL C.D. DATE DECEMBER PENALTY DIAL C.D. DATE DECEMBER PENALTY DIAL C.D. DATE DECEMBER TAXES PENALTY DIAL C.D. DATE DECEMBER PENALTY DIAL C.D. DATE DECEMBER PENALTY DIAL C.D. DATE DECEMBER PENALTY DIAL C.D. DATE DECEMBER PENALTY DIAL C.D. DATE DECEMBER DATE DECEMBER DATE DECEMBER DATE DECEMBER PENALTY DIAL C.D. DATE DECEMBER PENALTY DIAL C.D. DATE DECEMBER PENALTY DIAL C.D. DATE DECEMBER PENALTY DIAL C.D. DATE DECEMBER PENALTY DIAL C.D.				1 Particular State				-		11	
AIR RED FACTOR 04.0546 OTH RED FACTOR 05.2538       LAWRENCE TAX DISTRICT       COUNTY REAL ESTATE TAXES AND SPECIAL ASSESSMENTS       INTEREST RATE PAGE NO 2617         OWNER'S NAME MAILING ADDRESS       DESCRIPTION       TAXES CHARGED       DECEMBER TAXES       PENALTY       TOTAL DELINQUENT       C.D. DATE       MEMO         09 CAMELOT DR. UNTINGTON, W. VA. 25701-000 RCEL-ID 18-049-1600.000       NO. 2 0000.00A       NO. 2 0000.00A       TAKES CODE 500 RES USE CODE 500 RCEL-ID 18-049-1600.000       TAMES USE CODE 500 RCEL-ID 18-049-1600.000       TAMES WARGARET ANN NO. 2 0000.00A       -00-00 6 BELLE COURT SUBDIV. NO. 2 0000.00A       TAKES CODE 500 RCEL-ID 18-049-1700.000       TAKES WARGARET ANN NO. 2 0000.00A       -00-00 6 BELLE COURT SUBDIV. NO. 2 0000.00A       TAKES CODE 500 RCEL-ID 18-049-1700.000       TAKES WARGARET ANN NO. 2       -00-00 6 BELLE COURT SUBDIV. NO. 2 0000.00A       TAKES CODE 500 RCEL-ID 18-049-1700.000       TAKES WARGARET ANN NO. 2       TAKES CODE 500 RCEL-ID 18-049-1700.000       TAKES WARGARET ANN NO. 2       TAKES CODE 500 RCEL-ID 18-049-1700.000       TAKES WARGARET ANN NO. 2											
A/R RED FACTOR 04.0546 OTH RED FACTOR 05.2538 LAWERNCE TAX DISTRICT 18-ROME TWP-FAIRLAND S.D. OWNER'S NAME MAILING ADDRESS DESCRIPTION MAILING ADDRESS DESCRIPTION NO. 2 UNTINGTON, W. VA. 25701-000 RCEL-ID 18-049-1600.000 TTO 00 TTO 00 TTO DATE OF TAXES AND SPECIAL ASSESSMENTS O1/20/89 INTEREST RATE PAGE NO 2617 DESCRIPTION TAXES CHARGED DECEMBER TAXES PENALTY DIVERTY TOTAL DELINQUENT DATE OF TAXES DOUDLOAD RESUSE CODE 500 TAMES N. JR, JANE (P. ALCH 29 & BERNARD 9 JULIA Nichols TTO 00 TTO 00 TTO HTT, JUNE DENALTY OTAL 02 STER, AMOS G. & MARGARET ANN -00-00 & BELLE COURT SUBDIV. T. 2 BOX 156 ROCTORVILLE, OHID 45669 ROCTORVILLE, OHID 45669 ROCTORVILLE, OHID 45669 DO00.000 RESUSE CODE 500 DO00.000 RESUSE CODE 500 TAXES CODE 500 TAXES OF TAXES AND SPECIAL ASSESSMENTS DI/20/89 INTEREST RATE PAGE NO 2617 TOTAL 02/89 DESCRIPTION TAXES PENALTY DIAL C.D. MEMO DATE OTAL VALUE TAXES CHARGED DECEMBER TAXES PENALTY DIAL C.D. MEMO DECEMBER TAXES PENALTY DIAL C.D. MEMO DATE OTAL VALUE TAXES CHARGED DECEMBER TAXES PENALTY DIAL C.D. MEMO DATE OTAL VALUE TAXES CHARGED AND SPECIAL ASSESSMENTS 01/20/89 INTEREST RATE PAGE NO 2617 TOTAL VALUE TAXES PENALTY DIAL OF TOTAL OF TOTAL VALUE TAXES PENALTY DIAL OF TOTAL OF TOTAL VALUE TAXES CHARGED AND SPECIAL ASSESSMENTS 01/20/89 INTEREST RATE PAGE NO 2617 TOTAL VALUE TOTAL VALUE TOTA									1.5	-	
AIR RED FACTOR 04.0546 OTH RED FACTOR 05.2538       LAWRENCE TAX DISTRICT       COUNTY REAL ESTATE TAXES AND SPECIAL ASSESSMENTS       INTEREST RATE PAGE NO 2617         OWNER'S NAME MAILING ADDRESS       DESCRIPTION       TAXES CHARGED       DECEMBER TAXES       PENALTY       TOTAL DELINQUENT       C.D. DATE       MEMO         09 CAMELOT DR. UNTINGTON, W. VA. 25701-000 RCEL-ID 18-049-1600.000       NO. 2 0000.00A       NO. 2 0000.00A       TAKES CODE 500 RES USE CODE 500 RCEL-ID 18-049-1600.000       TAMES USE CODE 500 RCEL-ID 18-049-1600.000       TAMES WARGARET ANN NO. 2 0000.00A       -00-00 6 BELLE COURT SUBDIV. NO. 2 0000.00A       TAKES CODE 500 RCEL-ID 18-049-1700.000       TAKES WARGARET ANN NO. 2 0000.00A       -00-00 6 BELLE COURT SUBDIV. NO. 2 0000.00A       TAKES CODE 500 RCEL-ID 18-049-1700.000       TAKES WARGARET ANN NO. 2       -00-00 6 BELLE COURT SUBDIV. NO. 2 0000.00A       TAKES CODE 500 RCEL-ID 18-049-1700.000       TAKES WARGARET ANN NO. 2       TAKES CODE 500 RCEL-ID 18-049-1700.000       TAKES WARGARET ANN NO. 2       TAKES CODE 500 RCEL-ID 18-049-1700.000       TAKES WARGARET ANN NO. 2				-						d	2
A/R RED FACTOR 04.0546 OTH RED FACTOR 05.2538 LAWRENCE TAX DISTRICT 18-ROME TWP-FAIRLAND S.D. OWNER'S NAME MAILING ADDRESS DESCRIPTION MAILING ADDRESS DESCRIPTION NO. 2 OO00.00A RES USE CODE 500 RCEL-ID 18-049-1600.000 TTO 00 TTO 0	140			-							-
OTH RED FACTOR 05.2538TAX DISTRICT18-ROME TWP-FAIRLAND S.D.01/20/89PAGE NO 2617OWNER'S NAME MAILING ADDRESSDESCRIPTION LANDTAXES CHARGEDDECEMBER TAXESPENALTYJUNE TAXESPENALTYTOTAL DELINQUENTC.D. DATEMEMO09 CAMELOT DR. UNTINGTON, W. VA. 25701-000 RCEL-ID 18-049-1600.000NO. 2 0000.00ATASE CODE 500 T70Darres NIJR, Jane 19, Aldrid 9 HTAS, WAM.D. JuliaNicholsMEMOSTER, AMOS G. & MARGARET ANN RCEL-ID 18-049-1700.000-00-00 6 NO. 2 0000.00ARES USE CODE 500 RES USE CODE 500 RCEL-ID 18-049-1600.000-00-00 6 RES USE CODE 500 RCEL-ID 18-049-1600.000-00-00 6 RES USE CODE 500 RCEL-ID 18-049-1600.000-00-00 6 RES USE CODE 500 RCEL-ID 18-049-1700.000-00-00 6 RES USE CODE 500							OPERTY			1988	
MAILING ADDRESS     LAND     IMPROVEMENTS     TOTAL VALUE     TAXES CHARGED     DEVALUE     DEVALUE     DATE     MEMO       09 CAMELOT DR. UNTINGTON, W. VA. 25701-000     NO. 2     0000.00A     RES USE CODE 500     JAMGS N: JR, JAne(P, A)dR/d9e     Bernard 9     Julia     Nichols     Improvements			18-ROME TWP-FAIRLAND	S.D.	SPECIAL ASSES	SSMENTS	01/20/			2617	
$\begin{array}{c ccccccc} 0.9 & CAMELOT DR. \\ UNTINGTON, W. VA. 25701-000 \\ RCEL-ID & 18-049-1600.000 \\ TTO & 00 \\ TTO & $		a service of the serv		TAXES CHARGED		PENALTY	JUNE	PENALTY	TOTAL	C.D.	мемо
$ \begin{array}{c} \text{NO. 2} \\ \text{UNTINGTON, W. VA. 25701-000} \\ \text{RCEL-ID 18-049-1600.000} \\ \text{RCEL-ID 18-049-1600.000} \\ \text{TTO 00 TTO } \\ \text{TTO 00 TTO 00 TTO } \\ TTO 00 $	AMENT ADDIESS	LAND	IMPROVEMENTS TOTAL VALUE		TAKES		TAXES		DELINGUENT	DATE	A A A A A A A A A A A A A A A A A A A
NO. 2     NO. 2       ROCTORVILLE, OHIO 45669     0000.00A       RES USE CODE 500	09 CAMELOT DR.	NO. 2							N 1 1 10		No.
TO         OO         TO         HTM: WOR           SIER, AMOS G. & MARGARET ANN         -00-00 6 BELLE COURT SUBDIV.         -00-00 6 BELLE COURT SUBDIV.           T. 2 BOX 156         NO. 2           ROCTORVILLE, OHIO 45669         0000.00A         RES USE CODE 500           RCEL-ID 18-049-1700.000         0000.00A         RES USE CODE 500	UNTINGTON, W. VA. 25701-000 RCEL-ID 18-049-1600.000	0000.00A	RES USE CODE 500	Jamas N. JR. + Ja	nelp. Aldr.	1dge	BERNArd &	Julia	Nichols-		
T. 2         BOX 156         NO. 2           ROCTORVILLE, OHIO         45669         0000.00A         RES USE CODE 500           RCEL-ID         18-049-1700.000         18-049-1700.000         18-049-1700.000		770	00 770	HTAS. WVA				-			
T. 2         BOX 156         NO. 2           ROCTORVILLE, OHIO         45669         0000.00A         RES USE CODE 500           RCEL-ID         18-049-1700.000         18-049-1700.000         18-049-1700.000											
RCEL-ID 18-049-1700.000	T. 2 BOX 156	NO. 2									
		A00.0000	RES USE CODE 500		1.102. 353						

JULIA DRIVE								
ROCTORVILLE, OHIO 45669	00	00	00					
48,200 SALE-2 PARC-3/10/86								
ARCEL-ID 18-049-1800.000								
			Contraction of the second	20120320				
5-12-88 TRNSF TO 18-049-180	0.000 SMOTH	EMAN, DALE &	WILHELM					
TOTHEMAN, DALE & WILHELMINE	-00-00 7 85	ILE COURT SU	ADIV.	and the second se	The second se			
UTHEMAN, DALE & WILHELMINE	-00-00 7 62	LLE COORT SO						
154 JULIA DRIVE PROCTORVILLE, OHIO 45669	NO. 2		5 500	A 2 CANCEL STORY OF A STORY				
PROCTORVILLE, OHIO 45669	A00.000	RES USE CU	JE 500					
148-200 SALE-2 PARC-3/10/86								
ARCEL-ID 18-049-1800.000	770	00	770					
5-12-88 TRNSF FROM 18-049-180	0.000 NIXON	. RICHARD B.	& MAUDE					
0-12-00 TRNST TRUM 10-049-100								
		C D #2 140	4.93					
UCKNER F C & FREDA LIFE EST	BELLE COURT	5.D. #2 (VU	- 403					
R. 2 BOX 151	P 2331							
PROCTORVILLE, OHIO 45669		RES USE CO	DE 500					
ARCEL-ID 18-050-0100.000								
	1,330	00	1,330			A CALL AND A		
	-00-00 9 BE	LIE COURT SU	ADIV.		and a loss of the second s			
LETENT SHITTLE IN		LLE COURT SU						
063	NO. 2							
RT. 2 BOX 187	A00.0000	RES USE COL	JE 510					
PROCTORVILLE, OHIO			and the second second second					
ARCEL-ID 18-050-0200.000	3,180	19,290	22,470					
ARCEL ID TO ODO OLOGOOD	HOMESITE VAL	UE LISTED BEL	OW					
	3.180	19,290	22.470		and the second second second			
		CLIC COUPT SI	IBOTY					
ILLIAMSCN, ARLEN D. & ELIZABE	-00-00 29 B	ELLE COURT S	1001					
RT. 2 BOX 182	• NO • 2							
PROCTORVILLE, OHIO	A00.0000	RES USE CO	JE 510					
ARCEL-ID 18-050-0300.000					and a second star			
ANOLE TO TO ONO OPECTION	2,250	18,460	20,710				1 1	
	HOMESITE VAL	UE LISTED BEL	OW					
Carl Martin Contraction of the State of the	2 250	18,460	20,710	a second second second		Contraction States		
	2,250	101400						
			IROIV					
TILL TAMSON. ARLEN O. & ELIZABE	-00-00 30 B	ELLE CUURT SU						
RT. 2 BOX 182	- NO. 2							
PROCTORVILLE, OHIO	0000.00A	RES USE COL	JE 500					
ARCEL-ID 18-050-0400.000								
AKCEL-10 18-000-0400.000	2.250	00	2,250	TRACTOR STATES				
	21250		Street Hot The State				11	
and the second second second second			and the second second second second					
			A REAL PROPERTY AND A REAL		Access of the local data and			
and the second se			ALC: NO DECEMBER OF	STATE THE REAL		ALL AND A REAL PROPERTY.		
Des. Deres and the state of the			and the second se					

-	
TAX RATE 37.10	
A/R RED FACTOR	04.054
OTH RED FACTOR	05.253

.

-

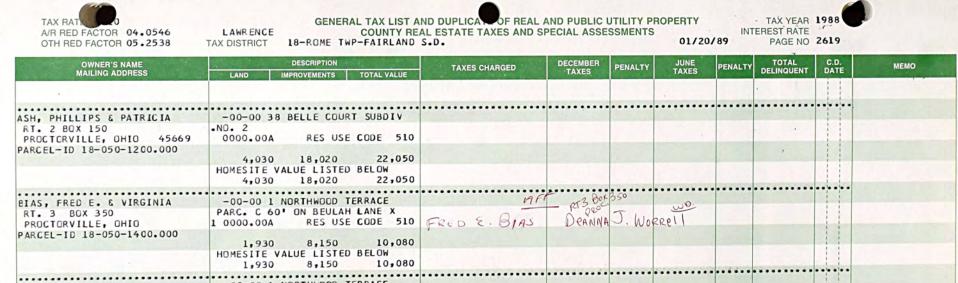
LAWRENCE TAX DISTRICT GENERAL TAX LIST AND DUPLICATE OF REAL AND PUBLIC UTILITY PROPERTY COUNTY REAL ESTATE TAXES AND SPECIAL ASSESSMENTS 18-ROME TWP-FAIRLAND S.D.

TAX YEAR 1988 -----

OWNER'S NAME MAILING ADDRESS	DESCRIPTION LAND IMPROVEMENTS TOTAL VALUE	TAXES CHARGED	DECEMBER	PENALTY	JUNE		TOTAL	0.0	and and a find
	TOTAL VALUE		TAXES	FENALIT	TAXES	PENALTY	DELINQUENT	C.D. DATE	MEMO
									A REAL PROPERTY
ILLIAMSCN, ARLEN D. & LIZABETH C.	-00-00 VAC S PT ASH ST BETWN								
PT 2 PCV 102	LOTS 29 AND 30 BELLE COURT S					100000			
PROCTCRVILLE, OHIO	D 0000.17A RES USE CODE 500								
ARCEL-ID 18-050-0401.000	360 1.100 1.460		100000000000000000000000000000000000000			-		11	
		a constant where							
TWE. LANES HOMADD & LEAST									
T. 2 BOY LOR DELLEULA IN	-00-00 31 BELLE COURT SUBDIV			•••••	• • • • • • • • • • •				
ARCEL-ID 18-050-0500.000	0000.00A RES USE CODE 510								
	2,250 14,800 17.050								
	HOMESITE VALUE LISTED BELOW			12000		10000000			
	2,250 14,800 17,050								
ANNEN. CARY DAT 5 HADD TOTT									
RT. 2 BOX 184	-00-00 32 BELLE COURT SUBDIV					••••••	••••••		
PROCTORVILLE, DHIO 45669-000	•NO. 2 0000.00A RES USE CODE 510								
ARCEL-ID 18-050-0600.000	KES USE CODE 510								
	2,250 16,990 19,240								
	HOMESITE VALUE LISTED BELOW					27.6			
	2,250 16,990 19,240								
								11	
SH, LINDA LOU & LLOYD R.	-00-00 33 BELLE COURT SUBDIV								
PROCTORVILLE, OHIO 45669	•NU• 2			-				1 1	
ARCEL-ID 18-050-0700.000	0000.00A RES USE CODE 510								
	2,250 12,530 14,780	ALTON							
	HOMESITE VALUE LISTED BELOW					1 2 3 7		11	
	2,250 12,530 14,780								
AMPBELL, RUTH									
T D DOW LOU	-00-00 34 BELLE COURT SUBDIV	Part of the second s		-					
PROCTORVILLE, OHIO 45669	• ND• 2 0000•00A RES USE CODE 510					1000			
RCEL-ID 18-050-0800.000	ALS USE CUPE STO								
	2,250 17,020 19,270					-			
	HOMESITE VALUE LISTED BELOW								
	2,250 17,020 19,270								
	-00-00 25 85115 COURT CURDEN								
NDERSON, BETTY LOU AKA	-00-00 35 BELLE COURT SUBDIV					-			
T. 2 BCX 188	0000.00A RES USE CODE 500		-					111	
ROCTCRVILLE, OHIO 45669-000									
RCEL-ID 18-050-0900.000			-					11	
and the second									
	-00-00 36 BELLE COURT SUBDIV								
	NO. 2			1					
RT. 2 BCX 188 PROCTCRVILLE, OHIO 45669-000	0000.00A RES USE CODE 510	The second second second				a second	11× 100 0 1	111	
RCEL-ID 18-050-1000.000	2,090 21,910 24,000							11	
	HOMESITE VALUE LISTED BELOW		-			-		11	
And the second sec	2,090 21,910 24,000							11	
RTER, FREDDIE & ELOISE	-00-00 37 BELLE COURT SUBDIV				Constraint and				
	NO. 2	and the second second				1 2 21	1	11	
PROCTORVILLE, OHIO	0000.00A RES USE CODE 510						EGR.		
RCEL-ID 18-050-1100.000	6,040 11,810 17,850								
	HOMESITE VALUE LISTED BELOW		-			-			
	6,040 11,810 17,850					1			
				and the second second					
					4				
						1.			
						1	'	111	
				1				1 1 1	







LAY, MARIE	-00-00 1 NORTHWOOD TERRACE PARC. A 60 X 100' PARC. B		
RT.4 BOX 297A PROCTORVILLE, OHIO 45669	0000.00A RES USE CODE 510		
ARCEL-ID 18-050-1500.000			
ACEL ID IS GOD LOTT	3,910 7,100 11,010		
	HOMESITE VALUE LISTED BELOW		
	3,910 6,720 10,630		
	1 NORTHWOOD TERRACE PARC.D 100		
ALDO, JAMES E. & EDNA M.			
417 SC. 4TH STREET IRONTON, OHIO 45638	RES USE CODE 500	Loren E. + Jean A. Vaughn -	
IRONTON, OHIO 45638 ARCEL-ID 18-050-1600.000		Policit PT - reall	
ARCEL-ID TO USU LOUTE	1,680 00 1,680		
ISNER, STEPHEN D. & LISA G.	1 NORTHWOOD TERRACE E. PARC. 1		
RT 2 BOX 615	00'X80' RES USE CODE 500		
PROCTORVILLE, OHIO 45669			
ARCEL-ID 18-050-1600.001	1,960 00 1,960		
		••••••	
NITCHIT DONNIE TRENE	I NORTHWOOD TERRACE PT PARC F		
P.O. BOX 608	35' X60' S 2 PARC F 65' X60'N		
PROCTORVILLE, OHIO 45669	RES USE CODE 500		
ARCEL-ID 18-050-1700.000	1,930 00 1,930		
	1,430 00 11		
NIGHT, BONNIE IRENE	-00-00 2 NURTHWOOD TERRACE		
P.O. BOX 608	PARC. G 100" X 60"		
PROCIORVILLE, OHIO 45669	0000.00A RES USE CODE 510		
PARCEL-ID 18-050-1800.000	1,930 19,820 21,750		
	1,930 19,820 21,750		
AND A CONTE TOENE	-00-00 2 NORTHWOOD TERRACE		
KNIGHT, BONNIE IRENE P.O. BOX 608	PARC - H-100'X60'		
PROCTORVILLE, OHIO	0000.00A RES USE CODE 510		
PARCEL-ID 18-051-0100.000	and the second se		
ANGLE IS IS IS	1,930 8,680 10,610 HOMESITE VALUE LISTED BELOW		
	HOMESITE VALUE LISTED BELON 1,930 8,680 10,610		
		•••••••••••••••••••••••••••••••••••••••	
FTAL	-00-00 2 NORTHWOOD TERRACE		
CURTIS, BETTY ETAL			

.

.

.

OWNER'S NAME MAILING ADDRESS	LAND IMPROVEME	and the second	TAXES CHARGED	DECEMBER	PENALTY	JUNE TAXES	PENALTY		C.D. DATE	МЕМО
RT. 2 BOX 163	PARC, 1-100'X60'							C. C		
PROCTORVILLE, OHIO 45638 PARCEL-ID 18-051-0200.000	0000.00A RES	S USE CODE 510			No.					
The second second second	1,930 10,8 HOMESITE VALUE L	ISTED BELOW								
5-05-88 TRNSF FROM 18-051-020	1,930 10,8 0.000 TAYLOR, BE	860 12,790 ERTHA								
AYLOR, EERTHA	-00-00 2 NORTHWO	100 1500100								
RT. 3 BOX 358 PROCTORVILLE, OHIO	-00-00 2 NORTHWO PARC, I-100'X60' 0000.00A RES									
ARCEL-ID 18-051-0200.000	00									
5-05-88 TRNSF TO 18-051-020	0.000 CURTIS, BE	ETTY ETAL								
HAFFIN, GRANT ET-AL	-00-00 2 NORTHWO	OCD TERR.	••••••	••••••	••••••					
RT. 3 BOX 362 PROCTORVILLE, OHIO 45669 DATE 12-11-86 WD 998	PARC . K NOOL ELMY	V401 1555 D4						TIC TIC		
DATE 12-11-86 W0 998		Contraction of the second s					7177			
ALLACE, MAXINE	-00-00 2 NORTHWO									
BOX 351 ELM ST. PROCTORVILLE, OHIO 45669-000	PARC 1 1001 Y 601									
ARCEL-ID 18-051-0301.000	1,930 10,4									
		A DECK MARKED								
RT. 3 BOX 438	-00-00 PT. PARCE 30' DN ELM	EL L.								
PROCTORVILLE, OHIO 45669 ARCEL-ID 18-051-0401.000	0000.00A RES	S USE CODE 500								
	770	00 770		-						
RUITT, DONALD R. & CHARLOTTE	-00-00 3 NOR THW	DOD TERRACE		••••••	•••••			••••••		
RT. 3 BOX 438 PROCTORVILLE, OHIO 45669 ARCEL-ID 18-051-0500.000	E1/2 25' DAK X 11 0000.00A RES									
	690	00 690			A STAR					
RUITT, DONALD R. & CHARLOTTE	-00-00 3 NORTHWO	JCD TERRACE		••••••	••••••					
RT. 3 BOX 438 PROCTORVILLE, OHIO 45669	W1/2 25' DAK X 11 0000.00A RES	15'								
ARCEL-ID 18-051-0600.000	690	00 690						The second		
RUITT, DONALD R. & CHARLOTTE RT. 3 BOX 438 PROCTORVILLE, OHIO 45669		OOD TERRACE S USE CODE 510			1220					
PROCTORVILLE, OHIO 45669 ARCEL-ID 18-051-0700.000	1,330 14,9 HOMESITE VALUE LI							3		
	HOMESITE VALUE LI 1,330 14,9	900 16,230								
AYNARD, M. F. & HAZEL C/O TIMOTHY L. ROBERTS	-00-00 5 NORTHWO									
907 DUNSINANE RD.										
and the second second second							1000			
			•							
					ITH STATE	100FFFFF		TAMAN	1988	
	LAWRENCE	COUNTY REA	ND DUPLICATE OF REAL				INT	TAX YEAR TEREST RATE PAGE NO		
OTH RED FACTOR 05.2538 T	TAX DISTRICT 18-ROM			DECEMBER	DENIN	JUNE		TOTAL	C.D.	мемо
OWNER'S NAME MAILING ADDRESS	LAND IMPROVEME		TAXES CHARGED	TAXES	PENALTY	TAXES	PENALTY	DELINQUENT	DATE	MENO
SIGNAL MTN TN. 37377	00	00 00			10-22-00 F			Contraction of the second		
ARCEL-ID 18-051-0800.000										
3-23-88 TRNSF TO 18-051-080	0.000 MAYNARD, I	HAZEL				Alton 1				
GBERTS, TIMOTHY LEE	-00-00 5 NORTHWO	OOD TERRACE								
	0000.00A RES			20 100						
SIGNAL MT., TN 37377	1 355	00 1 222			1			1		
SIGNAL MT., TN 37377 ARCEL-ID 18-051-0800.000 15-23-88 TRNSF FROM 18-051-080	1,330 0.000 MAYNARD. H									

MIRAMAR, FLA ARCEL-ID 18-051-0800.000	00	00	00					
3-23-88 TRNSF FROM 18-051-080 5-23-88 TRNSF TO 18-051-080	0.000 ROBER	TS, TIMUTHY LE	E					
OSTER, AMOS G. & MARGARET ANN	-00-00 10 B	FLLE COURT SUB	DIV					
RT. 2 BOX 156 PROCTORVILLE, OHIO 45669	-NO - 2							
ARCEL-ID 18-051-0900.000		00						
LARK, BETTY I. 109 CAMELOT DR.	-00-00 11 B	ELLE COURT SUE	DIV					
HUNTINGTON, W. VA. 25701-000	0000.00A				SUSTREE PROV			
ARCEL-ID 18-051-1000.000	3,180	00	3,180					
OWE, JAMES WILLIAM & VICTORIA	-00-00 12 8	ELLE COURT SUP	DIV		••••••			
022	- NU-	RES USE CODE						
C/O TRANSAMERICA REAL ESTATE TAX SERVICE		00	and the state of the					
6600         BUSCH         BLVD, SUITE         221           COLUMBUS.         CHIO         43229           ARCEL-ID         18-051-1100.000								
ESER, STAN A & EDNA E	-00-00 15 6	ELLE COURT SUE	DIV					
013 C/O CITYFED MORTGAGE COMPANY	.ND. 2 0000.00A	RES USE CODE	500					
ATTM TAX DEPARTMENT 30 WARDER STREET	3,180	00	3,180					
SPRINGFIELD, OHIO 45501 \$50,000 SALE-3 PARC-9/9/85			15.13	-	and the second			
PARCEL-ID 18-051-1200.000								
BLAZER, CLEDA	-00-00 14 6	ILLE COUNT OF						
PROCTORVILLE, DH. 45669	A CONTRACTOR OF THE PROPERTY OF	RES USE CODE						
PARCEL-ID 18-051-1300.000	and the second							•••••
LEMLEY, BILLY JOE	-00-00 15 E	BELLE COURT SUE	DIV					
						THE OWNER	Ref Margare	

.

•

OWNER'S NAME MAILING ADDRESS	LAND	DESCRIPTION MPROVEMENTS TOTAL VAL	UE	TAXES CHARGED	DECEMBER TAXES	PENALTY	JUNE TAXES	PENALTY	PAGE NO	The second second	
002					TAAES		TAXES	PENALTT	DELINQUENT	C.D. DATE M	EMO
RT. 3 BELLE COURT PROCTORVILLE, OHIO	•ND. 2 0000.00A	RES USE CODE	599								
ARCEL-ID 18-051-1400.000	3,180	2,390 5,1	570					12.53			
ILONSKY, JOSEPH A.&	-00-00 16	BELLE COURT SUBDI									
ARSHA LEE 063	•ND • 2 0000.00A	RES USE CODE	1.								
RT. 2 BOX 1268 PROCTORVILLE, OHIO 45669-000 ARCEL-ID 18-051-1500.000	0 3,380	20,380 23,	760		137 - 14 - 17			1-1-1-1			
LARK, STEVEN H. & TERESA L.	-00-00 17	BELLE COURT SUBDI									
RT.2 BOX 176 PROCTORVILLE, OHIO 45669	• ND. 2 0000.00A	RES USE CODE		-				1 Contesting			
ARCEL-ID 18-051-1600.000			100								
		17,270 20,4						_			
ALLAHER, WILLIAM A. & NYADA RT. 2 BOX 178 PROCTORVILLE, OHIO 45669	•NO• 2	BELLE COURT SUBDI				rt			••••••		
ARCEL-ID 18-051-1700.000	0000.00A 2,300		John I.	ADA Marie G	allaher						
		00 2,3	500						14		
ALLAHER, WILLIAM A. & NYADA RT. 2 BOX 178	-00-00 19 •NO• 2	BELLE COURT SUBDI	v		•••••	••••••		••••••	•••••	••••	
PROCTORVILLE, CHIO 45669 ARCEL-ID 18-051-1800.000	A00.0000	RES USE CODE	500	- Same	-						
	2,300	00 2,3	300	Surre				12 - 1	13 9993		
ALLAHER, WILLIAM Α. & NYADA M RT. 2 BOX 178	-00-00 20 ND. 2	BELLE COURT SUBDI	v	••••••	•••••	•••••	•••••	••••••	•••••	••••	
PROCTORVILLE, OHIO 45669 ARCEL-ID 18-052-0100.000	A00.0000	RES USE CODE	500					R.S.			
	2,300	00 2,3	300						14. 19		
ALLAHER, WILLIAM A. & NYADA M		BELLE COURT SUBDI		••••••	•••••	••••••			•••••		
PROCTORVILLE, OHIO 45669	•ND. 2 0000.00A	RES USE CODE	500			Concerne					
ARCEL-ID 18-052-0200.000	2,300	00 2,3	300								
ALLAHER, WILLIAM A. & NYADA M	-00-00 22	BELLE COURT SUBDI		•••••	•••••	•••••					
PROCTORVILLE, OHIO 45669	•NO. 2 0000.00A	RES USE CODE			Cer	4					
ARCEL-ID 18-052-0300.000		LUE LISTED BELOW		ADA Mariz O	Allaher						
ALLAHER, WILLIAM A. & NYADA M		22,510 24,1 BELLE COURT SUBDI									
	•NO. 2 0000.00A	RES USE CODE		50000							
ARCEL-ID 18-052-0400.000	2,300		300	- Jame	-				122		
			3								
											-
				•							
TAX RATE O A/R RED FACTOR 04.0546 OTH RED FACTOR 05.2538 T			Y REAL ES	UPLICAN OF REAL A			ROPERTY 01/20		TAX YEAR TEREST RATE PAGE NO	-	
OWNER'S NAME		DESCRIPTION		TAXES CHARGED	DECEMBER	PENALTY	JUNE	PENALTY	TOTAL	C.D.	IEMO
MAILING ADDRESS	LAND II	MPROVEMENTS TOTAL VAL	UE	AMES CHARGED	TAXES		TAXES		DELINQUENT	DATE	
MITH, EUGENE & DIANA H. RT. 2 BOX 179	-00-00 24 •NO• 2	BELLE COURT SUBDI	v								
RT. 2 BOX 179 PROCTORVILLE, OHIO ARCEL-ID 18-052-0500.000	0000.00A	RES USE CODE	510								
ANOLE 10 10-052 0500.000		11,700 14,0 ALUE LISTED BELOW	000								
	2,300	11,700 14,									
MITH, EUGENE & DIANA H.	-00-00 25	BELLE COURT SUBDI	V								

HOMAS, JIM EDWARD & KATHY D.	-00-00 26 BELLE	COURT SUBDI	V				1 1	
RT. 2, BOX 180	•NO• 2						11	
PROCTORVILLE, OHIO 45669	0000.00A RES	USE CODE	500					
ARCEL-ID 18-052-0700.000				A PARTY AND A PARTY AND				
ANGLE ID IS OSE STORESS	2,250	00 2,	250					
				Alles and build				
				••••••	••••••			
HOMAS, JOHN F. & VERNA R.	-00-00 27 BELLE	COURT SUBDI	V					
RT. 2 BOX 181	•ND• 2		510					
PROCTORVILLE, OHIO	0000.00A RES	USE CODE	510					
ARCEL-ID 18-052-0800.000	2,250 13,9	40 16-	210		A REAL PROPERTY AND A REAL	THE R. LEWIS CO., LANSING MICH.		
	HOMESITE VALUE LI	STED BELOW	210	Sect A TANK				
	2,250 13,9	60 16.	210					
	2,230 13,3							
ILLIAMSON, ARLEN O. & ELIZABE	-00-00 28 BELLE	COURT SUBDI	v	CALL IN THE REAL PROPERTY.	Man and Martin			
ILLIAMSUN; ARLEN U. & ELILADE	- NO - 2		The second se		1			
RT. 2 BOX 182 PROCTORVILLE, OHIO	0000.00A RES	USE CODE	500					
ARCEL-ID 18-052-0900.000				and the second			11	
ARCEL ID IS OF CHESTON	2,250	00 2,	250					
					The second second second	NO STRUCTURE CONTIN		
AYNARD, HAZEL 2331 CABABLANCA DR. MIRAM	0000.00A RES	USE CODE	500				11	
NTRAMAC, FLA	00		00					
ARCEL-ID 18-052-1000.000	00	00				and the second second		
	A AAA MAYNARD. M	. F. & HAZE	L	A DATE OF A				
3-23-88 TRNSF FROM 18-052-100 5-23-88 TRNSF TO 18-052-100	0.000 BOBERTS . T	IMOTHY LEE						
				and the state of the				
				•••••			NOR LAND IN FRANK	
OBERTS, TIMOTHY LEE	-00-00 6 NORTHWO	OD TERRACE						
ODERIS, TIMOTHI LEL	0000.00A RES	USE CODE	500	The second second				
OBERTS, TIMOTHY LEE 907 DUNSIANNE ROAD SIGNAL MT., TENN 37377 ARCEL-ID 18-052-1000.000			220				11	
ARCEL-ID 18-052-1000.000	1,330	00 1,	330	and the second s	A DECK OF THE OWNER OF	The second second		
ANGLE ID IS SIE ISSUE								
5-23-88 TRNSF FROM 18-052-100	0.000 MAYNARD, P	AZEL		Construction of the owner		The lesses Mars		
	-00-00 6 NOR THWO			STATES IN THE STATES			11	
AYNARD, M. F. & HAZEL	0000.00A RES	USE CODE	500					
C/O TIMOTHY L. ROBERTS								
907 DUNSINANE RD.	00	00	00			A COLUMN TWO IS NOT		
SIGNAL MTN TN. 37377			The second second		142 8 3 2 2		Unice	
ARCEL-ID 18-052-1000.000	1 - E - 1		133					
			Second States of the second		THE REAL PROPERTY.	TELE SERVICE		
			0.000	States and the				
	122		a children and a start					

OWNER'S NAME MAILING ADDRESS	DESCRIPTION LAND IMPROVEMENTS TOTAL VALUE	TAXES CHARGED DECEMB	PENALTY	PENALTY TOTAL	cn
03-23-88 TRNSF TO 18-052-100		TAXES	TAXES	DELINQUENT	DATE MEMO
013 C/O CITYFED MORIGAGE COMPANY	100-00 / NORTHWOOD TERRACE			••••••	
ATTM TAX DEPARTMENT 30 WARDER STREET	1,330 12,730 14,060 HOMESITE VALUE LISTED BELOW				
SPRINGFIELD, OHIO 45501 ARCEL-ID 18-052-1100.000	1,330 12,730 14,060				
1-20-00 133.41	0.000 SMOAK, ROBERT FAYE & LUCI				
HUAR, RUCERI FATE & LUCILLE	-00-00 7 NORTHWOOD TERRACE	•••••••••••••••••••••••••••••••••••••••	••••		
ROUTE 3 BOX 436 OAK STREET	0000.00A RESUSE CODE 510 00 00 00		-		
PROCIORVILLE, OH. 45669 ARCEL-ID 18-052-1100.000					
1-21-88 TRNSF TO 18-052-110	0.000 PAUGH, DENVER L JR. & VAD				
MOAR, ROBERT F. & LUCILLED E.	UNION ROME SUB SEWER AS SESSMEN	•••••••••••••••••••••••••••••••••••••••		•••••••	
DAK STREET RT 3 BOX 436 PROCTCRVILLE, OHIO 45669	T BES USE CODE 500				
ARCEL-ID 18-052-1100.222	00 00 00				
ATNARU, HAZEL	-00-00 8 NORTHWOOD TERRACE	•••••••••••••••••••••••••••••••••••••••	••••	••••••	
MIRAMAR, FLORIDA ARCEL-ID 18-052-1200.000	0000.00A RES USE CODE 500				
3-23-88 TRNSF FROM 18-052-120	0.000 MAYNARD, M. E. & HAZEL				
5-23-88 TRNSF TU 18-052-120	0.000 ROBERTS, TIMOTHY LEE				
OBERTS, TIMOTHY LEE 907 DUNSINANE ROAD	-00-00 8 NORTHWOOD TERRACE 0000.00A RES USE CODE 500			••••••	••••
SIGNAL MT, TENN. 37377 ARCEL-ID 18-052-1200.000	1,330 00 1,330				
5-23-88 TRNSF FROM 18-052-120	0.000 MAYNARD, HAZEL		10 10 10 10 10 10 10 10 10 10 10 10 10 1		
AYNARD, M. F. & HAZEL	-00-00 8 NORTHWOOD TERRACE	••••••	•••••	••••••	••••
C/O TIMOTHY L. ROBERTS 907 DUNSINANE RD. SIGNAL MIN IN. 37377	0000.00A RES USE CODE 500 00 00 00				
ARCEL-ID 18-052-1200.000					
3-23-88 TRNSF TO 18-052-120					
OBERTS, TIMOTHY LEE 907 DUNSIANE ROAD	-00-00 9 NORTHWOOD TERRACE 0000.00A RES USE CODE 500	••••••	••••	••••••	•••••
SIGNAL MT, TENN 37377	1,330 00 1,330				
				and the second second	
TAX RAT A/R RED FACTOR 04.0546 OTH RED FACTOR 05.2538	GENERAL TAX LIST A LAWRENCE COUNTY RE TAX DISTRICT 18-ROME TWP-FAIRLAND	AND DUPLICA OF REAL AND PUB AL ESTATE TAXES AND SPECIAL A S.D.	SSESSMENTS	TAX YEAR INTEREST RATE /89 PAGE NO 2	
A/R RED FACTOR 04.0546	LAWRENCE COUNTY RE	AL ESTATE TAXES AND SPECIAL A	SSESSMENTS 01/20	INTEREST RATE	2625
A/R RED FACTOR 04.0546 OTH RED FACTOR 05.2538 OWNER'S NAME MAILING ADDRESS	LAWRENCE COUNTY RE TAX DISTRICT 18-ROME TWP-FAIRLAND DESCRIPTION LAND IMPROVEMENTS TOTAL VALUE	AL ESTATE TAXES AND SPECIAL A S.D.	SSESSMENTS 01/20	/89 PAGE NO	2625
A/R RED FACTOR 04.0546 OTH RED FACTOR 05.2538 OWNER'S NAME MAILING ADDRESS 5-23-88 TRNSF FROM 18-052-130	LAWRENCE COUNTY RE TAX DISTRICT 18-ROME TWP-FAIRLAND DESCRIPTION LAND IMPROVEMENTS TOTAL VALUE	AL ESTATE TAXES AND SPECIAL A S.D.	SSESSMENTS 01/20	/89 PAGE NO	2625 C.D. MEMO
A/R RED FACTOR 04.0546 OTH RED FACTOR 05.2538 OWNER'S NAME MAILING ADDRESS 5-23-88 TRNSF FROM 18-052-130 AYNARD, M. F. & HAZEL C/O TIMOTHY L. ROBERTS	LAWRENCE COUNTY RE TAX DISTRICT 18-ROME TWP-FAIRLAND DESCRIPTION LAND IMPROVEMENTS TOTAL VALUE	AL ESTATE TAXES AND SPECIAL A S.D.	SSESSMENTS 01/20	/89 PAGE NO	2625 C.D. MEMO
A/R RED FACTOR 04.0546 OTH RED FACTOR 05.2538 OWNER'S NAME MAILING ADDRESS 5-23-88 TRNSF FROM 18-052-130	LAWRENCE TAX DISTRICT 18-ROMÉ TWP-FAIRLAND DESCRIPTION LAND IMPROVEMENTS TOTAL VALUE 0.000 MAYNARD, HAZEL -00-00 9 NORTHWOOD TERRACE	AL ESTATE TAXES AND SPECIAL A S.D.	SSESSMENTS 01/20	/89 PAGE NO	2625 C.D. MEMO
A/R RED FACTOR 04.0546 OTH RED FACTOR 05.2538 OWNER'S NAME MAILING ADDRESS 5-23-88 TRNSF FROM 18-052-130 AYNARD, M. F. & HAZEL C/O TIMOTHY L. ROBERTS 907 DUNSINANE RD. SIG NAL MTN TN. 37377	LAWRENCE TAX DISTRICT 18-ROMÉ TWP-FAIRLAND DESCRIPTION LAND IMPROVEMENTS TOTAL VALUE 0.000 MAYNARD, HAZEL -00-00 9 NORTHWOOD TERRACE 0000.00A RES USE CODE 500 00 00 00	AL ESTATE TAXES AND SPECIAL A S.D.	SSESSMENTS 01/20	/89 PAGE NO	2625 C.D. MEMO
A/R RED FACTOR 04.0546 OTH RED FACTOR 05.2538 OWNER'S NAME MAILING ADDRESS 5-23-88 TRNSF FROM 18-052-130 AYNARD, M. F. & HAZEL C/O TIMOTHY L. ROBERTS 907 DUNSINANE RD. SIGNAL MIN TN. 37377 ARCEL-ID 18-052-1300.000 03-23-88 TRNSF TO 18-052-130	LAWRENCE TAX DISTRICT 18-ROMÉ TWP-FAIRLAND DESCRIPTION LAND IMPROVEMENTS TOTAL VALUE 0.000 MAYNARD, HAZEL -00-00 9 NORTHWOOD TERRACE 0000.00A RES USE CODE 500 00 00 00 00.000 MAYNARD, HAZEL -00-00 9 NORTHWOOD TERRACE	AL ESTATE TAXES AND SPECIAL A S.D.	SSESSMENTS 01/20	/89 PAGE NO	2625 C.D. MEMO
A/R RED FACTOR 04.0546 OTH RED FACTOR 05.2538 OWNER'S NAME MAILING ADDRESS 5-23-88 TRNSF FROM 18-052-130 AYNARD, M. F. & HAZEL C/O TIMOTHY L. ROBERTS 907 DUNSINANE RD. SIG NAL MTN TN. 37377 ARCEL-ID 18-052-1300.000 03-23-88 TRNSF TO 18-052-130 AYNARD, HAZEL 2331 CABABLANCA DR. MIRAM MIRAMAR, FLORIDA	LAWRENCE TAX DISTRICT 18-ROMÉ TWP-FAIRLAND DESCRIPTION LAND IMPROVEMENTS TOTAL VALUE 0.000 MAYNARD, HAZEL -00-00 9 NORTHWOOD TERRACE 0000.00A RES USE CODE 500 00 00 00 00.000 MAYNARD, HAZEL -00-00 9 NORTHWOOD TERRACE 0000.00A RES USE CODE 500	AL ESTATE TAXES AND SPECIAL A S.D.	SSESSMENTS 01/20	/89 PAGE NO	2625 C.D. MEMO
A/R RED FACTOR 04.0546 OTH RED FACTOR 05.2538 OWNER'S NAME MAILING ADDRESS 5-23-88 TRNSF FROM 18-052-130 AYNARD, M. F. & HAZEL C/O TIMOTHY L. ROBERTS 907 DUNSINANE RD. SIG NAL MIN TN. 37377 ARCEL-ID 18-052-1300.000 03-23-88 TRNSF TO 18-052-130 MAYNARD, HAZEL 2331 CABABLANCA DR. MIRAM MIRAMAR, FLORIDA ARCEL-ID 18-052-1300.000	LAWRENCE COUNTY RE TAX DISTRICT 18-ROMÉ TWP-FAIRLAND DESCRIPTION LAND IMPROVEMENTS TOTAL VALUE 00.000 MAYNARD, HAZEL -00-00 9 NORTHWOOD TERRACE 0000.00A RES USE CODE 500 00 00 00 00.000 MAYNARD, HAZEL -00-00 9 NORTHWOOD TERRACE 0000.00A RES USE CODE 500 00 00 00	AL ESTATE TAXES AND SPECIAL A S.D.	SSESSMENTS 01/20	/89 PAGE NO	2625 C.D. MEMO
A/R RED FACTOR 04.0546 OTH RED FACTOR 05.2538 OWNER'S NAME MAILING ADDRESS 5-23-88 TRNSF FROM 18-052-130 AYNARD, M. F. & HAZEL C/O TIMOTHY L. ROBERTS 907 DUNSINANE RD. SIG NAL MIN TN. 37377 ARCEL-ID 18-052-1300.000 03-23-88 TRNSF TO 18-052-130 MAYNARD, HAZEL 2331 CABABLANCA DR. MIRAM MIRAMAR, FLORIDA ARCEL-ID 18-052-1300.000	LAWRENCE COUNTY RE TAX DISTRICT 18-ROMÉ TWP-FAIRLAND DESCRIPTION LAND IMPROVEMENTS TOTAL VALUE 0.000 MAYNARD, HAZEL -00-00 9 NORTHWOOD TERRACE 0000.00A RES USE CODE 500 00 00 00 00.000 MAYNARD, HAZEL -00-00 9 NORTHWOOD TERRACE 0000.00A RES USE CODE 500 00 00 00	AL ESTATE TAXES AND SPECIAL A S.D.	SSESSMENTS 01/20	/89 PAGE NO	2625 C.D. MEMO
A/R RED FACTOR 04.0546 OTH RED FACTOR 05.2538 OWNER'S NAME MAILING ADDRESS 5-23-88 TRNSF FROM 18-052-130 AYNARD, M. F. & HAZEL C/O TIMOTHY L. ROBERTS 907 DUNSINANE RD. SIG NAL MTN TN. 37377 ARCEL-ID 18-052-1300.000 03-23-88 TRNSF TO 18-052-130 AYNARD, HAZEL 2331 CABABLANCA DR. MIRAM MIRAMAR, FLORIDA PARCEL-ID 18-052-1300.000 03-23-88 TRNSF FROM 18-052-130 05-23-88 TRNSF FROM 18-052-130	LAWRENCE COUNTY RE TAX DISTRICT 18-ROMÉ TWP-FAIRLAND DESCRIPTION LAND IMPROVEMENTS TOTAL VALUE 0.000 MAYNARD, HAZEL -00-00 9 NORTHWOOD TERRACE 0000.00A RES USE CODE 500 00 00 00 00.000 MAYNARD, HAZEL -00-00 9 NORTHWOOD TERRACE 0000.00A RES USE CODE 500 00 00 00	AL ESTATE TAXES AND SPECIAL A S.D.	SSESSMENTS 01/20	/89 PAGE NO	2625 C.D. MEMO
A/R RED FACTOR 04.0546 OTH RED FACTOR 05.2538 OWNER'S NAME MAILING ADDRESS 5-23-88 TRNSF FROM 18-052-130 AYNARD, M. F. & HAZEL C/O TIMOTHY L. ROBERTS 907 DUNSINANE RD. SIG NAL MTN TN. 37377 ARCEL-ID 18-052-1300.000 03-23-88 TRNSF TO 18-052-130 AYNARD, HAZEL 2331 CABABLANCA DR. MIRAM MIRAMAR, FLORIDA ARCEL-ID 18-052-1300.000 03-23-88 TRNSF FROM 18-052-130 05-23-88 TRNSF FROM 18-052-130 05-23-88 TRNSF TO 18-052-130	LAWRENCE TAX DISTRICT 18-ROMÉ TWP-FAIRLAND DESCRIPTION LAND IMPROVEMENTS TOTAL VALUE 0.000 MAYNARD, HAZEL -00-00 9 NORTHWOOD TERRACE 0000.00A RES USE CODE 500 00 00 00 00.000 MAYNARD, HAZEL -00-00 9 NORTHWOOD TERRACE 0000.00A RES USE CODE 500 00 00 00 00.000 MAYNARD, M. F. & HAZEL -00-00 10 NORTHWOOD TERR	AL ESTATE TAXES AND SPECIAL A S.D.	SSESSMENTS 01/20	/89 PAGE NO	2625 C.D. MEMO
A/R RED FACTOR 04.0546 OTH RED FACTOR 05.2538 OWNER'S NAME MAILING ADDRESS 5-23-88 TRNSF FROM 18-052-130 AYNARD, M. F. & HAZEL C/O TIMOTHY L. ROBERTS 907 DUNSINANE RD. SIGNAL MTN TN. 37377 ARCEL-ID 18-052-1300.000 03-23-88 TRNSF TO 18-052-130 AYNARD, HAZEL 2331 CABABLANCA DR. MIRAM MIRAMAR, FLORIDA PARCEL-ID 18-052-1300.000 03-23-88 TRNSF FROM 18-052-130 05-23-88 TRNSF TO 18-052-130	LAWRENCE TAX DISTRICT         COUNTY RE 18-ROMÉ TWP-FAIRLAND           DESCRIPTION           LAND         IMPROVEMENTS         TOTAL VALUE           D0.000         MAYNARD, HAZEL         TOTAL VALUE           -00-00 9         NORTHWOOD TERRACE         500           000         00         00         00           00.000         MAYNARD, HAZEL         500         00           00.000         MAYNARD, HAZEL         -00-00 9         NORTHWOOD TERRACE           -00-00 9         NORTHWOOD TERRACE         000         00           00         00         00         00           00         00         00         00           00         00         00         00           00         00         00         00           00         00         00         00           00         00         00         00           00         00         00         00           00         00         00         00           00         00         00         00           00         00         00         00           00         00         NORTHWOOD TERR         000 <td>AL ESTATE TAXES AND SPECIAL A S.D.</td> <td>SSESSMENTS 01/20</td> <td>/89 PAGE NO</td> <td>2625 C.D. MEMO</td>	AL ESTATE TAXES AND SPECIAL A S.D.	SSESSMENTS 01/20	/89 PAGE NO	2625 C.D. MEMO
A/R RED FACTOR 04.0546 OTH RED FACTOR 05.2538 OWNER'S NAME MAILING ADDRESS 5-23-88 TRNSF FROM 18-052-130 AYNARD, M. F. & HAZEL C/O TIMOTHY L. ROBERTS 907 DUNSINANE RD. SIG NAL MIN TN. 37377 ARCEL-ID 18-052-1300.000 03-23-88 TRNSF TO 18-052-130 AYNARD, HAZEL 2331 CABABLANCA DR. MIRAM MIRAMAR, FLORIDA ARCEL-ID 18-052-1300.000 03-23-88 TRNSF FROM 18-052-130 05-23-88 TRNSF FROM 18-052-130 05-23-88 TRNSF FROM 18-052-130 05-23-88 TRNSF FROM 18-052-130 05-23-88 TRNSF FROM 18-052-130 01LLON, LEE & ERNESTINE RT. 3 BCX 433 PROCTORVILLE, OHID OARCEL-ID 18-052-1400.000	LAWRENCE COUNTY RE TAX DISTRICT 18-ROMÉ TWP-FAIRLAND DESCRIPTION LAND IMPROVEMENTS TOTAL VALUE 00.000 MAYNARD, HAZEL -00-00 9 NORTHWOOD TERRACE 0000.00A RES USE CODE 500 00 00 00 00.000 MAYNARD, HAZEL -00-00 9 NORTHWOOD TERRACE 0000.00A RES USE CODE 500 00 00 00 00.000 MAYNARD, M. F. & HAZEL 0.000 ROBERTS, TIMOTHY LEE -00-00 10 NORTHWOOD TERR 0000.00A RES USE CODE 599	AL ESTATE TAXES AND SPECIAL A S.D.	SSESSMENTS 01/20	/89 PAGE NO	2625 C.D. MEMO
A/R RED FACTOR 04.0546 OTH RED FACTOR 05.2538 OWNER'S NAME MAILING ADDRESS 5-23-88 TRNSF FROM 18-052-130 AYNARD, M. F. & HAZEL C/O TIMOTHY L. ROBERTS 907 DUNSINANE RD. SIGNAL MTN TN. 37377 ARCEL-ID 18-052-1300.000 03-23-88 TRNSF TO 18-052-130 04YNARD, HAZEL 2331 CABABLANCA DR. MIRAM MIRAMAR, FLORIDA PARCEL-ID 18-052-1300.000 03-23-88 TRNSF FROM 18-052-130 05-23-88 TRNSF TO 18-052-1400.000	LAWRENCE TAX DISTRICT         COUNTY RE 18-ROMÉ TWP-FAIRLAND           DESCRIPTION           LAND         IMPROVEMENTS         TOTAL VALUE           00.000         MAYNARD, HAZEL         -00-00 9 NORTHWOOD TERRACE 0000.00A         RES USE CODE 500           00         00         00         00           00.000         MAYNARD, HAZEL         -00-00 9 NORTHWOOD TERRACE 0000.00A         500           00         00         00         00           00.000         MAYNARD, HAZEL         -00-00 9 NORTHWOOD TERRACE 0000.00A         500           00         00         00         00           00         00         00         00           00         00         00         00           00         00         00         00           00         00         00         00           00         00         00         00           00         00         00         00           000         00         00         00           000         00         RES USE CODE         599           1,330         770         2,100           -00-00         11 NOR THWOOD TERR         12	AL ESTATE TAXES AND SPECIAL A S.D.	SSESSMENTS 01/20	/89 PAGE NO	2625 C.D. MEMO
A/R RED FACTOR 04.0546 OTH RED FACTOR 05.2538 OWNER'S NAME MAILING ADDRESS 5-23-88 TRNSF FROM 18-052-130 AYNARD, M. F. & HAZEL C/O TIMOTHY L. ROBERTS 907 DUNSINANE RD. SIGNAL MTN TN. 37377 ARCEL-ID 18-052-1300.000 3-23-88 TRNSF TO 18-052-130 03-23-88 TRNSF TO 18-052-130 04YNARD, HAZEL 2331 CABABLANCA DR. MIRAM MIRAMAR, FLORIDA PARCEL-ID 18-052-1300.000 03-23-88 TRNSF FROM 18-052-130 05-23-88 TRNSF TO 18-052-130 01LLON, LEE & ERNESTINE RT. 3 BCX 433 PROCTORVILLE, OHIO PARCEL-ID 18-052-1500.000	LAWRENCE TAX DISTRICT         COUNTY RE 18-ROMÉ TWP-FAIRLAND           DESCRIPTION           LAND         IMPROVEMENTS         TOTAL VALUE           0.000         MAYNARD, HAZEL         TOTAL VALUE           -00-00 9 NORTHWOOD TERRACE 0000.00A         RES USE CODE 500           00         00         00           00.000         MAYNARD, HAZEL         -00-00 9 NORTHWOOD TERRACE 0000.00A         RES USE CODE 500           00         00         00         00           00.000         MAYNARD, HAZEL         -00-00 9 NORTHWOOD TERRACE 0000.00A         RES USE CODE 500           00         00         00         00           00         00         00         00           00         00         00         00           00         00         00         00           00         00         00         00           00         00         00         00           00         00         00         00           000         00         RES USE CODE 599           1,330         770         2,100           -00-00         11         NORTHWOOD TERR           12         0000.00A         RES USE CODE 500	AL ESTATE TAXES AND SPECIAL A S.D.	SSESSMENTS 01/20	/89 PAGE NO	2625 C.D. MEMO
A/R RED FACTOR 04.0546 OTH RED FACTOR 05.2538 OWNER'S NAME MAILING ADDRESS 5-23-88 TRNSF FROM 18-052-130 AYNARD, M. F. & HAZEL C/O TIMOTHY L. ROBERTS 907 DUNSINANE RD. SIG NAL MIN TN. 37377 ARCEL-ID 18-052-1300.000 03-23-88 TRNSF TO 18-052-130 AYNARD, HAZEL 2331 CABABLANCA DR. MIRAM MIRAMAR, FLORIDA PARCEL-ID 18-052-1300.000 03-23-88 TRNSF FROM 18-052-130 05-23-88 TRNSF FROM 18-052-130 01LLON, LEE & ERNESTINE RT. 3 BCX 433 PROCTORVILLE, OHIO PARCEL-ID 18-052-1400.000 DILLON, LEE RT. 3 BCX 433 PROCTORVILLE, OHIO PARCEL-ID 18-052-1500.000 HUTCHINSON, PHILLIP & STONE, HUTCHINSON, PHILLIP & STONE, HUTCHINSON, PHILLIP & STONE, HUTCHINSON, PHILLIP & STONE,	LAWRENCE TAX DISTRICT         COUNTY RE 18-ROMÉ TWP-FAIRLAND           DESCRIPTION           LAND         IMPROVEMENTS         TOTAL VALUE           00.000         MAYNARD, HAZEL         TOTAL VALUE           -00-00 9 NORTHWOOD TERRACE 0000.00A         RES USE CODE 500           00         00         00           00         00         00           00.000         MAYNARD, HAZEL         -00-00 9 NORTHWOOD TERRACE 0000.00A           -00-00 9 NORTHWOOD TERRACE 0000.00A         RES USE CODE 500           00         00         00           00         00         00           00         00         00           000.000         RES USE CODE 500           000         00           000.000         RES USE CODE 500           000.000         RES USE CODE 599           1,330         770         2,100           -00-00         11 NORTHWOOD TERR           12         0000.00A         RES USE CODE 500           2,660         17,990         20,650           R         -00-00         13 NORTHWOOD TERRACE	AL ESTATE TAXES AND SPECIAL A S.D.  TAXES CHARGED  DECEME TAXE	SSESSMENTS 01/20	/89 PAGE NO	2625 C.D. MEMO
A/R RED FACTOR 04.0546 OTH RED FACTOR 05.2538 OWNER'S NAME MAILING ADDRESS 5-23-88 TRNSF FROM 18-052-130 AYNARD, M. F. & HAZEL C/O TIMOTHY L. ROBERTS 907 DUNSINANE RD. SIGNAL MIN TN. 37377 ARCEL-ID 18-052-1300.000 03-23-88 TRNSF TO 18-052-130 MAYNARD, HAZEL 231 CABABLANCA DR. MIRAM MIRAMAR, FLORIDA PARCEL-ID 18-052-1300.000 03-23-88 TRNSF FROM 18-052-130 05-23-88 TRNSF FROM 18-052-150 05-23-88 TRNSF FROM 18-052-150 05-23-23-25 05-23-25 05-23-25 05-23-25 05-23-25 05-23-25 05-23-25 05-23-25 05-23-25 05-23-25 05-23-25 05-23-25 05-23-25 05-23-25 05-23-25 05-23-25 05-23-25 05-23-25 05-23-25 05-23-25	LAWRENCE TAX DISTRICT         COUNTY RE 18-ROMÉ TWP-FAIRLAND           DESCRIPTION           LAND         IMPROVEMENTS         TOTAL VALUE           00.000         MAYNARD, HAZEL         TOTAL VALUE           -00-00 9         NORTHWOOD TERRACE 0000.00A         RES USE CODE         500           00         00         00         00           00.000         MAYNARD, HAZEL         -00-00 9         NORTHWOOD TERRACE 0000.00A         500           00         00         00         00         00           00.000         MAYNARD, HAZEL         -00-00 9         NORTHWOOD TERRACE 0000.00A         500           00         00         00         00         00           00         00         00         00         00           00         00         00         00         00           00         00         00         00         00           000.000         RES USE CODE         500         2,100           -00-00         11         NORTHWOOD TERR         12           0000.00A         RES USE CODE         500           2,660         17,990         20,650           R         -00-00         13         NORTH	AL ESTATE TAXES AND SPECIAL A S.D.	SSESSMENTS 01/20	/89 PAGE NO	2625 C.D. MEMO
A/R RED FACTOR 04.0546 OTH RED FACTOR 05.2538 OWNER'S NAME MAILING ADDRESS 5-23-88 TRNSF FROM 18-052-130 AYNARD, M. F. & HAZEL C/O TIMOTHY L. ROBERTS 907 DUNSINANE RD. SIG NAL MIN TN. 37377 ARCEL-ID 18-052-1300.000 03-23-88 TRNSF TO 18-052-130 AYNARD, HAZEL 2331 CABABLANCA DR. MIRAM MIRAMAR, FLORIDA PARCEL-ID 18-052-1300.000 03-23-88 TRNSF FROM 18-052-130 05-23-88 TRNSF FROM 18-052-130 01LLON, LEE & ERNESTINE RI. 3 BOX 433 PROCTORVILLE, OHIO PARCEL-ID 18-052-1400.000 DILLON, LEE RI. 3 BOX 433 PROCTORVILLE, OHIO PARCEL-ID 18-052-1500.000 HUTCHINSON, PHILLIP & STONE, HONDA C.	LAWRENCE TAX DISTRICT         COUNTY RE 18-ROMÉ TWP-FAIRLAND           DESCRIPTION           LAND         IMPROVEMENTS         TOTAL VALUE           0.000         MAYNARD, HAZEL         TOTAL VALUE           -00-00 9 NORTHWOOD TERRACE 0000.00A         RES USE CODE         500           00         00         00         00           00.000         MAYNARD, HAZEL         -00-00 9 NORTHWOOD TERRACE 0000.00A         500           -00-00 9 NORTHWOOD TERRACE 0000.00A         RES USE CODE 500         500           00         00         00         00           00         00         00         00           00.000         MAYNARD, M. F. & HAZEL         -00-00 10 NORTHWOOD TERRACE 0000.00A         SUSE CODE 500           00.000         MAYNARD, M. F. & HAZEL         -00-00 11 NORTHWOOD TERR 0000.00A         RES USE CODE 599           1,330         770         2,100           -00-00 11 NORTHWOOD TERR         12           0000.00A         RES USE CODE 500           2,660         17,990         20,650           R         -00-00 13 NORTHWOOD TERRACE 0000.00A         RES USE CODE 510           1,330         00         1,330	AL ESTATE TAXES AND SPECIAL A TAXES CHARGED DECEME TAXES UCKN A V SMORE	SSESSMENTS 01/20	/89 PAGE NO	2625 C.D. MEMO
A/R RED FACTOR 04.0546 OTH RED FACTOR 05.2538 OWNER'S NAME MAILING ADDRESS 5-23-88 TRNSF FROM 18-052-130 AYNARD, M. F. & HAZEL C/O TIMOTHY L. ROBERTS 907 DUNSINANE RD. SIGNAL MTN TN. 37377 ARCEL-1D 18-052-1300.000 03-23-88 TRNSF TO 18-052-130 AYNARD, HAZEL 2331 CABABLANCA DR. MIRAM MIRAMAR, FLORIDA PARCEL-ID 18-052-1300.000 03-23-88 TRNSF FROM 18-052-130 05-23-88 TRNSF FROM 18-052-1400.000 05-23-88 TRNSF FROM 18-052-1400.000 05-23-23-88 TRNSF FROM 18-052-1400.000 05-23-23-88 TRNSF FROM 18-052-1600.000 05-23-23-23-23-23 PROCTORVILLE, OHIO 45669 PARCEL-1D 18-052-1600.000 HUTCHINSON, PHILLIP & STONE, HONDA C. RT. 3 BOX 372A PROCTORVILLE, OHID 45669 PROCTORVILLE, OHID 45669	LAWRENCE TAX DISTRICT         COUNTY RE 18-ROMÉ TWP-FAIRLAND           DESCRIPTION           LAND         IMPROVEMENTS         TOTAL VALUE           0.000         MAYNARD, HAZEL         -00-00 9 NORTHWOOD TERRACE 0000.00A         FERSUSE CODE 500           00         00         00         00           00.000         MAYNARD, HAZEL         -00-00 9 NORTHWOOD TERRACE 0000.00A         FERSUSE CODE 500           00         00         00         00           00.000         MAYNARD, HAZEL         -00-00 9 NORTHWOOD TERRACE 0000.00A         FES USE CODE 500           00         00         00         00         00           00         00         00         00         00           000.000         MAYNARD, M. F. & HAZEL         -00-00 10 NORTHWOOD TERRACE         -00-00           0000.00A         RES USE CODE 500         -00-00         1,330           -00-00 11 NORTHWOOD TERR         12         0000.00A         RES USE CODE 500           2,660         17,990         20,650         -00-00 13 NORTHWOOD TERRACE           0000.00A         RES USE CODE 510         1,330         00         1,330           R         -00-00 14 NORTHWOOD TERRACE         0000.00A         RES USE CODE 500         1,330	AL ESTATE TAXES AND SPECIAL A S.D.  TAXES CHARGED  DECEME TAXE	SSESSMENTS 01/20	/89 PAGE NO	2625 C.D. MEMO
A/R RED FACTOR 04.0546 OTH RED FACTOR 05.2538 OWNER'S NAME MAILING ADDRESS 5-23-88 TRNSF FROM 18-052-130 AYNARD, M. F. & HAZEL C/O TIMOTHY L. ROBERTS 907 DUNSINANE RD. SIGNAL MTN TN. 37377 ARCEL-ID 18-052-1300.000 03-23-88 TRNSF TO 18-052-130 04YNARD, HAZEL 2331 CABABLANCA DR. MIRAM MIRAMAR, FLORIDA DARCEL-ID 18-052-1300.000 03-23-88 TRNSF FROM 18-052-130 05-23-88 TRNSF FROM 18-052-130 05-23-88 TRNSF TO 18-052-130 05-23-88 TRNSF TO 18-052-130 01LLON, LEE & ERNESTINE RT. 3 BCX 433 PROCTORVILLE, OHIO DARCEL-ID 18-052-1500.000 01LLON, LEE RT. 3 BCX 433 PROCTORVILLE, OHIO PARCEL-ID 18-052-1500.000 HUTCHINSON, PHILLIP & STONE, HONDA C. RT. 3 BOX 372A PROCTORVILLE, OHIO 45669 PARCEL-ID 18-052-1700.000 HUTCHINSON, PHILLIP & STONE, HONDA C. RT. 3 BOX 372A PROCTORVILLE, OHIO 45669 PARCEL-ID 18-052-1700.000 LIMERMAN, FERNE	LAWRENCE TAX DISTRICT         18-ROMÉ         TWP-FAIRLAND           DESCRIPTION           LAND         IMPROVEMENTS         TOTAL VALUE           0.000         MAYNARD, HAZEL         TOTAL VALUE           -00-00 9 NORTHWOOD TERRACE 0000.00A         RES USE CODE 500           00         00         00           00.000         MAYNARD, HAZEL         -00-00 9 NORTHWOOD TERRACE 0000.00A           -00-00 9 NORTHWOOD TERRACE 0000.00A         RES USE CODE 500           00         00         00           00         00         00           00         00         00           000.000         MAYNARD, M. F. & HAZEL           -00-00 10 NORTHWOOD TERRACE 0000.00A         RES USE CODE 500           0000.00A         RES USE CODE 599           1,330         770         2,100           -00-00 11 NORTHWOOD TERR         12           0000.00A         RES USE CODE 500           2,660         17,990         20,650           R         -00-00 13 NORTHWOOD TERRACE 0000.00A         RES USE CODE 510           1,330         00         1,330           R         -00-00 14 NORTHWOOD TERRACE 0000.00A         SUSE CODE 500           1,330         00         1,330 <td>AL ESTATE TAXES AND SPECIAL A TAXES CHARGED DECEME TAXES UCKN A V SMORE</td> <td>SSESSMENTS 01/20</td> <td>/89 PAGE NO</td> <td>2625 C.D. MEMO</td>	AL ESTATE TAXES AND SPECIAL A TAXES CHARGED DECEME TAXES UCKN A V SMORE	SSESSMENTS 01/20	/89 PAGE NO	2625 C.D. MEMO
A/R RED FACTOR 04.0546 OTH RED FACTOR 05.2538 OWNER'S NAME MAILING ADDRESS 5-23-88 TRNSF FROM 18-052-130 AYNARD, M. F. & HAZEL C/O TIMOTHY L. ROBERTS 907 DUNSINANE RD. SIG NAL MTN TN. 37377 ARCEL-ID 18-052-1300.000 03-23-88 TRNSF TO 18-052-130 AYNARD, HAZEL 2331 CABABLANCA DR. MIRAM MIRAMAR, FLORIDA ARCEL-ID 18-052-1300.000 03-23-88 TRNSF FROM 18-052-130 05-23-88 TRNSF FROM 18-052-130 05-23-88 TRNSF FROM 18-052-130 05-23-88 TRNSF FROM 18-052-130 05-23-88 TRNSF FROM 18-052-130 011LON, LEE & ERNESTINE RI. 3 BOX 433 PROCTORVILLE, OHIO PARCEL-ID 18-052-1400.000 DILLON, LEE RI. 3 BOX 433 PROCTORVILLE, OHIO PARCEL-ID 18-052-1500.000 HUTCHINSON, PHILLIP & STONE, HONDA C. RI. 3 BOX 372A PROCTORVILLE, OHIO 45669 PARCEL-ID 18-052-1700.000 HUTCHINSON, PHILLIP & STONE, HONDA C. RI. 3 BOX 372A PROCTORVILLE, OHIO 45669 PARCEL-ID 18-052-1700.000 HUTCHINSON, PHILLIP & STONE, HONDA C. RI. 3 BOX 372A PROCTORVILLE, OHIO 45669 PARCEL-ID 18-052-1700.000	LAWRENCE TAX DISTRICT         18-ROMÉ TWP-FAIRLAND           DESCRIPTION           LAND         IMPROVEMENTS         TOTAL VALUE           0.000         MAYNARD, HAZEL         -00-00 9 NORTHWOOD TERRACE 0000.00A         RES USE CODE 500           00         00         00         00           00.000         MAYNARD, HAZEL         -00-00 9 NORTHWOOD TERRACE 0000.00A         500           00         00         00         00           00.000         MAYNARD, HAZEL         -00-00 9 NORTHWOOD TERRACE 0000.00A         500           00         00         00         00           00         00         00         00           00         00         00         00           000.000         MAYNARD, M. F. & HAZEL         -00-00         10 NORTHWOOD TERRACE 0000.00A         RES USE CODE 500           000.000         ROBERTS, TIMOTHY LEE         -00-00 11 NORTHWOOD TERR         12           0000.00A         RES USE CODE 500         2,100           -00-00 11 NORTHWOOD TERR         12           0000.00A         RES USE CODE 510           1,330         00         1,330           R         -00-00 14 NORTHWOOD TERRACE 0000.00A         RES USE CODE 500           1,330 </td <td>AL ESTATE TAXES AND SPECIAL A TAXES CHARGED DECEME TAXES UCKN A V SMORE</td> <td>SSESSMENTS 01/20</td> <td>/89 PAGE NO</td> <td>2625 C.D. MEMO</td>	AL ESTATE TAXES AND SPECIAL A TAXES CHARGED DECEME TAXES UCKN A V SMORE	SSESSMENTS 01/20	/89 PAGE NO	2625 C.D. MEMO
A/R RED FACTOR 04.0546 OTH RED FACTOR 05.2538 OWNER'S NAME MAILING ADDRESS 5-23-88 TRNSF FROM 18-052-130 AYNARD, M. F. & HAZEL C/O TIMOTHY L. ROBERTS 907 DUNSINANE RD. SIG NAL MTN TN. 37377 ARCEL-1D 18-052-1300.000 03-23-88 TRNSF TO 18-052-130 AYNARD, HAZEL 2331 CABABLANCA DR. MIRAM MIRAMAR, FLORIDA ARCEL-ID 18-052-1300.000 03-23-88 TRNSF FROM 18-052-130 05-23-88 TRNSF FROM 18-052-1400.000 05-23-88 TRNSF FROM 18-052-1500.000 HUTCHINSON, PHILLIP & STONE, HONDA C. RT. 3 BOX 372A PROCTORVILLE, OHIO 45669 PARCEL-ID 18-052-1600.000 HUTCHINSON, PHILLIP & STONE, HUNTINGTON, W. VA. PARCEL-ID 18-052-1700.000	LAWRENCE TAX DISTRICT         18-ROMÉ TWP-FAIRLAND           DESCRIPTION           LAND         IMPROVEMENTS         TOTAL VALUE           -00-00         9 NORTHWOOD TERRACE 0000.00A         TOTAL VALUE           -00-00         9 NORTHWOOD TERRACE 0000.00A         SECODE         500           00         00         00         00           00.000         MAYNARD, HAZEL         -00-00         9 NORTHWOOD TERRACE 0000.00A         SECODE           -00-00         9 NORTHWOOD TERRACE 0000.00A         SECODE         500           00         00         00         00           00         00         00         00           00         00         00         00           000.000         RES USE CODE         500           000.000         RES USE CODE         599           1,330         770         2,100           -00-00         11 NORTHWOOD TERR         12           0000.00A         RES USE CODE         500           2,660         17,990         20,650           R         -00-00         13 NORTHWOOD TERRACE           0000.00A         RES USE CODE         510           1,330         00         1,330 </td <td>AL ESTATE TAXES AND SPECIAL A TAXES CHARGED DECEME TAXES UDAN A N SANDA Same -</td> <td>SSESSMENTS 01/20</td> <td>INTEREST RATE PAGE NO 2</td> <td>2625 C.D. MEMO</td>	AL ESTATE TAXES AND SPECIAL A TAXES CHARGED DECEME TAXES UDAN A N SANDA Same -	SSESSMENTS 01/20	INTEREST RATE PAGE NO 2	2625 C.D. MEMO
A/R RED FACTOR 04.0546 OTH RED FACTOR 05.2538 OWNER'S NAME MAILING ADDRESS 5-23-88 TRNSF FROM 18-052-130 AYNARD, M. F. & HAZEL C/O TIMOTHY L. ROBERTS 907 DUNSINANE RD. SIGNAL MTN TN. 37377 ARCEL-ID 18-052-1300.000 03-23-88 TRNSF TO 18-052-130 AYNARD, HAZEL 2331 CABABLANCA DR. MIRAM MIRAMAR, FLORIDA DARCEL-ID 18-052-1300.000 03-23-88 TRNSF FROM 18-052-130 01LLON, LEE & ERNESTINE RT. 3 BOX 433 PROCTORVILLE, OHIO DARCEL-ID 18-052-1400.000 DILLON, LEE RT. 3 BOX 433 PROCTORVILLE, OHIO DARCEL-ID 18-052-1500.000 HUTCHINSON, PHILLIP & STONE, HONDA C. RT. 3 BOX 372A PROCTORVILLE, OHIO 45669 PARCEL-ID 18-052-1600.000 HUTCHINSON, PHILLIP & STONE, HONDA C. RT. 3 BOX 372A PROCTORVILLE, OHIO 45669 PARCEL-ID 18-052-1700.000 LILLON, LEE AT. 3 BOX 372A PROCTORVILLE, OHIO 45669 PARCEL-ID 18-052-1700.000 CIMMERMAN, FERNE 63 FAIRFAX DR. HUNTINGTON, W. VA. PARCEL-ID 18-052-1800.000 05-19-88 TRNSF TO 18-052-18	LAWRENCE TAX DISTRICT         18-ROMÉ TWP-FAIRLAND           DESCRIPTION           LAND         IMPROVEMENTS         TOTAL VALUE           -00-00         9 NORTHWOOD TERRACE 0000.00A         TOTAL VALUE           -00-00         9 NORTHWOOD TERRACE 0000.00A         SECODE         500           00         00         00         00           00.000         MAYNARD, HAZEL         -00-00         9 NORTHWOOD TERRACE 0000.00A         SECODE           -00-00         9 NORTHWOOD TERRACE 0000.00A         SECODE         500           00         00         00         00           00         00         00         00           00         00         00         00           000.000         RES USE CODE         500           000.000         RES USE CODE         599           1,330         770         2,100           -00-00         11 NORTHWOOD TERR         12           0000.00A         RES USE CODE         500           2,660         17,990         20,650           R         -00-00         13 NORTHWOOD TERRACE           0000.00A         RES USE CODE         510           1,330         00         1,330 </td <td>AL ESTATE TAXES AND SPECIAL A TAXES CHARGED DECEME TAXES UDAN A N SANDA Same -</td> <td>SSESSMENTS 01/20</td> <td>INTEREST RATE PAGE NO 2</td> <td>2625 C.D. MEMO</td>	AL ESTATE TAXES AND SPECIAL A TAXES CHARGED DECEME TAXES UDAN A N SANDA Same -	SSESSMENTS 01/20	INTEREST RATE PAGE NO 2	2625 C.D. MEMO
A/R RED FACTOR 04.0546 OTH RED FACTOR 05.2538 OWNER'S NAME MAILING ADDRESS 5-23-88 TRNSF FROM 18-052-130 AYNARD, M. F. & HAZEL C/O TIMOTHY L. ROBERTS 907 DUNSINANE RD. SIGNAL MTN TN. 37377 ARCEL-1D 18-052-1300.000 03-23-88 TRNSF TO 18-052-130 AYNARD, HAZEL 2331 CABABLANCA DR. MIRAM MIRAMAR, FLORIDA PARCEL-ID 18-052-1300.000 03-23-88 TRNSF FROM 18-052-130 05-23-88 TRNSF FROM 18-052-130 05-110 18-052-1400.000 HUTCHINSON, PHILLIP & STONE, HONDA C. RT. 3 BOX 372A PROCTORVILLE, OHIO 45669 PARCEL-ID 18-052-1600.000 HUTCHINSON, PHILLIP & STONE, HONDA C. RT. 3 BOX 372A PROCTORVILLE, OHIO 45669 PARCEL-ID 18-052-1700.000 HUTCHINSON, PHILLIP & STONE, HONDA C. RT. 3 BOX 372A PROCTORVILLE, OHIO 45669 PARCEL-ID 18-052-1800.000 05-19-88 TRNSF TO 18-052-180 HEGWOOD, SALLY A. & JOE #45 SHERWOOD AVE	LAWRENCE TAX DISTRICT         18-ROMÉ TWP-FAIRLAND           DESCRIPTION           LAND         IMPROVEMENTS         TOTAL VALUE           -00-00         9 NORTHWOOD TERRACE 0000.00A         TOTAL VALUE           -00-00         9 NORTHWOOD TERRACE 0000.00A         SECODE         500           00         00         00         00           00.000         MAYNARD, HAZEL         -00-00         9 NORTHWOOD TERRACE 0000.00A         SECODE           -00-00         9 NORTHWOOD TERRACE 0000.00A         SECODE         500           00         00         00         00           00         00         00         00           00         00         00         00           000.000         RES USE CODE         500           000.000         RES USE CODE         599           1,330         770         2,100           -00-00         11 NORTHWOOD TERR         12           0000.00A         RES USE CODE         500           2,660         17,990         20,650           R         -00-00         13 NORTHWOOD TERRACE           0000.00A         RES USE CODE         510           1,330         00         1,330 </td <td>AL ESTATE TAXES AND SPECIAL A TAXES CHARGED DECEME TAXES UDAN A N SANDA Same -</td> <td>SSESSMENTS 01/20</td> <td>INTEREST RATE PAGE NO 2</td> <td>2625 C.D. MEMO</td>	AL ESTATE TAXES AND SPECIAL A TAXES CHARGED DECEME TAXES UDAN A N SANDA Same -	SSESSMENTS 01/20	INTEREST RATE PAGE NO 2	2625 C.D. MEMO
A/R RED FACTOR 04.0546 OTH RED FACTOR 05.2538 OWNER'S NAME MAILING ADDRESS 5-23-88 TRNSF FROM 18-052-130 AYNARD, M. F. & HAZEL C/O TIMOTHY L. ROBERTS 907 DUNSINANE RD. SIGNAL MTN TN. 37377 ARCEL-1D 18-052-1300.000 03-23-88 TRNSF TO 18-052-130 AYNARD, HAZEL 2331 CABABLANCA DR. MIRAM MIRAMAR, FLORIDA PARCEL-ID 18-052-1300.000 03-23-88 TRNSF FROM 18-052-130 05-23-88 TRNSF FROM 18-052-130 05-23-88 TRNSF FROM 18-052-130 05-23-88 TRNSF TO 18-052-130 05-23-88 TRNSF FROM 18-052-130 05-23-88 TRNSF FROM 18-052-130 05-23-88 TRNSF FROM 18-052-130 05-23-88 TRNSF TO 18-052-130 05-23-88 TRNSF TO 18-052-130 05-23-88 TRNSF FROM 18-052-130 05-23-88 TRNSF FROM 18-052-130 05-13-88 TRNSF TO 18-052-130 05-13-88 TRNSF TO 18-052-130 05-13-88 TRNSF TO 18-052-130 05-14000, LEE RT. 3 BOX 433 PROCTORVILLE, OHIO ARCEL-ID 18-052-1600.000 HUTCHINSON, PHILLIP & STONE, HONDA C. RT. 3 BOX 372A PROCTORVILLE, OHIO 45669 PARCEL-ID 18-052-1600.000 HUTCHINSON, PHILLIP & STONE, HONDA C. RT. 3 BOX 372A PROCTORVILLE, OHIO 45669 PARCEL-ID 18-052-1600.000 HUTCHINSON, PHILLIP & STONE, HUNTINGTON, W. VA. PARCEL-ID 18-052-1800.000 05-19-88 TRNSF TO 18-052-180 	LAWRENCE TAX DISTRICT         COUNTY RE 18-ROME TWP-FAIRLAND           DESCRIPTION           LAND         IMPROVEMENTS         TOTAL VALUE           -00-00         9 NORTHWOOD TERRACE 0000.00A         RES USE CODE         500           00         00         00         00           00         00         00         00           00         00         00         00           00         00         00         00           00         00         00         00           00         00         00         00           00         00         00         00           00         00         00         00           00         00         00         00           00         00         00         00           0000.00A         RES USE CODE         500           0000.00A         RES USE CODE         500           1,330         770         2,100           -00-00         13 NORTHWOOD TERRACE         000           0000.00A         RES USE CODE         500           1,330         00         1,330           R         -00-00         14 NORTHWOOD TERRACE <td>AL ESTATE TAXES AND SPECIAL A TAXES CHARGED DECEME TAXE</td> <td>SSESSMENTS 01/20</td> <td>INTEREST RATE PAGE NO 2</td> <td>2625 C.D. MEMO</td>	AL ESTATE TAXES AND SPECIAL A TAXES CHARGED DECEME TAXE	SSESSMENTS 01/20	INTEREST RATE PAGE NO 2	2625 C.D. MEMO
A/R RED FACTOR 04.0546 OTH RED FACTOR 05.2538 OWNER'S NAME MAILING ADDRESS 5-23-88 TRNSF FROM 18-052-130 AYNARD, M. F. & HAZEL C/O TIMOTHY L. ROBERTS 907 DUNSINANE RD. SIGNAL MTN TN. 37377 ARCEL-ID 18-052-1300.000 03-23-88 TRNSF TO 18-052-130 AYNARD, HAZEL 2331 CABABLANCA DR. MIRAM MIRAMAR, FLORIDA PARCEL-ID 18-052-1300.000 03-23-88 TRNSF FROM 18-052-130 05-23-88 TRNSF TO 18-052-130 05-23-88 TRNSF TO 18-052-130 05-10 18-052-1500.000 HUTCHINSON, PHILLIP & STONE, HONDA C. RT. 3 BOX 372A PROCTORVILLE, OHIO 45669 PARCEL-ID 18-052-1600.000 HUTCHINSON, PHILLIP & STONE, HONDA C. RT. 3 BOX 372A PROCTORVILLE, OHIO 45669 PARCEL-ID 18-052-1700.000 HUTCHINSON, PHILLIP & STONE, HUNTINGTON, W. VA. PARCEL-ID 18-052-1700.000 05-19-88 TRNSF TO 18-052-180 000 05-19-88 TRNSF TO 18-052-180 000 05-19-88 TRNSF FROM 18-052-180 01-12-89 02.02	LAWRENCE TAX DISTRICT         COUNTY RE 18-ROME TWP-FAIRLAND           DESCRIPTION           LAND         IMPROVEMENTS         TOTAL VALUE           -00-00         9 NORTHWOOD TERRACE 0000.00A         RES USE CODE         500           00         00         00         00           00         00         00         00           00         00         00         00           00         00         00         00           00         00         00         00           00         00         00         00           00         00         00         00           00         00         00         00           00         00         00         00           00         00         00         00           0000.00A         RES USE CODE         500           0000.00A         RES USE CODE         500           1,330         770         2,100           -00-00         13 NORTHWOOD TERRACE         000           0000.00A         RES USE CODE         500           1,330         00         1,330           R         -00-00         14 NORTHWOOD TERRACE <td>AL ESTATE TAXES AND SPECIAL A TAXES CHARGED DECEME TAXES UDAN A N SANDA Same -</td> <td>SSESSMENTS 01/20</td> <td>INTEREST RATE PAGE NO 2</td> <td>2625 C.D. MEMO</td>	AL ESTATE TAXES AND SPECIAL A TAXES CHARGED DECEME TAXES UDAN A N SANDA Same -	SSESSMENTS 01/20	INTEREST RATE PAGE NO 2	2625 C.D. MEMO
A/R RED FACTOR 04.0546 OTH RED FACTOR 05.2538 OWNER'S NAME MAILING ADDRESS 5-23-88 TRNSF FROM 18-052-130 AYNARD, M. F. & HAZEL C/O TIMOTHY L. ROBERTS 907 DUNSINANE RD. SIGNAL MTN TN. 37377 ARCEL-ID 18-052-1300.000 03-23-88 TRNSF TO 18-052-130 04YNARD, HAZEL 2331 CABABLANCA DR. MIRAM MIRAMAR, FLORIDA DARCEL-ID 18-052-1300.000 03-23-88 TRNSF FROM 18-052-130 05-23-88 TRNSF TO 18-052-130 05-23-88 TRNSF TO 18-052-130 05-23-88 TRNSF TO 18-052-130 01LLON, LEE & ERNESTINE RT. 3 BCX 433 PROCTORVILLE, OHIO DARCEL-ID 18-052-1500.000 01LLON, LEE RT. 3 BCX 433 PROCTORVILLE, OHIO PARCEL-ID 18-052-1500.000 01LLON, LEE RT. 3 BCX 433 PROCTORVILLE, OHIO PARCEL-ID 18-052-1600.000 HUTCHINSON, PHILLIP & STONE, HONDA C. RT. 3 BOX 372A PROCTORVILLE, OHIO 45669 PARCEL-ID 18-052-1600.000 HUTCHINSON, PHILLIP & STONE, HONDA C. RT. 3 BOX 372A PROCTORVILLE, OHIO 45669 PARCEL-ID 18-052-1600.000 LUICHINSON, PHILLIP & STONE, HONDA C. RT. 3 BOX 372A PROCTORVILLE, OHIO 45669 PARCEL-ID 18-052-1600.000 21MMERMAN, FERNE 63 FAIRFAX DR. HUNTINGTON, W. VA. PARCEL-ID 18-052-1800.000 05-19-88 TRNSF TO 18-052-180 HEGWOOD, SALLY A. & JOE #45 SHERWOOD AVE WHEELING, WEST VIRG 26003 PARCEL-ID 18-052-1800.000 05-19-88 TRNSF FROM 18-052-180 PARCEL-ID 18-052-180	LAWRENCE TAX DISTRICT         COUNTY RE 18-ROME TWP-FAIRLAND           DESCRIPTION           LAND         IMPROVEMENTS         TOTAL VALUE           -00-00         9         NORTHWOOD TERRACE 0000.00A         RES         USE CODE         500           00         00         00         00         00         00           00.000         MAYNARD, HAZEL         -00-00 9         NORTHWOOD TERRACE 0000.00A         RES         USE CODE         500           00         00         00         00         00         00           00.000         MAYNARD, M.F. & HAZEL         -00-00 10         NORTHWOOD TERRACE 0000.00A         RES         USE CODE         500           00         00         00         00         00         00           000.000         ROBERTS, TIMOTHY LEE         -00-00 11         NORTHWOOD TERR         12           0000.00A         RES         USE CODE         500         2,660         17,990         20,650           R         -00-00 13         NORTHWOOD TERRACE         0000.00A         RES         USE CODE         500           1,330         00         1,330         00         1,330           R         -00-00 15         NORTHWOOD TERRACE </td <td>AL ESTATE TAXES AND SPECIAL A TAXES CHARGED DECEME TAXES UDAN A N SANDA Same -</td> <td>SSESSMENTS 01/20</td> <td>INTEREST RATE PAGE NO 2</td> <td>2625 C.D. MEMO</td>	AL ESTATE TAXES AND SPECIAL A TAXES CHARGED DECEME TAXES UDAN A N SANDA Same -	SSESSMENTS 01/20	INTEREST RATE PAGE NO 2	2625 C.D. MEMO
A/R RED FACTOR 04.0546 OTH RED FACTOR 05.2538 OWNER'S NAME MAILING ADDRESS 5-23-88 TRNSF FROM 18-052-130 AYNARD, M. F. & HAZEL C/O TIMOTHY L. ROBERTS 907 DUNSINANE RD. SIGNAL MTN TN. 37377 ARCEL-ID 18-052-1300.000 03-23-88 TRNSF TO 18-052-130 AYNARD, HAZEL 2331 CABABLANCA DR. MIRAM MIRAMAR, FLORIDA PARCEL-ID 18-052-1300.000 03-23-88 TRNSF FROM 18-052-130 05-23-88 TRNSF TO 18-052-130 05-23-88 TRNSF TO 18-052-130 05-10 18-052-1500.000 HUTCHINSON, PHILLIP & STONE, HONDA C. RT. 3 BOX 372A PROCTORVILLE, OHIO 45669 PARCEL-ID 18-052-1600.000 HUTCHINSON, PHILLIP & STONE, HONDA C. RT. 3 BOX 372A PROCTORVILLE, OHIO 45669 PARCEL-ID 18-052-1700.000 HUTCHINSON, PHILLIP & STONE, HUNTINGTON, W. VA. PARCEL-ID 18-052-1700.000 05-19-88 TRNSF TO 18-052-180 000 05-19-88 TRNSF TO 18-052-180 000 05-19-88 TRNSF FROM 18-052-180 01-12-89 02.02	LAWRENCE TAX DISTRICT         COUNTY RE 18-ROME TWP-FAIRLAND           DESCRIPTION           LAND         IMPROVEMENTS         TOTAL VALUE           -00-00         9         NORTHWOOD TERRACE 0000.00A         RES         USE CODE         500           00         00         00         00         00         00           00.000         MAYNARD, HAZEL         -00-00 9         NORTHWOOD TERRACE 0000.00A         RES         USE CODE         500           00         00         00         00         00         00           00.000         MAYNARD, M.F. & HAZEL         -00-00 10         NORTHWOOD TERRACE 0000.00A         RES         USE CODE         500           00         00         00         00         00         00           000.000         ROBERTS, TIMOTHY LEE         -00-00 11         NORTHWOOD TERR         12           0000.00A         RES         USE CODE         500         2,660         17,990         20,650           R         -00-00 13         NORTHWOOD TERRACE         0000.00A         RES         USE CODE         500           1,330         00         1,330         00         1,330           R         -00-00 15         NORTHWOOD TERRACE </td <td>AL ESTATE TAXES AND SPECIAL A TAXES CHARGED DECEME TAXES UDAN A N SANDA Same -</td> <td>SSESSMENTS 01/20</td> <td>INTEREST RATE PAGE NO 2</td> <td>2625 C.D. MEMO</td>	AL ESTATE TAXES AND SPECIAL A TAXES CHARGED DECEME TAXES UDAN A N SANDA Same -	SSESSMENTS 01/20	INTEREST RATE PAGE NO 2	2625 C.D. MEMO

.

C3 FAIRFAX DK. HUNTINGTON, W. VA. ARCEL-ID 18-053-0100.000 15-19-88 TRNSF TO 18-053-0100 HEGWOOD, SALLY A. & JOE #456 SHERWOOD AVE WHEELING, WEST VUIR 26003 ARCEL-ID 18-053-0100.000 15-19-88 TRNSF FROM 18-053-0100 15-19-88 TRNSF FROM 18-053-0100 15-19-80	0000.00A 00 0.000 HEG -00-00 16 0000.00A 1,330 0.000 ZIM -00-00 17 0000.00A 1,330	00 WOOD, SALLY A. & NORTHWOOD TERRAG RES USE CODE 00	CE 500 00 JOE CE 500	Robert D. Heqw	TAXES	PENALTY	TAXES	PENALTY	TOTAL DELINQUENT	C.D. DATE	МЕМО
63 FAIRFAX DR. HUNTINGTON, W. VA. ARCEL-ID 18-053-0100.000 05-19-88 TRNSF TO 18-053-0100 HEGWOOD, SALLY A. & JOE #456 SHERWOOD AVE WHEELING, WEST VUIR 26003 ARCEL-ID 18-053-0100.000 05-19-88 TRNSF FROM 18-053-0100 1-12-89 52.02 OSE, ROSALIE H. & BRUCE RT. 3 BOX 431 PROCTORVILLE, OHIO 45669	0000.00A 00 0.000 HEG -00-00 16 0000.00A 1,330 0.000 ZIM -00-00 17 0000.00A 1,330	RES USE CODE 00 WOOD, SALLY A. & NORTHWOOD TERRAG RES USE CODE 00 MERMAN, FERNE	500 00 JOE CE 500								
ARCEL-ID 18-053-0100.000 15-19-88 TRNSF TO 18-053-0100 HEGWOOD, SALLY A. & JOE #456 SHERWOOD AVE WHEELING, WEST VUIR 26003 ARCEL-ID 18-053-0100.000 15-19-88 TRNSF FROM 18-053-0100 15-19-88 TRNSF FROM 18-053-0100 15-19-80 TRNSF FROM 18-000 15-19-80 TRNSF FROM 18-000 15-100000000000000000	0.000 HEG -00-00 16 0000.00A 1.330 0.000 ZIM -00-00 17 0000.00A 1.330	WOOD, SALLY A. & NORTHWOOD TERRAG RES USE CODE 00 MERMAN, FERNE	JOE CE 500								
EGWCOOD, SALLY A. & JOE #456 SHERWOOD AVE WHEELING, WEST VUIR 26003 ARCEL-ID 18-053-0100.000 5-19-88 TRNSF FROM 18-053-0100 1-12-89 52.02 OSE, ROSALIE H. & ITT, SHERRY L. & BRUCE RT. 3 BOX 431 PROCTORVILLE, OHIO 45669	-00-00 16 0000.00A 1,330 0.000 ZIM -00-00 17 0000.00A 1,330	NORTHWOOD TERRAC RES USE CODE 00 1 MERMAN, FERNE	CE 500								
456 SHERWOOD AVE 4456 SHERWOOD AVE WHEELING, WEST VUIR 26003 ARCEL-ID 18-053-0100.000 5-19-88 TRNSF FROM 18-053-0100 1-12-89 52.02 OSE, ROSALIE H. & ITT, SHERRY L. & BRUCE RT. 3 BOX 431 PROCTORVILLE, OHIO 45669	-00-00 16 0000.00A 1,330 0.000 ZIM -00-00 17 0000.00A 1,330	NORTHWOOD TERRAG RES USE CODE 00 MERMAN, FERNE	500			•••••					
WHEELING, WEST VUIR 26003 ARCEL-ID 18-053-0100.000 5-19-88 TRNSF FROM 18-053-0100 1-12-89 52.02 OSE, ROSALIE H. & ITT, SHERRY L. & BRUCE RT. 3 BOX 431 PROCTORVILLE, OHIO 45669	0000.00A 1,330 0.000 ZIM -00-00 17 0000.00A 1,330	RES USE CODE 00 ) MERMAN, FERNE NORTHWOOD TERRAG	500								
5-19-88 TRNSF FROM 18-053-0100 1-12-89 52.02 DSE, ROSALIE H. & ITT, SHERRY L. & BRUCE RT. 3 BOX 431 PROCTORVILLE, OHIO 45669	-00-00 ZIM -00-00 17 0000.00A 1,330	MERMAN, FERNE	1,330	Robert D. Hegw					wp,		
DSE, ROSALIE H. & ITT, SHERRY L. & BRUCE RT. 3 BOX 431 PROCTORVILLE, OHIO 45669	-00-00 17 0000.00A 1,330	MERMAN, FERNE			ood Bi	evcel.	+Sherr	y L. h	litt		
OSE, ROSALIE H. & ITT, SHERRY L. & BRUCE RT. 3 BOX 431 PROCTORVILLE, OHIO 45669	0000.00A 1,330	NORTHWOOD TERRAG						/			
PROCTORVILLE, OHIO 45669	1,330	KES USE CODE	CE	Resalue Dut	• • • • • • • • • • • • • • • • • • • •	•••••	••••••	••••••			
	1,550		500		1		Q4C1	1-130-			
	HUMESITE V.	ALUE LISTED BELO	W	BRUCC L & SHERE	1 Lyxx	Witt	1.2				
OSE, ROSALIE Η. δ	-00-00 18	NORTHWOOD TERRA	CE	••••••	•••••	•••••	•••••	••••••			
K1. 3 BUX 431		RES USE CODE	510	Same Q+C1.			11.				
ARCEL-10 18-053-0300.000	1,330	12,460 13	3,790	Sume							
EMBERTON, VIRGIL & LYNDELL P.C. BOX 26	-00-00 19	NORTHWOOD TERRA	CE	••••••	•••••	•••••	•••••	••••••	••••••••		
PROCTORVILLE, OHIO 45669 ARCEL-ID 18-053-0400.000			7,980								
		ALUE LISTED BELOW									
EMBERTON, VIRGIL & LYNDELL		NOR THWOOD TERRA		•••••	• • • • • • • • • • • • • • • • • • • •	•••••	•••••				
P.O. BOX 26 PROCTORVILLE, OHIO	A00.0000	RES USE CODE	500								
ARCEL-ID 18-053-0500.000	1,330	00 1	1,330	THE REAL PROPERTY.			-				
EMLEY, JACKIE LEE & IRENE L. RT.3 BOX 424	-00-00 21 0000.00A	NORTHWOOD TERRAC		••••••	•••••	•••••	• • • • • • • • • • • •		••••••		
PROCTORVILLE, OHIO 45669			1,330						-		
2-26-88 TRNSF FROM 18-053-0600											
2-09-88 24.77											
EMLEY, GOLDIE M. RT. 2		RES USE CODE							1081		
PROCTCRVILLE, OHIO ARCEL-ID 18-053-0600.000	00	00	00				144	1.4.5			
2-26-88 TRNSF TO 18-053-0600	0.000 LEM	LEY, JACKIE LEE	& IREN								
EMLEY, BILLY JOE	-00-00 22	NORTHWOOD TERRA	с	••••••	•••••						
	0000.00A										
ARCEL-ID 18-053-0700.000	1,330	00 1	1,330								
			112.21				-		-		
					1 Charles				No constant		
				•						6	
(m)				•						1000	
TAX RATE TO A/R RED FACTOR 04.0546 OTH RED FACTOR 05.2538			NTY REA	AL ESTATE TAXES AND S					TAX YEAR EREST RATE PAGE NO	-	
OWNER'S NAME	AX DISTRICT	DESCRIPTION	LAND		DECEMBER				TOTAL	C.D.	мемо
MAILING ADDRESS	LAND	IMPROVEMENTS TOTAL	VALUE	TAXES CHARGED	TAXES	PENALTY	JUNE TAXES	PENALTY	DELINQUENT	DATE	MEMO
.'									-		
EMLEY, JACK		NORTHWOOD TERRA	CE		•••••	•••••	•••••	•••••			
RT. 3 BOX 424 PROCTORVILLE, OHIO 45669	0000.00A		1				OF COMPANY	1.000	1		
		00 1									
	-00-00 24	NOR THWOOD TERRA	CE		•••••		••••••				
RT. 3 BOX 424 PROCTORVILLE, OHIO 45669 ARCEL-ID 18-053-0900.000		RES USE CODE	3,730								

HALL, STERNLEY G. & MARVIS J. -00-00 25 NORTHWOOD TERRACE RT. 4 BOX 296A 0000.00A RES USE CODE 500

.

PROCTORVILLE, DHID 45669-0000 PARCEL-ID 18-053-1000.000		1.330					
ARCEL-ID 18-053-1000.000	1,330 00	1.330					
	1,550						
ANTERBERRY, FRANKLIN D. & ELV	-00-00 26 NOR THWOOD	) TERRACE					
P.C. BOX 910	0000.00A RES USE	E CODE 510					
PROCTORVILLE. OHIO 45669							
ARCEL-ID 18-053-1100-000	1,330 13,070	14,400					
	HOMESITE VALUE LISTER	J BELOW					
	1,330 13,070	14,400					
		TERRACE	•••••				
ANTERBERRY, FRANKLIN D. & ELV	0000.00A RES USE	E CODE 500					
P.O. BOX 910	0000.00A RES 55.	1 0000 200					
PROCTORVILLE, OHIO 45669 PARCEL-ID 18-053-1200.000	1,330 00	1,330					
ARCEL-10 18-055-1200.000	1,550				a company		
MOORE, DONALD & ALICE	-00-00 28 NOR HWOUD	JIERRALE					
RT. 3 BOX 421	0000.00A RES US	E CODE 500					
PROCTORVILLE, OH. 45669-0000	0	and the second se					
PARCEL-ID 18-053-1300.000	1,330 00	1,330					
	-00-00 29 NORTHWOOD	TERRACE					
MOORE, DONALD & ALICE	0000.00A RES USI	JIERRACE					
RT. 3 BOX 421		- CODE					
PROCTORVILLE, OH. 45669-0000	1.690 20,130	27,820				11	
PARCEL-ID 18-053-1400.000	HOMESITE VALUE LISTEN	ED BELOW					
	1,690 26,130	27.820					
VICUCOLOGIC DODEDT I CCLAVOLA	-00-00 30 NUK HWUUU	LUNAGE					
R. 3 BOX 439	0000.00A RES USI	E CODE 510					
PROCTCRVILLE, OHIO							
ALDOCTI ID 10-052-1500 000	1,330 13,830	15,160					
	HOMESITE VALUE LISTE	J BELOW		And the second s			
	1,330 13,830						
	-00-00 31 NORTHWOOD	DITERRACE					
	0000.00A RES US	F CODE 500					
R. 3 BOX 439 PROCTORVILLE, OHIO	0000.004						
PARCEL-ID 18-053-1600.000	1,330 00	1,330					
THE REAL PROPERTY AND THE PROPERTY OF STREET	-00-00 32 NOR HWILLU	LENNACE					
RT. 3 BOX 437	0000.00A RES US	é CUDE Suo					
		ACCOUNT					
						11	

OWNER'S NAME MAILING ADDRESS	LAND	DESCRIPTION MPROVEMENTS	TOTAL VALUE	TAXES CHARGED	DECEMBER TAXES PE	ENALTY JUNE TAXES	PENALTY TOTAL DELINQU	C.D. NT DATE MEMO
PROCTORVILLE, OHIO 45669-000								
ARCEL-ID 18-053-1700.000	1,330		1,330					
MITH, LARRY JACK & FLORENCE S	-00-00 33	NOR THWOOD T	ERRACE					
RT. 3 BOX 437 PROCTORVILLE, OHIO 45669	0000.00A		CODE 510				and the second	
ARCEL-ID 18-053-1800.000		17,490 ALUE LISTED 17,490	18,820 BELOW 18,820					
ICKERSON, LARRY S. & BENNETTA	-00-00 34		and the second sec					
RT. 3 BOX 435 PROCTORVILLE, OHIO 45669-000	A00.0000	RES USE	CODE 510					
ARCEL-ID 18-054-0100.000	1,330	17,860 LUE LISTED 17,860	19,190 BELOW 19,190					
ICKERSON, LARRY S. & BENNETTA			and the second sec					
RT. 3 BOX 435 PROCTORVILLE, OHIO 45669-000 ARCEL-ID 18-054-0200.000	A00.0000	RES USE	CODE 500					
		00	1,330					
EIGAND, DANIEL I. & GARNET PE RT. 3 BOX 434	-00-00 36 0000.00A	NORTHWOOD T	ERRACE CODE 510	••••••	•••••••••••••	•••••	•••••••	•••
PROCTORVILLE, OHIO ARCEL-ID 18-054-0300.000	1,330		19.100					
	1,330	17,770	19,100					
EIGAND, DANIEL I. & GARNET PE	-00-00 37 0000.00A	NOR THWOOD T	ERRACE		•••••••••••••••••••••••••••••••••••••••	•••••	•••••••	
PROCTORVILLE, OHIO ARCEL-ID 18-054-0400.000	1,330	00 RES 05E	1,330					
IGAND, DANIEL I. & GARNET PE								
RT. 3 BOX 434 PROCTORVILLE, OHIO	-00-00 38 0000.00A	RES USE	CODE 500					
ARCEL-ID 18-054-0500.000	1,330		1,330					
ABOR, CLARENCE & DEBORAH 010		NOR THWOOD T	ERRACE		•••••••••••••••••••••••••••••••••••••••	•••••	•••••••	
C/O BANCOHIO MORTGAGE COM. 51 NORTH HIGH STREET	1,330	00	1,330			TOL IN BY		
COLUMBUS, OHIO 43251 ARCEL-ID 18-054-0600.000			.,,,,,,,,,,,,,,,,,,,,,,,,,,,,,,,,,,,,,,					
LLON, LEE & ERNESTINE	W1/2 LOT 40	NORTHWOOD T	ERRACE					
PROCTORVILLE, OHIO 45669 ARCEL-ID 18-054-0700.000	LJ A 110.	RES USE	CODE 500					
ANOLE 10-10-034-0100.000	670	00	670					
ABOR, CLARENCE & DEBORAH	E1/2 LOT 40	NORTHHOOD	EDRACE					
	25° X 110°							
51 NORTH HIGH STREET	210		CODE 500			-	and the second	
COLUMBUS, OHIO 43251	310	00	310					
				-				~
TAX RATE FACTOR 04.0546 OTH RED FACTOR 05.2538	LAWR ENCE		COUNTY REA	ND DUPLICATE OF REAL		MENTS	INTEREST R	AR 1988
OWNER'S NAME MAILING ADDRESS		DESCRIPTION	6-1-1-1-1-1-1-1-1-1-1-1-1-1-1-1-1-1-1-1	TAXES CHARGED	DECEMBER PI	ENALTY JUNE TAXES	PENALTY TOTAL	C.D. MEMO
MAILING ADDRESS	LAND I	MPROVEMENTS	TOTAL VALUE		TARES	TAXES	DEEMO	

RT 3 BOX 528	0000.00A		CODE JIO			11	
PROCTORVILLE, OHIO 45669		12 070	15 200				
ARCEL-ID 18-054-0900.000		13,970					
	HOMESTIE VA	ALUE LISTED	15 300				
	1,330	13,970	19,300	 			
		HODTHHOOD T	CE OD ACE	 			
EVISAY, ERNEST L & SARAH R	-00-00 43	NORTHWOOD TH	ERRACE FOO				
RT 3 BOX 528	0000.000A	RES USE	CODE SOO				
PROCTORVILLE OHIO 45669	and the second second						
ARCEL-ID 18-054-1000.000	1,330	00	1,330				
EVISAY ERNEST L & SARAH R	-00-00 44	NORTHWOOD T	ERRACE				
RT 3 BOX 528	A00.000A	RES USE	CODE 500				
ADOCTORVILLE OHIO 45669							
PROCIURVILLE UNIO 1000	1,330	00	1,330				
ARCEL-ID 18-054-1100.000	11555						
	1 million and the second			 			
		NORTHWOOD T	C DD AC F				
OWE, WALKER B. & ILEETA B.	-00-00 45	NUKIHWUUU	IENNAGE				
R.R. 3 BOX 430	A00.0000	RES USE	CODE JIS				
PROCTORVILLE, OHIO	11111111111111						
ARCEL-ID 18-054-1200.000	1,330	14,760	16,090				
ANOLE TO IT IT	HOMESITE VI	ALUE LISTED	BELOW				
	1.330	14,760	16,090				
CWE, WALKER B. & ILEETA B.	-00-00 46	NORTHWOOD T	TERRACE				
CWE, WALKER D. G ILLER D.	A00.000A	RES USE	CODE 500				
R.R. 3 BCX 430							
PROCTORVILLE, OHIO	1.330	00	1.330	A DATE OF A DESCRIPTION			
ARCEL-ID 18-054-1300.000	1,550						
	A STATE OF THE OWNER			 			
		NORTHWOOD T	CODACE				
ARD. LARRY C. & SHARON L.		NORTHWOOD	ERRACE 500				
PT. 3 BOX 428 OAK ST.	A00.0000	RES USE	CODE SOO				
PROCTCRVILLE, OHIO 45669	and the second se						
PARCEL-ID 18-054-1400.000	1,330	00	1,330				
ARD, LARRY CHESTER & SHARON L	-00-00 48	NORTHWOOD T	ERRACE				
ARD. LARRY CHESTER & SHAKUN L	0000-00A	RES USE	CODE 510				
RT. 3 BOX 428 UAK SI.	0000.004		the second s				
PROCTORVILLE, OHIO	1 3 30	17,360	18,690			11	
PARCEL-1D 18-054-1500.000	1,350	ALUE LISTED	A EL OW				
	HOMESTIE	ALUE LISTLE	18.690		Lawrence and the second	a la	
	1,330	17,360	101070	 			
WARD, LARRY CHESTER & SHARON L	-00-00 49	NORTHWOOD	ERRACE				
RT. 3 BOX 428	0000.00A	RES USE	CODE SUO				
PROCTORVILLE, OHIO 45669							
PROCTORVILLE, OHIO 45669 PARCEL-ID 18-054-1600.000	1.330	00	1,330				
PARCEL-ID 18-054-1000.000							
	a second second second			 			
	00 00 EO	NODTHWOOD	LERKALE				
STEPHENS, KERMIT & HILDA	-00-00 004	RES USE	CODE 500	A CONTRACTOR OF A CONTRACTOR			
PT 4 BUX 4/5	0000.004	nus se		A SALES AND A SALES AND A			
PROCTORVILLE, OHIO 45669	1						
			And the second of the second o				
	1.4 CO CO CO CO CO CO		And a state of the				

-00-00 42 NORTHWOOD TERRACE 0000.00A RES USE CODE 510

6

LEVISAY, ERNEST L & SARAH R RT 3 BOX 528 PROCTORVILLE, OHIO 45669 PARCEL-ID 18-054-0900.000

6

....

.

-

MAILING ADDRESS	LAND	DESCRIPTION		South States of States of States		-					
	LAND	IMPROVEMENTS	TOTAL VALUE	TAXES CHARGED	DECEMBER TAXES	PENALTY	JUNE	PENALTY		C.D. DATE	
ARCEL-ID 18-054-1700.000	1,330	00	1,330							DATE	
TEPHENS, KERMIT & HILDA RT. 3 BOX 425 PROCTORVILLE, OHID 45669	-00-00 51 0000.00A	NORTHWOOD RES USE	TERRACE CODE 510	••••••	•••••••••	••••••	•••••	••••••	••••••	• • • • •	
ARCEL-ID 18-054-1800.000		14,130 ALUE LISTED 14,130									
TEPHENS, KERMIT & HILDA RT. 3 BOX 425 PROCTORVILLE, OHIO 45669-00	0000.000	NORTHWOOD RES USE	TERRACE CODE 500	••••••	••••••••••	•••••••		••••••			
ARCEL-ID 18-055-0100.000		00	1,330								
ARD, CHARLES B. RT. 3 BCX 422	-00-00 53 0000.00A	NOR THWOOD T	TERRACE CODE 510	••••••	•••••••••••••••••••••••••••••••••••••••	••••••				• • • •	
PROCTORVILLE, OHIO ARCEL-ID 18-055-0200.000		13,880 ALUE LISTED 13,880	15,210 BELOW 15,210								
ARD, CHARLES B. RT. 3 BOX 422 PROCTORVILLE, OHIO	-00-00 54 0000.00A	NOR THWOOD RES USE	TERRACE CODE 500	••••••	••••••	••••••	••••••	••••••	•••••	•••••	•
ARCEL-ID 18-055-0300.000	1,330	00	1,330								

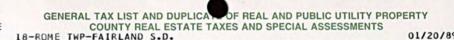
WARD, CHARLES B.		NORTHWOOD				************	
RT. 3 BCX 422	0000.00A	RES USE	CODE 510	The first of the second s			
PROCTORVILLE, OHIO							
PARCEL-ID 18-055-0200.000	1,330	13,880	15,210				
	HOMESITE VA	LUE LISTED	BELOW				
	1,330	13,880	15,210				
ARD, CHARLES B.	-00-00 54	NODTUNOOD		**********************			
RT. 3 BOX 422	-00-00 54	NURTHWUUD	TERRACE				
	0000.00A	RES USE	CODE 500	A DATE OF THE OWNER OF THE OWNER OF			
PROCTORVILLE, OHIO							
PARCEL-ID 18-055-0300.000	1,330	00	1,330				
ARD, CHARLES	-00-00 55	NOR THWOOD	FERRACE			**************	
RT. 3 BOX 422	0000.00A	DEC USE	CODE EDO				
PROCTORVILLE, OHIO	0000.004	RES USE	CUDE 500			11	
PARCEL-ID 18-055-0400.000	1 050						
ANGLE 10 10-033-0400.000	1,050	00	1,050	11/1-1			
ARD, CHARLES	-00-00 56	NORTHWOOD	TERRACE				
RT 3 BOX 422	0000.00A	RES USE	CODE 500				
CHESAPEAKE, OHIO 45619	the Party States Provide the						
ARCEL-ID 18-055-0500.000	1,090	00	1,090				
		00	11090				
OMSTOCK, KATHERINE				•••••••••••••••••••••••••••••••••••		****************	
		NORTHWOOD					
010	A00.0000	RES USE	CODE 510				
C/O BANCCHIO MORTGAGE COM.							
51 NORTH HIGH STREET	1,330	13,020	14,350				
COLUMBUS, OHIO 43251	HOMESITE VA	LUE LISTED	BELOW				
ARCEL-ID 18-055-0600.000	1,330		14,350				
		101020	11,320	and the second			
CMSTCCK, KATHERINE	-00-00 58	NORTHHOOD	TEODACE	•••••••••••••••••••••••••••••••••••••••	•••••••••••••••••••••••••••••••••••••••	•••••••••	
010							
	0000.00A	RES USE	CODE 500	The second s			
C/O BANCCHIO MORTGAGE COM.							
51 NORTH HIGH STREET	1,330	00	1,330				
COLUMBUS, OHIO 43251					the second second second second second		
ARCEL-ID 18-055-0700.000							
USSER, WILLIAM D. & MARGARET	-00-00 59	NORTHWOOD	TERRACE				
RT. 4, BOX 229	A00.0000						
PROCTORVILLE, OHIO 45669	3000.00A	NL3 03E	0001 200				
	1 330	0.0	1 330				
ARCEL-ID 18-055-0800.000	1,330	00	1,330				
				•••••••••••••••••••••••••••••		***********	
USSER, WILLIAM D. & MARGARET	-00-00 60	NORTHWOOD	TERRACE				
						11	

TAX RAT

16M

.

-



TAX YEAR 1988

MEMO

....

-

-

.

.

-

ç

•

•

.

OWNER'S NAME MAILING ADDRESS	LAND	DESCRIPTION MPROVEMENTS	TOTAL VALUE	TAXES CHARGED	DECEMBER	PENALTY	JUNE TAXES PENAL	TY TOTAL DELINQUENT	C.D. DATE	MEMO
	0000.00A	RES USE	CODE 500	1						
PROCTORVILLE, OHIO 45669 ARCEL-ID 18-055-0900.000	1,330	00	1,330							
					-		and a state of the			
ICKERSON, LARRY S. & BENNETTA	-00-00 61	NORTHWOOD	TERRACE							
RT. 3 BCX 435	0000.00A	RES USE	CODE 500							
PROCTORVILLE, OHIO 45669-0000	0				-					
ARCEL-ID 18-055-1000.000	1,330	00	1,330							
ICKERSON, LARRY S. & BENNETTA	-00-00 62	NORTHWOOD	TERRACE							
RT. 3 BOX 435 PROCTORVILLE, OHIO 45669-0000	0000.00A	RES USE	CODE 500							
ARCEL-ID 18-055-1100.000	1,330	00	1,330	)						
ICKERSON, LARRY S. & BENNETTA	-00-00 63	NORTHWOOD	TERRACE	••••••••••••••••••						
RT. 3 BOX 435	A00.000	RES USE	CODE 500	)						
PROCTORVILLE, OHIO 45669-000	0 1,330									
ARCEL-ID 18-055-1200.000	1,330	00	1,550							
CONEY, BILLY BLAKE & JACQUELI	-00-00 64	NORTHWOOD RES USE	TERRACE							
ROUTE 3 BOX 371 PROCTORVILLE, OHIO	0000.00A	RES USE	CODE STO			1		-		
ARCEL-ID 18-055-1300.000	1,330	24,110	25,440							
		ALUE LISTED	BELOW 25,440							
	1,330	24,110								
CONEY, BILLY BLAKE & JACQUELI	-00-00 65	NORTHWOOD	TERRACE							
ROUTE 3 BOX 371	0000.00A	RES USE	CODE 500	,						
PROCTORVILLE, OHIO ARCEL-ID 18-055-1400.000	1,330	00	1,330				211			
	-00-00 66	NORTHWOOD	TERRACE							
ILLON, LEE & ERNESTINE RT. 3 BOX 433	0000.00A	RES USE	CODE 500	)		1				
PROCTORVILLE, OHIO		00								
ARCEL-ID 18-055-1500.000	1,330	00	11555							
								•		
ILLON, LEE & ERNESTINE	-00-00 67	NOR THWOOD RES USE	TERRACE							
RT. 3 BOX 433										
PROCTORVILLE, OHIO PARCEL-ID 18-055-1600.000	1,330	00	1,330	)						
ILLON, LEE & ERNESTINE	-00-00 68	NOR THWOOD	TERRACE	A SECTION AND A SECTION						
RT. 3 BOX 433	A00.0000	RES USE	CODE 500							
PROCTORVILLE, OHIO	1,330	00	1,330							
PARCEL-ID 18-055-1700.000	1,000									
		NOR THWOOD	TERRACE							
ROBERTS, TIMOTHY LEE 907 DUNSIANE ROAD	-00-00 69 0000.00A	RES USE	CODE 500	)					1	
STGNAL MT. TENN 37377	100000000000000000000000000000000000000		1,330				- College			
PARCEL-ID 18-055-1800.000	1,330	00	1,550							
05-23-88 TRNSF FROM 18-055-180	0.000 MAY	NARD, HAZEL								
15-23-00 IRASE FROM 10 000										
						a da a da a				

	OWNER'S NAME MAILING ADDRESS		DESCRIPTION ROVEMENTS TOTAL V	ALUE	TAXES CHARGED	DECEMBER	PENALTY	JUNE	PENALTY	TOTAL	C.D.	UENA
MAY	NARD, HAZEL	-00 00 (0 1						TAAES		DELINQUENT	DATE	MEMO
23 MA	331 CASABLANCO DR., MIRA ARAMIC, FLA	0000.00A	OR THWOOD TERRACE RES USE CODE	500			Res Ter					
03-	CEL-ID 18-055-1800.000 -23-88 TRNSF FROM 18-055-180	0.000 -	00 RD. M. E. & HAZI	00		and the second						
05-	-23-88 TRNSF TO 18-055-180	0.000 ROBER	TS, TIMOTHY LEE									
C/	O TIMOTHY L. ROBERTS	-00-00 69 N	RES USE CODE	E			••••••	••••••		••••••	•••••	
SI	07 DUNSINANE RD. GNAL MIN IN. 37377 RCEL-ID 18-055-1800.000	00	00	00								
03-	23-88 TRNSF TO 18-055-180	0.000 MAYNA	RD, HAZEL									
MAY	NARD, M. F. & HAZEL	-00-00 70 N	ORTHWOOD TERRACI	E								
90	O TIMOTHY L ROBERTS 7 DUNSINANE RD. GNAL MIN IN. 37377	A00.0000 00	RES USE CODE	500 00					-			
	CEL-ID 18-056-0100.000			00								
	23-88 TRNSF TO 18-056-010											
23	NARD, HAZEL 31 CASABLANCO DR., MIRA RAMAR, FLORIDA	-00-00 70 N	ORTHWOOD TERRACE	-						•••••		
PAR	CEL-ID 18-056-0100.000	00	00	00								
05-	23-88 TRNSF FROM 18-056-010 23-88 TRNSF TO 18-056-010	0.000 MAYNA 0.000 ROBER	RD, M. F. & HAZE TS, TIMOTHY LEE	EL								
ROB	ERTS, TIMOTHY LEE 7 DUNSIANNE ROAD	-00-00 70 N	ORTHWOOD TERRACI	E	••••••	••••••	••••••		••••••	•••••	•••••	
SI	GNAL MT. TENN 37377 CEL-ID 18-056-0100.000	1,330		330								
05-	23-88 TRNSF FROM 18-056-010	0.000 MAYNA	RD, HAZEL									
MAY	NARD, HAZEL 31 CASABLANCO DR., MIRA	-00-00 71 N 0000.00A	ORTHWOOD TERRACE	E		•••••	••••••		••••••	•••••	•••••	
MI	RAMAR, FLA CEL-ID 18-056-0200.000	000.004	RES USE CODE	00								
03-	23-88 TRNSF FROM 18-056-020 23-88 TRNSF TO 18-056-020	0.000 MAYNA	RD, M. F. & HAZE	EL								
SI	7 DUNSIANE ROAD GNAL MT, TENN 37377	A00.000	RES USE CODE	500								
	CEL-ID 18-056-0200.000 23-88 TRNSF FROM 18-056-020			,330			Conserved and					
YAM	NARD, M. F. & HAZEL	-00-00 71 N	ORTHWOOD TERRACI	E								
				5.1			No. VI					
									2415	1.515		19-19-19-19
					•						6	
					ND DUPLICA OF REAL				INT	TAX YEAR	1988	
			8-ROME TWP-FAIRI	LAND	AL ESTATE TAXES AND S.D.			01/20		PAGE NO		
	OWNER'S NAME MAILING ADDRESS	the state of the second s	DESCRIPTION ROVEMENTS TOTAL V	ALUE	TAXES CHARGED	DECEMBER	PENALTY	JUNE TAXES	PENALTY	TOTAL DELINQUENT	C.D. DATE	МЕМО
	O TIMOTHY L. ROBERTS	0000.00A	RES USE CODE	500								
SI	G NAL MIN IN. 37377 CCEL-ID 18-056-0200.000	00	00	00								
03-	23-88 TRNSF TO 18-056-020	0.000 MAYNA	RD, HAZEL				12.001		1 Louis			
MAY	NARD, M. F. & HAZEL O TIMOTHY L. ROBERTS	-00-00 72 N	OR THWOOD TERRAC	E		••••••	••••••	••••••	••••••	•••••		
51	O TIMOTHY L. ROBERTS	0000.00A	RES USE LODE	500					10.000			
90	GNAL MIN TN. 37377	00	00	00								

			ALCONG RECORDER OF A DESCRIPTION OF A DE		
JBERTS, TIMOTHY LEE	-00-00 72 NORTHWOOD TERRACE	A DECEMBER OF STREET,			
07 DUNSIANNE ROAD	0000.00A RES USE CODE 500				
OT DUNSIANNE ROAD SIGNAL MT., TENN 37377	1 220				
ARCEL-ID 18-056-0300.000	1,330 00 1,330				
5-23-88 TRNSF FRCM 18-056-030	0.000 MAYNARD, HAZEL				
	-00-00 72 NORTHWOOD TERRACE 0000.00A RES USE CODE 500				
	-00-00 72 NORTHWOOD TERRACE				
AYNARD, HAZEL	DODD-DOA RES USE CODE 500				
		and the property of the			
MARIMAR, FLA	00 00 00				
TO TO TO TO TROM 18-056-030	0.000 MAYNARD, M. F. & HAZEL 0.000 ROBERTS, TIMOTHY LEE				
3-23-88 TKNSF FRUM 10-056-030	10 000 BOBERTS. TIMOTHY LEE				
· · · · · · · · · · · · · · · · · · ·	-00-00 73 NORTHWOOD TERRACE				
UTCHINSON, PHILLIP & SIUNE, R	-00-00 73 NORTHWOOD TERRACE 0000.00A RES USE CODE 500				
ONDA C.	0000.00A RES USE CODE SUO				
RT. 3 BOX 372A	1,330 00 1,330				
PROCTORVILLE, OHIO 45669	1,330 00 1,550				
Y					
ARCEL-ID 18-056-0400.000	(				
	TERRACE				
UTCHINSON, PHILLIP & STONE, R	-00-00 74 NURTHWUUD TERRACE				
ONDA C.	0000.00A RES USE CODE 510				
RT. 3 BOX 372A					
PROCTORVILLE, OHIO 45669	1,330 26,970 28,300				
ARCEL-ID 18-056-0500.000	HOMESITE VALUE LISTED BELOW				
the second s	1.330 26,970 28,300				
E E HATEL	-00-00 75 NORTHWOOD TERRACE				
AYNARD, M. F. C HALL	0000-00A RES USE CODE 500				
C/O TIMUTHY L. RUDERTS	000000			ALL REPORTED TO THE REPORT	
907 DUNSINANE KU. 37377	-00-00 75 NORTHWOOD TERRACE 0000.00A RES USE CODE 500 00 00 00				
SIGNAL MIN IN.	1				
ARCEL-ID 18-056-0600.000					
3-23-88 TRNSF TO 18-056-060	AN ANA MAYNARD. HAZEL				
13-23-88 TRNSF TU 10-050-000	0.000 PATIENTS				
	-00-00 75 NORTHWOOD TERRACE				
HAZEL	-00-00 75 NORTHWOOD TERRACE 0000.00A RES USE CODE 500				
MIRMAR, FLA	00 00 00				
ARCEL-ID 18-056-0600.000	00 00 00				
		ALC: NAME OF TAXABLE PARTY.			

.

.

TAX RATE 37:20 A/R RED FACTOR 04.0546 OTH RED FACTOR 05.2538	GENERAL TAX LIST A LAWRENCE COUNTY RE TAX DISTRICT 18-ROME TWP-FA IRLAND	ND DUPLICATE OF REAL A	ND PUBLIC UTILITY PRO	PERTY TA	X YEAR 1988
OWNER'S NAME MAILING ADDRESS	DESCRIPTION	TAXES CHARGED	DECEMBER TAXES PENALTY	01/20/89 P	AGE NO 2634
	TOTAL VALUE		TAXES		OTAL C.D. NQUENT DATE MEMO
05-23-00 TRNSF TU - 18-056-060					
ROBERTS, TIMOTHY LEE 907 DUNSIANE ROAF SIGNAL MT, TENN 37377 PARCEL-ID 18-056-0600.000	-00-00 75 NORTHWOOD TERRACE 0000.00A RES USE CODE 500	Rt 3 Box 372-A	roctoruille	••••••	
05-23-88 TRNSF FROM 18-056-060		Rianda C. Stan	2 - 3		
ROBERTS, TIMOTHY LEE 907 DUNSIANNE ROAD SIGNAL MT., TENN 37377 PARCEL-ID 18-056-0700.000	-00-00 76 NORTHWOOD TERRACE 0000.00A RESUSE CODE 500		•••••••	••••••	
05-23-88 TRNSF FROM 18-056-070		Rhonda C Ste	vile -		
AYNARD, M. F. & HAZEL C/D TIMOTHY L. ROBERTS 907 DUNSINANE RD.	-00-00 76 NORTHWOOD TIERRACE 0000.00A RESUSE CODE 500	•••••••••••••••••••••••••••••••••••••••	•••••••••••••••••••••••••••••••••••••••	••••••	•••••
SIGNAL MIN IN. 37377 PARCEL-ID 18-056-0700.000 03-23-88 TRNSF TO 18-056-070	00 00 00				
AYNARD, HAZEL 2331 CASABLANCO DR., MIRA MIRAMAR, FLORIDA ARCEL-ID 18-056-0700.000	-00-00 76 NORTHWOOD TERRACE 0000.00A RES USE CODE 500 00 00 00 00				
	0.000 MAYNARD. M. F. & HAZEL				
	-00-00 77 NORTHWOOD TERRACE 0000.00A RES USE CODE 500	•••••••		••••••	
907 DUNSINANE RD. SIGNAL MTN TN. 37377 ARCEL-ID 18-056-0800.000	00 00 00				
3-23-88 TRNSF TO 18-056-080	0.000 MAYNARD, HAZEL				
AYNARD, HAZEL 2331 CASABLANCO DR. MIRAM MIRAMAR, FLORIDA ARCEL-ID 18-056-0800.000	-00-00 77 NORTHWOOD TERRACE 0000.00A RES USE CODE 500 00 00 00 00				
3-23-88 TRNSF FROM 18-056-080 5-23-88 TRNSF TO 18-056-080	0.000 MAYNARD, M. F. & HAZEL				
SIGNAL MT., TENN 00037-377	-00-00 77 NORTHWOOD TERRACE 0000.00A RES USE CODE 500				••••••
ARCEL-ID 18-056-0800.000		Rhonda C. St	ONE		
15-23-88 TRNSF FROM 18-056-080	G.GOG MATNARD, MAZEL				
		•			۲
TAX RAT	GENERAL TAX LIST A	AND DUPLICA OF REAL A		PERTY T	X YEAR 1988
A/R RED FACTOR 04.0546 OTH RED FACTOR 05.2538		AL ESTATE TAXES AND SP S.D.	ECIAL ASSESSMENTS	01/20/89 INTERE	AGE NO 2635
OWNER'S NAME MAILING ADDRESS	LAND IMPROVEMENTS TOTAL VALUE	TAXES CHARGED	TAXES PENALTY	TAXES PENALTY DEI	INQUENT DATE MEMO
REMEANS, GEORGE W. & NANCY J. RT 3 BOX 374 PROCTCRVILLE, OHIO 45669 PARCEL-ID 18-056-0900.000	-00-00 78 NORTHWOOD TERRACE 0000.00A RES USE CODE 500 1,330 00 1,330				
RT 3 BOX 374 PROCTORVILLE, OHIO 45669	-00-00 79 NDR THWOOD TERRACE 0000.00A RES USE CODE 510				
PARCEL-ID 18-056-1000.000	1,330 17,360 18,690				
JOBE, EDITH BANE R. 3 BOX 419 PROCTORVILLE, OHIO	-00-00 80 NORTHWOOD TERRACE 0000.00A RES USE CODE 510				

			12,880	11,740	1,140	PROCTORVILLE, OHIO PARCEL-ID 18-056-1100.000
			12,880	LUE LISTED B 11,740	1,140	
			ERRACE	NORTHWOOD TE	-00-00 81	OBE, EDITH BANE
			CODE 510	RES USE C	0000.00A	R. 3 BOX 419
						PROCTORVILLE, OHIO PARCEL-ID 18-056-1200.000
	••••••		ERRACE	NOR THWOOD TE	-00-00 82	CCOMAS, JERRY A. & BRENDA J.
			CODE 500	RES USE C	A00.0000	063
			1,330 BELOW	LUE LISTED E	1,330 HOMESITE VA	RT. 3, BOX 426 PROCTORVILLE, OHIO PARCEL-ID 18-056-1300.000
				NORTHWOOD THE RES USE C	-00-00 83 0000.00A	OG3
				00		RT. 3, BCX 426 PROCTORVILLE, OHIO PARCEL-ID 18-056-1400.000
				NOR THWOOD TH		SIMPKINS EDWARD E. AND LOUISE
			BELOW 18,970	17,920 LUE LISTED E 17,920	HOMESITE VA	PROCTORVILLE OHIO 45669 PARCEL-ID 18-056-1500.000
			ERRACE	NORTHWOOD TE	-00-00 85	SIMPKINS EDWARD E AND LOUISE
				RES USE 0		RT 3 ASH STREET
						PARCEL-ID 18-056-1600.000
			ERRACE CODE 500	NORTHWOOD TH	-00-00 86 0000.00A	SIMPKINS EDWARD AND LOUISE RT 3 ASH STREET
					1,330	
	•••••	••••••				
			CODE 500	NORTHWOOD TI RES USE (	-00-00 87 0000.00A	SIMPKINS EDWARD AND LOUISE RT 3 ASH STREET PROCTORVILLE OHIO 45669
						PROCIDINALES
			- V			

A/R RED FACTOR 04.0546 OTH RED FACTOR 05.2538 T OWNER'S NAME	LAWRENCE AX DISTRICT	18-ROME TWP	COUNTY RE	ND DUPLICATE OF REAL AL ESTATE TAXES AND S.D.	SPECIAL ASSESSMENTS	01/20/89	TAX YEAR INTEREST RATE PAGE NO	
MAILING ADDRESS	LAND	IMPROVEMENTS	TOTAL VALUE	TAXES CHARGED	DECEMBER TAXES PENALTY	JUNE TAXES PEN	ALTY TOTAL DELINQUENT	C.D. MEMO
ARCEL-ID 18-056-1800.000	1,330	00	1,330				DEEMGGENT	DATE MEMO
OMBLIN, JAMES E. RT. 2 BOX 749	-00-00 88	NORTHWOOD	TERR ACE		•••••••••••••••••••••••••••••••••••••••	••••••••••		
PROCTORVILLE, OH. 45669-000 ARCEL-ID 18-057-0100.000	0000.00A 0 1,330	10, 310	CODE 510 11,640					
EEP, GARY L. & PAMELA L. RT 3 BOX 369	-00-00 89	NORTHWOOD T	TERRACE	••••••	•••••••••••••••••••••••••••••••••••••••	•••••••••	•••••	
PROCTORVILLE, OHIO 45669 ARCEL-ID 18-057-0200.000	1,330 HOMESITE V 1,330	ALUE LISTED	14,700 BELOW 14,700					
EP, GARY L. & PAMELA L.	-00-00 90	NORTHWOOD	ERRACE					
RT 3 BOX 369           PROCTORVILLE, OHIO         45669           ARCEL-ID         18-057-0300.000	0000.00A	RES USE	CODE 500					
ARCEL-10 18-037-0300.000		00						
MITH LARRY F. AND BARBARA L. RT 3 BOX 371 F		NOR THWOOD	ERRACE			•••••••••	••••	
PROCOTRVILLE OHIO 45669 ARCEL-ID 18-057-0400.000	1,330	00	1,330				2112 35	
TTH LARRY F AND BARBARA L	-00-00 LO	T 92 LESS 10	0.87'		•••••••••••••••••••••••••••••••••••••••	•••••••••		
RT 3 BOX 371 F           PROCTORVILLE OHIO         45669           RCEL-ID 18-057-0500.000		RES USE						
		HWOOD TERRAC , 10.87' ONI RES USE						
ARCEL-ID 18-057-0600.000	280	00	280					
UNTY, W. MERTON, TRUSTEE		NORTHWOOD			•• •••••	••••••••••••		
30 6TH AVE HUNTINGTON, W. VA. 25701 ARCEL-ID 18-057-0700.000	0000.00A		CODE 500			1 12		
RUNTY, W. MERTON, TRUSTEE 30 6TH AVE. HUNTINGTON, W. VA. 25701	A00.0000		CODE 500					
ARCEL-ID 18-057-0800.000	1,330	00	1,330					
C/O EDWIN F. WOLFORD EXEC. 310 MAUTRIE PL.	A00.0000		CODE 500					
AIAMI LAKES, FLA. ARCEL-ID 18-057-0900.000	1,330	00	1,330					
DSO, CHARLES WALTER & VIRGINI C/O EDWIN F. WOLFORD EXEC. RT. 3 BOX 441	-00-00 97 0000.00A		CODE 599					
				-				~
TAX RAT	LAWR ENCE	GENERA	COUNTY RE	ND DUPLICATOR REAL			TAX YEAR INTEREST RATE PAGE NO	-
OWNER'S NAME MAILING ADDRESS	NEW YORK	DESCRIPTION	TOTAL VALUE	TAXES CHARGED	DECEMBER TAXES PENALTY	HUNE	NALTY TOTAL DELINQUENT	C.D. MEMO
PROCTORVILLE, OHIO 45669	1,330	300	1,630					
DSO, CHARLES WALTER & VIRGINI	-00-00 98		TERRACE		•••••••••••••••••••••••••••••••••••••••	••••••••••	••••	
RT. 3 BOX 441 PROCTORVILLE, OHIO 45669	A00.0000	RES USE	CODE 510					

 1,330
 13,020
 14,350

 JONES, J. L. & S. F. & COLE, J
 -00-00
 99 NORTHWOOD TERRACE

 RT. 3
 LESS E 46'
 1907

 PROCTORVILLE, OHIO
 0000.00A
 RES USE CODE 500

 PARCEL-1D 18-057-1200.000
 280
 00

 280
 00
 280

	280	00	280						
							·····		
ARCUM, WINFIELD, & ELSIE RT. 3 BOX 372 ASH ST. PROCTORVILLE, OHIO 45669	A00.0000	RES USE	E CODE 500						
ARCEL-ID 18-057-1300.000	1,330	00	1,330						
ARCUM, WINFIELD & ELSIE		NORTHWOOD	D TERRACE E CODE 510						
RT. 3 BOX 372 ASH ST. PROCTORVILLE, OHIO 45669	0000.00A	RES USE 16,530	17,860						
ARCEL-ID 18-057-1400.000	HOMESITE VA	ALUE LISTED	D BELOW 17,860						
ARCUM, WINFIELD & ELSIE RT. 3 BOX 372 ASH ST.	-00-00 102 0000.00A	2 NORTHWOOD RES USE	ECODE 599						
PROCTORVILLE, OHIO 45669 PARCEL-ID 18-057-1500.000	1,330	800	2,130						
						••••			
ALLER, ALBERT BLAINE & CHEST RT. 3 BOX 373	TE -00-00 105 0000.00A	5 NORTHWOOD RES USE	E CODE 500						
PROCTORVILLE, OHIO 45669 PARCEL-ID 18-057-1600.000	1,330	00	1,330						
					/				
MILLER, ALBERT BLAINE & CHEST RT. 3 BOX 373	E -00-00 104 0000.00A	RES USE	E CODE 510						
PROCTORVILLE, OHIO PARCEL-ID 18-057-1700.000	1,330	17,490	18,820						
ARCEL-ID 10-091 Trouter	HOMESITE VA	ALUE LISTED	18,820						
MILLER, ALBERT BLAINE & CHEST	TE -00-00 103	03 NORTHWOOD	D TERRACE						
RT. 3 BOX 373 PROCTORVILLE, OHIO 45669	0000.00A	RES USE							
PARCEL-ID 18-057-1800.000			1,330						
HARRIS, RAYMOND N. & VIRGINIA	00 - 00 104	06 NORTHWOOD	D TERRACE	AFF	-	w.c	1.		
601 VET. MEM. BLVD BUX603	0000.00A	RES USE	E CODE 599	L. · · · HARRIS	KERMITE.	+ Dorothy 10	sulor		
HUNTINGTON, W. VA. 25701 PARCEL-ID 18-058-0100.000	1,330		1,330	VIRGINIA HARRIS					
			TERRACE						
HARRIS, RAYMOND N. & VIRGINIA	-00-00 10	7 NUKTHWOOD	TENANG	-same -	- 5a	ne-			
18-058-0200	1330	- 1	1330						
10 000 00								ii	_

	LAND	MPROVEMENTS T	OTAL VALUE	TAXES CHARGED	DECEMBER	PENALTY JUNE		TOTAL C.D	
ADI NET NEW DUNG SOULAS					TARES	TAXE	S CIAL II	DELINQUENT DAT	е мемо
601 VET. MEM. BLVD B0X603 HUNTINGTON, W.V. 25701 ARCEL-ID 18-058-0200.000	A00.0000	RES USE C	ODE 500			Par in the second	an mag		
	1,330	00	1,330						
DKINS, WCODROW W. & NORMAL L. 819 3RD ST. WEST	-00-00 108 0000.00A	NORTHWOOD T	ERRACE	•••••••		••••••	•••••		••
HUNTINGTON, W. VA.	1,330	RES USE C							
			1,330						
DKINS, WOODROW W. & NORMAL L.	-00-00 109 0000.00A	NORTHWOOD T RES USE C	ERRACE		•••••••••••••••••••••••••••••••••••••••	••••••	•••••	•••••	••
HUNTINGTON, W. VA. ARCEL-ID 18-058-0400.000			1,330						
DKINS, WCODROW W. & NORMA L. ADKINS, DWIGHT D.	-00-00 110 0000.00A	NORTHWOOD T RES USE C					•••••		••
RT. 3 BOX 420 PROCTORVILLE, DH. 45669-0000	1,330	13,060	14,390						
	1,330	LUE LISTED B 13,060	14,390						
DKINS, WCODROW W. & NORMA L. ADKINS, DWIGHT D.	-00-00 111	NORTHWOOD T	ERRACE	••••••	•••	•••••••••••••••••••••••••••••••••••••••	••••		••
RT. 3 BOX 420 PROCTORVILLE, DH. 45669-0000		RES USE C							
ARCEL-ID 18-058-0600.000	1,490	00	1,490						
INGER, MARVIN AND GRAHAM, DOR S	-00-00 1 M	ILLER&CLARK	SUBDIV			•••••••••••••••••••	•••••	••••••	••
RT. 3 BCX 235 PROCTORVILLE OHIO 45669	0000.00A	RES USE C	ODE 510		12				
ARCEL-ID 18-058-0800.000	2,330	14,070	16,400						
AKER, ALVIS W. ET AL	-00-00 2 M	ILLER&CLARK	SUBDIV	••••••		••••••			•••
401 CAMPBELL ST. BARBOURSVILLE, W. VA	0000.00A	RES USE C	ODE 510						
ARCEL-ID 18-058-0900.000	2,330	14,430	16,760		The second				19 2018/010
SUNSET BLVD.		ILLER&CLARK							
PROCTORVILLE, OHIO 45669 ARCEL-ID 18-058-1000.000	A00.0000	RES USE C							
	2,420	00	2,420						
ASSIE, FRANK EDWARD & ELIZABE 013	-00-00 4 M	ILLER&CLARK	SUBDIV	••••••••••••••••••		•••••••••••••••••••••••••••••••••••••••		•••••	•••
C/O CITYFED MORTGAGE COMPANY	A00.0000	RES USE C	ODE 510						
30 WARDER STREET	2,090 HOMESITE VA	6,750 LUE LISTED B	8,840						
ARCEL-ID 18-058-1100.000	2,090	6,750	8,840						
AUST, PHILIP V. JR. & VERA A. RT. 4 BOX 473-A			SUBDIV						
PROCTORVILLE, OHIO 45669	0000.00A	RES USE C	ODE 510						
				•					
TAX RATA	LAWRENCE	(	COUNTY REA	ND DUPLICATE OF REA		SSMENTS	INTE	TAX YEAR 1988 REST RATE	-
	AX DISTRICT	18-ROME TWP-	FAIRLAND	S.D.			/20/89	PAGE NO 2639	
OWNER'S NAME MAILING ADDRESS	LAND	DESCRIPTION MPROVEMENTS T	TOTAL VALUE	TAXES CHARGED	DECEMBER TAXES	PENALTY JUNI TAXE	E PENALTY	TOTAL C.D DELINQUENT DAT	е мемо
ARCEL-ID 18-058-1200.000		12,640	14,690						
	2,050	LUE LISTED B 12,640	14,690						
INNETTE, MARY MARGARET		ILLER&CLARK							
032						N/D.			

 RILEY, ERMA LEE
 -00-00 7 MILLER&CLARK SUBDIV

 BOX 554
 -000.00A

 PROCTORVILLE, OHIO
 0000.00A

 PARCEL-ID 18-058-1400.000
 0000.00A

 ........

6

PARCEL-ID 18-058-1400.000	2,050 8,380 10,430			
	HDMESITE VALUE LISTED BELOW 2,050 8,380 10,430			
MILLER, JULIAN D. & CLARK, ART	-00-00 COUNTY HWY EASEMENT 8 MILLER & CLARK SD N PT 25'S U 0000.00A USE CODE 610			
	120 00 120			
		 	•••••	
BIAS, WETZEL P. & ANGELINA RT. 4 BOX 468 PROCTORVILLE, OHIO	-00-00 8 MILLER&CLARK SUBDIV S PT 50' SUNSET BLVD. X 123.4 5 0000.00A RES USE CODE 510			
PARCEL-ID 18-058-1600.000	1,370 11,010 12,380 HOMESITE VALUE LISTED BELOW 1,370 11,010 12,380			
	-00-00 9 MILLER&CLARK SUBDIV			
CHAPMAN, GLENDON R. C/O JAMES O. CORDER C/O JAMES O CORDER	0000.00A RES USE CODE 510			
ROUTE 4 BOX 470 PROCTORVILLE, OHIO 45669 PARCEL-ID 18-058-1700.000	2,170 10,910 13,080 HOMESITE VALUE LISTED BELOW 2,170 10,910 13,080			
C/O BOWEST CORP. 022	V 0000.00A RES USE CODE 510			
C/O TRANSAMERICA REAL ESTATE TAX SERVICE 6600 BUSCH BLVD, SUITE 221	2,220 7,150 9,370 HOMESITE VALUE LISTED BELOW			
COLUMBUS. OHIO 43229 PARCEL-ID 18-058-1800.000	2,220 7,150 9,370	 		
MCDOWELL, JOHN E.	-00-00 11 MILLER&CLARK SUBDI			
RT. 2 BOX 374 SOUTH POINT. OHIO 45680-000	V 0000.00A RES USE CODE 500			
PARCEL-ID 18-059-0100.000	2,220 00 2,220			
STERRETT, LENA RT. 4 BOX 475	-00-00 12 MILLER&CLARK SUBDI V			
and the second se				

OWNER'S NAME MAILING ADDRESS	LAND	DESCRIPTION IPROVEMENTS TOTAL VA	LUE	TAXES CHARGED	DECEMBER TAXES	PENALTY	JUNE TAXES	PENALTY TOTAL	C.D.
PROCTORVILLE, OHIO 45669-000		RES USE CODE			TARES		TAXES	DELINQUE	NT DATE MEN
ARCEL-ID 18-059-0200.000	Contract Section 1		430			1			
		LUE LISTED BELOW	430						
DKINS, DONALD L. & VIVIAN E.	-00-00 13	MILLER&CLARK SUBE							
082 C/O FIRST NATIONAL BANK OF IRONION	V 0000.00A	RES USE CODE	510						
RONTON, CHIO 45638-070	2,220	11,090 13,	310					144 1918	
ARCEL-ID 18-059-0300.000	2,220	11,090 13,	310						
DVE, GERALD C. & JUDITH A.	-00-00 1 G	LENDALE SUBDIVISI	0	••••••	•••••	••••••		•••••	
ROCTORVILLE, OH. 45669-000 RCEL-ID 18-059-0500.000	A00.0000	RES USE CODE	510						
		13,000 14. LUE LISTED BELOW	370						
	1,370	13,000 14,	370						
RR, GARY L. AND ANGELA J. 022	LESS W 40	NDALE SD LOT 2							
CO TRANSAMERICA	A00.0000		63.00	Donna G. Fergu	son			-	
6600         BUSCH         BLVD, SUITE         221           CDLUMBUS.         CHIO         43229           RCEL-ID         18-059-0600.000		LUE LISTED BELOW	770	ay o					
WE, GERALD C. & JUDITH A.	1,370	12,400 13, NDALE SD LOT 2	770						
T. 4 BOX 483 ROCTORVILLE, OH. 45669-000	W 40"	RES USE CODE	500						
RCEL-ID 18-059-0601.000	600		600						
RR. GARY L. AND ANGELA J. 022	N	LENDALE SUBDIVISI							
/O TRANSAMERICA EAL ESTATE TAX SERVICE	A00.0000	RES USE CODE	-	0	40				
600 BUSCH BLVD,SUITE 221 OLUMBUS. OHIO 43229 RCEL-ID 18-059-0700.000	1,370	00 1,	370	DonnA G. Ferqu	son				
RR, GARY L. AND ANGELA J.	-00-00 101	4 GLENDALE SUB D							
022 /O TRANSAMERICA	VLESS EAST 2 0000.00A								
EAL ESTATE TAX SERVICE 600 BUSCH BLVD, SUITE 221	2 500	00	640	- same					
OLUMBUS. OHIO 43229 RCEL-ID 18-059-0800.000	3280								
LDWIN, WILLIAM EARL & LILLIA				••••••	•••••	••••••		•••••	••••
M. T. 4 BOX 485 ROCTORVILLE, OHIO 45669	VEAST 20 0N	RES USE CODE	500						
RCEL-ID 18-059-0801.000	280	00	280						
LDWIN, WILLIAM EARL & LILLIA					•••••			•••••	
м.	N								
				•					
TAN PAT		GENERAL TAX I					OPERTY	TAX VE	AR 1988
A/R RED FACTOR 04.0546 OTH RED FACTOR 05.2538	LAWRENCE TAX DISTRICT		TY RE	AL ESTATE TAXES AND SI			01/20/	INTEREST RA	
OWNER'S NAME	ROUND AND	DESCRIPTION	1.54	TAXES CHARGED	DECEMBER	PENALTY	JUNE TAXES	PENALTY TOTAL	C.D.
MAILING ADDRESS		IPROVEMENTS TOTAL VA	LUE		TAXES		TAXES	DELINQUE	
RT. 4 BOX 485	0000.00A	RES USE CODE	510						
PROCTORVILLE, OHIO 45669 ARCEL-ID 18-059-0900.000		16,630 17. LUE LISTED BELOW	800						
	1,170	16,630 17,	800						
ALDWIN, WILLIAM EARL & LILLIA M.	W 1/2								
RT. 4 BOX 485 PROCTORVILLE, OHIO 45669	A00.0000	RES USE CODE							
ARCEL-ID 18-059-1000.000	850	00	850						1 1

PROCTORVILLE, OHIC 45669 PARCEL-ID 18-059-1001.000	850	00	850						
PORTER, PHLORNA DEE	-00-00 7 G	LENDALE SUBDI	ISIC	•••••		•••••	•••••••		•
RT. 4 BOX 488 PROCTCRVILLE, OHIO 45669	0000.00A	RES USE CO		CARIE. & Doris	2 mar	aschein -	_		
PARCEL-ID 18-059-1100.000	1,170	00	1,170	CARTE. T DORIS	S. Jung				
PORTER, PHLORNA DEE	-00-00 8 G	LENDALE SUBDI	ISIO	•••••					
RT. 4 BOX 488 PROCTCRVILLE, OHIO 45669 PARCEL-ID 18-059-1200.000	0000.00A	RES USE CO		-SA	me-				
PARCEL-1D 18-059-1200.000	1,170	16,460	17,630						
	-00-00 9 6	LENDALE SUBDI	ISIC						
AT / DOY /00	141/2								
PROCTCRVILLE, OHIO 45669-000 PARCEL-ID 18-059-1300.000			560	- 5A	me		_		
	560	00	560						· Qualication
JAYNES, MARY LOUISE		9 GLENDALE SU	)					Nel	12 259 1900
RT. 3 PROCTORVILLE, OHIO	E 1/2 0000.00A	RES USE CO	DE 500					See	te Duplication 18-059-6900 1972 Dup 10
PARCEL-ID 18-059-1301.000	560	00	560					Pa	2 .63 & pege
				•••••		••••••			A STATE OF A STATE
BRAMMER, CLAYTON AND JOANN 107 PORTER ST.	-00-00 10 0000.00A	RES USE COL	DE 500	01 1 200		ptel.			
BECKLEY, WV. 25801 PARCEL-ID 18-059-1400.000	1,170	00	1,170	Claytox BRA	mmer	, UR.			
BRAMMER, CLAYTON AND JOANN	-00-00 11	GLENDALE SUBD		•••••					
107 PORTER ST. RECKLEY, WV. 25801		RES USE CO		-Sam	0-				
PARCEL-ID 18-059-1500.000	1,170	00	1,170	SH					•
BRAMMER, CLAYTON JR. & JOANN	-00-00 GLE	NDALE S.D.			Tall!	DICI.			
C/O FIRST HUNTINGTON NATIONAL	LOT 12 W1/2			John BRAN	MAR	F			
					-				

TAX RATE 37:10 A/R RED FACTOR 04.0546	GENERAL TAX LIST	AND DUPLICATE OF REAL A	AND PUBLIC UTILIT	TY DOODCOTY		6
OTH RED FACTOR 05.2538	TAX DISTRICT 18-ROME TWP-FAIRLAND	EAL ESTATE TAXES AND SP S.D.	ECIAL ASSESSME	THITC.	TAX YEAR 1988 INTEREST RATE PAGE NO 2642	
OWNER'S NAME MAILING ADDRESS	DESCRIPTION LAND IMPROVEMENTS TOTAL VALUE	TAXES CHARGED	DECEMBER TAXES PENAL			
072 C/O FIRST HUNTINGTON NATIL BK	0000.00A RES USE CODE 500					
C/O FIRST HUNTINGTON NAT'L BK P. O. BOX 179 HUNTINGTON WV	560 00 560					
ATTN MLD 25706-017 PARCEL-ID 18-059-1600.000	79					
BRAMMER, CLAYTON JR. & JOANN 270 FIRST HUNTINGTON NATIONAL	-00-00 12 GLENDALE S D					
072 C/O FIRST HUNTINGTON NAT'L BK	. E 1/2		Qtc	1		
P. C. BOX 179 HUNTINGTON WV	560 00 560	JOAnn BRAN	mer			
ATTN MLD 25706-017 PARCEL-ID 18-059-1601.000	19					
BRAMMER, CLAYTON JR. & JOANN C/O FIRST HUNTINGTON NATIONAL 072	-00-00 13 GLENDALE SUBDIV. 0000.00A RES USE CODE 510	••••••		••••		·-
C/O FIRST HUNTINGTON NAT'L BK P. O. BOX 179	HOMESITE VALUE LISTED BELOW	DARE	_			
ATTN MLD 25706-017 PARCEL-ID 18-059-1700.000	1,170 12,270 13,440 79					
ELLIS, ALICE FAYE & ELLIS, WILLIAM MICKEL	-00-00 14 GLENDALE SUBDIV. 0000.00A RES USE CODE 510		•••••			
RT. 4 BOX 492 PROCTORVILLE, OHIO 45669-000	00 1,170 15,440 16,610					
PARCEL-ID 18-059-1800.000	HOMESITE VALUE LISTED BELOW 1,170 15,440 16,610					
PORTER, CHESTER H. & PHLORNA D RT. 4 BOX 488	D -00-00 GLENDALE SUBDIV. E 1/2 LOT 9		DI CI	PT. 4 B	in the Singer	••
PROCTORVILLE, OHIO PARCEL-ID 18-059-1900.000	0000.00A RES USE CODE 500	PLL DDI	4	PROP. D.	× 488 Same	Blvd.
	560 00 560	I MORINE P. IS.	VIS	ar E 4.00	is Deelinger	nschein
ELLIS, ALICE FAYE & ELLIS, WILLIAM MICKEL	-00-00 15 GLENDALE SUBDIV. w1/2	••••••	•••••	••••		••
RT. 4 BOX 492 PROCTORVILLE, OHIO	0000.00A RES USE CODE 500					
PARCEL-ID 18-060-0100.000	560 00 560	1				
GADD, CHARLES L. & MARJORIE L. RT. 4 BOX 502	E1/2		UD.	••••	•••••••	••
PROCTORVILLE, OHIO 45669 PARCEL-ID 18-060-0200.000	0000.00A RES USE CODE 500 560 00 560	DAVID + DOMADA			vie S. Robertson	NUD
GADD, CHARLES L. & MARJORIE L.	20-00 16 GLENDALE SUBDLY.					
RT. 4 BCX 502 PROCTORVILLE, OHIO 45669	0000.00A RES USE CODE 500	- Same	0 -	~ SAME-		
ARCEL-ID 18-060-0300.000	1,490 00 1,490			- 0		
SNAVELY, CHARLES ROUTE 4 BOX 495 PROCTORVILLE, OHIO	-00-00 17 GLENDALE SUBDIV. 0000.00A RES USE CODE 510		••••••		••	
PROCIONVILLEY GITS						
		/				1
		•				
						-
TAX RAT		AND DUPLICA OF REAL A			TAX YEAR 1988	
A/R RED FACTOR 04.0546	LAWRENCE TAX DISTRICT 18-ROME TWP-FAIRLAND	EAL ESTATE TAXES AND SP	PECIAL ASSESSMEN	O1/20/89	INTEREST RATE PAGE NO 2643	
OWNER'S NAME MAILING ADDRESS	DESCRIPTION	TAXES CHARGED	DECEMBER TAXES PENAL	ALTY JUNE PENAL	ALTY TOTAL C.D. DELINQUENT DATE	
PARCEL-ID 18-060-0400.000	1,170 11,600 12,770 HOMESITE VALUE LISTED BELOW					
	1,170 11,600 12,770 -00-00 18 GLENDALE SUBDIV.					
SNAVELY, CHARLES ROUTE 4 BOX 495 PROCTORVILLE, OHIO 45669	-00-00 18 GLENDALE SUBDIV. W1/2 0000.00A RES USE CODE 500					
PARCEL-ID 18-060-0500.000	560 00 560					
SNAVELY- CHARLES	-00-00 18 GLENDALE SUBDIV.		••••••	••••	••••••	
SNAVELY, CHARLES ROUTE 4 BOX 495 PROCTORVILLE, OHIO 45669	-00-00 18 GLENDALE SUBDIV. E1/2 0000.00A RES USE CODE 500	1				
PARCEL-ID 18-060-0600.000	560 00 560					
		-	( and a second			

	560	00	500			11	
					and a second		
NAVELY, CHARLES	-00-00 19	GLENDALE SU	BDIV.				
ROUTE 4 BOX 495	0000.00A	RES USE	CODE 500				
PROCTCRVILLE, OHIO 45669							
ARCEL-ID 18-060-0700.000	1,170	00	1,170				
ARCEL-10 18-080-0700.000							
			COLV		the second se		
ARLEY, ROY JAMES	-00-00 20	GLENDALE SU	BUIV.				
RT 4 BOX 496	A00.0000	RES USE	CODE 510				
PROCTORVILLE, OHIO 45669							
10 CEL - ID 18-060-0800, 000	1,170	17,560	18,730			11	
ARCEL ID TO DOG DOGODOG	HOMESITE VA	LUE LISTED	BELOW				
	1,170	17.560	18,730			i i	
		111000					
	-00-00 21	CLENDALE CH	BOLV				
	-00-00 21	GLENDALE SU	CODE 500				
RT 4 BOX 496	0000.00A	RES USE	CUDE 500				
PROCIORVILLE, OHIO 45669							
ARCEL-ID 18-060-0900.000	1,170	00	1,170				
Alloca is in the second s							
	-00-00 22	GLENDALE SU	BDI V.				
	0000.00A	RES USE	CODE 500				
KI 4 BUX 490	0000.00A	NLS OSL					
PROCTORVILLE, OHIO 45669	1,610	1 240	2.870	the second s			
ARCEL-ID 18-060-1000.000	1,610	1,200	2,010				
Defense des soles de la constance de la constan			and the state				
HILLIPS, CALVIN L. & SHIREET	0000.00A	RES USE	CODE 510				
RI. 4 DOX 470							
PROCTORVILLE, OHIO	1.170	14,350	15,520			11	
ARCEL-ID 18-060-1100.000	HOMESITE VA	LUE LISTED	BELOW			11	
	HUMESTIE VA	14 350	15.520	and the second se		Second and all all all all all all all all all al	
and the second se	1,170	14,350	151520				
UGHES, PATRICK A. & REBECCA E	00-00 24	GLENDALE SU	IBDIV.				
or ( poy (99	0000.00A	RES USE	CODE 510				
RT. 4 BOX 499	0						
PROCTORVILLE, OHIO 45669-000			17,020				
ARCEL-ID 18-060-1200.000	HOMESITE VA	UNE LISTED	BELOW				
	HUMESTIE VA	15,850	17.020				
	1,170	19,090					
			INDIV				
HUGHES, PATRICK A. & REBECCA E	-00-00 25	GLENDALE SU	BDIV.				
or / DOY /00	ELIZ						
PROCTORVILLE, OHIO 45669-000	0000.00A	RES USE	CODE 500				
PRUCIURVILLE, UNIO 45005 000							
PARCEL-ID 18-060-1300.000	560	00	560				
	500						
	7						
	1						

-

OWNER'S NAME	and the second second	DESCRIPTIO
RATE 37:10 RED FACTOR 04.0546 RED FACTOR 05.2538	LAWRENCE TAX DISTRICT	GEN 18-ROME

## ENERAL TAX LIST AND DUPLICATE OF REAL AND PUBLIC UTILITY PROPERTY COUNTY REAL ESTATE TAXES AND SPECIAL ASSESSMENTS E TWP-FAIRLAND S.D.

OWNER'S NAME MAILING ADDRESS	LAND	DESCRIPTION IMPROVEMENTS TOTAL	VALUE	TAXES CHARGED	DECEMBER TAXES	PENALTY	JUNE TAXES	PENALTY		C.D. DATE	МЕМО
RT. 4 BCX 500	-00-00 25 W1/2	GLENDALE SUBDIV.			••••••	••••••					
PROCTORVILLE, OHIO 45669 PARCEL-ID 18-060-1400.000	A00.0000	RES USE CODE									
	560	00	560								
MATNEY, WILLIE C. RT. 4 BOX 500 PROCTORVILLE, DHIO 45669	-00-00 26 0000.00A	GLENDALE SUBDIV. RES USE CODE							•••••	•••••	
PARCEL-ID 18-060-1500.000	HOMESITE VA	ALUE LISTED BELOW									
WATSON, FORREST & ALDA RT. 4 BCX 501	-00-00 27	GLENDALE SUBDIV.									
PROCTORVILLE, OHIO 45669-000 PARCEL-ID 18-060-1600.000	1,170		3,070								
	1,170		3,070						OR HERE		
RT. 4 BOX 501	-00-00 28 E1/2	GLENDALE SUBDIV.	•			••••••	••••••			• • • • • • •	
PROCTORVILLE, OHIO 45669-000 PARCEL-ID 18-060-1700.000	0000.00A 560	RES USE CODE	500 560								
GACD, CHARLES L. & MARJORIE L.	-00-00 28	GLENDALE SUBDIV									
RT. 4 BOX 502 SUNSET BL PROCTORVILLE, OHIO 45669-000 PARCEL-ID 18-060-1800.000	W1/2	RES USE CODE									
	560	00	560								
GADD, CHARLES L. & MARJORIE L. RT. 4 BOX 502 SUNSET BL PROCTORVILLE, OHIO 45669-000	-00-00 29 0000.00A	RES USE CODE			••••••			••••••		• • • • • • •	
PROCTORVILLE, OHIO	0000.00A	RES USE CODE	510								
PARCEL-ID 18-061-0200.000	1,170 HOMESITE VA 1,170	ALUE LISTED BELOW	4,460 W 4,460								
GADD, CHARLES & MARJORIE RT. 4 BOX 502 SUNSET BL	-00-00 31 W1/2	GLENDALE SUBDIV.			••••••				••••••	• • • • • • •	
PROCTORVILLE, OHIO 45669-000 PARCEL-ID 18-061-0300.000		RES USE CODE	500 560			570					
			500								
GADD, CHARLES L. & MARJORIE L. RT. 4 BOX 502 SUNSET BL PROCTORVILLE, OHIO 45669-000	E1/2	GLENDALE SUBDIV. RES USE CODE	1.1.1								
PARCEL-ID 18-061-0400.000	560	00	560								
								-			
	-						-				
							-				
									TAX YEAR		

OWNER'S NAME MAILING ADDRESS	LAND	DESCRIPTION MPROVEMENTS TOTAL	VALUE	TAXES CHARGED	DECEMBER TAXES	PENALTY	JUNE TAXES	PENALTY	TOTAL DELINQUENT	C.D. DATE	MEMO
22											
ADD, CHARLES & MARJORIE RT. 4 BOX 502 SUNSET BL		GLENDALE SUBDIV		•••••	••••••				• • • • • • • • • • • •		
PROCTORVILLE, OHIO 45669 ARCEL-ID 18-061-0500.000	1,170		,170								
COMBS, PATRICK & BONNIE RT. 4 BOX 491A	-00-00 33 0000.00A	GLENDALE SUBDIV. RES USE CODE	2462.7					••••••			
PROCTORVILLE, OHIO 45669-000 PARCEL-ID 18-061-0600.000	1,170 HOMESITE V. 1,170	LUE LISTED BELON 13,100 14	,270						1-12-02		
	-00-00 34	GLENDALE SUBDIV		••••••							
RT. 4 BOX 491A PROCTORVILLE, OHIO 45669-000 PARCEL-ID 18-061-0700.000			500 560								
		00	Sec. 1								
BANE, DANIEL JOE & NANCY A. P.O. BOX 686 PROCTORVILLE, DH. 45669-000	-00-00 34 W1/2	GLENDALE SUBDIV									
PARCEL-ID 18-061-0800.000	560	00	560								
BANE, DANIEL JOE & NANCY A. P.O. BOX 686	-00-00 35 0000.00A	GLENDALE SUBDIV.			••••••						
PROCTORVILLE, OH. 45669-000 PARCEL-ID 18-061-0900.000	1,170 HOMESITE V. 1,170	ALUE LISTED BELO	,860								
P. O. BOX 686	-00-00 E1 0000.00A	/2 LOT 36 RES USE CODE						1 Arg			
PROCTORVILLE, DH. 45669-000 PARCEL-ID 18-061-1000.000	560		560								
BEAVER, WILLIAM & ALFIE P.O. BOX 772	A00.000	/2 LOT 36 RES USE CODE									
PROCTORVILLE, OH. 45669-000 PARCEL-ID 18-061-1001.000	- 560	00	560								
BEAVER, WILLIAM & ALFIE P.O. BOX 772	0000.00A	GLENDALE SUBDIV RES USE CODE	510			B. L.					
PROCTORVILLE, DH. 45669-000 PARCEL-ID 18-061-1100.000	HOMESITE V	ALUE LISTED BELO	9,460 9,460								
ALLEY, JAMES A. AND MARLENE L RT. 4 BOX 4868 PROCTORVILLE, OHIO 45669-000 PARCEL-ID 18-061-1200.000	-00-00 W1 0000.00A		500 560								
BEAVER, WILLIAM & ALFIE	-00-00 E1	/2 LOT 38		•••••••		••••••					
	-										
	-									11	

A/R RED FACTOR 04.0546 OTH RED FACTOR 05.2538 OWNER'S NAME	LAWRENCE TAX DISTRICT	18-ROME TWP-FAIRLAND	AND DUPLICATE OF REAL EAL ESTATE TAXES AND S S.D.	PECIAL ASSE	SSMENTS	01/20/	INTEREST	YEAR 1988 * RATE SE NO 2646	
MAILING ADDRESS	LAND	DESCRIPTION MPROVEMENTS TOTAL VALUE	TAXES CHARGED	DECEMBER TAXES	PENALTY	JUNE TAXES	DENALTY TO	AL C.D.	мемо
P.O. BOX 772	0000.00A	RES USE CODE 500							
PROCIORVILLE, DH. 45669-00 PARCEL-ID 18-061-1201.000	560	00 560				1			
LLEY, JAMES A. AND MARLENE L									
RT. 4 BOX 486B PROCTORVILLE, OHIO 45669-00	0000.004	RES USE CODE 500						•••••	
ARCEL-ID 18-061-1300.000	1,170	00 1,170	A CONTRACTOR OF						
LLEY, JAMES A. AND MARLENE L	-00-00 40	GLENDALE SUBDIV.	• • • • • • • • • • • • • • • • • • • •		••••••				
PROCTORVILLE, OHIO 45669-00	0000.00A	RES USE CODE 510			2.000	1			
ARCEL-ID 18-061-1400.000		LUE LISTED BELOW							
LLEY, JAMES A. AND MARLENE L	1,170	24,140 25,310							
RT. 4 BOX 486B PROCTORVILLE, OHIO 45669-00	A00.0000	RES USE CODE 500							
ARCEL-ID 18-061-1500.000	1,170	00 1,170							
ARCHESE, VINCENT J. & EILEEN	-00-00 42	GLENDALE SUBDIV.	••••••	••••••	••••••				
RT. 4 BOX 486	0000.00A	RES USE CODE 510							
PROCTORVILLE, OHIO 45669 PARCEL-ID 18-061-1600.000	HOMESITE VA	LUE LISTED BELOW							
EYNCLDS, JAMES E. & CLIVE L.		13,340 14,510							
063 RT- 4	W 15' ONLY	GLENDALE S D LESS E 35 RES USE CODE 500	RI4BOX483-A						
PROCTORVILLE, OHIO 45669-00 ARCEL-ID 18-061-1700.000	360	00 360	Rit Boy 483-A Mark A. Proc. On Mark A. Adams	1 Acad	In	en WD	-		
			I WITH THUITS	CHIROI	L. U	rkg			
ARCHESE, VINCENT J. & EILEEN	-00-00 43 EAST 35' ON	GLENDALE S D							
RT. 4 BOX 486 PROCTORVILLE, OHIO 45669	0000.00A 810	RES USE CODE 500	The second second						
ARCEL-ID 18-061-1701.000		00 810							
EYNOLDS, JAMES E. & OLIVE L. 063	-00-00 44		••••••		••••••		•••••	•••••	
RT. 4 PROCTORVILLE, OHIO 45669-00				0	0	60	*		
ARCEL-ID 18-061-1800.000		LUE LISTED BELOW	MORK 4 Adams	ACTROL	LCur	Ry -			
EYNOLDS, JAMES E. & OLIVE L.		GLENDALE SUBDIV.	••••••	••••••	•••••	••••••	•••••	•••••	
063 RT. 2 BOX 101	E1/2 0000.00A	RES USE CODE 500							
PROCTORVILLE, DHID 45669-00 ARCEL-ID 18-062-0100.000	690	00 690	-OAMe-	1	11-11-11				
TERN, DAVID ALLEN		GLENDALE SUBDIV.	••••••	••••••	••••••		•••••	•••••	
TERN, JCYCE MINER RT. 4 BCX 482 SUNSET BL	W1/2	RES USE CODE 510							
				0.00					
	-								
						-	Second Second	-	
								-	
TAX RATE	LAWRENCE		AND DUPLICA OF REAL			OPERTY	INTEREST	YEAR 1988	
OTH RED FACTOR 05.2538		18-ROME TWP-FAIRLAND				01/20/	39 PAC	E NO 2647	
OWNER'S NAME MAILING ADDRESS	LAND	DESCRIPTION MPROVEMENTS TOTAL VALUE	TAXES CHARGED	DECEMBER TAXES	PENALTY	JUNE TAXES	PENALTY TO	AL C.D. DUENT DATE	MEMO
PROCTORVILLE, OHIO PARCEL-ID 18-062-0200.000	00	00 00							
04-27-88 TRNSF TO 18-062-02	00.000 FLAN	AGAN, ROY & BEBE			-				
FLANAGAN, ROY & BEBE	-00-00 45	GLENDALE SUBDIV.		•••••					
RT. 4 BOX 482 SUNSET BL PROCTORVILLE, OHIO 45669	W1/2	RES USE CODE 510		-					
PARCEL-ID 18-062-0200.000	690	13,530 14,220							
		LUE LISTED BELOW 13,530 14,220				-			
STERN, DAVID ALLEN		GLENDALE SUBDIV. RES USE CODE 500					The Part		

STERN, DAVID ALLEN STERN, JOYCE MINER	0000.00A RES USE CO				
RT. 4 BOX 482 SUNSET BL PROCTORVILLE, OHIO 45669		00			
ARCEL-ID 18-062-0300.000					
4-27-88 TRNSF TO 18-062-030					
LANAGAN, ROY & BEBE	-00-00 46 GLENDALE SUBL	DIV.	••••••		
RT. 4 BOX 482 SUNSET BL PROCTORVILLE, OHIO 45669	0000.00A RES USE CO				
ARCEL-ID 18-062-0300.000	1,370 00	1,310			
OLDERBY, DAISY	15-01-22 28-727 S.D. 9 PT 0000.64A COM USE CO	T. .CDE 499			
RT. 2 BOX 97 PROCTORVILLE, OHIO PARCEL-ID 18-062-0500.000	1.800 12,740	14,540			
	HOMESITE VALUE LISTED BE	EL OW 14,540		 	
RIGNEY, CHARLES D. & SALLY A.	15-01-22 728 26.50'X32.50				
RT 4 BOX 345 PROCTORVILLE, OH. 45669-000	I NE CUR				
	110 1,950	2,060			
	15-01-22 28-727 S.D. 10 F	PTIES	••••••	 	
KAISER, W. H. AND KATHRYN C/O NCT FOR THIS ADDRESS	15-01-22 20-121 3.0. 10				
PARCEL-ID 18-062-0600.000	690 00				
		and the second second second		 	
RIGNEY, CHARLES D. AND SALLY	A15-01-22 28-727 S.D. 10 0000.35A RES USE CO	PI.			
• RT 4 BOX 345 PROCTORVILLE, DH. 45669-000 PARCEL-ID 18-062-0700.000	000 1,370 5,360	6,730 SELOW			
PROCTORVILLE, 0H. 45669-000 PARCEL-ID 18-062-0700.000	1,370 5,360	0,130			
RIGNEY, CHARLES, D. & SALLY A	.15-01-22 28-727 S.D. 11	рт.			

Martin 212         Control 1.20         Control 1.20 <th></th> <th></th> <th></th> <th></th> <th></th> <th>A REAL PROPERTY AND A REAL</th> <th></th>						A REAL PROPERTY AND A REAL	
Address balance         Statustice         TAxes CAUGOD         PACE HOL 2458           PX 4. DOX 345         ADD         DOX 2000         PROCE TAXES         PROCE TAXES         PROCE TAXES         PROCE TAXES         DOX 2000         DOX 2000 <t< th=""><th></th><th>LAWRENCE GENERAL TAX LI</th><th>ST AND DUPLICATE OF REAL</th><th>AND PUBLIC UTILITY PR</th><th>OPERTY</th><th>TAX YEAR 1988</th><th></th></t<>		LAWRENCE GENERAL TAX LI	ST AND DUPLICATE OF REAL	AND PUBLIC UTILITY PR	OPERTY	TAX YEAR 1988	
MALING ACCORES         LAW         INFORMATION         TOTAL FALL         TAKES GRANDED         DESCRIPTION         PROALTY         Addit         PROALTY         Addi			AND S.D.	PECIAL ASSESSMENTS	01/20/89 INT	TEREST RATE	
TY A ADC 345       0000.04A       RES USE CODE 501         PARCL-10 18-052-0800.080       120       120         PEOTRY LISS       120       00       120         PEOTRY LISS       000.04A       RES USE CODE 501       1440         PARCL-10 18-052-080.000       1440       8.710       10.150         SHTM, MARSMALL L. E       15-01-22 28-777 50.11 PT       000.04A       RES USE CODE 499         PARCL-10 18-052-080.000       1440       8.710       10.150         SHTM, MARSMALL L. E       15-01-22 28-777 50.11 PT       000.04A       RES USE CODE 501         MART, FORDER L. SH.       15-01-22 28 727 50.11 PT       000.04A       COM USE CODE 499         SHLAND XY       4100       00.00       00       00         ARCL-10 18-052-1001.000       00.00       00       00       00         O3-11-88 TANSF TO 18-062-1001.000       00.00       00       00       00         O3-00.02       00.00       00       00       00       00       00         O3-11-88 TANSF TO 18-062-1001.000       00.00       00       00       00       00       00       00       00       00       00       00       00       00       00       00       00       00		and the second	TAXES CHARGED	DECEMBER TAXES PENALTY	JUNE TAXES PENALTY	TOTAL C.D.	HENO
PROCLEMPLIE NOW, 45669-0000       120       00       120         RACLEL 10 10-002-0000,000       120       00       120         RACLEL 10 10-002-0000,000       120       00       120         SHITH, MASSALL L, 6       15-01-22 28-727 5.0. 11 PT.         MACLEL 10 10-002-00500,000       14:40       8:710       100150         SHITH, MASSALL L, 6       15-01-22 28-727 5.0. 11 PT.       0000.000       2:900         SHITH, MASSALL L, 6       15-01-22 28-727 5.0. 11 PT.       0000.000       2:900         SHADA NY, MALEXIST       15-01-22 28-727 5.0. 11 PT.       0000.000       2:900         PARCEL-10 18-062-1001.000       00       00       00       00         O3-11-85 TANSF TO 18-062-1001.000       00       00       00       00         O3-11-85 TANSF TO 18-062-1001.000       00       00       00       00         O3-00-08       00       00       00       00       00         O3-11-08 TANSF TO 18-062-1001.000       00       00       00       00       00         O3-11-08 TANSF TO 18-062-1001.000       00       00       00       00       00       00         O3-00-02       00       00       00       00       00       00       00	RT 4 BOX 345	0000-044				DELINGUENT DATE	MEMO
P.G. 80X 35     Convertigence     Convertigence     Convertigence       P.G. 80X 35     Convertigence     Convertigence     Convertigence       P.G. 80X 35     Convertigence     Convertigence     Convertigence       P.G. 80X 35     P.G. 80X 35     Convertigence     Convertigence       P.G. 80X 35     P.G. 80X 35     Convertigence     Convertigence       P.G. 80X 35     P.G. 80X 35     Convertigence     P.G. 80X 35       P.G. 80X 35     Convertigence     P.G. 80X 35     Convertigence       P.G. 80X 35     Convertigence     P.G. 80X 35     Convertigence       PROCEDEVILLE, OHL 4554     15-01-22 28 727 500 11 PT     P.G. 80X 35       PROCEDEVILUE, OHL 4554     Convertigence     Convertigence       PROCEDEVILLE, OHL 4554     Convertigence     Convertigence       PROCEDVILLE, OHL 4554     Convertigence     Convertigence       Opencience	PROCTORVILLE, OH. 45669-000	00					
Bull In JARSS & & BEITY MAY       B-501-22 28-727 Sub. 11 PT.         0000-14.1 CONUSCIDE 499       0000-14.1 CONUSCIDE 499         PARCE-L1D 18-062-0500.000       1:400 8;710 10;150         SMITH, MARSHALL L. 6       15-01-22 28-727 Sub. 11 PT.         0000-14.1 List.       0000-14.0 CONUSCIDE 501         PARCE-L1D 18-062-1000.000       2:900 00 2:900         ORAGEL-LD 18-062-1001.000       2:900 00 2:900         ORAGEL-LD 18-062-1001.000       0000-44A CONUSC CODE 499         PARCE-L1D 18-062-1001.000       0000-44A CONUSE CODE 499         OACHINGE, PAUL J: 6 DOWN AN: 1415-01-22 87 727 50 11 PT         PARCE-L1D 18-062-1001.000       0000-44A CONUSE CODE 499         0000-48A CONUSE CODE 499         PARCE-L1D 18-062-1001.000       000 00         000-48A CONUSE CODE 499         PROCENCILLE 0010 5:0569         0000-48A CONUSE CODE 499         PROCENCILLE, 0110 4:062-1001.000         2:505 4:4;806 4:7;490         0:3-11-08 TRNSF FROM 18-062-1001.000							
PARCELT: D1 110-032-0390       1,440       8,710       10,150         SHTN: MARSHALL L: 6       15-01-22 28-727 5.0.11 PT.         MARSHALL L: 6       15-01-22 28-727 50 11 PT.         MARSHALL L: 6       0030.09A         PARCEL-10 18-062-1001.000       00         000.40A       COM USE CODE 499         PARCEL-10 18-062-1001.000       00         03-01-08 TRNSF TO 18-062-1001.000       00         03-00-40A       COM USE CODE 499         PARCEL-10 18-062-1001.000       00         03-00-40A       COM USE CODE 499         04004.40E       9000.48A         0000.48A       COM USE CODE 499         04004.516       9000.48A         0500-48A       COM USE CODE 499         9475CE1-118-062-1001.000       00         03-00-48A       COM USE CODE 499         9475CE1-118-062-1001.000       00         9000.48A       COM USE CODE 499         9000.48A       COM USE CODE 499         9000.49A       COM USE CODE 499 <tr< td=""><td>P.C. BOX 35</td><td>15-01-22 28-727 S.D. 11 PT.</td><td></td><td>•••••••••••••••••••••••••••••••••••••••</td><td>••••••</td><td>•••••</td><td></td></tr<>	P.C. BOX 35	15-01-22 28-727 S.D. 11 PT.		•••••••••••••••••••••••••••••••••••••••	••••••	•••••	
SHITH, PARSPALL L. 6       11-01-22 28-727 S.D. 11 PT.         OUDLOYAR KES USE CODE SOID       0000 2:900       0.0       2:900         PROCITORVILLE OH. 45669-0000       2:900       0.0       2:900         PROCITORVILLE OH. 45669-0000       2:900       0.0       2:900         MARSJN LD V. ANK MALL ASL.       DOUD-48A       CON USE CODE 499         PARCEL-TO 18-062-1001.000       00       00       00         0.03-11-88 TRNSF TO       18-062-1001.000       EARL, JAMES L.       0000.48A         CONOMER, PAUL J. 4 DOMA K. 1415-01-22 28 727 SD 11 PT       0000.48A       00       00         PROCITORVILLE, OHLO 45669       0000.48A       COM USE CODE 499       000         PARCEL-TD 18-062-1001.000       00       00       00       00         0.10-09-88 TRNSF TO       18-062-1001.000       00       00       00         0.2 -09-88 TRNSF TO       18-062-1001.000       00       00       00         0.3 -09-88 TRNSF TO       18-062-1001.000       00       00       00         0.3 -00       0.3 -00       00       00       00       00         0.3 -00       0.3 -00       00       00       00       00       00         0.3 -00       19-01-22 28 727 SD 11 PT<	PARCEL-ID 18-062-0900.000	1,440 8,710 10,	150				
PROCTOVILLE; OHL: 45609-0000       2;900       00       2;900       DMMSDW II L: DMP: H         PARCEL-10 18-062-1001.000       00       00       00       00         03-11-83 TRNSF T0       18-062-1001.000       00       00       00         03-01-86.4       CDM USE CODE 499       PARCEL-10       PARCEL-10       PARCEL-10         0000-48A       CDM USE CODE 499       PARCEL-10       PARCEL-10       PARCEL-10       PARCEL-10         0000-48A       CDM USE CODE 499       PARCEL-10       PARCEL-10       PARCEL-10       PARCEL-10         0000-48A       CDM USE CODE 499       PARCEL-10       PARCEL-10       PARCEL-10       PARCEL-10         0000-48A       CDM USE CODE 499       PARCEL-10       PARCEL-10       PARCEL-10       PARCEL-10         03-00-2       2,650       44,490       71,490       PARCEL-10       PARCEL-10       PARCEL-10       PARCEL-10       PARCEL-10       PARCEL-10       PARCEL-10       PARCEL-10 <t< td=""><td>MAYS, ROBERT L. SR.</td><td>15-01-22 28-727 S.D. 11 PT.</td><td>501</td><td>•••••••••••••••••••••••••••••••••••••••</td><td>••••••</td><td>••••••</td><td></td></t<>	MAYS, ROBERT L. SR.	15-01-22 28-727 S.D. 11 PT.	501	•••••••••••••••••••••••••••••••••••••••	••••••	••••••	
Unter VALLEY BANK MATL ASS.       15-01-22 28 727 SD 11 PT         2 PARCE, TO 18-062-1001.000       00       00         03-011-88 TRNSF TO 18-062-1001.000       EARL, JAMES L.         CONDAMOLE, PAUL J. C DONNA K.       A15-01-22 28 727 SD 11 PT         0000.488 CON USE CODE 499         PROCTORVILLE, OHIO 45669         2 PARCS. = 5209,000.00         03-01-88 TRNSF TO 18-062-1001.000         000.488 CON USE CODE 499         PROCTORVILLE, OHIO 45669         000.00       00         03-00-88 TRNSF TO 18-062-1001.000         03-00-88 TRNSF TO 18-062-1001.000         03-00-88 TRNSF TO 18-062-1001.000         000.48A CON USE CODE 499         2, FARCS. = 5209,000.02         0000-48A CON USE CODE 499         2, FARCS. = 5200,000.02         0000-48A CON USE CODE 499         2, 650 44,840 47,490         2, 650 44,840 47,490         2, 650 44,840 47,490         2, 650 44,840 47,490         2, 650 44,840 47,490         2, 650 44,840 47,490         2, 650 44,840 47,490         2, 650 44,840 47,490         2, 650 44,840 47,490         2, 650 44,840 47,490         2, 650 44,840 47,490         2, 650 44,840 47,490         2, 650 44,840 47,490     <	PROCTORVILLE, DH. 45669-000 PARCEL-ID 18-062-1000.000	0 2,900 00 2,9	900 11 UK 5 Mail L. SM	nith —			
2 PARCS. = 1200,000.00       0000.48A       COM USE CODE 499         00 00       00       00       00         03-11-88 TRNSF T0       18-062-1001.000       EARL, JAMES L.       Image: Comparison of the comparison of t	UNE VALLEY BANK NATL ASS.	15-01-22 28 727 SD 11 PT	•••••	•••••••••••••••••••••••••••••••••••••••			
00         00         00         00           03-11-88 TRNSF TO         18-062-1001.000         EARL, JAMES L.         Image: Constance of the second s	2 PARCS. = \$200,000.00		499				
DCNOHOE, PAUL J. 6 DONNA K. (A15-01-22 28 727 SD 11 PT           PRACOMMACE, PAUL J. 6 DONNA K.           PRODUCTRYILLE, OHTO 45669           2 PARCS. F 3200,000.00           00 0 00           00 0 00           00 0 00           00 0 00           00 0 00           00 0 00           00 0 00           000.484           000.484           000.484           000           000           000           000           000           000	PARCEL-ID 18-062-1001.000	00 00	00	A STATE OF THE STATE	TRACK BARRIE		
KA DDNAHOE, PAUL J & DONA KI       PT         0000.48A       CDM USE CODE 499         2 PARCS. = \$200,000.00       00       00         PARCEL-ID 18-062-1001.000       00       00         03-09-88 TRNSF T0       18-062-1001.000       00       00         03-09-88 TRNSF T0       18-062-1001.000       00       00         2. PARCS. = \$200,000 ONE VALLEY BANK NATL ASS.       15-01-22 28 727 SD 11 PT       PT         2. PARCS. = \$200,000.00       0000.048A       CDM USE CODE 499         PARCEL-ID 18-062-1001.000       2,650       44,840       47,490         03-11-88 TRNSF FROM 18-062-1001.000       ONE VALLEY BANK NATL ASS.       000       00         DONAHUE, PAUL J. & DONAK K.       UNION ROME SUB SEKER ASSESSMEN PROCTORVILLE, DHIO 45669       RES USE CODE 500         PARCEL-ID 18-062-1001.222       00       00       00         0000.74A       COM USE CODE 400       1,030       00         EARL, JAMES L.       15-01-22 28-727 SD 11 PT       0000.74A       00         0.00.00       00       00       00       00         0.00.01       1,030       0       1,030       0         0.03-11-88 TRNSF FROM 18-062-1002.000       In 030       1,030       1,030         0.3-11-88 TRN	03-11-88 TRNSF TO 18-062-100	1.000 EARL, JAMES L.			10.000		
KA DDNAHOE, PAUL J & DONA KI       PT         0000.48A       CDM USE CODE 499         2 PARCS. = \$200,000.00       00       00         PARCEL-ID 18-062-1001.000       00       00         03-09-88 TRNSF T0       18-062-1001.000       00       00         03-09-88 TRNSF T0       18-062-1001.000       00       00         2. PARCS. = \$200,000 ONE VALLEY BANK NATL ASS.       15-01-22 28 727 SD 11 PT       PT         2. PARCS. = \$200,000.00       0000.048A       CDM USE CODE 499         PARCEL-ID 18-062-1001.000       2,650       44,840       47,490         03-11-88 TRNSF FROM 18-062-1001.000       ONE VALLEY BANK NATL ASS.       000       00         DONAHUE, PAUL J. & DONAK K.       UNION ROME SUB SEKER ASSESSMEN PROCTORVILLE, DHIO 45669       RES USE CODE 500         PARCEL-ID 18-062-1001.222       00       00       00         0000.74A       COM USE CODE 400       1,030       00         EARL, JAMES L.       15-01-22 28-727 SD 11 PT       0000.74A       00         0.00.00       00       00       00       00         0.00.01       1,030       0       1,030       0         0.03-11-88 TRNSF FROM 18-062-1002.000       In 030       1,030       1,030         0.3-11-88 TRN							
PROCTORVILLE, OHIO 45669       00 00 00         2 PARCS. = \$200,000,00       00 00         PARCEL-ID 18-062-1001,000       00 00         03-09-88 TRNSF T0       18-062-1001,000         03-09-88 TRNSF T0       18-062-1001,000         0000,48A       COM USE CODE 499         2 PARCS. = \$200,000,00       0000,48A         PARCEL-ID 18-062-1001,000       0000,48A         0000,48A       COM USE CODE 499         2,650       44,840         000,48A       COM USE CODE 499         03-11-88 TRNSF FROM 18-062-1001,000       ONE VALLEY BANK NATL ASS.         000,49A       UNION ROME SUB SEWER ASSESSMEN         PAG. BOX 516       NION ROME SUB SEWER ASSESSMEN         PARCEL-ID 18-062-1001,222       00         000       00         000,74A       COM USE CODE 500         PARCEL-ID 18-062-1001,222       00         000,74A       COM USE CODE 400         ASHLAND, KY       41101         PARCEL-ID 18-062-1002,000       1,030         03-11-88 TRNSF FROM 18-062-1002,000       0NE VALLEY BANK NATL ASSN         COR VALLEY BANK NATL ASSN.       15-01-22 28-727 SD 11 PT         0COR VALLEY BANK NATL ASSN.       15-01-22 28-727 SD 11 PT         0COR VALLEY BANK NATL ASSN.	KA DONAHOE, PAUL J & DONNA K)	PT					
PARCEL-ID 18-062-1001.000       ONE VALLEY BANK NATL ASS.         Column 18-062-1001.000       ONE VALLEY BANK NATL ASS.         Carl, JAMES L.       15-01-22 28 727 SD 11 PT         ASHLAND KY       41101         PARCEL-ID 18-062-1001.000       0000.48A         COM USE CODE 499         PARCEL-ID 18-062-1001.000         OB-11-88 TRNSF FROM 18-062-1001.000         ODNAHUE, PAUL J. & DONNA K.         UNION ROME SUB SEMER ASSESSMEN         PACCEL-ID 18-062-1001.222         00       00         00       00         00       00         000       00         000       00         000       00         000       00         000       00         000       00         000       00         000       00         000       00         000       00         000       00         000       00         000       00         000       1,030         000       1,030         03-11-88       TRNSF FROM 18-062-1002.000         000       00         03-11-88       TRNSF FROM 18-062-102 206-727 SD	PROCTORVILLE, OHIO 45669						
EARL, JAMES L.       JS-01-22 28 727 SD 11 PT         ASHLAND KY       4101         2 PARCS. = \$200,000.00       PT         0000.48A       COM USE CODE 499         2,650       44,840         2,650       44,840         47,490       2,650         03-11-88 TRNSF FROM 18-062-1001.000       DNE VALLEY BANK NATL ASS.         DONAHUE, PAUL J. & DONNA K.       UNION ROME SUB SEWER ASSESSMEN         PAC. BOX 516       RES USE CODE 500         PARCEL-10 13-062-1001.222       00         00       00         000.74A       COM USE CODE 400         ASHLAND, KY       HION         PACEL-10 13-062-1001.222       00         00       00         00       00         15-01-22 28-727 SD 11 PT         0000.74A       COM USE CODE 400         ASHLAND, KY       4101         PARCEL-10 18-062-1002.000       1,030         0.3-11-88 TRNSF FROM 18-062-1002.000       ON E VALLEY BANK NATL ASSN         CORE VALLEY BANK NATL ASSN.       15-01-22 28-727 SD 11 PT	PARCEL-ID 18-062-1001.000						
EARL, JAMES L. ASHLAND KY 41101 2 PARCS. = \$200,000.00 PARCEL- 10 18-062-1001.000 03-11-88 TRNSF FROM 18-062-1001.000 ONE VALLEY BANK NATL ASS. DONAHUE, PAUL J. & DONNA K. PA.O. BOX 516 PARCEL- 10 18-062-1001.222 00 00 00 EARL, JAMES L. P.C. BOX 516 PARCEL- 10 18-062-1002.228-727 SD 11 PT 0000.74A COM USE CODE 400 ASHLAND, KY 41101 PARCEL- 10 18-062-1002.000 UNE VALLEY BANK NATL ASSN ODE VALLEY BANK NATL ASSN. ONE VALLEY BANK NATL ASSN. DON VALLEY BANK NATL ASSN.							
PARCEL- ID 18-062-1001.000 2,650 44,840 47,490 03-11-88 TRNSF FROM 18-062-1001.000 ONE VALLEY BANK NATL ASS. DONAHUE, PAUL J. & DONNA K. P.O. BOX 516 PROCTORVILLE, OHIO 45669 PARCEL- ID 18-062-1001.222 00 00 00 EARL, JAMES L. P.C. BOX 516 PARCEL- ID 18-062-1002.000 00 1,030 00 1,030 03-11-88 TRNSF FROM 18-062-1002.000 ONE VALLEY BANK NATL ASSN ONE VALLEY BANK NATL ASSN. 15-01-22 28-727 SD 11 PT	EARL, JAMES L. ASHLAND KY 41101	15-01-22 28 727 SD 11 PT PT	499				
03-11-88 TRNSF FROM 18-062-100 OOD AHUE, PAUL J. & DONNA K. P.O. BOX 516 PROCTORVILLE, OHID 45669 PARCEL-ID 18-062-1001.222 OO 00 00 EARL, JAMES L. P.O. BOX 516 ASHLAND, KY 41101 PARCEL-ID 18-062-1002.000 0 1,030 00 1,030 O3-11-88 TRNSF FROM 18-062-100 OD ONE VALLEY BANK NATL ASSN OD ONE VALLEY BANK NATL ASSN I5-01-22 28-727 SD 11 PT OD OO 1,030 OD							
P.O. BOX 516 PROCTCRVILLE, OHIO 45669 PARCEL-ID 18-062-1001.222       Image: Code 500 00 00 00       RES USE CODE 500 00 00         EARL, JAMES L. P.C. BOX 516 ASHLAND, KY 41101 PARCEL-ID 18-062-1002.000       15-01-22 28-727 SD 11 PT 0000.74A COM USE CODE 400 1,030 00 1,030       Image: Code 400 00 00         03-11-88 TRNSF FROM 18-062-1002.000       DNE VALLEY BANK NATL ASSN       Image: Code 400 0000000000000000000000000000000000	03-11-88 TRNSF FROM 18-062-100	1.000 ONE VALLEY BANK NATL	ASS.				
P.O. BOX 516 PROCTORVILLE, OHIO 45669 PARCEL-ID 18-062-1001.222       T       RES USE CODE 500         00       00       00         EARL, JAMES L. P.O. BOX 516 ASHLAND, KY       15-01-22 28-727 SD 11 PT 0000.74A       OO         00       00       1,030         03-11-88 TRNSF FROM 18-062-100       2.000       ONE VALLEY BANK NATL ASSN.	DONAHUE, PAUL J. & DONNA K.	UNION ROME SUB SEWER ASSESSME	N	•••••••••••••••••••••••••••••••••••••••			
PARCEL-ID 18-062-1001.222       00       00       00         EARL, JAMES L.       15-01-22 28-727 SD 11 PT       0000.74A COM USE CODE 400         P.O. BOX 516       0000.74A COM USE CODE 400       1,030         ASHLAND, KY       41101         PARCEL-ID 18-062-1002.000       1,030         03-11-88 TRNSF FROM 18-062-1002.000       ONE VALLEY BANK NATL ASSN         ONE VALLEY BANK NATL ASSN.       15-01-22 28-727 SD 11 PT	P.O. BOX 516	T					
EARL, JAMES L. P.C. BOX 516 ASHLAND, KY 41101 PARCEL-ID 18-062-1002.000 03-11-88 TRNSF FROM 18-062-100 CONE VALLEY BANK NATL ASSN. 15-01-22 28-727 SD 11 PT 1,030 00 1,030 1,030 1,030 00 1,030 00 1,030 1,							
03-11-88 TRNSF FROM 18-062-100 2.000 DNE VALLEY BANK NATL ASSN DNE VALLEY BANK NATL ASSN. 15-01-22 28-727 SD 11 PT	EARL, JAMES L.	15-01-22 28-727 SD 11 PT					
03-11-88 TRNSF FROM 18-062-100 2.000 DNE VALLEY BANK NATL ASSN DNE VALLEY BANK NATL ASSN. 15-01-22 28-727 SD 11 PT	P.O. BOX 516 ASHLAND, KY 41101	0000.74A COM USE CODE	400				
CNE VALLEY BANK NATL ASSN. 15-01-22 28-727 SD 11 PT	PARCEL-ID 18-062-1002.000	1,030 00 1,0	030				*
DNE VALLEY BANK NATL ASSN. 15-01-22 28-727 SD 11 PT	03-11-88 TRNSF FROM 18-062-100	2.000 ONE VALLEY BANK NATL	ASSN		6.0.2		
P.O. BOX 516 0000.74A COM USE CODE 400	ONE VALLEY BANK NATL ASSN.		•••••	•••••	•••••	••••••	
	P.C. BOX 516	0000.74A COM USE CODE	400				
	TAX RATE	GENERAL TAX LI			OPERTY	TAX YEAR 1988	
TAX RATE GENERAL TAX LIST AND DUPLICA OF REAL AND PUBLIC UTILITY PROPERTY TAX YEAR 1988	A/R RED FACTOR 04.0546 OTH RED FACTOR 05.2538	TAX DISTRICT 18-ROME TWP-FAIRL	Y REAL ESTATE TAXES AND S AND S.D.	PECIAL ASSESSMENTS	01/20/89	PAGE NO 2649	
A/R RED FACTOR 04.0546 LAWRENCE COUNTY REAL ESTATE TAXES AND SPECIAL ASSESSMENTS INTEREST RATE	OWNER'S NAME	DESCRIPTION	TAXES CHARGED	DECEMBER PENALTY	JUNE PENALTY	TOTAL C.D.	МЕМО
A/R RED FACTOR     04.0546 OTH RED FACTOR     LAWRENCE TAX DISTRICT     COUNTY REAL ESTATE TAXES AND SPECIAL ASSESSMENTS 18-ROME TWP-FAIRLAND S.D.     INTEREST RATE 01/20/89     INTEREST RATE PAGE NO       OWNER'S NAME     DESCRIPTION     TAXES CHARGED     DECEMBER PENALTY     JUNE TAXES CHARGED     DECEMBER PENALTY     PENALTY     TOTAL DITE     C.D. DITE     MEMO	MAILING ADDRESS	LAND IMPROVEMENTS TOTAL VAL	UE	TAALS			
A/R RED FACTOR 04.0546 OTH RED FACTOR 05.2538 LAWRENCE TAX DISTRICT 18-ROME TWP-FAIRLAND S.D. DESCRIPTION DESCRIPTION DESCRIPTION DESCRIPTION DESCRIPTION	ASHLAND, KY 41101				5. C. P. C.		
A/R RED FACTOR 04.0546 OTH RED FACTOR 05.2538       LAWRENCE TAX DISTRICT       COUNTY REAL ESTATE TAXES AND SPECIAL ASSESSMENTS       INTEREST RATE PAGE NO       Z649         OWNER'S NAME MAILING ADDRESS       DESCRIPTION       TAXES CHARGED       DECEMBER TAXES       PENALTY       JUNE TAXES       PENALTY       TOTAL DELINQUENT       C.D. DATE       MEMO         ASHLAND, KY       41101       41101       C.D.       C.D.       MEMO	PARCEL-ID 18-062-1002.000	00 00	00				
A/R RED FACTOR 04.0546 OTH RED FACTOR 05.2538       LAWRENCE TAX DISTRICT       COUNTY REAL ESTATE TAXES AND SPECIAL ASSESSMENTS       INTEREST RATE PAGE NO       Z649         OWNER'S NAME MAILING ADDRESS       DESCRIPTION       TAXES CHARGED       DECEMBER TAXES       PENALTY       JUNE TAXES       PENALTY       TOTAL DELINQUENT       C.D.       MEMO         ASHLAND, KY       41101       41101       C.D.       C.D.       MEMO	03-11-88 TRNSF TO 18-062-100	02.000 EARL, JAMES L.					
A/R RED FACTOR 04.0546 OTH RED FACTOR 05.2538       LAWRENCE TAX DISTRICT       COUNTY REAL ESTATE TAXES AND SPECIAL ASSESSMENTS       INTEREST RATE PAGE NO       Z649         OWNER'S NAME MAILING ADDRESS       DESCRIPTION       TAXES CHARGED       DECEMBER TAXES       PENALTY       JUNE TAXES       PENALTY       TOTAL DELINQUENT       C.D. DATE       MEMO         ASHLAND, KY       41101       41101       C.D.       C.D.       MEMO	DONDHOE, PAUL J & DONNA K (AK)	A15-01-22 28-727 SD 11 PT		•••••••••••••••••••••••••••••••••••••••	•••••	••••••	
A/R RED FACTOR 04.0546 OTH RED FACTOR 05.2538 LAWRENCE TAX DISTRICT 18-ROME TWP-FAIRLAND S.D. INTEREST RATE 18-ROME TWP-FAIRLAND S.D. INTEREST RATE 18-ROME TWP-FAIRLAND S.D. INTEREST RATE 18-ROME TWP-FAIRLAND S.D. INTEREST RATE 01/20/89 PAGE NO 2649 PAGE NO 2649 OUNDER AMEMO ASHLAND, KY 41101 PARCEL-ID 18-062-1002.000 OO 00	DONAHOE, PAUL J & DONNA K)	0000.74A COM USE CODE	400				
A/R RED FACTOR 04.0546 OTH RED FACTOR 05.2538 LAWRENCE TAX DISTRICT 18-ROME TWP-FAIRLAND S.D. OWNER'S NAME MAILING ADDRESS LAND IMPROVEMENTS TOTAL VALUE ASHLAND, KY 41101 PARCEL-1D 18-062-1002.000 00 00 00 00 00 00 00 00 00 00 00 00	PROCTORVILLE, OHIO 45669	00 00	00				
A/R RED FACTOR 04.0546 OTH RED FACTOR 05.2538 TAX DISTRICT 18-ROME TWP-FAIRLAND S.D. OWNER'S NAME MAILING ADDRESS DESCRIPTION ASHLAND, KY 41101 PARCEL-ID 18-062-1002.000 00 00 00 00 00 00 00 00 00 00 00 00		02.000 DNE VALLEY BANK NATL	ASSN				
AIR RED FACTOR 04.0546 OTH RED FACTOR 05.2538 TAX DISTRICT 18-ROME TWP-FAIRLAND S.D. OWNER'S NAME MAILING ADDRESS OWNER'S NAME COUNTY REAL ESTATE TAXES AND SPECIAL ASSESSMENTS OWNER'S NAME COUNTY REAL ESTATE TAXES AND SPECIAL ASSESSMENTS O1/20/89 PENALTY TOTAL DECEMBER TAXES PENALTY TOTAL TOTAL DECEMBER TAXES PENALTY TOTAL DECEMBER TAXES PENALTY TOTAL DECEMBER TAXES PENALTY TOTAL TOTAL DECEMBER TAXES PENALTY TOTAL DECEMBER TAXES PENALTY TOTAL DECEMBER TAXES PENALTY TOTAL DECEMBER TAXES PENALTY TOTAL TOTAL DECEMBER TAXES PENALTY TOTAL TOTAL DECEMBER TAXES PENALTY TOTAL TOTAL TOTAL TOTAL TOTAL TOTAL TOTAL TOTAL TOTAL TOT							
A/R RED FACTOR 04.0546 OTH RED FACTOR 05.2538 TAX DISTRICT 18-ROME TWP-FAIRLAND S.D. OWNER'S NAME MAILING ADDRESS DESCRIPTION ASHLAND, KY 41101 PARCEL-ID 18-062-1002.000 00 00 00 00 00 00 00 00 00 00 00 00	BOSTER, RUSSELL L.	15-01-22 28-727 S.D. 12 PT.			State of the second		

RT. 2 BOX 143	0001.00A RES USE CODE	511		
	2,220 6,380 HOMESITE VALUE LISTED BELO 2,220 6,380	8,600		
ORBY, MERRILL A. LIFE EST. &				
ONES, VESTA L., REM.	0001.00A RES USE CUDE	599		
RT. 2 BOX 121 PROCTORVILLE, OHIO 45669 ARCEL-ID 18-062-1200.000			 	
ORBY. MERRILL A. LIFE EST. &	15-01-22 28-727 S.D. 13 LES	S		
ONES, VESTA L., REM. RT. 2 BOX 121 PROCTORVILLE, OHIO 45669	0002.50A RES USE CODE	510		
ARCEL-ID 18-062-1300.000	5,550 6,020 1 HOMESITE VALUE LISTED BELO 5,550 6,020 1	1W		
6960 COLUMBIA RD.	0000.20A RES USE CODE	501		
OLMSTEAD FALLS, 0H10 PARCEL-ID 18-062-1400.000	440 00	440		
	15-01-22 28-728 S.D. 8 0000.25A USE CODE	685		
PROCTORVILLE, OHIO PARCEL-ID 18-062-1500.000	490 15,260 1	5,750	 	
POLAN, LAKE JR. & POLAN, LAKE III	15-01-22 725,726,727 TRACT	В		
POLAN, LAKE III P.O. BOX 637	0000.45A AGR USE CODE	770		
HUNTINGTON, W. VA. 25711-000			 	
POLAN, LAKE JR. &	15-01-22 725,726,727 TRACT 0000.13A RES USE CODE	C 500		
POLAN, LAKE JR. & POLAN, LAKE JR. & POLAN, LAKE III 063 P.O. BOX 637 HUNTINGTON, W. VA. 25711-000	120 00	120		
HUNTINGTON, W. VA. 25711-000 PARCEL-ID 18-062-1800.000			 	

TAX RATE 37:10	
AVR RED FACTOR	04.0546
OTH RED FACTOR	05.2538

TAX DISTRICT

## COUNTY REAL ESTATE TAXES AND SPECIAL ASSESSMENTS

TAX YEAR 1988

OTH RED FACTOR 05.2538	TAX DISTRICT	18-ROME TWP-FAIRLA	AND S.D.	AAES AND S	PECIAL ASSE	SSMENTS		INT	TEREST RATE	1988	
OWNER'S NAME MAILING ADDRESS		DESCRIPTION IMPROVEMENTS TOTAL VALU	TAYER	CHARGED	DECEMBER	PENALTY	01/20/ JUNE TAXES	0789 PENALTY	PAGE NO 2		
					TAXES		TAXES	PENALT	TOTAL DELINQUENT	C.D. DATE	МЕМО
EIGHBORGALL, CHARLES R., III 714 13TH. ST.	I 15-01-22 725 0000.08A	RES USE CODE 5	500		Arrest			1000			
HUNTINGTON, W.V. 25707 PARCEL-ID 18-063-0100.000	120		120								
			20								
JNITED STATES OF AMERICA 502 8TH STREET	15-01-22 725	USE CODE	640					•••••	•••••		
HUNTINGTON, WVA. 25705 PARCEL-ID 18-063-0200.000	120		120								
BD. OF ED. OF FAIRLAND LOCAL PROCTORVILLE, OHIO	RTRIAN							••••••			
PARCEL-ID 18-063-0300.000		USE CODE 6									
	1,510	9,100 10,6	510								
UNITED STATES OF AMERICA	15-01-22 727	7 PT BET RDERIVER									
PARCEL-ID 18-063-0400.000	0001.76A	USE CODE 6							1		
	7,390		390						(		
BD. OF ED. OF FAIRLAND LOCAL	\$15-01-22 727	7 PT BET RDERIVER									
PROCTORVILLE, OHIO PARCEL-ID 18-063-0500.000	0004.174	USE CODE 6	585					1	(		
		9,100 15,6	580						1		
UNITED STATES OF AMERICA	15-01-22 728	8,729 PT. BET. RD.	••••		••••••	••••••					
PARCEL-ID 18-063-0600.000	&RIVER 0002.87A	USE CODE 6	CONTRACTOR OF						( the second		
		00 12,0									
	TRD. & RIVER	2									
ARCEL-ID 18-063-0700.000											
	110	00 1	110								
INITED STATES OF AMERICA		PT BET RD & RIVER				••••••					
WASHINGTON, DC PARCEL-ID 18-063-0800.000	LESS .16 BAL										
	1,130	00 1,1	1918-1919								
POLAN, LAKE & LAKE JR. TRS. P.C. BOX 637	15-1-22 PT. IVER 0.16ACS	728 PT. BET RD & R S	R								
HUNTINGTON, WVA 25711 ARCEL-ID 18-063-0800.001		RES USE CODE 5	500								
	220	00 2	220								
ULLER, ELLA MAXINE	-00-00 1 1	L.S. TAYLORS SUBDIN	v			••••••					
RT. 2 BOX 220 PROCTORVILLE, OHIO 45669-00	A00.0000	RES USE CODE 5									
FROUTONTALES.											
-											
			(	•							
TAX RATE		CENERAL TAX L	IST AND DUPLICA		AND PUBLIC	UTH ITY PF	OPERTY		TAX YEAR	1988	
A/R RED FACTOR 04.0546 OTH RED FACTOR 05.2538	LAWRENCE TAX DISTRICT		Y REAL ESTATE TA						PAGE NO 2	-	
OWNER'S NAME MAILING ADDRESS	LAND IN	DESCRIPTION	LUE TAXES C	CHARGED	DECEMBER TAXES	PENALTY	JUNE TAXES	PENALTY	TOTAL DELINQUENT	C.D. DATE	МЕМО
PARCEL-ID 18-063-0900.000	3,540	12,170 15,7	710								
AKCEL-10 10-005-09000000	HOMESITE VA	ALUE LISTED BELOW									
RT. 2 BOX 226		.RD. X 390'		D	HEF .						

1676 890 Elizabeth Taylor RT. 2 BOX 226 PROCTORVILLE, OHIO 45669 PARCEL-ID 18-063-1100.000 N25' DN CO.RD. X 390' 0000.00A RES USE CODE 500 6 890 00 6 6 

 SMITH, PHILIP A. & DIANNE W.
 -00-00 2 L.S. TAYLORS SUBDIV

 019
 S 75' ON CO.RD. X 390'

 C/O FIREMAN'S FUND MORT. CORP
 0000.00A

 RES USE CODE 510
 27555 FARMINGTON RCAD

 P. G. BOX 1800
 2,660
 10,080
 12,740

 FARMINGTON HILLS, M 48018
 HOMESITE VALUE LISTED BELOW

 PARCEL-ID 18-063-1200.000
 2,660
 10,080
 12,740

 6 6 6 6

PARCEL-ID 18-063-1200.000	2,660 10,080 12,740			
AYLOR, L. S. & ELIZABETH RT. 2 BOX 226	-00-00 3 L.S. TAYLORS SUBDIV 0000.00A RES USE CODE 510	Elizabeth Youlog -		
PROCTORVILLE, OHIO 45669 PARCEL-ID 18-063-1300.000	3,540 12,400 15,940 HOMESITE VALUE LISTED BELOW 3,540 12,400 15,940			
AYLOR, L. S. & ELIZABETH RT. 2 BOX 226	-00-00 4 L.S. TAYLORS SUBDIV 0000.00A RES USE CODE 500			
CONCTORVILLE, OHIO 45669	3,540 00 3,540	-Shine		
	-00-00 5 L.S. TAYLORS SUBDIV	••••••	•••••	
HAYES, HARRY RT. 2 BOX 227 PROCTORVILLE, OHIO	0000.00A RES USE CODE 510			
19-065-1500-000	3,540 10,490 14,030 HOMESITE VALUE LISTED BELOW			
	3,540 10,490 14,030			
BURGE, WILKIE	-00-00 6 L.S. TAYLORS SUBDIV 0000.00A RES USE CODE 510			
PROCTORVILLE, OHIO 45669 PARCEL-ID 18-063-1600.000	3,540 14,530 18,070 HOMESITE VALUE LISTED BELOW 3,540 14,530 18,070			
	-00-00 7 L.S. TAYLORS SUBDIV	•••••••••••••••••••••••••••••••••••••••		
	S1/2 0000.00A RES USE CODE 500			
PARCEL-ID 18-063-1700.000	1,410 00 1,410			
		••••••	•••••	
CLINE, JOHN W. & EDRA RT. 2 BOX 230	-00-00 7 L.S. TAYLORS SUBDIV N1/2 0000.00A RES USE CODE 500		and the second sec	
PROCTORVILLE, OHIO 45669-000 PARCEL-ID 18-063-1800.000	1,770 00 1,770			
CLINE, JCHN W. & EDRA RT. 2 BOX 230	-00-00 8 L.S. TAYLORS SUBDIV 0000.00A RES USE CODE 510			

OWNER'S NAME MAILING ADDRESS			TAXES CHARGED	DECEMBER	01/20/89	TAGE NO 2032	
	IMPRO	VEMENTS TOTAL VALUE		TAXES PENALT	TAXES PE	NALTY TOTAL C.D. DELINQUENT DATE	МЕМО
PROCTORVILLE, OHIO 45669-000 ARCEL-ID 18-064-0100.000	0 3,540 HOMESITE VALUE						A REAL PROPERTY.
ISE, RICHARD M. & ALICE	3,540	2.740 16.280					
	VPT S1/2	RES USE CODE 510					
ARCEL-ID 18-064-0200.000	1,770 1 HOMESITE VALUE	LISTED BELOW					
IBSON, ROXIE E.	-00-00 LOT 9		••••••	•••••••••••••••••••••••	•••••••••		
HUNTINGTON, W. VA.	L S TAYLOR S D	RES USE CODE 500					
ARCEL-ID 18-064-0300.000	3,540	00 3,540		21.13/19/19			
064	-00-00 LOT 9	L S TAYLORS S D		••••••	•••••••••••••••••••••••••••••••••••••••	•••••	
RT. 2 PROCTORVILLE, OHIO 45669-000 ARCEL-ID 18-064-0301.000	0000.00A 0 2,820	RES USE CODE 500 00 2,820					
				••••••		••••	
011 C/O MORTGAGE SERVICE CENTER	VPT. N1/2	RES USE CODE 500		N.S.V. THINK			
TAX DEPARTMENT P. C. BOX 8469 CANTON, OHIO 44711	1,770	00 1,770					
ARCEL-ID 18-064-0400.000 ISEMAN RCBERT N.		. TAYLORS SUBDI		••••••			
011 C/O MORTGAGE SERVICE CENTER TAX DEPARTMENT	V 0000.00A	RES USE CODE 510					
P. C. BCX 8469 CANTON, OHIO 44711	3,540 HOMESITE VALUE	LISTED BELOW					
ARCEL-ID 18-064-0500.000 IBSON, RCXIE E.		5,530 19,070 TAYLORS SUBDI					
613 W. 10TH AVE. HUNTINGTON, W. VA.	V	RES USE CODE 501					
ARCEL-ID 18-064-0600.000	3,220	00 3,220					
IRKLE, CALVIN J. & CLARA J.	-00-00 13 L.S	. TAYLORS SUBDI		••••••	•••••••••••	•••••	
RT. 2 BOX 218 PROCTORVILLE, OHIO 45669-000 ARCEL-ID 18-064-0700.000	0006.93A	RES USE CODE 511					
	4,110 HOMESITE VALUE 4,110	5,850 9,960 LISTED BELOW 5,850 9,960					
ARDWELL, LEO	-00-00 1 LOCK			••••••		•••••	
2235 8TH AVE. HUNTINGTON, WV 25701 ARCEL-ID 18-064-0800.000	LOT 1	RES USE CODE 500					
			•			-	
TAX RATE         0           A/R RED FACTOR         04.0546           OTH RED FACTOR         05.2538	LAWRENCE TAX DISTRICT 18-		ND DUPLICA OF REAL AL ESTATE TAXES AND S .D.			TAX YEAR 1988 INTEREST RATE PAGE NO 2653	
OWNER'S NAME MAILING ADDRESS		SCRIPTION	TAXES CHARGED	DECEMBER TAXES PENALT	TAXES PE	NALTY TOTAL C.D. DELINQUENT DATE	MEMO
	2,380	00 2,380					
ARDWELL, LEO		ND. 27 SUBDIV		•••••	•••••••••••	•••••	
2235 8TH AVE. HUNTINGTON, WV 25701	A00.0000	RES USE CODE 500					

	PARCEL-ID 18-064-0900.000	2,250	00	2,250
6	HARBOUR, EARL C/O HARBOUR EQUIPMENT CORP. P.G. BOX 773 PROCTORVILLE, OHIO 45669-0000	A00.0000	LOCK NO. 27 RES USE 00	
,	PARCEL-ID 18-064-1000.000			
6	HAYES JANE S. RT. 4 BOX 37		LOCK ND. 27 RES USE	
6	PROCTORVILLE, OHIO 45669			14 200

1 ..... .... ..... .....

6

6

RT. 4 BOX 37	0000.00A RES USE CODE 510				
PROCTORVILLE, OHIO 45669	3,180 11,210 14,390				
ARCEL-ID 18-064-1200.000	HOMESITE VALUE LISTED BELOW 3,180 11,210 14,390				
		•••••••••••••••••••••••••••••••••••••••			
AYES, JANE S. RT. 4 BOX 37	-00-00 5 LOCK NO. 27 SUBDIV 0000.00A RES USE CODE 500				
	3,260 00 3,260				
	-00-00 6 LOCK NO. 27 SUBDIV	•••••••••••••••••••••••••••••••••••••••			
IGG, GLENN & KATHRYN IRENE RT. 4 BOX 39 PROCTORVILLE, OHIO 45669	0000.00A RES USE CODE 510				
PARCEL-ID 18-064-1400.000	2,780 7,080 9,860 HOMESITE VALUE LISTED BELOW				
	2,780 7,080 9,860		•••••	••••••	
HIREMAN, PAUL R. & BONNIE & RU THERFORD, VIVIAN LUCILLE REM.	-00-00 7 LOCK ND. 27 SUBDIV 0000.00A RES USE CODE 500				
RT, 2 WILLOWVALE SQ. SOUTH PCINT, OHIO 45680 VIVIAN OWNS UND 1/2 INT.	2,750 00 2,750				
PARCEL-ID 18-064-1500.000			•••••		
RUTHERFORD, G. MICHAEL & VIVIA RT. 4 BOX 41	-00-00 8 LOCK ND. 27 SUBDIV 0000.00A RES USE CODE 510				
PROCTORVILLE, OHIO PARCEL-ID 18-064-1600.000	00 00 00				
10-05-88 TRNSF TO 18-064-160	0.000 BOWLING, DOLORES				
		••••••			
41 DIVISION STREET	0000.00A RES USE CODE 510				
PROCIORILLE, OHIO 45669 VOL 535 PG 415 PARCEL-ID 18-064-1600.000	3,180 18,020 21,200				
10-05-88 TRNSF FROM 18-064-160	0.000 RUTHERFORD, G. MICHAEL &				
	-00-00 9 LOCK NO. 27 SUBDIV				
LEMASTER, CLARENCE E. & ELIZAB RT. 4 BOX 43 DIVISION S PROCTORVILLE, OHIO	-00-00 9 LOCK NO. 27 SOBULY 0000.00A RES USE CODE 510				
PROCIDEVILLEY SHE					
NEW MARKED AND AND AND AND AND AND AND AND AND AN				~	

....

MAILING ADDRESS	LAND	IMPROVEMENTS	TOTAL VALUE	TAXES CHARGED	DECEMBER TAXES	PENALTY	JUNE	PENALTY	TOTAL	C.D. MEMO
PARCEL-ID 18-064-1700.000		12,770 ALUE LISTED 12,770	15,950 BELOW 15,950				TARLES		DELINQUENT	DATE MEMO
EMASTER, CLARENCE E. & ELIZAB										
PROCTORVILLE, OHIO	A00.0000	RES USE	CODE 500							••••
ARCEL-ID 18-064-1800.000	3,660	00	3,660							
EIDER, DEMETRISE B. C/O ROBERT YOST, JR.	-00-00 11 0000.00A	LOCK NO. 2 RES USE	7 SUBDIV CODE 510	•••••	•••••	••••••			••••••	•••••
222 NEDRA DRIVE BARBOURSVILLE, W.VA 25504 ARCEL-ID 18-065-0100.000	2,900 HOMESITE	5,950 ALUE LISTED	8,850 BELOW							
	2,900	5,950	8,850			_				
OST, ROBERT E. & BETTY B. 222 NEDRA DR.	-00-00 12	LOCK ND. 2 RES USE	7 SUBDIV	0	WP.		••••••			
BARBOURSVILLE, W. V 25504 ARCEL-ID 18-065-0200.000	2,900		8,750	Robert E. Yost	JR					
AYSLIP, RAYMOND P. & HELEN S.	-00-00 13	LOCK NO. 2		•••••						
RT. 4 BOX 46 PROCTORVILLE, OHIO 45669-000 ARCEL-ID 18-065-0300.000	A00.0000	RES USE	CODE 500							
ARCEL-10 18-065-0300.000	2,900	00	2,900							
AYSLIP, RAYMOND P. & HELEN S.	-00-00 14	LOCK ND. 2		•••••						
RI. 4 BOX 46 PROCTORVILLE, OHIO ARCEL-ID 18-065-0400.000	0000.00A	RES USE	CODE 510							
ARCEL-10 18-089-0400.000		18,890 ALUE LISTED 18,890	21,710 BELOW 21,710						0	
EIGHBORGALL, CHARLES R. III	-00-00 15	LOCK NO. 2	7 SUBDIV	•••••	•••••	••••••	•••••	• • • • • • • •	•••••	
714 13TH. AVE. HUNTINGTON, W.V. 25707	0000.00A	RES USE	CODE 500				1			
ARCEL-ID 18-065-0500.000	2,900	00	2,900			100				
EIGHBORGALL, CHARLES R. III 714 13 TH. ST.		RES USE								
HUNTINGTON, W.V. 25707 ARCEL-ID 18-065-0600.000	2,940	00	2,940							
EIGHBORGALL, CHARLES R., III				•••••						
714 13TH. ST.	0000.00A		CODE 500				1			
HUNTINGTON, W.VA. 25707 ARCEL-ID 18-065-0700.000	2,940	00	2,940							
EIGHBORGALL, CHARLES R., III 714 13TH. AVE.	-00-00 18 N18.62	LOCK NO. 2	7 SUBDIV	•••••		••••••			••••••	
HUNTINGTON, W.V. 25707 ARCEL-ID 18-065-0800.000	0000.00A		CODE 500		1					
	690	00	690							
EIGHBORGALL, CHARLES R., III				•••••	•••••		••••••		•••••	

C

C

.

-

.

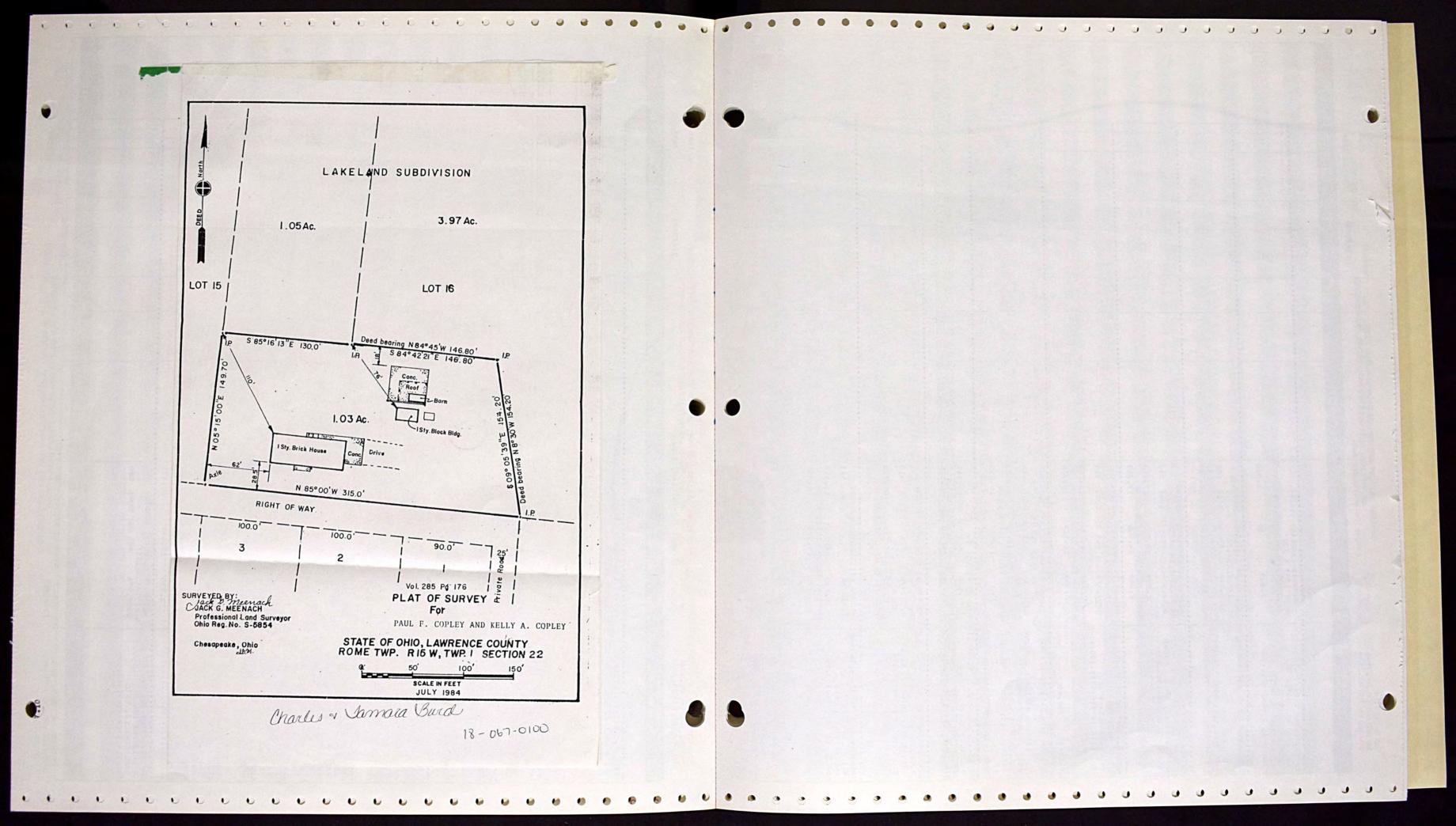
LAWRENCE TAX DISTRICT 18-ROME TWP-FAIRLAND S.D. TAX YEAR 1988 INTEREST RATE PAGE NO 2655 TAX RATE 0 A/R RED FACTOR 04.0546 OTH RED FACTOR 05.2538 01/20/89

OWNER'S NAME MAILING ADDRESS	LAND	DESCRIPTION MPROVEMENTS 1	TOTAL VALUE	TAXES CHARGED	DECEMBER TAXES	PENALTY	JUNE TAXES	PENALTY	TOTAL DELINQUENT	C.D. DATE	MEMO
				Service and							18118
714 13TH. AVE.	\$62.84				THE PARTY						
HUNTINGTON, W. VA. 25707	0000.00A	RES USE C	ODE 500							11	
ARCEL-ID 18-065-0900.000	2,300	00	2,300								
	2,500		21305								
URNS, GEORGE M. & BURNS, JUDI	-00-00 19	RES USE C	SUBDIV								
H STEFKOVICH 3325 NORWOOD ROAD	0000.00A		ALC: NOT STREET								
HUNTINGTON, W. VA. 25705	3,500	00	3,500			10- 000				11	
ARCEL-ID 18-065-1000.000											
LINE, JCHN W., JR. & BRENDA R	-00-00 20	LOCK NO. 27	SUBDIV							1	
LINE, JUHN W., JR. & BRENDA	0000.00A	RES USE C	ODE 500								
RT. 4 DIVISION ST											
PROCTORVILLE, OHIO 45669	3,140	00	3,140					1		11	
\$20,000 SALE ON 6/23/86 ARCEL-ID 18-065-1100.000								1 Section 1	No. of the lot	11	
							•••••				
COUFFIN. L. MICHAEL AND CAROL	-00-00 21	LOCK NO. 27	SUBDIV							11	
A A A A A A A A A A A A A A A A A A A		RES USE C									
121 1/2 27 TH STREET HUNTINGTON, WV 25701	3,140	00	3,140							11	
ARCEL-ID 18-065-1200.000											
		LOCK NO. 27	SUBDIV								
HOMPSON, MARLIN D. & BARBARA	-00-00 22	RES USE C	ODE 510		-						
RT. 4 BOX 47											
PROCTORVILLE, OHIO 45669	3,180	12,250	15,430							11	
ARCEL-ID 18-065-1300.000	HOMESITE VI 3,180	ALUE LISTED B	15,430							11	
3-29-88 TRNSF FROM 18-065-130	0.000 THO	APSON, MARLIN	D. & ELO								
5-27 00 11101 11111											
HOMPSON, MARLIN D. & ELOISE	-00-00 22	LOCK NO. 27	SUBDIV								
BOX 758	0000.00A	RES USE C	ODE 510					-	_	11	
GALLIPOLIS, OHIO 45631	and a second state of the		00								
PARCEL-ID 18-065-1300.000	00										
03-29-88 TRNSF TO 18-065-130	0.000 THO	APSON, MARLIN	D. & BAR								
and the second size of a second se											
·····	-00-00 23	LUCK NU. ZI	200014								
PAUL, BCSHER H. & FREDA N. 2814 WASHINGTON BLVD.	0000.00A	RES USE C	ODE 500					-			
HUNTINGTON, W. VA.			and the second						GALLAN EV.		
PARCEL-ID 18-065-1400.000	3,180	00	5,100								
					• • • • • • • • • • • • •	••••••					
MAYNARD, JCHN L. & BONITA G.	-00-00 24	LOCK NO. 27	SUBDIV						1. S. 1. D. 2. S. 1.		
RT. 4, BOX 394	A00.0000	RES USE C	UDE 500						20 0 1 2		
CHESAPEAKE, CHIC 45619	00	00	00						and the state of the		
PARCEL-ID 18-065-1500.000									212 5 5 2 1		
07-20-88 TRNSF TO 18-065-150	0.000 WAT	IS. LUCIAN &	ROBERTA								
						••••••				11	
WATTS, LUCIAN & ROBERTA	-00-00 24	LOCK NO. 27	SUBDIV							11	
P. C. BOX 48	0000.00A	RES USE C	ODE 500								
LAVALETTE, WV 25535	2 180	00	3,180								
PARCEL-ID 18-065-1500.000	3,180		COLUMN TWO IS NOT								
07-20-88 TRNSF FROM 18-065-150	0.000 MAY	NARD, JOHN L.	& BCNITA								
07-20-88 18831 18851 18										1	
			Contraction of the								
										11	

MAILING ADDRESS	LAND	IMPROVEMENTS TOTAL V	VALUE	TAXES CHARGED	DECEMBER	PENALTY	JUNE	PENALTY	TOTAL	C.D.	
09-19-88 53.86							TAXES		DELINQUENT	DATE	МЕМО
HOMAS, LILLIAN R.	-00-00 25	5 LOCK NO. 27 SUBD									
2920 WINTERS RD. HUNTINGTON, W. VA.	0000.00A	RES USE CODE	500								
	3,660	00 3	3,660								And the second second
OME VOLUNTEER FIRE DEPARTMENT	-00-00 20	LOCK NO. 27 SUB									
PROC., CHIO	0000.00A	USE CODE	630								
	1,820	40,460 42	2,280								
ARBOUR, EARL	-00-00 27	LOCK NO. 27 SUBD									
P.O. BOX 773	A00.0000	IND USE CODE									
PROCTORVILLE, OHIO 45669-0000 PARCEL-ID 18-065-1800.000	1,910	16,280 18	8,190								
ARBOUR, EARL	-00-00 28	LOCK NO. 27 SUBD									2151
/O HARBOUR EQUIPMENT CORP. P.O. BOX 773	0000.00A	IND USE CODE	300								
PROCTORVILLE, OHIO 45669-0000 ARCEL-ID 18-066-0100.000	410	00	410								
	-00-00 1	LAKELAND SUBDIV.									
P.O. BOX 3049 HUNTINGTON, W.VA. 25702	E 25' ON BI	BEULAH X 484'									
PARCEL-ID 18-066-0300.000	850	RES USE CODE						A			
	0.50	00	850								
PT. 4 BOX 257	DT 2221 V (	LAKELAND SUBDIV.	7	Rt & Box 2517-A		•••••			•••••		
PROCTORVILLE, OHIO 45669	PT 233" X 9	RES USE CODE		Prochawille, OU							
PARCEL-ID 18-066-0400.000	2,980			Dariel D + Che	hi g. d	antile ?	tro		1000000		
				fierer a	( a	100					
	SW 90' ON F	RD. X 250'									
RT. 4 BOX 166 PROCTORVILLE, OHIO 45669	0000.52A	RES USE CODE						Ass			
\$65,000 SALE ON 3/26/86	2,980 HOMESITE VA	14,900 17 ALUE LISTED BELOW		1			1				
	2,980		7,880								
HEELER, GORDON & LINDA RT. 4 BOX 257	-00-00 2 N 233' X 10	LAKELAND SUBDIV.									
PROCTORVILLE, OHIO 45669 PARCEL-ID 18-066-0600.000	0000.53A		501	/			(THE REAL OF		-		
	3,300	00 3	3,300								
ATFIELD, BLANCHE & E. O.		LAKELAND SUBDIV.		,							
RT. 4 BOX 142	S 250' X 10	100.	Statistics of the				1				
PROCTORVILLE, OHIO PARCEL-ID 18-066-0700.000		RES USE CODE						A			
	HOMESITE VA	14,000 15 ALUE LISTED BELOW	W								
	1,490	14,000 15	,490					4		111	
								and the second			
				1			ALL CALLED				
					('					11	
				-						1	
									1.1.1.1		•
TAX RATE				AND DUPLICA OF REAL AND				IN	TAX YEAR		
A/R RED FACTOR 04.0546 OTH RED FACTOR 05.2538 TA	LAWRENCE AX DISTRICT	18-ROME TWP-FAIR		S.D.	ECIAL ASSES	SMENTS	S 01/20/		PAGE NO		
OWNER'S NAME		DESCRIPTION		TAXES CHARGED	DECEMBER TAXES	PENALTY	JUNE	PENALTY	TOTAL DELINQUENT	C.D. DATE	МЕМО
MAILING ADDRESS	LAND	IMPROVEMENTS TOTAL V	ALUE		TANES		- Internet		DECINE		
WHEELER, GORDON & LINDA RT. 4 BOX 257	N 232' X 1		1000								
PROCTORVILLE, OHIO 45669	0000.53A	RES USE CODE	110.1	The second s							
ANOLE TO LEAD	3,300	00 3	3,300								
RICE, JANET LEE		LAKELAND SUBDIV.						••••••			
	S 250' X 1										
	0000000	neo								111	1
PARCEL-ID 18-066-0900.000	3.340	16.460 19	- 800		Contraction of the second seco				Constant of the second	1 i i	
	HOMESITE V	16,460 19 VALUE LISTED BELOW 16,460 19	W								

RT 1 BOX 609	S 250' X 100'		ASS (2010) 23 (2010) 23 (2010)	1.1.5.1.5.2 2.5.2 2.2	
WYTHEVILLE, VIRGINI 24382 ARCEL-ID 18-066-1000.000	0000.57A RES USE CODE 510			State State	
08-26-88 TRNSF TO 18-066-100	00 00 00 00 0.000 HEAD, DANIEL A. & DOTTIE				
HEAD, DANIEL A. & DOTTIE RT. 4 BOX 140	-00-00 4 LAKELAND SUBDIV. S 250' X 100' 0000.57A RES USE CODE 510				
PROCTORVILLE, OHIO 45669 PARCEL-ID 18-066-1000.000	3,340 12,100 15,440				
08-26-88 TRNSF FROM 18-066-100					
LUCELER, GORDON MCCRAY & LINDA	-00-00 4 LAKELAND SUBDIV.	•••••••••••••••••••••••••••••••••••••••			
RT. 4 BOX 257 PROCTORVILLE, OHIO 45669-000	N 202' X 100' 0000.53A RES USE CODE 510				
PARCEL-ID 18-066-1100.000	2,330 14,830 17,160 HOMESITE VALUE LISTED BELOW 2,330 14,830 17,160				
	-00-00 5 LAKELAND SUBDIV.	••••••			
RT. 4 BOX 135 PROCTORVILLE, OHIO 45669-000	S 100° ON BEULAH X 250 0000.00A RES USE CODE 510				
PARCEL-ID 18-066-1200.000	3,340 15,890 19,230 HOMESITE VALUE LISTED BELOW 3,340 15,890 19,230				
GALLOWAY JOE A.	-00-00 5 LAKELAND SUBDIV.				
RT. 4 BCX 256 PROCTORVILLE, OHIO	CEN. PT 100' X 201.4' 0000.00A RES USE CODE 510				
PARCEL-ID 18-066-1300.000	2,330 20,640 22,970 HOMESITE VALUE LISTED BELOW 2,330 20,640 22,970				
	-00-00 5 LAKELAND SUBDIV.				
RAMSEY, KATHERINE W. RT. 1, BOX 184 PROCTORVILLE, OHIO	N PT 30 * X 100 * RES USE CODE 500				
PARCEL-ID 18-066-1400.000	400 00 400				
					-

OWNER'S NAME MAILING ADDRESS	DESCRIPTION LAND IMPROVEMENTS TOTAL VALUE	TAXES CHARGED	DECEMBER TAXES PE	NALTY JUNE	20/89 PENALTY	PAGE NO	C.D.	мемо
						DELINQUENT	DATE	MEMO
AYES, ELMER LEE, JR. /O ELMER LEE HAYES JR.	-00-00 15 LAKELAND SUBDIV. NE PT 100' X 250'	•••••••	••••••••••	•••••				
1206 25TH ST. HUNTINGTON, W. VA.	0000.57A RES USE CODE 500			100				
ARCEL-ID 18-066-1500.000	2,380 00 2,380							
ALLOWAY, JOE A. AND SANDRA KA	SE 100' X 251.72'			•••••	•••••	••••••	••••	•
PROCTCRVILLE,OHIO 45669 ARCEL-ID 18-066-1600.000	0000.57A RES USE CODE 500 2,380 00 2,380	and the second	2000					
AYES, JEAN R.	-00-00 15 LAKELAND SUBDIV.							
RT. 4 BOX 233 PROCTORVILLE, OHIO 45669	NW PT 100' ON GARDNER 0000.58A RES USE CODE 510							
ARCEL-ID 18-066-1700.000	2,380 14,900 17,280 HOMESITE VALUE LISTED BELOW					-		
	2,380 14,900 17,280							
ERDUE, RAYMOND L. & JANE RT. 4 BOX 260 PROCTORVILLE, OHIO	-00-00 15 LAKELAND SUBDIV. SW PT 100' X 253.75' 0000.58A RES USE CODE 510	AFF	-					
ARCEL-ID 18-066-1800.000	2,550 16,170 18,720	Tone Perdia		-				
9-19-88 290.41	HOMESITE VALUE LISTED BELOW 2,550 16,170 18,720							
OPLEY, PAUL F. & KELLEY A.	-00-00 PT LOT 16 LESS 1.05 A CPT LOT 16 LESS 1.05 AC	P.O. Box 603		1 58		•••••	••••	·· · · · · · · · · · · · · · · · · · ·
C/O CITYFED MORTGAGE COMPANY ATTM TAX DEPARIMENT	0(01.03A) RES USE CODE 510	Chesapeake, Chio	NO	dy Bland	in surve	y between	Kale	acnage Cone Liz Survey
30 WARDER STREET SPRINGFIELD, OHIO 45501 Y	2,090 13,930 16,020 HOMESITE VALUE LISTED BELOW 2,070 13,930 16,000	IFILIARA . DURD	- V	dy Bland	1.03 + 1.00	of latt v	pier	Charler X. Platt
ARCEL-ID 18-067-0100.000					1.03 + 1.00	4		attacked may
USSER, WILLIAM D. & MARGARET RT. 4, BOX 229 PROCTORVILLE, OHIO 45669	-00-00 PT LOT 16 0001.05A RES USE CODE 511	1		-		0		
ARCEL-ID 18-067-0101.000	2,140 24,360 26,500							
URD TAMARA L. P.C. BOX 603	-00-00 16 LAKELAND SUBDIV. PT.			•••••	•••••	•••••	•••••	) acurose Care
CHESAPEAKE, OHIO 45619 ARCEL-ID 18-067-0200.000	000 <del>3.97</del> # RES USE CODE 510 4.01 9,580 57,150 66,730							(4-20-9)
	HOMESITE VALUE LISTED BELOW 2,410 57,150 59,560							PS 5854
ARUSHI, JACK T. SR. & ELDISE RT. 4 BOX 224	-00-00 17 LAKELAND SUBDIV. 0002.26A RES USE CODE 511		••••••	•••••	••••	•••••	•••••	••
PROCTORVILLE, OHIO ARCEL-ID 18-067-0300.000	1,960 14,390 16,350							
	HOMESITE VALUE LISTED BELOW 870 14,390 15,260					N St. 1		
				-	-	-		
		No. of Contraction of						
TAX RATE	GENERAL TAX LIST	AND DUPLICA OF REAL A	AND PUBLIC UTI		Y	TAX YEAR	1988	
A/R RED FACTOR 04.0546 OTH RED FACTOR 05.2538 OWNER'S NAME	GENERAL TAX LIST LAWRENCE COUNTY RE TAX DISTRICT 18-ROME TWP-FAIRLAND DESCRIPTION	EAL ESTATE TAXES AND SP S.D.	DECIAL ASSESS	MENTS 01.	/20/89	EREST RATE PAGE NO	2659	
A/R RED FACTOR 04.0546	LAWRENCE TAX DISTRICT 18-ROME TWP-FAIRLAND	EAL ESTATE TAXES AND SP	PECIAL ASSESSI	MENTS 01.	/20/89	PAGE NO		МЕМО
A/R RED FACTOR 04.0546 OTH RED FACTOR 05.2538 OWNER'S NAME MAILING ADDRESS	LAWR ENCE TAX DISTRICT 18-RDME TWP-FAIRLAND DESCRIPTION LAND IMPROVEMENTS TOTAL VALUE -00-00 LAKELAND SD	EAL ESTATE TAXES AND SF S.D. TAXES CHARGED	DECIAL ASSESS	MENTS 01.	/20/89	EREST RATE PAGE NO	2659	МЕМО
A/R RED FACTOR 04.0546 OTH RED FACTOR 05.2538 OWNER'S NAME MAILING ADDRESS	LAWRENCE COUNTY RE TAX DISTRICT 18-ROME TWP-FAIRLAND DESCRIPTION LAND IMPROVEMENTS TOTAL VALUE -00-00 LAKELAND SD LOT 18 LESS N PT 0001.17A RES USE CODE 501	EAL ESTATE TAXES AND SF S.D. TAXES CHARGED	DECIAL ASSESS	MENTS 01.	/20/89	EREST RATE PAGE NO	2659	мемо
A/R RED FACTOR 04.0546 OTH RED FACTOR 05.2538 OWNER'S NAME MAILING ADDRESS CAPPER, EDDIE & SUSAN G. RT 4 BOX 221 A PROCTORVILLE, OHIO 45669-000	LAWR ENCE COUNTY RE TAX DISTRICT 18-ROME TWP-FAIRLAND DESCRIPTION LAND IMPROVEMENTS TOTAL VALUE -00-00 LAKELAND SD LOT 18 LESS N PT	EAL ESTATE TAXES AND SF S.D. TAXES CHARGED	DECIAL ASSESS	MENTS 01.	/20/89	EREST RATE PAGE NO	2659	мемо
A/R RED FACTOR 04.0546 OTH RED FACTOR 05.2538 OWNER'S NAME MAILING ADDRESS CAPPER, EDDIE & SUSAN G. RT 4 BOX 221 A PROCTORVILLE, CHIO 45669-000 PARCEL-ID 18-067-0400.000 MINOR, CHARLES A. & LINDA M. RT. 2 BOX 193	LAWR ENCE COUNTY RE TAX DISTRICT 18-ROME TWP-FAIRLAND DESCRIPTION LAND IMPROVEMENTS TOTAL VALUE -00-00 LAKELAND SD LOT 18 LESS N PT 0001.17A RES USE CODE 501 2,380 00 2,380 -00-00 LAKELAND SD. PT LOT 18 N PT PARC I	EAL ESTATE TAXES AND SF S.D. TAXES CHARGED	DECIAL ASSESS	MENTS 01.	/20/89	EREST RATE PAGE NO	2659	MEMO
A/R RED FACTOR 04.0546 OTH RED FACTOR 05.2538 OWNER'S NAME MAILING ADDRESS CAPPER, EDDIE & SUSAN G. RT 4 BOX 221 A PROCTORVILLE, OHIO 45669-000 PARCEL-ID 18-067-0400.000 MINOR, CHARLES A. & LINDA M. RT. 2 BOX 193 PROCTORVILLE, OHIO	LAWRENCE COUNTY RE TAX DISTRICT 18-ROME TWP-FAIRLAND DESCRIPTION LAND IMPROVEMENTS TOTAL VALUE -00-00 LAKELAND SD LOT 18 LESS N PT 0001.17A RES USE CODE 501 2,380 00 2,380 -00-00 LAKELAND SD.	EAL ESTATE TAXES AND SF S.D. TAXES CHARGED	DECIAL ASSESS	MENTS 01.	/20/89	EREST RATE PAGE NO	2659	
A/R RED FACTOR 04.0546 OTH RED FACTOR 05.2538 OWNER'S NAME MAILING ADDRESS CAPPER, EDDIE & SUSAN G. RT 4 BOX 221 A PROCTORVILLE, CHIO 45669-000 PARCEL-ID 18-067-0400.000 MINOR, CHARLES A. & LINDA M. RT. 2 BOX 193 PROCTORVILLE, OHIO PARCEL-ID 18-067-0401.000	LAWR ENCE TAX DISTRICT 18-ROME TWP-FAIRLAND DESCRIPTION LAND IMPROVEMENTS TOTAL VALUE -00-00 LAKELAND SD LOT 18 LESS N PT 0001.17A RES USE CODE 501 2,380 00 2,380 -00-00 LAKELAND SD. PT LOT 18 N PT PARC I 0001.08A RES USE CODE 501 2,170 00 2,170	EAL ESTATE TAXES AND SF S.D. TAXES CHARGED	DECIAL ASSESS	MENTS 01.	/20/89	EREST RATE PAGE NO	2659	
A/R RED FACTOR 04.0546 OTH RED FACTOR 05.2538 OWNER'S NAME MAILING ADDRESS CAPPER, EDDIE & SUSAN G. RT 4 BOX 221 A PROCTORVILLE, OHIO 45669-000 PARCEL-ID 18-067-0400.000 MINOR, CHARLES A. & LINDA M. RT. 2 BOX 193 PROCTORVILLE, OHIO PARCEL-ID 18-067-0401.000 KIDD, A. DAVID & REGINIA RT. 1 BOX E4-A CROWN CITY, OHIO 45623	LAWRENCE COUNTY RE TAX DISTRICT 18-ROME TWP-FAIRLAND DESCRIPTION LAND IMPROVEMENTS TOTAL VALUE -00-00 LAKELAND SD LOT 18 LESS N PT 0001.17A RES USE CODE 501 2,380 00 2,380 -00-00 LAKELAND SD. PT LOT 18 N PT PARC I 0001.08A RES USE CODE 501 2,170 00 2,170	EAL ESTATE TAXES AND SF S.D. TAXES CHARGED	DECIAL ASSESS	MENTS 01.	/20/89	EREST RATE PAGE NO	2659	
A/R RED FACTOR 04.0546 OTH RED FACTOR 05.2538 OWNER'S NAME MAILING ADDRESS CAPPER, EDDIE & SUSAN G. RT 4 BOX 221 A PROCTORVILLE, OHIO 45669-000 PARCEL-ID 18-067-0400.000 MINOR, CHARLES A. & LINDA M. RT. 2 BOX 193 PROCTORVILLE, OHIO PARCEL-ID 18-067-0401.000 KIDD, A. DAVID & REGINIA RT. 1 BOX 84-A CROWN CITY, OHIO 45623 BY CK PLATT ACREAGE CORR, PARCEL-ID 18-067-0500.000	LAWR ENCE TAX DISTRICT         COUNTY RE 18-ROME TWP-FAIRLAND           DESCRIPTION           LAND         IMPROVEMENTS         TOTAL VALUE           -00-00 LAKELAND SD         TOTAL VALUE         0001.174         RES USE CODE 501           2,380         00         2,380         02,380           -00-00 LAKELAND SD. PT LOT 18 N PT         PARC I           0001.08A         RES USE CODE 501           2,170         00         2,170           LAKELAND SD LOT 19 LESS N PT 1         .17ACS           RES USE CODE 501         1,570	EAL ESTATE TAXES AND SF S.D. TAXES CHARGED	DECIAL ASSESS	MENTS 01.	/20/89	EREST RATE PAGE NO	2659	
A/R RED FACTOR 04.0546 OTH RED FACTOR 05.2538 OWNER'S NAME MAILING ADDRESS CAPPER, EDDIE & SUSAN G. RT 4 BOX 221 A PROCTORVILLE, OHIO 45669-000 PARCEL-ID 18-067-0400.000 MINOR, CHARLES A. & LINDA M. RT. 2 BOX 193 PROCTORVILLE, OHIO PARCEL-ID 18-067-0401.000 KIDD, A. DAVID & REGINIA RT. 1 BOX 84-A CROWN CITY, OHIO 45623 BY CK PLATT ACREAGE CORR, PARCEL-ID 18-067-0500.000 04-18-88 TRNSF FROM 18-067-050	LAWRENCE COUNTY RE TAX DISTRICT 18-ROME TWP-FAIRLAND DESCRIPTION LAND IMPROVEMENTS TOTAL VALUE -00-00 LAKELAND SD LOT 18 LESS N PT 0001.17A RES USE CODE 501 2,380 00 2,380 -00-00 LAKELAND SD. PT LOT 18 N PT PARC I 0001.08A RES USE CODE 501 2,170 00 2,170 LAKELAND SD LOT 19 LESS N PT 1 .17ACS RES USE CODE 501 1,570 00 1,570 00.000 HAMRICK, MAXINE ET AL	EAL ESTATE TAXES AND SF S.D. TAXES CHARGED	DECIAL ASSESS	MENTS 01.	/20/89	EREST RATE PAGE NO	2659	
A/R RED FACTOR 04.0546 OTH RED FACTOR 05.2538 OWNER'S NAME MAILING ADDRESS CAPPER, EDDIE & SUSAN G. RT 4 BOX 221 A PROCTORVILLE, OHIO 45669-000 PARCEL-ID 18-067-0400.000 MINOR, CHARLES A. & LINDA M. RT. 2 BOX 193 PROCTORVILLE, OHIO PARCEL-ID 18-067-0401.000 KIDD, A. DAVID & REGINIA RT. 1 BOX 84-A CROWN CITY, OHIO 45623 BY CK PLATT ACREAGE CORR, PARCEL-ID 18-067-0500.000 04-18-88 TRNSF FROM 18-067-050	LAWRENCE COUNTY RE TAX DISTRICT 18-ROME TWP-FAIRLAND DESCRIPTION LAND IMPROVEMENTS TOTAL VALUE -00-00 LAKELAND SD LOT 18 LESS N PT 0001.17A RES USE CODE 501 2,380 00 2,380 -00-00 LAKELAND SD. PT LOT 18 N PT PARC I 0001.08A RES USE CODE 501 2,170 00 2,170 LAKELAND SD LOT 19 LESS N PT 1 .17ACS RES USE CODE 501 1,570 00 1,570 00.000 HAMRICK, MAXINE ET AL	EAL ESTATE TAXES AND SF S.D. TAXES CHARGED	DECIAL ASSESS	MENTS 01.	/20/89	EREST RATE PAGE NO	2659	
A/R RED FACTOR 04.0546 OTH RED FACTOR 05.2538 OWNER'S NAME MAILING ADDRESS CAPPER, EDDIE & SUSAN G. RT 4 BOX 221 A PROCTORVILLE, OHIO 45669-000 PARCEL-ID 18-067-0400.000 MINOR, CHARLES A. & LINDA M. RT. 2 BOX 193 PROCTORVILLE, OHIO PARCEL-ID 18-067-0401.000 KIDD, A. DAVID & REGINIA RT. 1 BOX 84-A CROWN CITY, OHIO 45623 BY CK PLATT ACREAGE CORR, PARCEL-ID 18-067-0500.000 04-18-88 TRNSF FROM 18-067-050 HAMRICK, MAXINE ET AL RT. 4 BOX 209 PROCTORVILLE, OH. 45669-000 PARCEL-ID 18-067-0500.000	LAWRENCE COUNTY RE TAX DISTRICT 18-ROME TWP-FAIRLAND DESCRIPTION LAND IMPROVEMENTS TOTAL VALUE -00-00 LAKELAND SD LOT 18 LESS N PT 0001.17A RES USE CODE 501 2,380 00 2,380 -00-00 LAKELAND SD. PT LOT 18 N PT PARC I 0001.08A RES USE CODE 501 2,170 00 2,170 LAKELAND SD LOT 19 LESS N PT 1 .17ACS RES USE CODE 501 1,570 00 1,570 00.000 HAMRICK, MAXINE ET AL -00-00 LAKELAND SD LOT 19 LESS N PT. 0 001.16A RES USE CODE 501 00 00 00	EAL ESTATE TAXES AND SF S.D. TAXES CHARGED	DECIAL ASSESS	MENTS 01.	/20/89	EREST RATE PAGE NO	2659	
A/R RED FACTOR 04.0546 OTH RED FACTOR 05.2538 OWNER'S NAME MAILING ADDRESS CAPPER, EDDIE & SUSAN G. RT 4 BOX 221 A PROCTORVILLE, OHIO 45669-000 PARCEL-ID 18-067-0400.000 MINDR, CHARLES A. & LINDA M. RT. 2 BOX 193 PROCTORVILLE, OHIO PARCEL-ID 18-067-0401.000 KIDD, A. DAVID & REGINIA RT. 1 BOX 84-A CROWN CITY, OHIO 45623 BY CK PLATI ACREAGE CORR, PARCEL-ID 18-067-0500.000 04-18-88 TRNSF FROM 18-067-050 HAMRICK, MAXINE ET AL RT. 4 BOX 209 PROCTORVILLE, OH. 45669-000 PARCEL-ID 18-067-0500.000 03-14-88 TRNSF FROM 18-067-05	LAWR ENCE TAX DISTRICT         COUNTY RE IB-ROME TWP-FAIRLAND           DESCRIPTION           LAND         IMPROVEMENTS         TOTAL VALUE           -00-00         LAKELAND SD         PT           0001.17A         RES USE CODE         501           2,380         00         2,380           -00-00         LAKELAND SD.         PT           PT LOT 18         PT         PARC I           0001.08A         RES USE CODE         501           2,170         00         2,170           LAKELAND SD LOT 19 LESS N PT 1         .17ACS           RES USE CODE         501           1,570         00         1,570           00.000         HAMRICK, MAXINE ET AL           -00-00         LAKELAND SD           LOT 19 LESS N PT.         0001.16A           000         00           000         00           000         00           000         00           000 <td>EAL ESTATE TAXES AND SF S.D. TAXES CHARGED</td> <td>DECIAL ASSESS</td> <td>MENTS 01.</td> <td>/20/89</td> <td>EREST RATE PAGE NO</td> <td>2659 C.D. DATE</td> <td></td>	EAL ESTATE TAXES AND SF S.D. TAXES CHARGED	DECIAL ASSESS	MENTS 01.	/20/89	EREST RATE PAGE NO	2659 C.D. DATE	
A/R RED FACTOR 04.0546 OTH RED FACTOR 05.2538 OWNER'S NAME MAILING ADDRESS CAPPER, EDDIE & SUSAN G. RT 4 BOX 221 A PROCTORVILLE, OHIO 45669-000 PARCEL-ID 18-067-0400.000 MINOR, CHARLES A. & LINDA M. RT. 2 BOX 193 PROCTORVILLE, OHIO PARCEL-ID 18-067-0401.000 KIDD, A. DAVID & REGINIA RT. 1 BOX 84-A CROWN CITY, OHIO 45623 BY CK PLATI ACREAGE CORR, PARCEL-ID 18-067-0500.000 04-18-88 TRNSF FROM 18-067-050 HAMRICK, MAXINE ET AL RT. 4 BOX 209 PROCTORVILLE, OH. 45669-000 PARCEL-ID 18-067-0500.000 03-14-88 TRNSF FROM 18-067-05 EITER, JAME 04-18-88 TRNSF TO 18-067-05	LAWRENCE TAX DISTRICT 18-ROME TWP-FAIRLAND DESCRIPTION LAND IMPROVEMENTS TOTAL VALUE -00-00 LAKELAND SD LOT 18 LESS N PT 0001.17A RES USE CODE 501 2,380 00 2,380 -00-00 LAKELAND SD. PT LOT 18 N PT PARC I 0001.08A RES USE CODE 501 2,170 00 2,170 LAKELAND SD LOT 19 LESS N PT 1 .17ACS RES USE CODE 501 1,570 00 1,570 00.000 HAMRICK, MAXINE ET AL -00-00 LAKELAND SD LOT 19 LESS N PT. 0 001.16A RES USE CODE 501 00	EAL ESTATE TAXES AND SF S.D. TAXES CHARGED	DECIAL ASSESS	MENTS 01.	/20/89	EREST RATE PAGE NO	2659 C.D. DATE	
A/R RED FACTOR 04.0546 OTH RED FACTOR 05.2538 OWNER'S NAME MAILING ADDRESS CAPPER, EDDIE & SUSAN G. RT 4 BOX 221 A PROCTORVILLE, OHIO 45669-000 PARCEL-ID 18-067-0400.000 MINOR, CHARLES A. & LINDA M. RT. 2 BOX 193 PROCTORVILLE, OHIO PARCEL-ID 18-067-0401.000 KIDD, A. DAVID & REGINIA RT. 1 BOX 84-A CROWN CITY, OHIO 45623 BY CK PLATT ACREAGE CORR, PARCEL-ID 18-067-0500.000 04-18-88 TRNSF FROM 18-067-050 HAMRICK, MAXINE ET AL RT. 4 BOX 209 PROCTORVILLE, OH. 45669-000 PARCEL-ID 18-067-0500.000 03-14-88 TRNSF FROM 18-067-05 EITER, JAME 04-18-88 TRNSF TO 18-067-05 REITER, J.C. LIFE EST & REITE , JAMES W. ETAL, REM. PL 4 BOX 209	LAWRENCE TAX DISTRICT 18-ROME TWP-FAIRLAND DESCRIPTION LAND IMPROVEMENTS TOTAL VALUE -00-00 LAKELAND SD LOT 18 LESS N PT 0001.17A RES USE CODE 501 2,380 00 2,380 -00-00 LAKELAND SD. PT LOT 18 N PT PARC I 0001.08A RES USE CODE 501 2,170 00 2,170 LAKELAND SD LOT 19 LESS N PT 1 .17ACS RES USE CODE 501 1,570 00 1,570 00.000 HAMRICK, MAXINE ET AL -00-00 LAKELAND SD LOT 19 LESS N PT. 0 001.16A RES USE CODE 501 00 00 00 00 00 00 00 00 00 00 00 00 00 00 00	EAL ESTATE TAXES AND SF S.D. TAXES CHARGED	DECIAL ASSESS	MENTS 01.	/20/89	EREST RATE PAGE NO	2659 C.D. DATE	
A/R RED FACTOR 04.0546 OTH RED FACTOR 05.2538 OWNER'S NAME MAILING ADDRESS CAPPER, EDDIE & SUSAN G. RT 4 BOX 221 A PROCTORVILLE, OHIO 45669-000 PARCEL-ID 18-067-0400.000 MINOR, CHARLES A. & LINDA M. RT. 2 BOX 193 PROCTORVILLE, OHIO PARCEL-ID 18-067-0401.000 KIDD, A. DAVID & REGINIA RT. 1 BOX 84-A CROWN CITY, OHIO 45623 BY CK PLATT ACREAGE CORR, PARCEL-ID 18-067-0500.000 04-18-88 TRNSF FROM 18-067-050 HAMRICK, MAXINE ET AL RT. 4 BOX 209 PROCTORVILLE, OH. 45669-000 PARCEL-ID 18-067-0500.000 03-14-88 TRNSF FROM 18-067-05 EITER, JAME 04-18-88 TRNSF TO 18-067-05 REITER, J.C. LIFE EST & REITE , JAMES W. ETAL, REM. RT. 4 BOX 209 PROCTORVILLE, OH. 45669-00	LAWRENCE TAX DISTRICT 18-ROME TWP-FAIRLAND DESCRIPTION LAND IMPROVEMENTS TOTAL VALUE -00-00 LAKELAND SD LOT 18 LESS N PT 0001.17A RES USE CODE 501 2,380 00 2,380 -00-00 LAKELAND SD. PT LOT 18 N PT PARC I 0001.08A RES USE CODE 501 2,170 00 2,170 LAKELAND SD LOT 19 LESS N PT 1 .17ACS RES USE CODE 501 1,570 00 1,570 00.000 HAMRICK, MAXINE ET AL -00-00 LAKELAND SD LOT 19 LESS N PT. 0 001.16A RES USE CODE 501 00 00 00 00 00 00 00 00 00 00 00 00 00 00 00	EAL ESTATE TAXES AND SF S.D. TAXES CHARGED	DECIAL ASSESS	MENTS 01.	/20/89	EREST RATE PAGE NO	2659 C.D. DATE	
A/R RED FACTOR 04.0546 OTH RED FACTOR 05.2538 OWNER'S NAME MAILING ADDRESS CAPPER, EDDIE & SUSAN G. RT 4 BOX 221 A PROCTORVILLE, OHIO 45669-000 PARCEL-ID 18-067-0400.000 MINOR, CHARLES A. & LINDA M. RT. 2 BOX 193 PROCTORVILLE, OHIO PARCEL-ID 18-067-0401.000 KIDD, A. DAVID & REGINIA RT. 1 BOX 84-A CROWN CITY, OHIO 45623 BY CK PLATI ACREAGE CORR, PARCEL-ID 18-067-0500.000 04-18-88 TRNSF FROM 18-067-050 HAMRICK, MAXINE ET AL RI. 4 BOX 209 PROCTORVILLE, OH. 45669-000 PARCEL-ID 18-067-0500.000 03-14-88 TRNSF FROM 18-067-05 REITER, J.C. LIFE EST & REITE JAMES W. ETAL, REM. RI. 4 BOX 209 PROCTORVILLE, OH. 45669-000 PARCEL-ID 18-067-0500.000 03-14-88 TRNSF TO 18-067-05 MAMES W. ETAL, REM. RI. 4 BOX 209 PROCTORVILLE, OH. 45669-000 PARCEL-ID 18-067-0500.000 03-14-88 TRNSF TO 18-067-05	LAWR ENCE TAX DISTRICT         COUNTY RE IB-ROME TWP-FAIRLAND           DESCRIPTION           LAND         IMPROVEMENTS         TOTAL VALUE           -00-00         LAKELAND SD         FT           2,380         00         2,380           -00-00         LAKELAND SD.         PT           PT         LOT 18 N PT         PARC I           0001.08A         RES USE CODE 501         2,170           LAKELAND SD LOT 19 LESS N PT 1         .17ACS           RES USE CODE 501         1,570           1,570         00         1,570           00.000         HAMRICK, MAXINE ET AL           -00-00         LAKELAND SD           LOT 19 LESS N PT.         000           000         00           000         00           000         RES USE CODE 501           000         N PT.           0001.16A         RES USE CODE 501           000         N PT.           0001.16A	EAL ESTATE TAXES AND SF S.D. TAXES CHARGED	DECIAL ASSESS	MENTS 01.	/20/89	EREST RATE PAGE NO	2659 C.D. DATE	
A/R RED FACTOR 04.0546 OTH RED FACTOR 05.2538 OWNER'S NAME MAILING ADDRESS CAPPER, EDDIE & SUSAN G. RT 4 BOX 221 A PROCTORVILLE, OHIO 45669-000 PARCEL-ID 18-067-0400.000 MINOR, CHARLES A. & LINDA M. RT. 2 BOX 193 PROCTORVILLE, OHIO PARCEL-ID 18-067-0401.000 KIDD, A. DAVID & REGINIA RT. 1 BOX 84-A CROWN CITY, OHIO 45623 BY CK PLATI ACREAGE CORR, PARCEL-ID 18-067-0500.000 04-18-88 TRNSF FROM 18-067-050 HAMRICK, MAXINE ET AL RT. 4 BOX 209 PROCTORVILLE, OH. 45669-000 PARCEL-ID 18-067-0500.000 03-14-88 TRNSF FROM 18-067-05  REITER, J.C. LIFE EST & REITE , JAMES W. ETAL, REM. RT. 4 BOX 209 PROCTORVILLE, OH. 45669-000 PARCEL-ID 18-067-0500.000 03-14-88 TRNSF TO 18-067-05  REITER, J.C. LIFE EST & REITE , JAMES W. ETAL, REM. RT. 4 BOX 209 PROCTORVILLE, OH. 45669-000 PARCEL-ID 18-067-0500.000 03-14-88 TRNSF TO 18-067-05 	LAWR ENCE TAX DISTRICT         COUNTY RE 18-ROME TWP-FAIRLAND           DESCRIPTION         TOTAL VALUE           -00-00 LAKELAND SD LOT 18 LESS N PT 0001.17A         TOTAL VALUE           -00-00 LAKELAND SD LOT 18 LESS N PT 0001.17A         TOTAL VALUE           -00-00 LAKELAND SD PT LOT 18 N PT         PARC I           0001.08A         RES USE CODE 501           2,170         00         2,170           LAKELAND SD LOT 19 LESS N PT 1         .17ACS           RES USE CODE 501         1,570         00           1,570         00         1,570           00.000         HAMRICK, MAXINE ET AL	EAL ESTATE TAXES AND SF S.D. TAXES CHARGED	DECIAL ASSESS	MENTS 01.	/20/89	EREST RATE PAGE NO	2659 C.D. DATE	
A/R RED FACTOR 04.0546 OTH RED FACTOR 05.2538	LAWR ENCE TAX DISTRICT         COUNTY RE 18-ROME TWP-FAIRLAND           000100         IMPROVEMENTS         TOTAL VALUE           -00-00         LAKELAND SD         TOTAL VALUE           -174000         2,380         00         2,380           -00-00         LAKELAND SD         TOTAL VALUE         TOTAL VALUE           LAKELAND SD         LOT 19 LESS N PT         TOTAL VALUE         TOTAL VALUE           -00-00         LAKELAND SD         TOTAL VALUE         TOTAL VALUE           -00-00         LAKELAND SD         TOTAL VALUE         TOTAL VALUE           -00-00         LAKELAND SD         TOTAL VALUE         TOTAL VALUE           -00-00         LAKELAND S	EAL ESTATE TAXES AND SF S.D. TAXES CHARGED	DECIAL ASSESS	MENTS 01.	/20/89	EREST RATE PAGE NO	2659 C.D. DATE	
A/R RED FACTOR 04.0546 OTH RED FACTOR 05.2538 OWNER'S NAME MAILING ADDRESS CAPPER, EDDIE & SUSAN G. RT 4 BOX 221 A PROCTORVILLE, OHIO 45669-000 PARCEL-ID 18-067-0400.000 MINDR, CHARLES A. & LINDA M. RT. 2 BOX 193 PROCTORVILLE, OHIO PARCEL-ID 18-067-0401.000 KIDD, A. DAVID & REGINIA RT. 1 BOX 84-A CROWN CITY, OHIO 45623 BY CK PLATI ACREAGE CORR, PARCEL-ID 18-067-0500.000 04-18-88 TRNSF FROM 18-067-050 HAMRICK, MAXINE ET AL RT. 4 BOX 209 PROCTORVILLE, OH. 45669-000 PARCEL-ID 18-067-0500.000 03-14-88 TRNSF FROM 18-067-05 EITER, JAME 04-18-88 TRNSF FROM 18-067-05 REITER, J.C. LIFE EST & REITE JAMES W. ETAL, REM. RT. 4 BOX 209 PROCTORVILLE, OH. 45669-00 PARCEL-ID 18-067-0500.000 03-14-88 TRNSF TO 18-067-05 CILLETTE, PAUL T. & SUSAN S. RT. 4 BOX 221 PROCTORVILLE, OHID PARCEL-ID 18-067-0500.000 03-14-88 TRNSF TO 18-067-05 CILLETTE, PAUL T. & SUSAN S. RT. 4 BOX 221 PROCTORVILLE, OHID PARCEL-ID 18-067-0501.000	LAWRENCE COUNTY RE TAX DISTRICT 18-ROME TWP-FAIRLAND DESCRIPTION LAND IMPROVEMENTS TOTAL VALUE -00-00 LAKELAND SD LOT 18 LESS N PT 0001.17A RES USE CODE 501 2,380 00 2,380 -00-00 LAKELAND SD. PT LOT 18 N PT PARC I 0001.08A RES USE CODE 501 2,170 00 2,170 LAKELAND SD LOT 19 LESS N PT 1 .17ACS RES USE CODE 501 1,570 00 1,570 00.000 HAMRICK, MAXINE ET AL -00-00 LAKELAND SD LOT 19 LESS N PT. 0001.16A RES USE CODE 501 00 00 00 00 00 00 00 00 00	EAL ESTATE TAXES AND SF S.D. TAXES CHARGED	DECIAL ASSESS	MENTS 01.	/20/89	EREST RATE PAGE NO	2659 C.D. DATE	
A/R RED FACTOR 04.0546 OTH RED FACTOR 05.2538 OWNER'S NAME MAILING ADDRESS CAPPER, EDDIE & SUSAN G. RT 4 BOX 221 A PROCTORVILLE, OHIO 45669-000 PARCEL-ID 18-067-0400.000 MINOR, CHARLES A. & LINDA M. RT. 2 BOX 193 PROCTORVILLE, OHIO PARCEL-ID 18-067-0401.000 KIDD, A. DAVID & REGINIA RT. 1 BOX 84-A CROWN CITY, OHIO 45623 BY CK PLATT ACREAGE CORR, PARCEL-ID 18-067-0500.000 04-18-88 TRNSF FROM 18-067-050 HAMRICK, MAXINE ET AL RT. 4 BOX 209 PROCTORVILLE, OH. 45669-000 PARCEL-ID 18-067-0500.000 03-14-88 TRNSF FROM 18-067-05 EITER, JAME 04-18-88 TRNSF FROM 18-067-05 REITER, J.C. LIFE EST & REITE , JAMES W. ETAL, REM. RT. 4 BOX 209 PROCTORVILLE, OH. 45669-00 PARCEL-ID 18-067-0500.000 03-14-88 TRNSF TO 18-067-05 COLORVILLE, OH. 45669-00 PARCEL-ID 18-067-0500.000 COLORVILLE, OH. 45609-00 PARCEL-ID 18-067-0500.000 COLORVILLE, OH. 45609-00 PARCEL-ID 18-067-0500.000 COLORVILLE, OHID PARCEL-ID 18-067-0500.000 COLORVILLE, OHID PARCEL-ID 18-067-0501.000 COLORVILLE, OHID PARCEL-ID 18-067-0501.000 COLORVILLE, OHID PARCEL-ID 18-067-0501.000 COLORVILLE, OHID PARCEL-ID 18-067-0501.000 COLORVILLE, OHID PARCEL-ID 18-067-0501.000 COLORVILLE, OHID PARCEL-ID 18-067-	LAWRENCE COUNTY RE TAX DISTRICT 18-ROME TWP-FAIRLAND DESCRIPTION LAND IMPROVEMENTS TOTAL VALUE -00-00 LAKELAND SD LOT 18 LESS N PT 0001.17A RES USE CODE 501 2,380 00 2,380 -00-00 LAKELAND SD. PT LOT 18 N PT PARC I 0001.08A RES USE CODE 501 2,170 00 2,170 LAKELAND SD LOT 19 LESS N PT 1 .17ACS RES USE CODE 501 1,570 00 1,570 00.000 HAMRICK, MAXINE ET AL -00-00 LAKELAND SD LOT 19 LESS N PT. 0 001.16A RES USE CODE 501 00 00 00 00 00.000 REITER, J.D. LIFE EST & S W. ETAL, REM. 0.000 KIDD, A. DAVID & REGINIA R -00-00 LAKELAND SD LOT 19 LESS N PT. 0 001.16A RES USE CODE 501 00	AL ESTATE TAXES AND SF S.D. TAXES CHARGED	DECIAL ASSESS	MENTS 01.	/20/89	EREST RATE PAGE NO	2659 C.D. DATE	
A/R RED FACTOR 04.0546 OTH RED FACTOR 05.2538 OWNER'S NAME MAILING ADDRESS APPPER, EDDIE & SUSAN G. RT 4 BOX 221 A PROCTORVILLE, OHIO 45669-000 ARCEL-ID 18-067-0400.000 MINDR, CHARLES A. & LINDA M. RT. 2 BOX 193 PROCTORVILLE, OHIO ARCEL-ID 18-067-0401.000 ARCEL-ID 18-067-0401.000 CIDD, A. DAVID & REGINIA RT. 1 BOX 84-A CROWN CITY, OHIO 45623 BY CK PLATI ACREAGE CORR, PARCEL-ID 18-067-0500.000 04-18-88 TRNSF FROM 18-067-050 HAMRICK, MAXINE ET AL RT. 4 BOX 209 PROCTORVILLE, OH. 45669-000 PACEL-ID 18-067-0500.000 03-14-88 TRNSF FROM 18-067-05 EITER, JAME 04-18-88 TRNSF FROM 18-067-05 REITER, J.C. LIFE EST & REITE , JAMES W. ETAL, REM. RT. 4 BOX 209 PROCTORVILLE, OH. 45669-00 PARCEL-ID 18-067-0500.000 03-14-88 TRNSF TO 18-067-05 EITER, JAME 04-18-88 TRNSF TO 18-067-05 REITER, J.C. LIFE EST & REITE , JAMES W. ETAL, REM. RT. 4 BOX 209 PROCTORVILLE, OH. 45669-00 PARCEL-ID 18-067-0500.000 03-14-88 TRNSF TO 18-067-05 CILLETTE, PAUL T. & SUSAN S. RI. 4 BOX 209 PROCTORVILLE, OHID PARCEL-ID 18-067-0501.000 CILLETTE, PAUL T. & SUSAN S. RI. 4 BOX 209 PROCTORVILLE, OHID PARCEL-ID 18-067-0501.000	LAWRENCE COUNTY RE TAX DISTRICT 18-ROME TWP-FAIRLAND OESCRIPTION LAND IMPROVEMENTS TOTAL VALUE -00-00 LAKELAND SD LOT 18 LESS N PT 00001.17A RES USE CODE 501 2,380 00 2,380 -00-00 LAKELAND SD. PT LOT 18 N PT PARC I 0001.08A RES USE CODE 501 2,170 00 2,170 LAKELAND SD LOT 19 LESS N PT 1 .17ACS RES USE CODE 501 1,570 00 1,570 CO.000 HAMRICK, MAXINE ET AL -00-00 LAKELAND SD LOT 19 LESS N PT. 0 001.16A RES USE CODE 501 00 00 00 00 00.000 REITER, J.D. LIFE EST & S W. ETAL, REM. 0.000 KIDD, A. DAVID & REGINIA R -00-00 LAKELAND SD LOT 19 LESS N PT. 0 001.16A RES USE CODE 501 00 00 00 00 00 00 00 00 00 00 00 00 00 00 00 00 00	EAL ESTATE TAXES AND SF S.D. TAXES CHARGED	DECIAL ASSESS	MENTS 01.	/20/89	EREST RATE PAGE NO	2659 C.D. DATE	
A/R RED FACTOR 04.0546 OTH RED FACTOR 05.2538 OWNER'S NAME MAILING ADDRESS APPPER, EDDIE & SUSAN G. RT 4 BOX 221 A PROCTORVILLE, OHIO 45669-000 ARCEL-ID 18-067-0400.000 AINOR, CHARLES A. & LINDA M. RT. 2 BOX 193 PROCTORVILLE, OHIO ARCEL-ID 18-067-0401.000 ARCEL-ID 18-067-0401.000 ALDD, A. DAVID & REGINIA RT. 1 BOX 84-A CROWN CITY, OHIO 45623 BY CK PLATI ACREAGE CORR, PARCEL-ID 18-067-0500.000 D4-18-88 TRNSF FROM 18-067-050 HAMRICK, MAXINE ET AL RT. 4 BOX 209 PROCTORVILLE, OH. 45669-000 PARCEL-ID 18-067-0500.000 D3-14-88 TRNSF FROM 18-067-05 EITER, JAME 04-18-88 TRNSF FROM 18-067-05 REITER, J.C. LIFE EST & REITE , JAMES W. ETAL, REM. RT. 4 BOX 209 PROCTORVILLE, OH. 45669-00 PARCEL-ID 18-067-0500.000 03-14-88 TRNSF TO 18-067-05 EITER, JAME KT. 4 BOX 209 PROCTORVILLE, OH. 45669-00 PARCEL-ID 18-067-0500.000 03-14-88 TRNSF TO 18-067-05 GILLETTE, PAUL T. & SUSAN S. RT. 4 BOX 221 PROCTORVILLE, OHIO 45669 PARCEL-ID 18-067-0501.000 REITER, J.D. LIFE EST & REITE , JAMES W. ETAL, REM. RT. 4 BOX 221 PROCTORVILLE, OHIO PARCEL-ID 18-067-0501.000 REITER, J.D. LIFE EST & REITE , JAMES W. ETAL, REM. RT. 4 BOX 221 PROCTORVILLE, OHIO PARCEL-ID 18-067-0501.000 REITER, J.D. LIFE EST & REITE , JAMES W. ETAL, REM. RT. 4 BOX 209 PROCTORVILLE, OHIO PARCEL-ID 18-067-0501.000	LAWRENCE COUNTY RE TAX DISTRICT 18-ROME TWP-FAIRLAND OESCRIPTION LAND IMPROVEMENTS TOTAL VALUE -00-00 LAKELAND SD LOT 18 LESS N PT 00001.17A RES USE CODE 501 2,380 00 2,380 -00-00 LAKELAND SD. PT LOT 18 N PT PARC I 0001.08A RES USE CODE 501 2,170 00 2,170 LAKELAND SD LOT 19 LESS N PT 1 .17ACS RES USE CODE 501 1,570 00 1,570 00.000 HAMRICK, MAXINE ET AL -00-00 LAKELAND SD LOT 19 LESS N PT. 0 0001.16A RES USE CODE 501 00 00 00 00 00.000 KIDD, A. DAVID & REGINIA R -00-00 LAKELAND SD LOT 19 LESS N PT. 0 001.16A RES USE CODE 501 00	EAL ESTATE TAXES AND SF S.D. TAXES CHARGED	DECIAL ASSESS	MENTS 01.	/20/89	EREST RATE PAGE NO	2659 C.D. DATE	
A/R RED FACTOR 04.0546 OTH RED FACTOR 05.2538 OWNER'S NAME MAILING ADDRESS CAPPER, EDDIE & SUSAN G. RT 4 BOX 221 A PROCTORVILLE, OHIO 45669-000 PARCEL-ID 18-067-0400.000 AINOR, CHARLES A. & LINDA M. RT. 2 BOX 193 PROCTORVILLE, OHIO PARCEL-ID 18-067-0401.000 AIDD, A. DAVID & REGINIA RT. 1 BOX 84-A CROWN CITY, OHIO 45623 BY CK PLATT ACREAGE CORR, PARCEL-ID 18-067-0500.000 D4-18-88 TRNSF FROM 18-067-050 HAMRICK, MAXINE ET AL RT. 4 BOX 209 PROCTORVILLE, OH. 45669-000 PARCEL-ID 18-067-0500.000 D3-14-88 TRNSF FROM 18-067-05 EITER, JAME 04-18-88 TRNSF FROM 18-067-05 REITER, J.C. LIFE EST & REITE , JAMES W. ETAL, REM. RT. 4 BOX 209 PROCTORVILLE, OH. 45669-00 PARCEL-ID 18-067-0500.000 03-14-88 TRNSF TO 18-067-05 GILLETTE, PAUL T. & SUSAN S. RT. 4 BOX 209 PROCTORVILLE, OHIO 45669-00 PARCEL-ID 18-067-0501.000 03-14-88 TRNSF TO 18-067-05 GILLETTE, PAUL T. & SUSAN S. RT. 4 BOX 229 PROCTORVILLE, OHIO 45669-00 PARCEL-ID 18-067-0501.000 03-14-88 TRNSF TO 18-067-05 GILLETTE, PAUL T. & SUSAN S. RT. 4 BOX 229 PROCTORVILLE, OHIO PARCEL-ID 18-067-0501.000 03-14-88 TRNSF TO 18-067-05 GILLETTE, J.D. LIFE EST & REITE , JAMES W. ETAL, REM. RT. 4 BOX 229 PROCTORVILLE, OHIO PARCEL-ID 18-067-0501.000 03-14-88 TRNSF TO 18-067-0501.000 CILLETTE, PAUL T. & SUSAN S. RT. 4 BOX 209 PROCTORVILLE, OHIO PARCEL-ID 18-067-0501.000 CILLETTE, PAUL T. & SUSAN S. RT. 4 BOX 209 PROCTORVILLE, OHIO PARCEL-ID 18-067-0501.000 CILLETTE, PAUL T. & SUSAN S. RT. 4 BOX 209 PROCTORVILLE, OHIO PARCEL-ID 18-067-0501.000 CILLETTE, PAUL T. & SUSAN S. RT. 4 BOX 209 PROCTORVILLE, OHIO PARCEL-ID 18-067-0501.000 CILLETTE, PAUL T. & SUSAN S. RT. 4 BOX 209 PROCTORVILLE, OHIO PARCEL-ID 18-067-0500.000 CILLETTER, J.O. LIFE EST & REITER , JAMES W. ETAL, REM. RT. 4 BOX 209 PROCTORVILLE, OHIO PARCEL-ID 18-067-0501.000 CILLETTER PROCTORVILLE, OHIO PARCEL-ID 18-067-0600.000 CILLETTER PROCTORVILE, OHIO PARCEL-ID 18-067-0600.000 CILLETTER PROCTORVILER PROCTORVILER PROCTORVILER PROCTORVILER PROCTOR	LAWRENCE COUNTY RI TAX DISTRICT 18-ROME TWP-FAIRLAND DESCRIPTION LAND IMPROVEMENTS TOTAL VALUE -00-00 LAKELAND SD LOT 18 LESS N PT 0001.17A RES USE CODE 501 2,380 00 2,380 -00-00 LAKELAND SD. PT LOT 18 N PT PARC I 0001.08A RES USE CODE 501 2,170 00 2,170 LAKELAND SD LOT 19 LESS N PT 1 .17ACS RES USE CODE 501 1,570 00 1,570 00.000 HAMRICK, MAXINE ET AL -00-00 LAKELAND SD LOT 19 LESS N PT. 0 001.16A RES USE CODE 501 00 00 00 00 00.000 REITER, J.D. LIFE EST & S W. ETAL, REM. 0.000 KIDD, A. DAVID & REGINIA R -00-00 LAKELAND SD LOT 19 LESS N PT. 0 001.16A RES USE CODE 501 00	EAL ESTATE TAXES AND SF S.D. TAXES CHARGED	DECIAL ASSESS	MENTS 01.	/20/89	EREST RATE PAGE NO	2659 C.D. DATE	
A/R RED FACTOR 04.0546 OTH RED FACTOR 05.2538	LAWRENCE COUNTY RI TAX DISTRICT 18-ROME TWP-FAIRLAND DESCRIPTION LAND IMPROVEMENTS TOTAL VALUE -00-00 LAKELAND SD LOT 18 LESS N PT 0001.17A RES USE CODE 501 2,380 00 2,380 -00-00 LAKELAND SD. PT LOT 18 N PT PARC I 0001.08A RES USE CODE 501 2,170 00 2,170 LAKELAND SD LOT 19 LESS N PT 1 .17ACS RES USE CODE 501 1,570 00 1,570 00.000 HAMRICK, MAXINE ET AL -00-00 LAKELAND SD LOT 19 LESS N PT. 0 0001.16A RES USE CODE 501 00 00 00 00 00 00 00.000 REITER, J.D. LIFE EST & S W. ETAL, REM. 0.000 KIDD, A. DAVID & REGINIA R -00-00 LAKELAND SD LOT 19 LESS N PT. 0 001.16A RES USE CODE 501 00	EAL ESTATE TAXES AND SF S.D. TAXES CHARGED	DECIAL ASSESS	MENTS 01.	/20/89	EREST RATE PAGE NO	2659 C.D. DATE	



TAX RATE 37.10 A/R RED FACTOR 04.0546 OTH RED FACTOR 05.2538	GENERAL TAX LIST A LAWRENCE TAX DISTRICT 18-ROME TWP-FA I RLAND	ND DUPLICATE OF REAL AN AL ESTATE TAXES AND SPE S.D.	D PUBLIC UTILITY PROI	INTEREST R	
OWNER'S NAME MAILING ADDRESS	DESCRIPTION LAND IMPROVEMENTS TOTAL VALUE	TAXES CHARGED	DECEMBER TAXES PENALTY		
PROCTORVILLE, OHIO 45669 ARCEL-ID 18-067-0600.000	RES USE CODE 501			TAXES PENALIT DELINOU	ENT DATE MEMO
0-19-88 TRNSF FROM 18-067-06	490 00 490 00.000 HAMRICK, MAXINE ET AL				
AMRICK, MAXINE ET AL RT. 4 BOX 209	20 LAKELAND S.D. LESS 1.75A BA L= 0.36A RES USE CODE 501	•••••••••••••••••••••••••••••••••••••••	•••••••••••		
4-21-88 SPLIT FROM 18-067-06	00 00 00 00.000 HAMRICK, MAXINE ET AL 00.000 HAMRICK, GLEN A. & NADINE				
AMRICK, MAXINE ET AL RT. 4 BOX 209 PROCTORVILLE, OHIO 45669 ARCEL-ID 18-067-0600.000	20 LAKELAND SD. LESS 0.15Α. δ 0.03Α. 2.05ΑC S. RES USE CODE 501	••••••			
3-14-88 TRNSF FROM 18-067-06 EITER, JAME 4-21-88 SPLIT TO 18-067-06	00 00 00 00.000 REITER, J.D. LIFE EST & R S W. ETAL, REM. 00.000 HAMRICK, MAXINE ET AL 00.002 CAPPER, DONALD R. & EVELY				
AMRICK, GLEN W. AND MAXINE	20 LAKELAND PT. 0.03AC	•••••••••••••••••••••••••••••••••••••••			
RT. 4 BOX 212 PROCTORVILLE, OHIO 45669 \$1,000 SALE-2 PARC-6/27/83 ARCEL-ID 18-067-0600.001	RES USE CODE 501				
APPER, DONALD R. & EVELYN P.					
RT. 4 BOX 69 PROCTORVILLE, OHIO 45669 ARCEL-ID 18-067-0600.002	RES USE CODE 501				
4-21-88 SPLIT FROM 18-067-06	00.000 HAMRICK, MAXINE ET AL				
AMRICK, GLEN & MAXINE RT. 4 BOX 212 PROCTORVILLE, OHIO	-00-00 20 LAKELAND SD PT 0000.15A RES USE CODE 501	••••••••••	••••••		
ARCEL-ID 18-067-0601.000	440 00 440				
EITER, J.D. LIFE EST & REITE JAMES W. ETAL, REM. RT. 4 BOX 209 PROCTORVILLE, OHIO 45669	0.82ACS. RES USE CODE 511				
ARCEL-ID 18-067-0700.000					
AMRICK, GLEN A. & NADINE A. RT. 4 BOX 212	RES USE CODE 511	•••••••••••••••••••••••••••••••••••••••		•••••	
PROCTORVILLE, OHIO 45669 VOL 535 PG 674 AND 678 ARCEL-ID 18-067-0700.000	1,170 9,110 10,280				
		•			۲
TAX RATE A/R RED FACTOR 04.0546		IND DUPLICA OF REAL AN		INTEREST R	EAR 1988
OTH RED FACTOR 05.2538 OWNER'S NAME MAILING ADDRESS	DESCRIPTION LAND IMPROVEMENTS TOTAL VALUE	TAXES CHARGED	DECEMBER TAXES PENALTY	JUNE PENALTY TOTA	L C.D. USUG
0-19-88 TRNSF FROM 18-067-07	1,170 9,110 10,280 700.000 HAMRICK, MAXINE ET AL				
AMRICK, MAXINE ET AL RT. 4 BOX 209 PROCTORVILLE, OHIO 45669 ARCEL-ID 18-067-0700.000	RES USE CODE 511				••••
3-14-88 TRNSF FROM 18-067-07 EITER, JAME	700.000 REITER, J.D. LIFE EST & R ES W. ETAL, REM. 700.000 HAMRICK, GLEN A. & NADINE				
AMRICK, GLEN W. & MAXINE RT. 4 BOX 212	21 LAKELAND SD. PT. 0.09ACS.	•••••••••••••••••••••••••••••••••••••••	••••••	••••••	••••

 HARKICK, GLEN W. & MAXINE
 A

 RT. 4 BOX 212
 PROCTORVILLE, OHIO 45669

 \$1,000 SALE-2 PARC-6/27/83

 PARCEL-ID 18-067-0700.001

 RES USE CODE 500 . 120 00 120 .... . 21 LAKELAND PT. 0.31ACS HAMRICK, GLEN A. & NADINE RI. 4 PROCTORVILLE, OHIO 45669 \$1,000 SALE ON 6/27/83 PARCEL-ID 18-067-0700.002 . RES USE CODE 500 1,210 1,210 00 -........................ ...... -00-00 21 LAKELAND SD PT 0000.45A RES USE CODE 511 HAMRICK, GLEN & MAXINE RT. 4 BOX 212 PROCTORVILLE, OHIO PARCEL-ID 18-067-0701.000 . 1,370 16,820 18,190 HOMESITE VALUE LISTED BELOW 1,360 16,820 18,180 -00-00 24 LAKELAND SUBDIV. 0002.04A RES USE CODE 510 . ----------. WHITE, PEARL L. & ELSIE E. RT. 4 BOX 214 PROCTORVILLE, OHIO PARCEL-ID 18-067-0800.000 ----4,750 14,700 19,450 HOMESITE VALUE LISTED BELOW 4,750 14,700 19,450 25 LANKELAND SD PT LESS 2.17A. ٠ 1 1 . MCCOMAS, LOWELL E. & MAUD C. AFL WD. RT. 4 BOX 218 GARDNER LANE PROCTORVILLE, OHIO 45669 PARCEL-ID 18-067-0900.000 BAL=0.07ACS. -----. Moude C. M. Cours Kenneth R. + Sheer Mays RES USE CODE 501 810 00 810 ٠ MAYS, KENNETH RAY & SHERRI LYN25 LAKELAND SD PT 0.27ACS. RES USE CODE 500 . 500 NE RT. 4 BOX 217-A PROCIDRVILLE, OHIO 45669 PARCEL-ID 18-067-0900.001 620 00 -620 Terminate Lift EST. AFF Kenneth Ray & Sherertynne Mays MCCOMAS, LOWELL E. & MAUD C. L25 LAKELAND SD PT 0.11ACS. RES USE CODE 500 IFE EST RT. 4 BOX 218 GARDNER LANE PROCTORVILLE, OHIO 45669 00 180 • 180 PARCEL-ID 18-067-0900.002 ٠ ..... 09868 .

Market Borks E. Draw E. J.         Open 2.3 LACLAND 50 PT         Open 2.3 LACLAND 50 PT           MARCEL 10 LEAS 124.000         HOUSE 20 LASS 124.000         HOUSE 20 LASS 124.000         HOUSE 20 LASS 124.000           MARCEL 10 LEAS 124.000         HOUSE 20 LASS 124.000         HOUSE 20 LASS 124.000         HOUSE 20 LASS 124.000           MARCEL 10 LEAS 124.000         HOUSE 20 LASS 124.000         HOUSE 20 LASS 124.000         HOUSE 20 LASS 124.000           MARCEL 10 LEAS 124.000         HOUSE 20 LASS 124.000         HOUSE 20 LASS 124.000         HOUSE 20 LASS 124.000           MARCEL 10 LEAS 124.000         HOUSE 20 LASS 124.000         HOUSE 20 LASS 124.000         HOUSE 20 LASS 124.000           MARCEL 10 LEAS 124.000         HOUSE 20 LASS 124.000         HOUSE 20 LASS 124.000         HOUSE 20 LASS 124.000           MARCEL 10 LEAS 124.000         HOUSE 20 LASS 124.000         HOUSE 20 LASS 124.000         HOUSE 20 LASS 124.000           MARCEL 10 LEAS 124.000         HAUSE 20 LASS 20 LASS 124.000         HOUSE 20 LASS 124.000         HOUSE 20 LASS 124.000           MARCEL 10 LEAS 124.000         HAUSE 20 LASS 124.000         HOUSE 20 LASS 124.000         HOUSE 20 LASS 124.000           MARCE 10 LEAS 124.000         HAUSE 20 LASS 124.000         HAUSE 20 LASS 124.000         HAUSE 20 LASS 124.000           MARCE 10 LEAS 124.000         HAUSE 20 LASS 125.000.000         HAUSE 20 LASS 124.0000	OWNER'S NAME MAILING ADDRESS	DESCRIPTION LAND IMPROVEMENTS TOTAL VALUE	TAXES CHARGED	DECEMBER TAXES	ENALTY JUNE TAXES		GE NO 2662 DTAL C.D.	
CC DOK SW MULCO         LSS 3,223         LSS 3,223         LSS 3,223           DOK SW MULCO         DATES ALLER COLD SUBJECT         DATES ALLER COLD SUBJECT         DATES ALLER COLD SUBJECT           DATES ALLER COLD SUBJECT         DATES ALLER COLD SUBJECT         DATES ALLER COLD SUBJECT         DATES ALLER COLD SUBJECT           DATES ALLER COLD SUBJECT         DATES ALLER COLD SUBJECT         DATES ALLER COLD SUBJECT         DATES ALLER COLD SUBJECT           DATES ALLER COLD SUBJECT         DATES ALLER COLD SUBJECT         DATES ALLER COLD SUBJECT         DATES ALLER COLD SUBJECT           DATES ALLER COLD SUBJECT         DATES ALLER COLD SUBJECT         DATES ALLER COLD SUBJECT         DATES ALLER COLD SUBJECT           DATES ALLER COLD SUBJECT         DATES ALLER COLD SUBJECT         DATES ALLER COLD SUBJECT         DATES ALLER COLD SUBJECT           DATES ALLER COLD SUBJECT         DATES ALLER COLD SUBJECT         DATES ALLER COLD SUBJECT         DATES ALLER COLD SUBJECT           DATES ALLER COLD SUBJECT         DATES ALLER COLD SUBJECT         DATES ALLER COLD SUBJECT         DATES ALLER COLD SUBJECT           DATES ALLER COLD SUBJECT         DATES ALLER COLD SUBJECT         DATES ALLER COLD SUBJECT         DATES ALLER COLD SUBJECT           DATES ALLER COLD SUBJECT         DATES ALLER COLD SUBJECT         DATES ALLER COLD SUBJECT         DATES ALLER COLD SUBJECT           DATES ALLER COLD SUBJECT				TAALS	TAXES	DELI	NQUENT DATE	MEMO
NUMERICALLS, ONLOW         PSPECIAL TATES OF TARGET STATES OF TARGET STATES OF TARGET STATES OF TARGET STATES AND ALLESS OF TARGET STATES OF TAR	O DORSEY WHEATON	LESS 0.29A						
HORS IF ALLO LOS LOS LOS LOS LOS LOS LOS LOS LOS	PROCTORVILLE, OHIO							
UTHAND_DEBUSE		HOMESITE VALUE LISTED BELOW 3,340 17,490 20,830						
NUCLICYLLE, UNID. 45647-0020       770       12,440       13,410         NUSLICYLLE, UNID. 45647       0000,244       ALS U.S. (CDE Still       1000,245         NELICYLLE, UNID. 45647       0000,244       ALS U.S. (CDE Still       1000,245         NELICYLLE, UNID. 45647       0000,244       ALS U.S. (CDE Still       1000,245         NELICYLLE, UNID. 45647       0000,244       ALS U.S. (CDE Still       1000,245         NELICYLLE, UNID. 45647       0000,244       ALS U.S. (CDE Still       1000,245         NELICYLLE, UNID. 45647       0000,244       ALS U.S. (CDE Still       1000,245         NELICYLLE, UNID. 45647       1000,244       17,900       17,900         NELICYLLE, UNID. 45647       1000,244       17,900       17,900         NELICYLLE, UNID. 45647       11,000       17,900       17,900         NELICYLLE, UNID. 45647       000,000       000       000       1000,000         NELICYLLE, UNID. 45647       000,000       11,900       11,900       11,900         NELICYLLE, UNID. 45647       000,000       11,900       11,900       11,900         NELICYLLE, UNID. 45647       000,000       11,910       11,910       11,910       11,910         NELICYLLE, UNID. 45647       11,910       11,910	UTHARD, DEBBIE	-00-00 25 LAKELAND SD PT	••••••	•••••••••••••••••••••••••••••••••••••••	•••••	••••••	•••••	
UTIANS: DEBDIE         -D-D-D 25 LAFELAND 50 PT BRECT-1010 - SOBA-000         -D-D-D 25 LAFELAND 50 PT BRECT-1010 - SOBA-000           UILA: JANKET & MAXINE BRECT-101 - SOBA-000         -D-D-D 25 LAFELAND 50 PT BRECT-101 - SOBA-000         -D-D-D 25 LAFELAND 50 PT BRECT-101 - SOBA-000           UILA: JANKET & MAXINE BRECT-101 - SOBA-000         -D-D-D 25 LAFELAND 50 PT BRECT-101 - SOBA-000         -D-D-D 25 LAFELAND 50 PT BRECT-101 - SOBA-000           UILA: JANKET & MAXINE BRECT-101 - SOBA-000         -D-D-D 25 LAFELAND 50 PT BRECT-101 - SOBA-000         -D-D-D 25 LAFELAND 50 PT BRECT-101 - SOBA-000           JOS         HILA: JANKET & MAXINE BRECT-101 - SOBA-000         -D-D-D 25 LAFELAND 50 PT BRECT-101 - SOBA-000         -D-D-D 25 LAFELAND 50 PT BRECT-101 - SOBA-000           JOS         HILA: JANKET & MAXINE BRECT-101 - SOBA-000         -D-D-D 25 LAFELAND 50 PT BRECT-101 - SOBA-000         -D-D-D 25 PT BRECT-101 - SOBA-000         -D-D-D 25 PT BRECT-101 - SOBA-000         -D-D-D 25 PT BRECT-101 - SOBA-000         -D-D 25 PT BRECT-101 - SOBA-000 <td< td=""><td>ROCTORVILLE, OHIO 45669-000</td><td>)</td><td></td><td></td><td></td><td></td><td></td><td></td></td<>	ROCTORVILLE, OHIO 45669-000	)						
1.4 B. EX. 210.4								
RECL-TO 18-067-9933-000         120         00         120           LEVY JARDED 1- 2 RAXINE RECTOR VILLE, ON 45054-000         -00-03 25 LARELADD SDPT JI 1770 LA.100         -00-03 25 LARELADD SDPT JI 1770 LA.100         -00-03 25 LARELADD SDPT JI 1770 LA.100           RECTOR VILLE, ON 45054-000         -00-03 25 LARELADD SDPT JI 1770 LA.100           Stor PEOD WESLEY C BABBAA STOR THE TARE DEALTHON THE TARE DEALT	T. 4 BOX 217AA	0000.04A RES USE CODE 501						
1161Y-JARCE L: E MAXINE CUENTS 114-057-0564.000       -00-03.25 LAKLAND 50 PT 00007AR #ES USE CODE 511 1.730 16.160 17.960       -00-03.26 LAKLAND 50001V. PC-00-03 26 LAKLAND 50001V. 00007AR #ES USE CODE 510 00007AR #ES USE CODE 510 0007AR #ES USE CODE 510 00007AR #ES USE CODE 510 07A #ES USE CODE 511 07A #ES USE CODE 5								
NUCLEARLIES, DU-, -0695-0003       1,730       16,160       17,960         NUSS, LED VESLEY & SARBARA (SCLO) 10,20-000-000       -00-00,24       1000       00       00         NUSS, LED VESLEY & SARBARA (SCLO) 10,00-000       -00-00,24       1000       00       00         NOS, TECH VESLEY & SARBARA (SCLO) 10,00-000       00       00       00       00       00         -00-00,24       NEST COLOR VIVIAN L. (SCLO) 10,00-000       -00-00       24       1000       100       100         -00-00,25       NARE TO 18-06-1000.000       DENIST, JESSE COLO       00	ILEY, JAROLD L. & MAXINE		••••••	•••••••••••••••••••••••••••••••••••••••	•••••			
State View Construction of State Construction         State Construction of State Construction         State Construction of State Construction           0.03         0.03         0.00 <td< td=""><td>ROCTORVILLE, OH. 45669-000</td><td></td><td></td><td></td><td></td><td></td><td></td><td></td></td<>	ROCTORVILLE, OH. 45669-000							
MSTY, FID MSLEY & BARARA00-00 26 LAKELAND SUBDIV. P1: 20: X 100 UDU-AN RES USE CODE SID 000-AN RES USE COMPANY REL ESTATE TAKES AND DEPECTAL AND DEPECTAL AND PUBLICUTULTY PROPERTY NAMERO RES USE COMPANY RES USE COMPANY RES USE COMPANY REL ESTATE TAKES AND DEPECTAL AND PUBLICUTULTY PROPERTY NAMERO RES USE COMPANY RES USE CODE SID 000-AN RES USE COMPANY RES USE COMPANY RES USE CODE SID 000-AN RES USE COMPANY RES USE CODE SID 000-AN RES USE COMPANY RES USE COMPANY RES USE CODE SID 000-AN RES USE COMPANY RES USE COMPANY RES USE COMPANY RES USE CON RES USE COMPANY RES USE COMPANY RES USE COMPANY RES USE COMPANY RES USE CON RES USE COMPANY RES USE COMPANY RES USE COMPANY RES USE CO	10-10-10-007-0904.000							
V/O CLITYPED PRICICACE COMPANY         000.046A         RES USE CODE 510           UP LIAPELLO, DANIO         00         00         00           -00-80         NASE TIO         18-06-1000.000         18-06-1000.000         18-06-1000.000           -00-80         NASE TIO         18-06-1000.000         18-06-1000.000         18-06-1000.000         18-06-1000.000         18-06-1000.000           -00-80         NASE TIO         18-06-1000.000         200.000         00         00           -00-80         TAXE MATCASE COMPANY         -00-000 26 LAKELAND 50001V.         -00-00 26 LAKELAND 50001V.         -00-00 26 LAKELAND 50001V.         -00-00 26 LAKELAND 50001V.           -00-90         TAXE MATCASE COMPANY         000-000         RASE TROW TR-000-000         RA		-00-00 26 LAKELAND SUBDIV.			•••••	••••••	*****	
PRINTERIELD ONIO 0100       LEWIS, JESSE 0.0, C. VIVIA       -00-93 (A.MELAND SUDDIV.         100-93 TRASE TO       100-001 (24.MELAND SUDDIV.       00       00         100-35 TRASE TO       100-001 (24.MELAND SUDDIV.       00       00       00         100 HADRE STRATE       000-000       00       00       00       00         100 HADRE STRATE       000-000       00       00       00       00         -00-93 TRASE FROM 18-007-1000.000       RAMSEY, PED HESLEY & BARE       000       00       00         -00-93 TRASE FROM 18-007-1000.000       LEWIS, JESSE 0.0.       000       00       00         -00-93 TRASE FROM 18-007-1000.000       LEWIS, JESSE 0.0.       000       00       00         -00-93 TRASE FROM 18-007-1000.000       LEWIS, JESSE 0.0.       000       00       00         -00-93 TRASE FROM 18-007-1000.000       LEWIS, JESSE 0.0.       000       000       000         -00-93 TRASE FROM 18-007-1000.000       LEWIS, JESSE 0.0.       000       000       000         -00-93 TRASE FROM 18-007-1000.000       LEWIS, JESSE 0.0.       0000       000       0000         -00-93 TRASE FROM 18-007-1000.000       LEWIS, JESSE 0.0.       0000       0000       0000         -00-90 TRASE FROM 18-007-1000.0000								
	30 WARDER STREET SPRINGFIELD, OHIO 45501	00 00 00						
NSS.         DESSE 0.0.         DO-0.0 SZ LAKELING SUBJIV.         DO-0.0 SZ LAKELING SUBJIV.           Y1M         TAX DEPARTMENT         DO-0.0 SZ LAKELING SUBJIV.         DO-0.0 SZ LAKELING SUBJIV.         DO-0.0 SZ LAKELING SUBJIV.           Y1M         TAX DEPARTMENT         DO-0.0 SZ LAKELING SUBJIV.         DO-0.0 SZ LAKELING SUBJIV.         DO-0.0 SZ LAKELING SUBJIV.           Y1M         TAX DEPARTMENT         DO-0.0 SZ LAKELING SUBJIV.         DO-0.0 SZ LAKELING SUBJIV.         DO-0.0 SZ LAKELING SUBJIV.           Y1M         TAX DEPARTMENT         DO-0.0 SZ LAKELING SUBJIV.         DO-0.0 SZ LAKELING SUBJIV.         DO-0.0 SZ LAKELING SUBJIV.           Y-0-0.0 SZ LAKELING SUBJIV.         PROCTOKVILLE, DHIO -500-7-1000.000         RAHSE 0.0.         DO-0.0 SZ LAKELING SUBJIV.           Y0-0.0 SZ LAKELING SUBJIV.         PROCTOKVILLE, DHIO -5660         SIGO SUBJIV.         PROCTOKVILLE, DHIO -5660         SIGO SUBJIV.           Y0-0.0 SZ LAKELING SUBJIV.         PROCTOKVILLE, DHIO -5660         SIGO SUBJIV.         PROCTOKVILLE, SIGS D.2.         DO-0.0 SZ LAKELING SUBJIV.           Y0-0 -28 LAKELING SUBJIV.         PROCTOKVILLE, SIGS C.0.0.         PROCTOKVILLE, SIGS C.0.0.         DO-0.0 SZ LAKELING SUBJIV.         PROCTOKVILLE, DHIO -560-750         SIGO SUBJIV.           Y0-0 -28 LAKELING SUBJIV.         PROCTOKVILLE, SIGS C.0.0.         PROCTOKVILLE, SIGS C.0.0.         PROCTOKVILLE, SIGS C.0.0.								
063       CONSTRACT COMPANY       PT. 200* X 100*         00000000       00000000       CONTRECT COMPANY       CONTRECT COMPANY         00000000       00000000       00000000       CONTRECT COMPANY       CONTRECT COMPANY         0000000000       000000000       CONTRECT COMPANY       CONTRECT COMPANY       CONTRECT COMPANY         0000000000       CONTRECT COMPANY       CONTRECT CONTRECT COMPANY       CONTRECT CON	-06-88 IKNSF TU 18-067-100	J.000 LEWIS, JESSE D,D, & VIVIA						
C/O CTIVELD MORTGAGE COMPANY         0000.46A         RES USE CODE 510         Image: Company         Res use company         Company <thcompany< th="">         Company         <thcomp< td=""><td></td><td></td><td></td><td>•••••••</td><td>•••••</td><td>•••••••••••••••</td><td>•••••</td><td></td></thcomp<></thcompany<>				•••••••	•••••	•••••••••••••••	•••••	
00         ARDER STREET         00	CO CITYFED MORTGAGE COMPANY							
0-06-88 TRNSF FROM 18-067-100,000         RAMSEY, PED WESLEY & BARB           0-06-88 TRNSF T0         18-067-100,000         LEWIS, JESSE 0.0.           NIS, JESSE 0.0.         -00-00 26 LAKELAND SUBDIV.           063         -00-00 26 LAKELAND SUBDIV.           063         -00-00 26 LAKELAND SUBDIV.           064         -00-00 26 LAKELAND SUBDIV.           0700-000         EWIS, JESSE 0.0.           0000-464         RES USE CODE 510           0000-000         EWIS, JESSE 0.0.           0000-000         EWIS, JESSE 0.0.           0000-000         EWIS, JESSE 0.0.           0000-000         B,7800           0000-000         B,7800           0000-000         EWIS, JESSE 0.0.5           0000-000         EWIS, JESSE 0.0.6           0000-000         EWIS, JESSE 0.0.75A           MARCE C. MC OW AS         MAUGE C. MC OW AS           01/20/89         INTEREST MATE AND SUPCIDIA SESSMENTS	30 WARDER STREET SPRINGFIELD, OHIO 45501	00 00 00						
D-04-88 TRNSF 10       18-067-1000.000       LEWIS, JESSE 0.0.         043       04-064       RES USE CODE 510         043       0404       85 USE CODE 510         043       0404       85 USE CODE 510         044       0404       85 USE CODE 510         045       0404       85 USE CODE 510         044       3580       87.800       12.360         044       3580       87.800       12.360         044       3580       87.800       12.360         044       3580       87.800       12.360         04-485       TRNSF FROM 18-067-1000.000       LEWIS, JESSE D.D. 6 VIVIA       AFF         040-485       TRNSF FROM 18-067-1000.000       LEWIS, JESSE D.D. 6 VIVIA       AFF         0500-57A       Image: Comparison of the compar		0.000 RANSEY, DED HELLEY & BADD						
WISS, JESSE 0.0.       -00-00 26 LAKELAND SUBDIV- PCL D07 X 100       0000.46A       RES USE CODE 510         PCL D07 VILLE, OHIO 45669       3,550       8,700       12,360         PO-00 26 LAKELAND SUBDIV- PCL D07       3,500       8,700       12,360         PO-00 26 LAKELAND SUBDIV- PCL D07       3,500       8,700       12,360         PO-00 26 LAKELAND SUBDIV- PCL D07       3,500       8,700       12,360         PO-00 26 LAKELAND SUBDIV- PCL D07       B-067-1000.000       B-067-1000.000       EMIS, JESSE 0.D, & VIVIA         COMAS, LOWELL E. 6. MAUD C- TAX D1       -00-00 26 LAKELAND SD PT       MRUCE, C. MC OM AS       -00-01         COMAS, LOWELL E. 6. MAUD C- TAX D1       -00-00 26 LAKELAND SD PT       MRUCE, C. MC OM AS       -00-01         COMAS, LOWELL E. 6. MAUD C- TAX D1       -00-00 26 LAKELAND SD PT       MRUCE, C. MC OM AS       -00-01         COMAS, LOWELL E. 6. MAUD C- TAX D1       -00-00 26 LAKELAND SD PT       MRUCE, C. MC OM AS       -00-01         COMAS, LOWELL E. 6. MAUS COMAS       -00-00 26 LAKELAND SD PT       MRUCE, C. MC OM AS       -00-01         COMAS, LOWELL E. 6. MAUS COMAS       -00-00 26 LAKELAND SD PT       MRUCE, C. MC OM AS       -00-000         MITEREST PATE D00-0000       COUNTY REAL ESTATE TAXES AND SPECIAL ASSESSMENT       0120/9       MTEREST RATE PLOCOMAS D00000       -00000	ARA J							
063 CG, BDX 202 PROCTORY LLE, OHID 45669-0000       PT. 200' X 100' DOU-64A RES USE CODE 510 3,580 8,780 12,360 HOWESTTE VALUE LISTED BELOM HOWESTTE VALUE LISTED BELOM 5,500 12,360 HOWESTTE VALUE LISTED BELOM HOWESTTE VALUE LISTED FACTOR 04.0540 OTH RED FACTOR 05.253 HOWEST ENTITIET HARENEE HOWEST ENTITE HOWEST								
PROCTORY LLE, OHIO 45669-000 RECEL-ID 18-067-1000.000 -04-88 TRASE FROM 18-067-1000.000 LEWIS, JESSE 0.D, 6 VIVIA -04-88 TRASE FROM 18-067-1000.000 LEWIS, JESSE 0.D, 6 VIVIA -00-00 26 LAKELAND SD PT LESS 0.75A MONDER SAMPRE L -00-00 26 LAKELAND SD PT MANUER C. MC Com AS -01/20/89 TAX RETERMINE AND RETERMINE COUNTY PRALESTATE TAXES AND SPECIAL ASSESSMENTS 01/20/89 TAX STATE -00-00 000.64A RES USE CODE 510 RACEL-ID 18-067-1000.000 LAND RES VALUE LISTED BELOW -00-00 26 LAKELAND SD PT LAWRENCE 18-ROME TWO-FAIRLAND S.D. -00-00 26 LAKELAND SD PT -00-00 26 LAKELAND	063	PT. 200' X 100'						
HOMESITE VALUE LISTED BELOM 3,580 8,780 12,360 D=04-88 TRASE FROM 18=067-1000.000 LEWIS, JESSE D,D, & VIVIA CCCUMAS, LCKELL E. & MAUD C. TAX BOX 218 GARDNER L CCCUMAS, LCKELL E. & MAUD C. TAX BOX 218 GARDNER L CCCUMAS, LCKELL E. & MAUD C. LESS 0.75A TAX BOX 218 GARDNER L CCCUMAS, LCKELL E. & MAUD C. LAWRENCE TAX DISTINCT TAX RATE AT RED FACTOR 04.0546 OTH RED FACTOR 04.0546 OTH RED FACTOR 04.0546 CTAX DISTINCT LAWRENCE TAX DISTINCT LAWRENCE TAX DISTINCT LAWRENCE TAX DISTINCT LAWRENCE TAX DISTINCT LAWRENCE TAX DISTINCT TAX S AREA TAX DISTINCT LAWRENCE TAX DISTINCT TAX S AREA TAX DISTINCT LAWRENCE TAX DISTINCT LAWRENCE TAX DISTINCT TAX S AREA TAX S AREA	PROCTORVILLE, OHIO 45669							
D-04-989 TRASE FROM 18-067-1000.000 LENIS, JESSE O, D. & VIVIA CCCUMAS, LOWELL E. & MAUD C. TAX HATE TAX HATE TAX HATE OTH RED FACTOR 04.0546 OTH RED FACTOR 04.0546 OTH RED FACTOR 04.0546 OTH RED FACTOR 04.0546 TAX DISTRICT 18-ROME TMP-FAIRLAND S.D. COUNTY REAL ESTATE TAXES AND SPECIAL ASSESSMENTS OL/20/89 TAX STATE TAX HATE MANNO ADDRESS CANON MARKEN SMALE MARKING ADDRESS CANON MARKEN SMALE COUNTY REAL ESTATE TAXES CHARGED COUNTY TAXES COUNTY REAL ESTATE TAXES CHARGED COUNTY TAXES COUNTY TAXES COUNTY TAXES COUNTY TAXES COUNTY TAXES COUNTY TAXES COUNTY TAXES COUNTY REAL ESTATE TAXES CHARGED COUNTY TAXES COUNTY TAXES	ANCEL-10 10-067-1000.000	HOMESITE VALUE LISTED BELOW						
CONTRETS TOTAL VALUE     LESS 0.75A     MAUGE C. MCCom AS       MAUGE C. MCCom AS     MAUGE C. MCCom AS       TAX BATE     GENERAL TAX LIST AND DUPLICATED FREAL AND PUBLIC UTILITY PROPERTY     TAX YEAR 1988       TAX BATE     GENERAL TAX LIST AND DUPLICATED FREAL AND PUBLIC UTILITY PROPERTY     TAX YEAR 1988       TAX BATE     LAWRENCE     GENERAL TAX LIST AND DUPLICATED FREAL AND PUBLIC UTILITY PROPERTY     TAX YEAR 1988       TAX BATE     TAX DISTRICT     18-RONE TWP-FAIRLAND S.O.     01/20/89     INTEREST NATE       OWNERY'S NAME     DESCRIPTION     TAXES CHARGED     01/20/89     PENALTY     POTAL VALUE       PROCTORVILLE, OHIO 45669-000     0000.64A     RES USE CODE 510     TAXES CHARGED     DECEMBER     PENALTY     PENALTY     DOTAL       ARS, KENNETH R. C SHERRI     -00-00 26 LAKELAND S D PT     0.000     0.000.75A     RES USE CODE 511     OUTOUR STA     TAXES CHARGED     INFERENT     INFERENT	0-04-88 TRNSF FROM 18-067-100							
TAX RATE         GENERAL TAX LIST AND DUPLICA OF REAL AND PUBLIC UTILITY PROPERTY AXR RATE         TAX YEAR         1988           TAX RATE         GENERAL TAX LIST AND DUPLICA OF REAL AND PUBLIC UTILITY PROPERTY COUNTY REAL ESTATE TAXES AND SPECIAL ASSESSMENTS         TAX YEAR 1988           WINER'S NAME         TAX DISTRICT         18-RCME TMP-FAIRLAND S.D.         TAXES CHARGED         DI20/89         TAX YEAR 1988           WINER'S NAME         DESCRIPTION         TAXES CHARGED         DESCRIPTION         TAXES CHARGED         DECEMBER TAXES         PENALTY         TOTAL VALUE         TAXES CHARGED         DECEMBER TAXES         DINOUENT AT         MEMO           WINER'S NAME         DESCRIPTION         MEMOVEMENTS         TOTAL VALUE         TAXES CHARGED         DECEMBER TAXES         PENALTY         DIVINE         CO           PROCTOR VILLE, OHIO 45569-000         0000.64A         RES USE CODE 510 RECEL-1D 18-067-1100.000         1610         18,420         20,030         10010         1610         18,420         20,030           AYS, KENNETH R. C SHERRI         -00-00 26 LAKELAND S D PT 0000.75A         20,030         10010         10010         10010         10010         10010         10010         10010         10010         10010         10010         10010         10010         10010         10010         10010         10010 <td></td> <td></td> <td>m. 1 a ma</td> <td>AFF</td> <td>•••••</td> <td>•••••</td> <td>••••••</td> <td></td>			m. 1 a ma	AFF	•••••	•••••	••••••	
AIR RED FACTOR 04.0546 OTH RED FACTOR 05.2538       LAWRENCE TAX DISTRICT       COUNTY REAL ESTATE TAXES AND SPECIAL ASSESSMENTS       01/20/89       INTEREST RATE PAGE NO 2663         OWNER'S NAME MAILING ADDRESS       DESCRIPTION       TAXES CHARGED       DECEMBER TAXES       PENALTY       JUNE TAXES       TOTAL DELINQUENT       C.D. DATE       MEMO         PROCTORVILLE, OHIO 45669-000 ARCEL-ID 18-067-1100.000       0000.64A       RES USE CODE 510 I.610       TAXES CHARGED       DECEMBER TAXES       PENALTY       JUNE TAXES       DELINQUENT       DATE       MEMO         AYS, KENNETH R. & SHERRI RT. 4 BOX 217A PROCTORVILLE, OHIO 45669-0000       -00-00 26 LAKELAND S D PT 0000.75A       RES USE CODE 511 RES USE CODE 511       Image No       I	RT. 4 BOX 218 GARDNER L	LESS 0.75A	MANDE. C. MIC	LOMAS				
AIR RED FACTOR 04.0546 OTH RED FACTOR 05.2538       LAWRENCE TAX DISTRICT       COUNTY REAL ESTATE TAXES AND SPECIAL ASSESSMENTS       01/20/89       INTEREST RATE PAGE NO 2663         OWNER'S NAME MAILING ADDRESS       DESCRIPTION       TAXES CHARGED       DECEMBER TAXES       PENALTY       JUNE TAXES       TOTAL DELINQUENT       C.D. DATE       MEMO         PROCTORVILLE, OHIO 45669-000 ARCEL-ID 18-067-1100.000       0000.64A       RES USE CODE 510 I.610       TAXES CHARGED       DECEMBER TAXES       PENALTY       JUNE TAXES       DELINQUENT       DATE       MEMO         AYS, KENNETH R. & SHERRI RT. 4 BOX 217A PROCTORVILLE, OHIO 45669-0000       -00-00 26 LAKELAND S D PT 0000.75A       RES USE CODE 511 RES USE CODE 511       Image No       I								
A/R RED FACTOR 04.0546 OTH RED FACTOR 05.2538       LAWRENCE TAX DISTRICT       COUNTY REAL ESTATE TAXES AND SPECIAL ASSESSMENTS IB-ROME TWP-FAIRLAND S.D.       DI/20/89       INTEREST RATE PAGE NO 2663         OWNER'S NAME MAILING ADDRESS       DESCRIPTION       TAXES CHARGED       DECEMBER TAXES       PENALTY       JUNE TAXES       TOTAL DELINQUENT       C.D. DATE       MEMO         PROCTOR VILLE, OHIO 45669-000 ARCEL-ID 18-067-1100.000       0000.64A       RES USE CODE 510 I.610       TAXES CHARGED       DECEMBER TAXES       PENALTY       JUNE TAXES       TOTAL DELINQUENT       DATE       MEMO         AYS, KENNETH R. & SHERRI RT. 4 BOX 217A PROCTORVILLE, OHIO 45669-0000       -00-00 26 LAKELAND S D PT 0000.75A       RES USE CODE 511 RES USE CODE 511       Image No       Image No       Image No       Image No								
A/R RED FACTOR 04.0546 OTH RED FACTOR 05.2538       LAWRENCE TAX DISTRICT       COUNTY REAL ESTATE TAXES AND SPECIAL ASSESSMENTS       01/20/89       INTEREST RATE PAGE NO 2663         OWNER'S NAME MAILING ADDRESS       DESCRIPTION       TAXES CHARGED       DECEMBER TAXES       PENALTY       JUNE TAXES       TOTAL       C.D.       MEMO         PROCTOR VILLE, OHIO 45669-000 ARCEL-ID 18-067-1100.000       0000.64A       RES USE CODE 510 HOMESITE VALUE LISTED BELOW 1,610       18,420       20,030 HOMESITE VALUE LISTED BELOW 1,610       Image of the state of t								
A/R RED FACTOR 04.0546 OTH RED FACTOR 05.2538 LAWRENCE TAX DISTRICT 18-ROME TWP-FAIRLAND S.D. DESCRIPTION MAILING ADDRESS DESCRIPTION MAILING ADDRESS DESCRIPTION TAXES CHARGED DECEMBER TAXES PENALTY TOTAL TAXES PENALTY TAXES TAXES P			•					
A/R RED FACTOR 04.0546 OTH RED FACTOR 05.2538 LAWRENCE TAX DISTRICT 18-ROME TWP-FAIRLAND S.D. DESCRIPTION MAILING ADDRESS DESCRIPTION MAILING ADDRESS DESCRIPTION TAXES CHARGED DECEMBER TAXES PENALTY TOTAL TAXES PENALTY TAXES TAXES P								
OTH RED FACTOR 05.2538     TAX DISTRICT     18-ROME TWP-FAIRLAND S.D.     01/20/89     PAGE NO 2663       OWNER'S NAME MAILING ADDRESS     DESCRIPTION     TAXES CHARGED     DECEMBER TAXES     PENALTY     JUNE TAXES     PENALTY     TOTAL DELINQUENT     C.D. DATE     MEMO       PROCTOR VILLE, OHIO 45669-000 ARCEL-ID 18-067-1100.000     0000.64A     RES USE CODE 510 ARCEL-ID 18,420     20,030 20,030     Improvements     20,030 20,030     Improvements     <								
MAILING ADDRESS         LAND         IMPROVEMENTS         TOTAL VALUE         TAXES         PENALITY         TAXES         PENALITY         DELINQUENT         DATE         MENO           PROCTORVILLE, OHIO         45669-000         0000.64A         RES         USE         CODE         510           ARCEL-ID         18-067-1100.000         1,610         18,420         20,030         Improvements				FECIAL ASSES	SMENTS 01/2			-
ARCEL-ID 18-067-1100.000 1,610 18,420 20,030 HOMESITE VALUE LISTED BELOW 1,610 18,420 20,030 AYS, KENNETH R. & SHERRI RT. 4 BOX 217A PROCTORVILLE, OHID 45669-0000		the state of the s	TAXES CHARGED		PENALTY JUNE TAXES	PENALTY	TOTAL C.D. LINQUENT DATE	MEMO
ARCEL-ID 18-067-1100.000 1,610 18,420 20,030 HOMESITE VALUE LISTED BELOW 1,610 18,420 20,030 AYS, KENNETH R. & SHERRI RT. 4 BOX 217A PROCTORVILLE, OHIO 45669-0000								
HOMESITE VALUE LISTED BELOW 1,610 18,420 20,030 AYS, KENNETH R. & SHERRI RT. 4 BOX 217A PROCTORVILLE, OHIO 45669-0000								
AYS, KENNETH R. & SHERRI -00-00 26 LAKELAND S D PT RT. 4 BOX 217A 0000.75A RES USE CODE 511 PROCTORVILLE, OHIO 45669-0000		HOMESITE VALUE LISTED BELOW						
RT. 4 BOX 217A 0000.75A RES USE CODE 511 PROCTORVILLE, OHIO 45669-0000			••••••	••••••			•••••	
							11	
	RT. 4 BOX 217A		the second s	1999			11	

PARCEL-ID 18-067-1200.000	5,150 5,650 10,800 HOMESITE VALUE LISTED BELOW	
	5,150 5,650 10,800	
WAGGONER, MICHAEL K. & CAROLYN RT. 4 BOX 222A PROCTORVILLE, OHIO BAD CK TAX RESTORED 3/13/86	-00-00 PT 27 LAKELAND S D 0001.02A RES USE CODE 510 1,850 19,430 21,280 HOMESITE VALUE LISTED BELOW	
PARCEL-ID 18-067-1201.000	1,850 19,430 21,280	
PICKETT, LEE F. & JEAN RT. 4 BOX 225 PROCTORVILLE, OHIO 45669-000	-00-00 28 LAKELAND SUBDIV. PT. 0001.50A RES USE CODE 500	
PARCEL-ID 18-067-1300.000	3,500 00 3,500	
PICKEIT, LEE F. & JEAN 012 RT. 2, BOX 269, GARDNER L	-00-00 28 LAKELAND SUBDIV. SE PT 160' ON RD X 149.55' 0000.54A RES USE CODE 510	
PROCTORVILLE, CHIO PARCEL-ID 18-067-1400.000	1,490 23,640 25,130 HOMESITE VALUE LISTED BELOW 1,490 23,640 25,130	
SPENCE, THOMAS JR. & MILDRED L BOX 227 RT. 4 PROCTORVILLE, OHIO	-00-00 29 LAKELAND SUBDIV. 0002.04A RES USE CODE 510	
PARCEL-ID 18-067-1500.000	5,150 19,120 24,270 HOMESITE VALUE LISTED BELOW 5,150 19,120 24,270	
HAYES, RCGER & LANA RT. 4 BOX 228 PROCTORVILLE, OH.	-00-00 30 LAKELAND SUBDIV. 0002.04A RES USE CODE 511	
PARCEL-ID 18-067-1600.000	4,510 16,490 21,000 HOMESITE VALUE LISTED BELOW 4,510 16,490 21,000	
HUNT, WILLIAM E. & MARY D. RT. 4BOX 23C GARDNER LANE PROCTORVILLE, OHIO 45669 PARCEL-ID 18-067-1700.000	-00-00 31 LAKELAND SUBDIV. 0002.04A RES USE CODE 510 5,150 22,510 27,660	
·····	HOMESITE VALUE LISTED BELOW 5,150 22,510 27,660	

OTH RED FACTOR 05-2538	LAWRENCE TAX DISTRICT 18-ROME TWP-FAIRLAND DESCRIPTION		DECEMBER	01/20	THE	0 2664
MAILING ADDRESS	LAND IMPROVEMENTS TOTAL VALUE	TAXES CHARGED	DECEMBER TAXES	PENALTY JUNE TAXES	PENALTY TOTAL DELINQUEN	T DATE MEMO
LGUS, J. B. & GLEENA RUTH	-00-00 32 LAKELAND SUBDIV.					
RT. 4 BOX 232 PROCTORVILLE, OHIO	0002.04A RES USE CODE 510					
ARCEL-ID 18-067-1800.000	5,150 38,600 43,750 HOMESITE VALUE LISTED BELOW 5,150 38,600 43,750					
ORTH KENOVA DEVELOPMENT CO.	-00-00 33 LAKELAND SUBDIV.	•••••••••••••••••••••••••••••••••••••••				
O GEORGE B. WILSON P.O. BOX 130	0002.04A RES USE CODE 510			C. TRACK		
CHESAPEAKE, OHIO ARCEL-ID 18-068-0100.000	5,150 18,060 23,210					
DWARDS, JACK L. & MARGARET J	A -00-00 34 LAKELAND SUBDIV.	•••••••		•••••		
RT. 4 BOX 237	0002.04A RES USE CODE 511		de la	-Fi		
PROCTORVILLE, OHIO 45669-00 ARCEL-ID 18-068-0200.000	HOMESITE VALUE LISTED BELOW	Margaret Jane Ed				
	3,700 11,310 15,010	, anguler en e	waras			
AMSEY, KATHERINE WARD T. 1, BCX 184	-00-00 40 LAKELAND SUBDIV. PLAT NO. 2	The second second second			•••••••••••••••••••••••••••••••••••••••	••••••
ARCEL-ID 18-068-0400.000	0000.00A RES USE CODE 500					
	610 00 610					
ITH, THOMAS H. & SANDRA KAY	-00-00 41 LAKELAND SUBDIV.	•••••••				
070 RT. 4 BOX 94	PLAT NO. 2 0000.00A RES USE CODE 510				1000	
PROCICRVILLE, OHIO 45669 ARCEL-ID 18-068-0500.000	2,170 13,310 15,480					
	HOMESITE VALUE LISTED BELOW 2,170 13,310 15,480					
TTLEY. KIMBALL JUNIOR & CLE	C -00-00 42 LAKELAND SUBDIV.	•••••••				
RT. 4 BOX 96 PROCTORVILLE, DHIO 45669	PLAT NO. 2 0000.00A RES USE CODE 510			TTON NOT		
ARCEL-ID 18-068-0600.000	3,340 13,400 16,740					
	HOMESITE VALUE LISTED BELOW 3,340 13,400 16,740	and an and the sea				
ANGE, VIRGIL W. & DOROTHY I		••••••				
RT. 4 BOX 98 PROCTORVILLE, OHIO 45669	PLAT NO. 2 0000.00A RES USE CODE 510	ALL CONTRACTOR				
RCEL-ID 18-068-0700.000	3,340 21,080 24,420					
	51510 21102					
ANGE, VIRGIL W. & DOROTHY I RT. 4 BOX 98	-00-00 44 LAKELAND SUBDIV. PLAT NO. 2					
PROCTCRVILLE, OHIO 45669-00 ARCEL-ID 18-068-0800.000						
	3,340 00 3,340					
ANCE VIRGIL W. & DOROTHY I	-00-00 45 LAKELAND SUBDIV.					
RT. 4 BOX 98	PLAT NO. 2 S PT. 00 0000.00A RES USE CODE 500					
ARCEL-ID 18-068-0900.000	2,380 00 2,380	PERSONAL SPECIAL				
	21500 00 2,550					
	and the second	Contraction of the second	Constantial States		1000	
				TH PROPERTY		AR 1988
A/R RED FACTOR 04.0546	LAWRENCE COUNTY RE	AND DUPLICATE OF REAL AN		SMENTS	INTEREST RAT	
OTH RED FACTOR 05.2538	TAX DISTRICT 18-ROME TWP-FAIRLAND		DECEMBER	UNE	TOTAL	C.D. USUO
OWNER'S NAME MAILING ADDRESS	LAND IMPROVEMENTS TOTAL VALUE	_ TAXES CHARGED	TAXES	PENALTY TAXES	PENALTY DELINQUE	NT DATE MEMO
	-00-00 45 LAKELAND SUBDIV.					
OGGS, CHARLES H. & MARIAN RT. 4 BOX 253	PLAT NO. 2 N PT 100' X200'					
PROCTORVILLE, OHIO 45669-00 ARCEL-ID 18-068-1000.000	00 0000.00A RES USE CODE 500				A CARLENDER COME	
	1,810 00 1,810					
ALLOWAY, JOE A.	-00-00 46 LAKELAND SUBDIV.					
RT. 4 BOX 256 PROCTORVILLE, OHIO 45669	PLAT ND. 2 0000.00A RES USE CODE 500					
ARCEL-ID 18-068-1100.000	2,580 00 2,580					
	-00-00 47 LAKELAND SUBDLY.		and the second se	the party of the second s	the second s	

BOGGS, CHARLES H. & MARIAN -00-00 47 LAKELAND SUBDIV.

OGGS, CHARLES H. & MARIAN RT. 4 BOX 253	-00-00 47 LAKELAND SUBDIV. PLAT NO. 2				
PROCTORVILLE, OHIO 45669-000 ARCEL-ID 18-068-1200.000	0000.00A RES USE CODE 510 2,330 25,700 28,030				
	HOMESITE VALUE LISTED BELOW 2,330 25,700 28,030				
RANGE, VIRGIL W. & DORDTHY AN	PLAT NO. 2				
PROCTORVILLE, OHIO 45669-000	2,330 800 3,130				
			••••••••••••••••••••••••	••••••	
ERRY, THELMA, ELLIS, VERNA EFFINGWELL, LINDA RT. 1 BOX 619	2 S1/2 PTS., 100' ON GARDNER L ANE X 165' RES USE CODE 500	A CONTRACTOR OF A CONTRACTOR O			
PROCTORVILLE, OHIO 45669 PARCEL-ID 18-068-1400.000	2,330 00 2,330				
A CONTRACTOR OF THE OWNER OW		• • • • • • • • • • • • • • • • • • • •	•••••••		
DESKINS, RODNEY J. & LAURA L. 010	/2 ONLY				
C/O BANCOHIO MORTGAGE COM. 51 NORTH HIGH STREET COLUMBUS, OHIO 43251	RES USE CODE 500 1,010 00 1,010				
PARCEL-ID 18-068-1400.001	TO A WE AND SUDDLY PLAT #2. NI	• • • • • • • • • • • • • • • • • • • •	•••••••••••••••••••••••••••••••		
DESKINS. RODNEY J. & LAURA L.	12 ONLY				
C/O BANCOHIO MORTGAGE COM.	RES USE CODE 500	and the second se			
51 NORTH HIGH STREET COLUMBUS, OHIO 43251 PARCEL-ID 18-068-1500.001	1,010 00 1,010				
HATES, ELHEN LLL SH.	-00-00 51 LAKELAND SUBDIV.				
C/O ELMER LEE HAYES JR. 1206 25TH ST.	PLAT NO. 2 0000.00A RES USE CODE 500				
	2,380 00 2,380				
MORRIS, L. A.	-00-00 52 LAKELAND SUBDIV.				
RT. 4 BOX 262 PROCTORVILLE, CHIO	PLAT NG. 2 0000.00A RES USE CODE 510				

OWNER'S NAME MAILING ADDRESS	DESCRIPTION LAND IMPROVEMENTS TOTAL VALUE	TAXES CHARGED	DECEMBER	PENALTY	JUNE	PENALTY	TOTAL	C.D.	MEMO
ARCEL- ID 18-068-1700.000		Service States					DELINGUENT	DATE	MENTO
	2,380 11,240 13,620 HOMESITE VALUE LISTED BELOW 2,380 11,240 13,620								TINGS
PROCTORVILLE, OHIO	-00-00 53 LAKELAND SUBDIV. PLAT NO. 2 0000.00A RES USE CODE 510		••••••	•••••••	•••••	••••••		•••••	
ARCEL-ID 18-068-1800.000	2,380 8,740 11,120 HOMESITE VALUE LISTED BELOW 2,380 8,740 11,120			179.53					STREET,
RANGE, VIRGIL W. & DOROTHY I. RT. 4 BOX 98	PLAT NO. 2		••••••	••••••		•••••••		•••••	- 151-1-5
PROCTORVILLE, OHIO 45669 ARCEL-ID 18-069-0100.000	2,380 10,370 12,750								
	HOMESITE VALUE LISTED BELOW 2,380 10,370 12,750								
ARCUM, EVELYN L. TRUSTEE RT. 4 BOX 444 PROCTORVILLE, OHIO 45669 ARCEL-ID 18-069-0200.000	-00-00 55 LAKELAND SUBDIV. PLAT ND. 2 0000.00A RES USE CODE 510							•••••	•
	2,380 9,830 12,210 0.000 BURD, LESLIE & PATRICIA								
URD, LESLIE & PATRICIA	-00-00 55 LAKELAND SUBDIV.								
R. 4 BCX 444 PROCTORVILLE, OH. ARCEL-ID 18-069-0200.000	PLAT NO. 2 0000.00A RES USE CODE 510		1			100000			
1-29-88 TRNSF TO 18-069-020	00 00 00 MARCUM, EVELYN L. TRUSTEE								
ARMON, ROBERT G. P.G. BOX 593 CHESAPEAKE, DH. 45619-000	-00-00 56 LAKELAND SUBDIV. PLAT NO. 2 0000.00A RES USE CODE 510		••••••	••••••		••••••	•••••		
ARCEL-ID 18-069-0300.000	2,220 12,670 14,890 HOMESITE VALUE LISTED BELOW 2,220 12,670 14,890								
NDERSON, BETTY LOU AKA	-00-00 57 LAKELAND SUBDIV.								
C/O BILLY CARROLL RT. 4 BOX 246	PLAT NO. 2 0000.00A RES USE CODE 510								
PROCTORVILLE, DHID 45669-000 ARCEL-ID 18-069-0400.000	HOMESITE VALUE LISTED BELOW 2,220 10,280 12,500								
CCLCUD, MARY E. RT. 4 BOX 249 PROCTORVILLE, OHIO 45669-000	-00-00 58 LAKELAND SUBDIV. PLAT NO. 2 0000.00A RES USE CODE 500			••••••				• • • • •	
ARCEL-ID 18-069-0500.000	2,220 00 2,220								
CCLCUD, MARY E.	-00-00 59 LAKELAND SUBDIV.				••••••	••••••		•••••	•
CONTRACTOR OF									

TAX RATE A/R RED FACTOR 04.0546 OTH RED FACTOR 05.2538

 GENERAL TAX LIST AND DUPLICATE OF REAL AND PUBLIC UTILITY PROPERTY
 TAX YEAR 1988

 LAWRENCE
 COUNTY REAL ESTATE TAXES AND SPECIAL ASSESSMENTS
 INTEREST RATE

 TAX DISTRICT
 18-ROME TWP-FAIRLAND S.D.
 01/20/89
 PAGE NO 2667

OWNER'S NAME MAILING ADDRESS	DESCRIPTION	TAL VALUE	TAXES CHARGED	DECEMBER TAXES	PENALTY	JUNE TAXES	PENALTY DEL	TOTAL C.D LINQUENT DAT	E M	MEMO
	LAND									
PROCTORVILLE, OHIO 45669-000	PLAT NO. 2 0000.00A RES USE COD	DE 500		E DECES						
ARCEL-ID 18-069-0600.000	2,220 00	2,220								
OLCOMB, FARRY J. & LENA M. RT. 4 BOX 239	-00-00 60 LAKELAND SUBD		••••••						••	
PROCTORVILLE, OHIO 45669 ARCEL-ID 18-069-0700.000	0000.00A RES USE COL	and the second								
	2,380 13,800 HOMESITE VALUE LISTED BEU 2,380 13,800	16,180 LOW 16,180								
LONE, CHAPLES R. & PHYLLIS A. RT. 4 BCX 238	-00-00 61 LAKELAND SUBD	I V.								
	0000.00A RES USE CO	States and								
	2,380 17,760 HOMESITE VALUE LISTED BEN 2,380 17,760	20,140 LOW 20,140								
(ISSEL ALETHA L ( AKA LOUISE) 013	-00-00 62 LAKELAND SUBD	IV.								
C/O CITYFED MORTGAGE COMPANY ATTM TAX DEPARTMENT	0000.00A RESUSE COL	DE 510								
30 WARDER STREET SPRINGFIELD, OHIO 45501 PARCEL-ID 18-069-0900.000	2,380 12,100 HOMESITE VALUE LISTED BEI 2,380 12,100									
									••	
HAYES, ELMER LEE JR. C/O ELMER LEE HAYES JR.	-00-00 63 LAKELAND SUBD PLAT NO. 2 0000.00A RES USE CO									
1206 25TH ST. HUNTINGTCN, W. VA. 25705-000 PARCEL-ID 18-069-1000.000		2,380								
MILHOAN, OLIN G. & JUANITA S.	-00-00 64 LAKELAND SUBD	ī v.		•• •••••						
063 PROCTORVILLE, OHIO PARCEL-ID 18-069-1100.000	0000.00A RES USE CO	DE 510		120126						
	2,940 14,800 HOMESITE VALUE LISTED BE 2,940 14,800	17,740								
DAVIS, BILLY LELAND & SHARON L	PLAT NO. 2	V.			States 1					
RT. 4 BOX 345 GARDNER LANE PROCTORVILLE, OHIO 45669 \$71,000 SALE ON 3/3/86	3,220 00	3,220								
PARCEL-ID 18-069-1200.000	-00-00 66 LAKELAND SUBD			••••••••				•••••		
DAVIS, BILLY LELAND & SHARON L EE RT. 4 BOX 345	PLAT NO. 2 0000.00A RES USE CO									
GARDNER LANE PROCTORVILLE, OHIO 45669 \$71,000 SALE ON 3/3/86	3,140 16,430 HOMESITE VALUE LISTED BE	19,570 ELOW								
		1211			10000					

OWNER'S NAME MAILING ADDRESS	COMPANY SUC	DESCRIPTION		DECEMPER		01/20/1	PAGE N	0 2668
MAILING ADDRESS	LAND	IMPROVEMENTS TOTAL VALUE	TAXES CHARGED	DECEMBER TAXES	PENALTY	JUNE TAXES	PENALTY TOTAL DELINQUEN	IT DATE MEMO
ARCEL-ID 18-069-1300.000	3,140	16,430 19,570	a state of the second second					
ISCHER, JERONE D. & BARBARA	-00-00 67	LAKELAND SUBDIV.		••••••				
063	PLAT NO. 2 0000.00A							
RT. 4 BOX 243 PROCTORVILLE, OHIO 45669	3,220	00 3,220		141,215, 21				
ARCEL-ID 18-069-1400.000								
ISCHER, JEROME O. & BARBARA /O JEROME FISCHER	-00-00 68 PLAT NO. 2	LAKELAND SUBDIV.						
063 RT. 4 BOX 243	0000.00A	RES USE CODE 510		2151			A Star Star Star	
PROCTORVILLE, OHIO 45669 ARCEL-ID 18-069-1500.000	4,630 HOMESITE V	18,080 22,710 ALUE LISTED BELOW	Ster Book (Print State				Les Barris	
	4,630	18,080 22,710						
UCKNER, COLONEL & RUBY RT. 4 BOX 244	-00-00 69 PLAT NO. 2	LAKELAND SUBDIV.		w,				
PROCTORVILLE, DHIO ARCEL-ID 18-069-1600.000	0000.00A	RES USE CODE 500	Colone D. + Ruby	BUCKNER		-		
	3,260	00 3,260 ALUE LISTED BELOW						
		ALOL LISTLO BLEON						
UCKNER, COLONEL & RUBY RT. 4 BOX 244	-00-00 70 PLAT NO. 2	LAKELAND SUBDIV.			••••••			
PROCTORVILLE, OHIO ARCEL-ID 18-069-1700.000	0000.00A	RES USE CODE 510	- Sam	e-	1.56			
	4,750	15,810 20,560	A BARAN	1000	1.12/11			
CCLCUD, MARY E. RT. 4 BOX 249	PLAT NO. 2							
PROCTORVILLE, OHIO 45669-000 ARCEL-ID 18-069-1800.000	A00.0000	RES USE CODE 511						
	3,750 HOMESITE V	ALUE LISTED BELOW	The second second				No.	
	3,750	11,670 15,420						
CCLOUD, MARY E. RT. 4 BOX 249	-00-00 72 PLAT NO. 2	LAKELAND SUBDIV.						
PROCTORVILLE, OHIO 45669-000 ARCEL-ID 18-070-0100.000								
	4,750	00 4,750	Sumily restored		CONTRACTOR OF		ALL DE LOS DE	
HITE, PEARL L. & ELSIE E.	-00-00 1	EADLY ACDES						
		RES USE CODE 500		10000000				
ARCEL-ID 18-070-0300.000	1,250	00 1,250						
HITE, CHESTER L. & LAHOMA D. RT. 4 BOX 212 A		RES USE CODE 500						
PROCIRCVILLE, DHIO 45669 ARCEL-ID 18-070-0400.000	1,010	00 1,010	Contraction of the local division of the loc					
HITE, CHESTER L. & LAHOMA D. RT. 4 BOX 212 A		EARLY ACRES RES USE CODE 500						
PROCTORVILLE, OHIO 45669					10000			
				-				
				1000				
			-					
			-					-
								-
TAX RATE 0	LAWRENCE	GENERAL TAX LIST	AND DUPLICATE OF REAL	AND PUBLIC	UTILITY PRO	OPERTY		AR 1988
A/R RED FACTOR 04.0546 OTH RED FACTOR 05.2538	TAX DISTRICT	18-ROME TWP-FAIRLAND	S.D.	FEORE ADDE	SOMENTO	01/20/		10 2669
OWNER'S NAME MAILING ADDRESS	LAND	DESCRIPTION	TAXES CHARGED	DECEMBER	PENALTY	JUNE	PENALTY DELINQUE	NT DATE MEMO
	LAND						a car a da	
ARCEL-ID 18-070-0500.000	1,010	00 1,010		12.12	176.83		Road Reality	
				••••••	••••••		•••••	• • • • • • • •
HITE, CHESTER L. & LAHOMA J. RT. 4 BOX 212 A	-00-00 4 0000.00A	RES USE CODE 510						
PROCTORVILLE, OHIO 45669 ARCEL-ID 18-070-0600.000	1,010	10,740 11,750		1.00				
							•••••	
HITE, CHESTER L. & LAHOMA J.	-00-00 5	EARLY ACRES RES USE CODE 500						
RT 4 BOX 212A HERITAGE DR	0000.00A	RES USE CLUE DOU						

P.O. BOX 463 PROCTORVILLE, OHIO 45669-0000	0000.00A	RES USE	E CODE SUO			1912932		
ARCEL-ID 18-070-0800.000	1,010							
INKERMAN, RUTH M.	-00-00 7 E	FARLY ALKES				 		
P.C. BOX 463 PROCTORVILE, OHIO 45669-0000	0000.00A	RES USE	E CODE 500					
ARCEL-ID 18-070-0900.000	1,010					 	 	
IANN, JAMES H. & DEBRA E. 247 W. 8TH AVE.	-00-00 8 E	EARLY ALKES	E CODE 500					
APT. 9 HUNTINGTON WV 25701	1,010	00					 	
ANN, JAMES H. & DEBRA E.		EARLY ACRES						
247 W. 8TH AVE APT 9 HUNTINGTON W. VA 25701								
PARCEL-ID 18-070-1100.000						 	 	
KNIGHT, LEW & ANNA L. CITIZENS MORTGAGE CORP.	0000.00A	RES USE	E CODE 500					
019 C/O FIREMAN'S FUND MORT. CORP 27555 FARMINGTON RCAD	1,290	00	1,290					Renting
P. C. BCX 1800 FARMINGTON HILLS, M 48018 PARCEL-ID 18-070-1200.000						 	 	
KNIGHT, LEW & ANN L. CITIZENS MORTGAGE CORP.			ES ECODE 510					
019		ALUE LISTED	11,740 D BELOW		ACTIVITY OF ACTIV	anes and		
P. C. BOX 1800 FARMINGTON HILLS, M 48018	1,170	10,170	11,340			 	 	
PRICE, BEN & JOYCE ELIZABETH		2 EARLY ACRES						
RT. 4, BOX 213-D PROCTORVILLE, OHIO 45669-000 PARCEL-ID 18-070-1400.000	2.090	12,010 VALUE LISTED	14,100	and an				

OWNER'S NAME	TAX DISTRICT 18-ROME TWP-FAIRLAND DESCRIPTION		DECEMBER	01/20/	PAGE NO	2670	
MAILING ADDRESS	LAND IMPROVEMENTS TOTAL VALUE	TAXES CHARGED	DECEMBER	PENALTY JUNE TAXES	PENALTY TOTAL DELINQUENT	C.D. DATE	МЕМО
	2,090 12,010 14,100	THE REAL PROPERTY AND INCOME.					
NSHAW, MARIE BURNS T. 4 BOX 213C	-00-00 13 EARLY ACRES 0000.00A RES USE CODE 510	•••••••		••••••	••••••	•••••	
ROCTORVILLE, OHIO 45669 RCEL-ID 18-070-1500.000	1,170 9,710 10,880 HOMESITE VALUE LISTED BELOW 1,170 9,710 10,880						
DRICK, JIMMIE & SHARON D. T. 4 HERITAGE DR.	-00-00 14 EARLY ACRES	••••••		••••••			
ROCTORVILLE, OHIO 45669 RCEL-ID 18-070-1600.000	0000.00A RES USE CODE 500 00 00 00						
-25-88 TRNSF TO 18-070-160	0.000 HEDRICK, SHARON D. & TRAC						
DRICK, SHARON D. & TRACEY, M	-00-00 14 EARLY ACRES 0000.00A RES USE CODE 500	Rty Boy 212A	•••••	Rt 4	Boy 202A	•••••	
. 4 BOX 212A ROCTORVILLE, OHIO 45669 RCEL-ID 18-070-1600.000	1,010 00 1,010 HOMESITE VALUE LISTED BELOW	Proc. a Sharox D. Hedru	orer.	Pati	Boy 202A	7 1	OD
	0.000 HEDRICK, JIMMIE & SHARON	once on is, medere	er l	Richard	E Marian -	nuks	
DRICK, JIMMIE & SHARON D.	-00-00 15 EARLY ACRES 0000.00A RES USE CODE 510	••••••		•••••	••••••	•••••	
ROCTORVILLE, OHIO 45669 RCEL-ID 18-070-1700.000	00 00 00						
	0.000 HEDRICK, SHARON D. & TRAC						
DRICK, SHARON D. & TRACEY, M IE . 4 BOX 21 A	-00-00 15 EARLY ACRES 0000.00A RES USE CODE 510	Rt4 boy 2124 Prestourille					
CEL-ID 18-070-1700.000	1,010 11,700 12,710	Sharex Q. Hidr	QICI.	Palan d n	1. 7	00	
-25-88 TRNSF FROM 18-070-170	0.000 HEDRICK, JIMMIE & SHARON	Unwer is that	100	NICHARD G IY	arian tulk	S	
LISPIE, EDDIE D. & KAREN S. EDDIE & KAREN GILLESPIE		RT. 4 Box 212	Pritage Dri	••••••	••••••		
.0. BOX 217 ROCTORVILLE, OHIO RCEL-ID 18-070-1800.000	1,010 00 1,010	Richard E. 4 Ma	RIAN V. F	ulks —			
GNER BROS., CO. INC.	-00-00 17 EARLY ACRES	••••••	•••••	••••••	••••••	••••••	
50 W. 8TH ST. UNTINGTON, W. VA. RCEL-ID 18-071-0100.000	0000.00A RES USE CODE 500 1,010 00 1,010						
GNER BROS., CO. INC.	-00-00 18 EARLY ACRES 0000.00A RES USE CODE 510		•••••	•••••	••••••	•••••	
INTINCTON H VA	1,010 14,230 15,240						
AMS, RUSSELL L. & LISA R.	-00-00 19 EARLY ACRES	••••••	••••••	•••••	••••••		
		•					<u>)</u>
-					TAX YEAF	1988	
	LAWRENCE COUNTY RE TAX DISTRICT 18-ROME TWP-FAIRLAND	AL ESTATE TAXES AND SP	PECIAL ASSE	SSMENTS	189 INTEREST RATE PAGE NO		
OWNER'S NAME MAILING ADDRESS	DESCRIPTION LAND IMPROVEMENTS TOTAL VALUE	TAXES CHARGED	DECEMBER TAXES	PENALTY JUNE TAXES	PENALTY TOTAL DELINQUEN	C.D. DATE	МЕМО
013	0000.00A RES USE CODE 500	SERVER COLOR					
/O CITYFED MORTGAGE COMPANY TTM TAX DEPARTMENT O WARDER STREET PRINGFIELD, OHIO 45501	1,010 00 1,010 HOMESITE VALUE LISTED BELOW						
RCEL-ID 18-071-0300.000 AMS, RUSSELL L. & LISA R.	-00-00 20 EARLY ACRES		•••••	•••••	••••••	•••••	
013 /0 CITYFED MORTGAGE COMPANY	0000.00A RES USE CODE 510 1,010 14,960 15,970						
TTM TAX DEPARTMENT	11010 141300 131310						
PRINGFIELD, OHIO 45501 ARCEL-ID 18-071-0400.000						1 1	

30 WARDER STREET SPRINGFIELD, OHIO 45501				
ARCEL-ID 18-071-0400.000				
AVIDSON, MADGE	-00-00 21 EARLY ACRES 0000.00A RES USE CODE 5			
PARCEL-ID 18-071-0500.000	1,010 9,540 10,5 HOMESITE VALUE LISTED BELOW 1,010 9,540 10,5	50		
		•••••••••••••••••••••••••••••••••••••••		
RI. 4 BOX 213	0000.00A RESUSE CODE 5			
	1,010 9,240 10,2 HOMESITE VALUE LISTED BELOW 1,010 9,240 10,2	50		
	-00-00 23 EARLT ACKES			
006 C/O TICOR REALTY TAX SERVICE	1,050 9,780 10,8			
SUITE 245 WESTLAKE, OHIO 44145-5620	HOMESITE VALUE LISTED BELOW			
PARCEL-ID 18-071-0700.000			•••••••••••••••••••••••••••••••••••••••	
WHITED, JOHN E. RT. 4, BOX 213-B PROCTORVILLE, OHIO 45669-0000	0000.00A RES USE CODE	10		
PARCEL-ID 18-071-0800.000	HOMESITE VALUE LISTED BELOW	30		
WHITED, JOHN E. RT. 4, BOX 213-B	-00-00 25 EARLY ACRES			
RT. 4, BOX 213-B PROCTORVILLE, OHIO 45669-0000 PARCEL-ID 18-071-0900.000	810 00 8	10		
		••••		
	-00-00 26 EARLY ACRES 0000.00A RES USE CODE			
	1,050 00 1.0			
		••••		
P O BCX 111	-00-00 27 EARLY ACRES 0000.00A RES USE CODE	10		
PROCTORVILLE, OHIO PARCEL-ID 18-071-1100.000	1,090 18,800 19,	90		

OWNER'S NAME MAILING ADDRESS		DESCRIPTION	TAYER CHARGER	DECEMBER		HINE		GE NO 2672	
MAILING AUDRESS	LAND	IMPROVEMENTS TOTAL VALUE	TAXES CHARGED	TAXES	PENALTY	JUNE TAXES	PENALTY TOT DELING	OTAL C.D. IQUENT DATE	МЕМО
EARNS, MARJORIE J. P O BOX 111	-00-00 28 0000.00A	EARLY ACRES RES USE CODE 50	00						
PROCTORVILLE, OHIO ARCEL-ID 18-071-1200.000	790	00 79							
		ALUE LISTED BELOW							
ALLOWAY, CLINTON F. & CAROL S									
CO CLINTON F. GALLOWAY									
RCEL-ID 18-071-1300.000	1,090	00 1,09	10						
ALLOWAY, CLINTON F. & CAROL S	S -00-00 30	EARLY ACRES RES USE CODE 50							
RT. 4, BOX 213-A PROCTORVILLE, OHIO 45669	1.010		and the second second						
RCEL-ID 18-071-1400.000			10						
CKNEY, MICHAEL L AND LOIS AN	-00-00 31 0000.00A	EARLY ACRES RES USE CODE 50	00			•••••			
T. 4 BOX 213 AA PROCTORVILLE, OHIO 45669	1,080		Car Paul Mar Sec. 25. 1997						
RCEL-ID 18-071-1500.000									
2-09-88 20.31									
CKNEY, MICHAEL L AND LOIS AN		EARLY ACRES RES USE CODE 50	00						
ROCTORVILLE, OHIO 45669	1,090	00 1,09	90						
RCEL-ID 18-071-1600.000									
2-09-88 20.31									
CKNEY MICHAEL L. & LOIS ANN HESAPEAKE, OHIO 45619	-00-00 33 0000.00A	EARLY ACRES RES USE CODE 50	00						
RCEL-ID 18-071-1700.000	890	00 89	90						
2-09-88 28.79									
OKINS, FREDA A. . O. BOX 45	-00-00 34	EARLY ACRES RES USE CODE 50							
*.0. BOX 45 PROCTORVILLE, OHIO 45638 MRCEL-ID 18-071-1800.000	CONTRACTOR STORY	00 1,37	A REAL PROPERTY OF A REAL PROPERTY OF		A STATE OF				
RCEL-ID 18-071-1800.000									
KINS. EREDA A.	-00-00 35	EARLY ACRES RES USE CODE 50	sector of the se						
PROCTORVILLE, OHIO 45669		00 1,05							
INCEL-10 18-012-0100.000	Constanting of the								
RIGHT DANNY R. AND ANNA L. RT. 4 BOX 213A-1	-00-00 36 0000.00A	EARLY ACRES RES USE CODE 51							
PROCTORVILLE, OHIO 45669 ARCEL-ID 18-072-0200.000	1,050	12,370 13,42	20	RIST	12221				
			A THE ARE ARE A STATEMENTS						
JMPHREY, MILDRED L 006	-00-00 EAR								
e								•	
							TA	1988	
TAX RATE 00 A/R RED FACTOR 04.0546	LAWRENCE		TAND DUPLICATE OF REAL	D SPECIAL ASS	ESSMENTS	PERTY	INTEREST	AT RATE AGE NO 2673	
	TAX DISTRICT	18-ROME TWP-FAIRLAN		DECEMBER		JUNE			МЕМО
OWNER'S NAME MAILING ADDRESS	LAND	IMPROVEMENTS TOTAL VALUE	UE TAXES CHARGED	TAXES	PENALTY	TAXES	PENALTY TO	INQUENT DATE	IIIEIIIE
C/O TICOR REALTY TAX SERVICE	0000.00A	RES USE CODE 5	510						
24650 CENTER RIDGE RD.	640	9,410 10,0	AND						
WESTLAKE, OHIO 44145-56. ARCEL-ID 18-072-0300.000	ZOHOMESITE V	ALUE LISTED BELOW							
4-14-88 TRNSF FROM 18-072-03									
ETMCR FINANCIAL, INC.	-00-00 EA	ARLY ACRES							
006 C/O TICOR REALTY TAX SERVICE	LOT 37 W 3	U. F							

ARCEL-ID 18-072-0300.000		and the second second	And the second se				
2-29-87 TRNSF FROM 18-072-0300	0.000 ALIFF, BRYAN B. AND	SUSAN					
4-14-88 TRNSF TO 18-072-0300							
	-00-00 EARLY ACRES						
004	10T 37 W 30"						
C/O TICOR REALTY TAX SERVICE	0000.00A RES USE CODE	510			A. 3. 3. 193		
24650 CENTER RIDGE RD.	and the second						
SUITE 245 WESTLAKE, OHIO 44145-5620	10				And the second second		
PARCEL-ID 18-072-0300.000		No. 15 No. 10 No. 10 No.					
12-29-87 TRNSF TO 18-072-030	0.000 METMOR FINANCIAL, IN	.c.					
RIGHT DANNY R. AND ANNA L.	-00-00 E 20' UF LUI 3/		A STATE OF THE STATE OF				
RT. 4 BOX 213A-1	EARLY ACRES	500		2000			
incoronate and a second	0000.00A RES USE CODE						
PARCEL-ID 18-072-0301.000	400 00	400					
HUMPHRET, MILDRED L	-00-00 EARLY ACRES		ACREATE STREET				
HUMPHRET, MILDRED L ROUTE 4 BOX 212 F PROCTORVILLE, OHIO 45669	LOT 38 E 30'	500					
PROCTORVILLE, OHIO 45669		And the second sec					
PARCEL-ID 18-072-0400.000	640 00	640					
04-14-88 TRNSF FROM 18-072-040	A ANA METMOR FINANCIAL INC						
ALTER ADVANUE AND SUSAN K	A A A A A A A A A A A A A A A A A A A						
ALIFF, BRYAN B. AND SUSAN N.	LOT 38 E 30		CONSULT IN STREET				
C/O TICOR REALTY TAX SERVICE	0000.00A RES USE CODE	500		and the second second			
24650 CENTER RIDGE RD.	00 00	00					
SUITE 245 WESTLAKE, CHIO 44145-562	20						
PARCEL-ID 18-072-0400.000		and the second		ASSAR DE DE DE			
12-29-87 TRNSF TO 18-072-040	00.000 METMOR FINANCIAL INC						
METMCR FINANCIAL INC. 4050 WILSHIRE BLVD	-00-00 EARLY ACRES		ALCONT OF THE PARTY				
4050 WILSHIRE BLVD	LOT 38 E 30'			AND			
1		And the second second	ASIA AND AND AND AND AND AND AND AND AND AN				
		Contraction of the local division of the loc		A DECEMBER OF STREET		iii	ALC: NOT THE OWNER

Note - Note - State - S	OWNER'S NAME MAILING ADDRESS	DESCRIPTION LAND IMPROVEMENTS TO	OTAL VALUE TAXES CH	ARGED DECEMBER TAXES	PENALTY JUNE TAXES	PENALTY TOTA DELINOU	AL C.D. UENT DATE	МЕМО
Part Hards FARM 11-072-040,000         ALLES INATION 11-072-040,000         <	LOS ANGELES, CA 90010 ARCEL-ID 18-072-0400.000	0000.00A RES USE CO	DDE 500					
+-1-88         HASE F1         10-072-040-0.000         HAMPHET, MILORED L           LUSS MILLIAR MAR, E ALLER         NO00-00A         RES USE COLD STATUS         NO00-00A         RES USE COLD STATUS           MARCE ALLER MAR, E ALLER         NO00-00A         RES USE COLD STATUS         NO00-00A         RES USE COLD STATUS           MARCE ALLER MAR, E ALLER         NO00-00A         RES USE COLD STATUS         NO00-00A         RES USE COLD STATUS           MARCE ALLER MARCE MAR		00 00 0.000 ALIFF. BRYAN B.			A State of the sta			
LLSS # BLLIASIS PROCEEVILLES, DHIE 45607 PROCEEVILLES, DHIE 45607 P	К.		ACCOUNT OF TAXABLE AND A DESCRIPTION OF TAXABLE AND A DESCRIPTION OF TAXABLE AND A DESCRIPTION OF TAXABLE AND A					
CAC LEREASS, 1981 000 94.00 100.00 1	LLIS. WILLIALM M. & ALICE	-00-00 38 EARLY ACRES						
MAR C. K. M. R. ST. CKED 6, 12, 88     400     9, 0, 10     10, 0, 10       LLIS, MULLIAN N. K. ALLEC     0000,004     RES USE CODE 500       MORE C. M. M. R. ST. CKED 6, 12, 28     0000,004     RES USE CODE 500       MORE C. M. M. R. ST. CKED 6, 12, 28     0000,004     RES USE CODE 500       MORE C. M. M. R. ST. CKED 6, 12, 28     0000,004     RES USE CODE 500       MORE C. M. M. R. ST. CKED 6, 12, 28     0000,004     RES USE CODE 500       MORE C. M. M. R. ST. CKED 6, 12, 28     0000,004     RES USE CODE 500       MORE C. M. M. R. ST. CKED 6, 12, 28     0000,004     RES USE CODE 500       MORE C. M. M. R. ST. CKED 6, 12, 28     0000,004     RES USE CODE 500       MORE C. M. M. R. ST. CKED 6, 12, 20     0000,004     RES USE CODE 500       MORE C. M. M. R. ST. CKED 6, 12, 50     0000,004     RES USE CODE 500       MORE C. M. M. R. ST. CKED 6, 12, 50     0000,004     RES USE CODE 510       MARE C. M. M. R. ST. CKED 6, 12, 50     0000,004     RES USE CODE 510       MARE C. M. M. R. ST. CKED 6, 12, 50     0000,004     RES USE CODE 510       MARE C. M. M. R. ST. CKED 6, 12, 50     0000,004     RES USE CODE 510       MARE C. M. M. R. ST. CKED 6, 500     0000,004     RES USE CODE 510       MARE C. M. M. R. ST. CKED 6, 500     0000,004     RES USE CODE 510       MARE C. M. M. R. ST. CKED 6, 500     0000,004	C/O CREMEANS, JERI RT. 4 BOX 558	W 20'	DDE 510					
LLSS. MILLIAM 74. E ALLCE THE SUBJECTOR 101 0000000 MESUBLE CODE 300 FORCE TO BE SORTED 6 - 12 00 FORCE TO BE SORTED 6 - 12	BAD CK TAX RESTORED 4 12 88 ARCEL-ID 18-072-0401.000							
RT. 4. 062, 558       1.100       00       1.1050         MCCLUMMILLS, 1010       5.567       0.000.04       EALLY ACRES         MCCLUMMILLS, 1158       0.000.04       EALLY ACRES       0.000.04         MCCLUMMILLS, 0110       0.000.04       EALLY ACRES       0.000.010         MCCLUMMILLS, 0110       0.000.010       RESUSE CORE 500       0.000.010         MCCLUMMILLS, 0110       0.000.010       RESUSE CORE 510       0.000.010         MCCLUMMILLS, 0110       0.550       0.000.000       RESUSE CORE 510	LLIS, WILLIAM M. & ALICE C/O CREMEANS, JERI	-00-00 39 EARLY ACRES		••••••	••••••			
ARECE-10 18-072-050.000     0000-000     RES USE CODE 500       COLOR: LISIS IR 0 KODOLA     1.050     0     1.050       ARECE-10 18-072-050.000     1.050     0     1.050       UNDER, LISIS IR 0 KODOLA     1.050     0     1.050       PC. DOX 322 ISSN MODALA     1.050     0     1.050       PROCINCIN, CH.     1.050     0     1.050       PROCINCIN, CH.     1.050     0     1.050       PROCINCIN, CH.     N.F.2 ONEX 200     1.050     0       PROCINCIN, CH.     N.F.2 ONEX 200     1.050     0       PROCINCINLE, ONIO 45660     0000-00A     RES USE CODE 510       PROCINCINLLE, ONIO 45660-000     0000-00A     850       PROCINCINCILE, ONIO 45660-0000     0000-00A	RT. 4 BOX 558 PROCTORVILLE, OHIO 45669	1,050 00	1.050					
70     JEKELL KISER (NOT NOT NATURE)     0000.000     RES USE CODE 500       1.050     00     1.050       0000.001     1.050     00       1.050     00     1.050       0000.001     RES USE CODE 500       RECHTO 10-07-0700.000     1.050       0000.001     RES USE CODE 500       RECHTO 10-07-0700.000     1.050       0000.001     RES USE CODE 500       RECHTO 10-07-0700.000     1.050       0000.001     RES USE CODE 510       RECHTO 10-072-0000.000     890       990     9150     10.040       HORES YER     0000.000       890     9150     10.040       HORES YER VALUE     RES USE CODE 510       RECHTO 10-072-0901.000     890     9150       HORES YER     0000.000     890       WILL Y SUM 2012     0	ARCEL-ID 18-072-0500.000							
ARCEL-10       10-072-0600,000       10000 000       RES USE CODE 500         COUNTY ELEL KISER FOOTWORK L. KISER FRONTING, CK. RESUBLE ON CONTRACT       10.050       00       1,050         COUNTY ELEL KISER FOOTWORK, CK. RESUBLE ON CONTRACT       000-00 42       EARLY ACRES FOOTWORK CONTRACT       000-00 42         COUNTY ELEL KISER FOOTWORK CK. RESUBLE ON CONTRACT       000-00 42       EARLY ACRES FOOTWORK CONTRACT       000-00 42         COUNTY ELEL KISER FOOTWORK CK. RESUBLE ON CONTRACT       -00-00 42       EARLY ACRES FOOTWORK CONTRACT       000-00 42         COUNTY ELEL KISER FOOTWORK CK. RESUBLE CONTRACT       -00-00 43       EARLY ACRES FOOTWORK CONTRACT       0000-000         BOOD FOOT AD CONTRACT       -00-00 43       EARLY ACRES FOOTWORK CONTRACT       0000-000         BOOD FOOT AD CONTRACT       -00-00 43       EARLY ACRES FOOTWORK CONTRACT       0000-000         BOOD FOOT AD CONTRACT       -00-00 43       EARLY ACRES FOOTWORK CONTRACT       0000-000         FOOT AD CONTRACT       -00-00 43       EARLY ACRES FOOTWORK CONTRACT       0000-000         FOOT AD CONTRACT       -00-00 43       EARLY ACRES FOOTWORK CONTRACT       0000-000         FOOT AD CONTRACT       -00-00 43       EARLY ACRES FOOTWORK CONTRACT       0000-000         FOOT AD CONTRACT       -00-00 43       EARLY ACRES FOOTWORK CONTRACT       0000-00	/O JEWELL KISER P.C. BOX 332 1830 WOODLA	0000.00A RES USE CO	DDE 500					
LUNCH, LESLIE & BESSIE 0000-000 RESUSE CODE 500 1,050 00 1,050 ACCEL-10 18-072-0800.000 ACK MAKE PAGLEND 18-072-0800.000 ACK MAKE COMPT ACK ACK ACK ACK MAKE COMPT ACK ACK ACK ACK MAKE COMPT ACK ACK ACK ACK MAKE COMPT ACK ACK ACK ACK ACK ACK ACK ACK ACK ACK ACK ACK ACK ACK ACK ACK ACK ACK ACK AC	ARCEL-ID 18-072-0600.000							
IRGNUTUN, DP- ARCEL-TD 18-072-0700.000       1,050       00       1,050       00       1,050         MARK WIKE PROCTORVILLE, OHIO 45669       0000.000       RES USE CODE 500       0000.000       RES USE CODE 500         MUCLEY, SHARON L. NT. 4. DOX 212C       -00-00.42 EMRLY ACRES       -00-00.43 EMRLY ACRES       -00-00.43 EMRLY ACRES         MUCLEY, SHARON L. NT. 4. DOX 212C       -00-00.43 EMRLY ACRES       -00-00.43 EMRLY ACRES       -00-00.43 EMRLY ACRES         MUCLEY, SHARON L. NT. 4. DOX 212C       -00-00.43 EMRLY ACRES       -00-00.43 EMRLY ACRES       -00-00.43 EMRLY ACRES         MUCLEY, SHARON L. NT. 4. DOX 212C       -00-00.43 EMRLY ACRES       -00-00.43 EMRLY ACRES       -00-00.43 EMRLY ACRES         MUCLEY, SHARON L. NT. 4. DOX 212C       -00-00.43 EMRLY ACRES       -00-00.43 EMRLY ACRES       -00-00.43 EMRLY ACRES         MUCLEY, SHARON L. NT. 4. DOX 212C       -00-00.00       RES USE CODE 510       -00-00.00       -00-00.00         ARCEL-1D 18-072-0901.000       -00-00.00       RES USE CODE 500       -00-00.00       RES USE CODE 500         MUCLEY, SHARON L.       -00-00.00       RES USE CODE 500       -00-00.00       RES USE CODE 500         MICLEY, SHARON L.       -00-00.00       RES USE CODE 500       RECEVENCE       -00-00.00         MUCLEY, SHARON L.       -00-00.00       RES USE CODE 500       RECE	LONCH, LESLIE & BESSIE /0 JEWELL KISER	-00-00 41 EARLY ACRES			••••••	•••	****	
LACK MIKE       -00-00 42 EARLY ACRES         PROCTORVILLE, OHIO 45669       -000-00 A3 EARLY ACRES         PROCTORVILLE, OHIO 45669-000       -00-00 A3 EARLY ACRES         PROCTORVILLE, OHIO 45669-001       -00-00 A3 EARLY ACRES         PROCTORVILLE, OHIO 45669-000       -00-00 A3 EARLY ACRES         PROCTORVILLE, OHIO 45669-000       -00-00 A3 EARLY ACRES         PROCTORVILLE, OHIO 45669-0000       -00-00 A8 EARLY ACRES         PROCTORVILLE, OHIO 45669-0000       -00 -00 890         MAREEL-10 18-072-100.000       -00 -00 890         MAREEL-10 18-072-100.000       -00 -00 890         MAREEL-10 18-072-100.0000	IRONTON, OH.	1,050 00	1,050					
PROCTOR VILLE, ONIO 45669 MARCEL-10 18-072-0900.000 ARCEL-10 18-072-0900.000 B90 9.150 10,040 HOMESTIE VALUE LISTED BLOW B90 0.00 0.00 A RES USE CODE 510 ARCEL-10 18-072-0501.000 HOMESTIE VALUE LISTED BLOW B90 0.00 0.00 0.00 HOMESTIE VALUE HOMESTIE VALUE LISTED BLOW HOMESTIE VALUE LISTED BLOW HOM	LACK MIKE		DDF 500					
UDLEY, SHARON L.       -0-00 03 \$ EARLY ACRES         FROCTORVILLE, OHIO 45669-000       00 0, 9,150 10,040         BYO 0, 9,150 10,040       0000.00A KES USE CODE 510         BYO 0, 9,150 10,040       0000.00A KES USE CODE 510         BYO 0, 9,150 10,040       0000.00A KES USE CODE 510         BYO 0, 9,150 10,040       0000.00A KES USE CODE 510         BYO 0, 9,150 10,040       0000.00A KES USE CODE 510         BYO 0, 9,150 10,040       0000.00A KES USE CODE 510         BYO 0, 90,100 13,990 14,430       0000.00A KES USE CODE 500         BYO 0, 90,000 000       0000.00A KES USE CODE 500         BYO 0, 90,000 000       0000.00A KES USE CODE 500         BYO 0, 90,000 000       0000.00A KES USE CODE 500         BYO 0, 90,000       00000.00A KES USE CODE 500      <	PROCTORVILLE, OHIO 45669							
RT. 4. BDX 212C       W 1/2 ONLY         PROCTORVILLE, OHIO 45669-000       0000.000 NEES USE CODE 510         890       9,150       10,040         HOMESTIE VALUE LISTED BELOW       0000.00A       RES USE CODE 510       10,040         ARCEL-10 18-072-0901.000       -00-00 45 EARLY ACRES       0000.00A       14,430         UDLEY, SHARON L.       -00-00 44 EARLY ACRES       0000.00A       14,430         UDLEY, SHARON L.       -00-00 44 EARLY ACRES       0000.00A       14,430         UDLEY, SHARON L.       -00-00 44 EARLY ACRES       0000.00A       890       14,430         UDLEY, SHARON L.       -00-00 48 EARLY ACRES       0000.00A       14,430       14,430         UDLEY, SHARON L.       UNION ROME SUB SEMER ASSESSMEN       10000.00A       14,400       13,990       14,430         UDLEY, SHARON L.       UNION ROME SUB SEMER ASSESSMEN       101000       10000.00A       10000.00A       100000         TAX RATE.OO	UDLEY. SHARON L.							
HOMESTIF         VALUE LISTE DE DA M           890         9,150         10,040           890         9,150         10,040           890         9,150         10,040           890         9,150         10,040           890         9,150         10,040           B90         9,150         10,040           PLOCTORVILLE, OHIO         4569           ARCEL-ID 18-072-0901.000         440           440         13,990           440         13,990           440         13,990           440         13,990           440         13,990           440         13,990           440         13,990           440         13,990           440         13,990           440         13,990           400         390           0000.000         890           0000.000         890           0000.000         890           0000.000         890           0000.000         890           0000.000         890           0000.000         890           012001         10120010           012001         1012	RT. 4 BOX 212C PROCTORVILLE, OHIO 45669-000	W 1/2 ONLY	DDE 510					
LACK MIKE       -00-00 43 EARLY ACRES         P.O. BOX 298       -00-00 43 EARLY ACRES         P.O. BOX 298       -00-00 43 EARLY ACRES         POCOTORVILLE, ONIO 45669       -00-00 44 EARLY ACRES         UDLEY, SHARON L.       -00-00 44 EARLY ACRES         RT. 4, 80X 212C       -00-00 44 EARLY ACRES         OUDLEY, SHARON L.       -00-00 890         NUDLEY, SHARON L.       UNION RUME SUB SEMER ASSESSMEN         UDLEY, SHARON L.       UNION RUME SUB SEMER ASSESSMEN         UDLEY, SHARON L.       UNION RUME SUB SEMER ASSESSMEN         TAX RATE       GENERAL TAX LIST AND DUPLICAL OF REAL AND PUBLIC UTILITY PROPERTY         ARRED FACTOR 04.0546       LAWRENCE         TAX RATE       GENERAL TAX LIST AND DUPLICAL OF REAL AND PUBLIC UTILITY PROPERTY         MITHEREST RATE       DAGE MORE SUB 2617         OWNER'S NAME       OSCHUTY MEAL ESTATE TAXES AND SPECIAL ASSESSMENTS       01/20/9       TAX YEAR 1988         OWNER'S NAME       OSCHUTY MARCH DE OECOMITY       OVNER'S NAME       10/20/9       TAX YEAR 108.00		HOMESITE VALUE LISTED BE	ELOW					
P-O. BOX 298 PROCTORVILLE; OHID 45669 ARCEL-ID 18-072-0901.000 -00-00 44 EARLY ACRES 0000.00A RES USE CODE 510 -00-00 44 EARLY ACRES 0000.00A RES USE CODE 500 0000.00A RES USE SERER ASSESSMEN UDLEY, SHARON L. UNION RUME SUB SEKER ASSESSMEN UDLEY, SHARON L. TAX RATE OF AGR RED FACTOR 04.0546 CAMRENCE TAX DISTRICT DEPENDENT OF REAL AND PUBLIC UTILITY PROPERTY AGR RED FACTOR 04.0546 TAX RATE OF 04.0546 TAX RATE OF 04.0546 OWNERS NAME OWNERS NAME OWNERS NAME OWNERS NAME OWNERS NAME OWNERS NAME OUSCIPPION OWNERS NAME			10,040					
440         13,990         14,430           UULEY, SHAPON L.         -00-00 44         EARLY AGRES           NTL 4         B0X 212C         0000.00A         RES USE CODE 500           PROCTORVILLE, OHIO 45669-0000         890         00         890           ARCEL-10 18-072-1000.000         890         00         890           UULEY, SHARON L.         UNION ROME SUB SENER ASSESSMEN         00         890           UULEY, SHARON L.         UNION ROME SUB SENER ASSESSMEN         00         890           TAX RATE ON L.         UNION ROME SUB SENER ASSESSMEN         00         00         890           TAX RATE ON C.         UNION ROME SUB SENER ASSESSMEN         00         00         00         00           TAX RATE ON C.         UNION ROME SUB SENER ASSESSMEN         00         00         00         00         00           TAX RATE ON C.         UNION ROME SUB SENER ASSESSMEN         00 <td>P.O. BOX 298 PROCTORVILLE, OHIO 45669</td> <td>E 1/2 ONLY</td> <td>DDE 510</td> <td></td> <td></td> <td></td> <td></td> <td></td>	P.O. BOX 298 PROCTORVILLE, OHIO 45669	E 1/2 ONLY	DDE 510					
UDLEY, SHARON L. RT. 4 BOX 212C PROCTORVILLE, OHIO 45669-0000 ARCEL-ID 19-072-1000.000 890 UDLEY, SHARON L. UNION ROME SUB SEWER ASSESSMEN UDLEY, SHARON L. UNION ROME SUB SEWER ASSESSMEN TAX PARE TAX PARE TAX PARE TAX PARE TAX PARE TAX PARE TAX DISTRICT UDLEY, SHARON L. UNION ROME SUB SEWER ASSESSMENTS 01/20/89 TAX PARE TAX PARE TAX DISTRICT TAX PARE TAX DIST	ARCEL-ID 18-072-0901.000	440 13,990	14,430					
PROCTOR VILLE, OHIO 45669-0000 ARCEL-ID 18-072-1000.000 890 00 890 UDLEY, SHARON L. UNION ROME SUB SEWER ASSESSMEN UDLEY, SHARON L. UNION ROME SUB SEWER ASSESSMEN TAX RATE AN RATE AN RATE AN REC TAX RATE AN REC TAX RATE AN REC TAX RATE AN REC COUNTY REAL ESTATE TAXE OF REAL AND PUBLIC UTILITY PROPERTY TAX YEAR 1988 INTEREST RATE AN OISTRICT IB-ROME THP-FAIRLAND S.D. OWNER'S NAME DESCRIPTION TAX SCALABORD DESCRIPTION TAX S	UDLEY, SHARON L.	-00-00 44 EARLY ACRES			••••••	••••		
UDLEY, SHAR ON L. UNION ROME SUB SEWER ASSESSMEN TAX RATE TAX RATE AVR RED FACTOR 04.0546 OTH RED FACTOR 05.2538 AVR RED	PROCTORVILLE, OHIO 45669-0000	0						
TAX RATE     GENERAL TAX LIST AND DUPLICATION REAL ESTATE TAXES AND SPECIAL ASSESSMENTS     DI/20/89     TAX YEAR     1988       TAX RATE     TAX PARTE     GENERAL TAX LIST AND DUPLICATION REAL ESTATE TAXES AND SPECIAL ASSESSMENTS     DI/20/89     TAX YEAR     1988       OWNER'S NAME     DESCRIPTION     TAXES CHARGED     DECEMBER     PENALTY     TOTAL     C.D.     MEMO								
A/R RED FACTOR 04.0546 OTH RED FACTOR 05.2538 LAWRENCE TAX DISTRICT 18-ROME TWP-FAIRLAND S.D. INTEREST RATE DI/20/89 PAGE NO 2675 DESCRIPTION TAXES CHARGED DECEMBER PENALTY JUNE PENALTY STUNOUTING OT AND A DECEMBER DEVELOPMENT OF THE DESCRIPTION TAXES CHARGED DECEMBER DENALTY STUNOUTING OT A DECEMBER D								
A/R RED FACTOR 04.0546 OTH RED FACTOR 05.2538 LAWRENCE TAX DISTRICT 18-ROME TWP-FAIRLAND S.D. INTEREST RATE DI/20/89 PAGE NO 2675 DESCRIPTION TAXES CHARGED DECEMBER PENALTY JUNE PENALTY STUNOUTING OT AND A DECEMBER DEVELOPMENT OF THE DESCRIPTION TAXES CHARGED DECEMBER DENALTY STUNOUTING OT A DECEMBER D								
A/R RED FACTOR 04.0546 OTH RED FACTOR 05.2538 LAWRENCE TAX DISTRICT 18-ROME TWP-FAIRLAND S.D. INTEREST RATE DI/20/89 PAGE NO 2675 DESCRIPTION TAXES CHARGED DECEMBER PENALTY JUNE PENALTY STUNOUTING OT AND A DECEMBER DEVELOPMENT OF THE DESCRIPTION TAXES CHARGED DECEMBER DENALTY STUNOUTING OT A DECEMBER D								
A/R RED FACTOR 04.0546 OTH RED FACTOR 05.2538 LAWRENCE TAX DISTRICT 18-ROME TWP-FAIRLAND S.D. INTEREST RATE DI/20/89 PAGE NO 2675 DESCRIPTION TAXES CHARGED DECEMBER PENALTY JUNE PENALTY STUNOUTING OT AND A DECEMBER DEVELOPMENT OF THE DESCRIPTION TAXES CHARGED DECEMBER DENALTY STUNOUTING OT A DECEMBER D						La constante		
A/R RED FACTOR 04.0546 OTH RED FACTOR 05.2538  LAWRENCE TAX DISTRICT  LAWREN		OFNERAL				TAX	VEAD 1988	
OWNER'S NAME DESCRIPTION TAXES CHARGED DECEMBER PENALTY JUNE PENALTY TOTAL C.D. MEMO	A/R RED FACTOR 04.0546	LAWRENCE C	COUNTY REAL ESTATE TA		ESSMENTS	INTEREST F	RATE	
MAILING ADDRESS LAND IMPROVEMENTS TOTAL VALUE TAXES CHARGED TAXES FEMELY TAXES DELINQUENT DATE	OWNER'S NAME MAILING ADDRESS		OTAL VALUE TAXES C	HARGED DECEMBER TAXES	PENALTY JUNE TAXES	PENALTY TOT	TAL C.D. DUENT DATE	MEMO

•

.

.

•

-----

....

11

-1

 BIAS, JOHN M. & HESTER A.
 -00-00 QUAKER BOTTOM ORCHARD

 RT. 1 BOX 685
 SUB. DIV.

 PROCTORVILLE, OHIO 45669-000
 TRACT 1

 0001.85A
 RES USE CODE 510

 000
 00

 .

6

......

BIAS, JOHN M. & HESTER A. RT. 1 BOX 685 SUB DIV TRACT 1 LESS 1.83 BAL= DIV TRACT 1 LESS 1.83 BAL= DIV TRACT 1 LESS 1.83 BAL= DIV TRACT 1 LESS 1.83 BAL=

PROCTORVILLE, OHIO 45669-0000	0.02 RES USE CODE 510				
ARCEL-ID 18-072-1300.000	100 00 100				
8-30-88 SPLIT FROM 18-072-130	0.000 BIAS, JOHN M. & HESTER A.				
ARACON. TONY AND DELORES JUNE-	-00-00 QUACKER BOTTON ORCHARD				
HOPKINS ROUTE 1 BOX 685 A	SUB DIV TRACT 1 PT 1.83 ACRES RES USE CODE 510	THE SHE			
PROCTORVILLE, OHIO 45669 PARCEL-ID 18-072-1300.001					
	0.000 BIAS, JOHN M. & HESTER A.				
BIAS, JOHN M. & HESTER A.	-00-00 QUAKER BOTTOM ORCHARD SUB. DIV. TRACT 2 0001.00A RES USE CODE 510				
PARCEL-1D 18-072-1500.000	2,580 40,600 43,180 HOMESITE VALUE LISTED BELOW 2,580 40,600 43,180				
WANCE WALTTE I. & RHEABEL H.	-00-00 QUAKER BOTTOM ORCHARD				
RT. 1 BOX 683 PROCTORVILLE, OHIO 45669-000	SUB. DIV. TRACT 3 0001.00A RES USE CODE 511				
\$60,000 SALE ON 1/23/86 PARCEL-ID 18-072-1600.000	2,580 17,730 20,310 HOMESITE VALUE LISTED BELOW 2,580 17,730 20,310				
BLACK, DON B. & DORTHA T.	-00-00 QUAKER BOTTOM DRCHARD SUB. DIV. TRACT 4 0001.00A RES USE CODE 510				
PARCEL-ID 18-072-1700.000	2,580 11,670 14,250				
	E -00-00 QUAKER BOTTOM DRCHARD	••••••	••••		
L II RT. 2, BOX 485	0001.00A RES USE CODE 510				
PARCEL-ID 18-072-1800.000	2,580 10,280 12,860 HOMESITE VALUE LISTED BELOW				
				11	

.....

OWNER'S NAME MAILING ADDRESS	LAND IN	DESCRIPTION PROVEMENTS T	OTAL VALUE	TAXES CHARGED	DECEMBER	PENALTY	JUNE TAXES PER	NALTY TOTAL DELINQUENT	C.D.	мемо
	2.500							DELINQUENT	DATE	MEMO
	2,580	10,280	12,860			EUGAN RAS	The state in	COLUMN STREET		
2718 WASHINGTON BLVD.	-00-00 QUA SUB. DIV.	KER BOTTOM D	RCHARD RACT 6							
HUNTINGTON WV. 25705 PARCEL-ID 18-073-0100.000	0001.00A	RES USE C			-	-	_			
ANGLE 10 18-013-0100.000	2,580	8,910	11,490							
	HOMESITE VA	UE LISTED B 8,910	ELOW 11.490				1.2			
IMMERMAN, CTIS C.	UNION ROME S									
2718 WASHINGTON BLVD.	I	DD SEWER ASS	ESSMEN							
HUNTINGTON, WV ARCEL-ID 18-073-0100.222		RES USE C	ODE 500			-	-			
	00	00	00							
HEUVRONT, BRYON T. & MARY L.										
RT. 1 BCX 679	CT 7 LESS 0.	46A. BAL =0.5	4ACS.							
PROCTORVILLE, OHIO 45669 ARCEL-ID 18-073-0200.000		RES USE C	ODE 510							
	2,580	16,060	18,640							
CVA, FRANK JOSEPH STEPHEN, II & SANDRA JO	TRACT 7 0.2	M ORCHARD S. BACS.	D. PT.		The Statistics of					
RT. 1 BOX 679-B PROCTORVILLE, OHIO 45669		RES USE C	ODE 510							
ARCEL-ID 18-073-0200.001	1,010	16,290	17,300			-				
HEUVRONT, BYRON T. & MARY L. RT. 1 BOX 679	TRACT 7 0.2		D. PT.							
PROCTORVILLE, OHIO 45669 ARCEL-ID 18-073-0200.002		RES USE C	DDE 500						11	
ARCEL-10 18-015-0200.002	120	00	120							
								The Astronomy		
	QUAKER BOTTOL									
PROCTORVILLE, OHIO 45669	) 0.45ACS.					ALC: NO.				
ARCEL-ID 18-073-0300.000	1,450	21,580	23,030		Charles States	1000				
ARKA, THOMAS L & PATRICIA A RT 1 BOX 84	QUAKER BOTTO		D. PT	1. Moresci (199)						
PROCTORVILLE, OHIO 45669		RES USE C	ODE 511							
\$50,000 SALE, 5/20/83 ARCEL-ID 18-073-0300.001	1,450	15,890	17,340				Contraction of the	A REAL PROPERTY		
	QUAKER BOTTO									
PROCTORVILLE, OHIO 45669	TRACT 19 (LO	RES USE C								
ARCEL-ID 18-073-0300.002	1.450	00	1,450							
						1. 6. 1.1				
	QUAKER BOTTO		D. PT							
	TRACT 19 (LO .44ACS.	RES USE C			-	23262 E	3502.2	The second		
							Six and			
			-		1000000		Sector 1	Contraction of the		
				-						
							1 Jan - S		-	

OWNER'S NAME	DESCRIPTION	TAXES CHARGED	DECEMBER	PENALTY	JUNE	PENALTY	TOTAL	C.D. DATE	MEMO
MAILING ADDRESS	LAND IMPROVEMENTS TOTAL VALUE		TAKES		TARES		DEEINGOENT	UNIE	
ARCEL-ID 18-073-0300.003	1,450 00 1,450		and state			1.20			
BRAGG, RUSSELL J. & ATHA RT 1 BOX 644	QUAKER BOTTOM ORCHARD S.D. PT TRACT 19 (LOT 5 UNREC PLAT) 0								
PROCTORVILLE, OHIO 45669 EXEMPT SALE, 12/19/84	.45ACS. RES USE CODE 500								
PARCEL-ID 18-073-0300.004	1,450 00 1,450								
BRAGG, RUSSELL J. & ATHA	QUAKER BOTTOM ORCHARD S. D. PT								
RT 1 BOX 644 PROCTORVILLE, OHIO 45669	TRACT 19 (LOT 6 UNREC PLAT) 0 .44ACS. RES USE CODE 500		1000	PR III		1.73.1	r . Para		
EXEMPT SALE, 12/19/84 PARCEL-ID 18-073-0300.005	00 00 00		11-11-1			1			

RCEL-ID 18-073-0300.005		VINCENT EUCENE & M					13 1 1 1 1 1 1	
-26-88 TRNSF TO 18-073-030	0.005 PERKY,	VINCENT EUGENE & P						
RRY, VINCENT EUGENE & KATHY ISA LLIS DR. ROCTORVILLE, OHIO 45669	.44ACS.	RES USE CODE 500						
EXEMPT SALE, 12/19/84 RCEL-ID 18-073-0300.005	1,450	00 1,450						
-26-88 TRNSF FROM 18-073-030	0.005 BRAGG,	RUSSELL J. & ATHA						
AGG, RUSSELL J. & ATHA	QUAKER BOTTOM	DRCHARD S.D. PT	0.22 0300011		W.D.	RT. 4 F	U. Box SJ-A	
AGG, RUSSELL J. & ATHA TI BOX 644 PROCTORVILLE, OHIO 45669 EXEMPT SALE, 12/19/84 RCEL-ID 18-073-0300.006	.44ACS.	RES USE CODE 500	Vincent E + Kat	14 R. Per	RY	Joseph Y	4 Deborah L.	Pemberton -
								•••••
RKA, THOMAS L. & PATRICA A	QUAKER BOTTOM	DRCHARD S.D. PT 2 UNREC PLAT) 0. RES USE CODE 500						
RCEL-ID 18-073-0300.007	1,450	00 1,450						
RT. 1 BOX 644 PROCTORVILLE, CHIO 45669 ARCEL-ID 18-073-0300.008	QUAKER BOTTOM TRACT 19 (LOT .44ACS. 1,450		sap		perton			
RAGG, RUSSELL J. & ATHA RT. 1 BOX 644 PROCTORVILLE, OHIO 45669	QUAKER BOITOM TRACT 19 (LOT 0.44ACS.	ORCHARD S.D. PT. 9 UNREC. PLAT) RES USE CODE 500	R#3 Borroo.o. Kevin & Sheila Har	vey-				
ARCEL-ID 18-073-0300.009	1,450	00 1,450						
RAGG, RUSSELL J. & ATHA RT. 1 BOX 644 PROCTORVILLE, OHIO 45669 PARCEL-ID 18-073-0300.010	TRACT 19 (LOT	ORCHARD S.D. PT. 10 UNREC PLAT) RES USE CODE 510						
		al and a set		-				

OWNER'S NAME MAILING ADDRESS	LAND	DESCRIPTION IMPROVEMENTS		TAXES CHARGED	DECEMBER	PENALTY	JUNE	TOTAL		the second states
	CAND	IMPHOVEMENTS	TOTAL VALUE		TAXES	PENALIT	JUNE TAXES PE	ENALTY DELINQUENT	C.D. DATE	МЕМО
	1,450	00	1,450	Contraction of the second		Contraction of the				
ULKS, MYRTLE G.										
RT. 1 BOX 678	SUB. DIV.	AKER BOTTOM	TRACT 8	CONTRACTOR OF THE OWNER						
PROCTORVILLE, DHID ARCEL-ID 18-073-0400.000	0000.50A		CODE 511							1. 11. 2. 2. 2. 1.
		12,080 ALUE LISTED 12,080	13,370 BELOW 13,370							
CLTER, FREDERICK SR. & MILDRE	-00-00 QU	AKER BOTTOM	ORCHARD	••••••	••••••	••••••				
F.	SUB. DIV.	RES USE	TRACT 1			1990	1000			Contraction of the local division of the loc
PROCTORVILLE, OHIO 45669-0000 ARCEL-ID 18-073-0500.000		14,760								
	HOMESITE V. 6,800	ALUE LISTED 14,760	BELOW 21,560				The second			A STORES
ERKLEY, MICHAEL & HESTER	-00-00 QU	AKER BOTTOM		•••••••••••••••••••••••••••••••••••••••	•••••••	••••••	••••••	•••••	• • • • • •	
PROCICRVILLE, OH.	SD TRACT 1: 0000.28A		CODE 501		1.1.2.2.2.7	1962.2	REDUE	THE REAL PROPERTY		Contraction of
ARCEL-ID 18-073-0501.000	3 60	00	360							and the second sec
							Sa suan			
TEED, CTTIE JR. & VOLA R. 4 BCX 151	-00-00 QU. S.D. TRACT	AKER BOTTOM	ORCHARD					•••••		
		RES USE	CODE 501	100000000000000000000000000000000000000		Contractory of				
ANCEL-10 18-013-0502.000	3 60	00	360							
ATTERSCN, AGNES	-00-00 QU	AKER BOTTOM		•••••••••••••••••••••••••••••••	••••••	•••••••		•••••		The State of the
	S.D. TRACT 0000.55A		CODE 501							
ARCEL-ID 18-073-0503.000	720	00	720	NUT OF THE OWNER		1.	200000	and the second		
	120		120							
URCHAM, STEPHEN D. & DEBORAH			ORCHARD	•••••••••••••••••••••••••••••••••••••••		••••••	••••••	•••••	••••••	•
010	S.D. TRACT 0000.28A	13 PT. RES USE	CODE 501							
C/O BANCOHIO MORTGAGE COM. 51 NORTH HIGH STREET	360	00	360							
COLUMBUS, OHIO 43251 ARCEL-ID 18-073-0504.000										
ILLER, JAMES C. & DOROTHY	-00-00 QU	AKER BOTTOM	ORCHARD							-
RT. 4 BOX 180 PROCTORVILLE, OHIO 45669-0002	0002.50A	RES USE	CODE 511					and the second second		
	HOMESITE V.	13,170 ALUE LISTED	BELOW							
		13,170								
		AKER BOTTOM			1. S AL DA					
ARCEL-ID 18-073-0700.000	1,290	18,260	19,550							
	HOMESITE V	ALUE LISTED	BELOW	and the second s						A STATE STATE
					A STATE					
							1			
A/R RED FACTOR 04.0546	LAWRENCE		COUNTY R	AND DUPLICATE OF REAL	AND PUBLIC L	SSMENTS				•
OTH RED FACTOR 05.2538 T/	AX DISTRICT	18-ROME TH	P-FAIRLAND	S.D.			01/20/8		1	
OWNER'S NAME MAILING ADDRESS	LAND	DESCRIPTION	TOTAL VALUE	TAXES CHARGED	DECEMBER	PENALTY	JUNE TAXES	ENALTY TOTAL DELINQUEN	C.D. DATE	МЕМО
NALING ADDIESS	LAND	IMPHOVEMENTS	TOTAL VALUE					1000		
	1,290	18,260	19,550		71.000.000	CREASE PE	101.50			
EAD, DAN & DOTTIE		AKER BOTTO				••••••				
RT. 4 BOX 140	UNREC. PLA	T RES USE	LOT 1					19.00 M		
PROCTORVILLE, OHIO 45669 ARCEL-ID 18-073-0706.000					1.0.2					and the second second
	3,340	12,640	15,980				1			
	HOMESITE V	12,640	BELOW	and the second s	and the second se			and the second sec	1.1	A TRUE AND THE REAL PROPERTY OF

6 2,380 13,700 16,080 6

PARCEL-ID 18-073-0707.000		
D C BOY 518	RBOTTOM ORCHARD UNREC. PLAT 00 000.00A RES USE CODE 511 00 00 00 00	
17-05-88 TRNSF TU 10-013-010	18.000 ANDROST CHILDRAN	
ANDRUS, BARBARA S. ROUTE 4 BOX 136 PROCTORVILLE, OHIO 45669-000 PARCEL-ID 18-073-0708.000	-00-00 PT LTS 4-5 ONLY QUAKE RBOTTOM ORCHARD UNREC. PLAT 00 0000.00A RES USE CODE 511 3,060 16,130 19,190 HOMESITE VALUE LISTED BELOW 3,060 16,130 19,190 708.000 ROLLINS, EARL L. & PATTY	
SCARBERRY, LEO E. & RUDELLA J. RT. 1 BOX 675 PROCTORVILLE, OHIO 45669-000 PARCEL-ID 18-073-0800.000	0000.95A RES USE CODE STO	
FULKS, W. CCLEMAN & MYRTLE G. RT. 1 BOX 678 PROCTORVILLE, OHIO PARCEL-ID 18-073-0801.000	160 00 160	
	-00-00 QUAKER BOTTOM ORCHARD SUB. DIV. TRACT 1 0 0003.08A RES USE CODE 510 2,220 16,820 19,040 HOMESITE VALUE LISTED BELOW 2,220 16,820 19,040	
BOSTER, RUBY LEE RT. 4 BOX 194 PROCTORVILLE, OHIO PARCEL-ID 18-073-1000.000	-00-00 QUAKER BOTTOM ORCHARD SUB DIV. TRACT 1 0 0000.37A RES USE CODE 511 1,370 11,810 13,180	

TAX RATE 37:10	
A/R RED FACTOR	04.0546
OTH RED FACTOR	05.2538

.

6

6

4

C-23582

1076

-

6

LAWRENCE TAX DISTRICT

## GENERAL TAX LIST AND DUPLICATE OF REAL AND PUBLIC UTILITY PROPERTY COUNTY REAL ESTATE TAXES AND SPECIAL ASSESSMENTS

TAX YEAR 1988

OWNER'S NAME MAILING ADDRESS	LAND IM	DESCRIPTION PROVEMENTS TOT	AL VALUE	TAXES CHARGED	DECEMBER	PENALTY	JUNE	-	TOTAL	0.0	
		INOVEMENTS TOT	AL VALUE		TAXES	PENALTY	JUNE TAXES	PENALTY	DELINQUENT	C.D. DATE	MEMO
	and the state of the										
CAPPER, DONALD 0.6 OPAL	-00-00 000										
RT. 4 BCX 183	-00-00 QUA	TRA BUILDM URC	CT 1		COL CONTRACT						
PROCTORVILLE, OHIO	1 0001.26A	RES USE COD	E 510						Contraction in Color		
PARCEL-ID 18-073-1100.000		120 052 000	2 510								
	4,700	10,710	15,410		1 8 2 2 2 2	12101		1000	the second second		
	HOMESITE VA	LUE LISTED BEL	OW		Concerne city	And Stations				111	
	4,700	10,710	15,410		1000						
CHEETS, DAVID H & SUCAN C							-	-			
SHEETS, DAVID H. & SUSAN G. 063	-00-00 QUA	CER BOTTOM ORC	HARD								
RT. 4, BOX 165	3 0000 274	RES USE COD	CT 1								
PRUCIURVILLE, UNIU 45669	5 0000.21A	RES USE COD	E 599			1.5.1.1.1.1			2.6		
PARCEL-ID 18-073-1200.000	360	130	490		1. 1. 1. 1. 1. 1. 1.			10000	1.000		
	Sector Processing					1.6-1.6-1.7-1			210101	111	
									No. 10 Concerns		
PLUMLEY, EARL BERNARD &	-00-00 QUA	CER BOTTOM ORC	HARD						•••••		
					1 2				Contraction of		
RT. 4 BOX 156 PROCTORVILLE, OHIO 45669-000	P 0000.25A	RES USE COD	E 501						and the second		
		0.2			-						
1	360	00	360		121 2 3 18 BR	1000			A STATE OF THE OWNER		
					19/10 10 - 5 - 5 - 5 - 5 - 5 - 5 - 5 - 5 - 5 -			1 - 1 - 1			
MURPHY. GLENDENE	-00-00 OUM	ED BOTTON OBC	UADO		•••••						
RT. 4 BOX 158	SUB DIV	TDA	CT 1		1. 1. 1. 1. 1. 1.						
PROCTORVILLE, DHIO 45669	3 0000.13A	RES USE COD	E 501		11.1.1.1.1.1.1.1.1.1.1.1.1.1.1.1.1.1.1.1			A NOTES	ATTENDED OF		
PARCEL-ID 18-073-1400.000											
	200	00	200								
	122 200		10000					-	2		
DRANNED DOV C C CULA H											
ERAMMER, ROY C. & EULA M. RT. 4 BOX 160 KAISER ST	-00-00 QUAN	CER BOTTOM ORC	HARD								
PROCTORVILLE, OHIO 45669	3 0000 064	TRA									
PARCEL-ID 18-073-1500.000	5 0000.00A	RES USE CUD	501		1.20			1	Contraction of the local division of the loc	11	
	120	00	120		1. 1. 1. 1. 1. 1. 1. 1. 1. 1. 1. 1. 1. 1				CONTRACTOR OF		
			12.0					10000			
MURPHY, GLENDENE	-00-00 QUAN	ER BOTTOM SUB	DIV								
KI. 4 BUX 158	TRACT 13 PT							1	and the second se		
PROCTORVILLE, OHIO	0000.19A	RES USE COD	E 501		1						
PARCEL-ID 18-073-1600.000	220	00			1000000000			Contraction in the	ALC: NOT THE REAL PROPERTY OF	11	
	320	00	320			110/10/201		A State	LE-SAL CHANNEL		
									and the second		
EPLIN, MICHAEL D.	-00-00 LOT	6 UNRECORDED	PLAT			•••••		••••••			
063	50' X 110' (	INLY			1 1 1 1 1 1	3.15			10000		
RT. 4 BOX 138	0000.13A	RES USE COD	E 511		and the second second				a subject of		
PROCTORVILLE, OH. 45669						10.13					
PARCEL-ID 18-073-1700.000	1,130		10,310		CI IN THE REAL	-		-	-		
	HOMESITE VAL	UE LISTED BEL	OW		1947.2413				C - CALLER !!		
	1,130	9,180	10,310			-			-		
COX, PAT	-00-00 107	7 UNREC. PLAT				•••••			•••••		
		I UNKEL . PLAT								11	
063 RT. 4 BOX 138	0000-134	RES USE COD	E 500		C. MARIE	C. S. S. S. S.			a the state of the		
PROCTORVILLE, OH. 45669-000	0	1120 032 000							1000		
		00	1,130		and the second second			-	111		
		Letter and the second			1-11-1-1				1 4 12 1		
COX, PAT	UNION ROME SU	JB SEWER ASSES	SMEN			-			1230 612		
RT 4 BOX 138	I		-						NYA TE STATE		
PROCTORVILLE, OHIO 45669		RES USE COD	E 500		1.1.2.5				1 - 5 2 3	11	
					1						
	1914 BE 1					-					
									ALTER ALTER	111	



TAX RATE

20

A/R RED FACTOR 04.0546 OTH RED FACTOR 05.2538

OWNER'S NAME MAILING ADDRESS

PARCEL-ID 18-073-1701.222

........





C

C

0

0

6

٠

•

٠

6

•

.

.

.

٠

.

.

.

GENERAL TAX LIST AND DUPLICATION OF REAL AND PUBLIC UTILITY PROPERTY COUNTY REAL ESTATE TAXES AND SPECIAL ASSESSMENTS 18-ROME TWP-FAIRLAND S.D. 01/2 LAWRENCE 01/20/89 TAX DISTRICT

TAX YEAR 1988 INTEREST RATE PAGE NO 2681 TOTAL C.D. DATE PENALTY JUNE MEMO DECEMBER TAXES TAXES CHARGED PENALTY PROVEMENTS TOTAL VALUE 00 00 -00-00 LOT 2 UNREC PLAT 0000.17A RES USE CODE 500

CWSLEY, MARK A. & CARLA J. RT. 4 BOX 130 PROCTORVILLE, OHIC 45669 PARCEL-ID 18-073-1702.000 1,290 00 1,290 12-09-88 19.86 OWSLEY, MARK A. & CARLA J. RT. 4 BOX 130 PROCTORVILLE, OHIO 45669 PARCEL-ID 18-073-1703.000 -00-00 LOT 3 UNREC PLAT RES USE CODE 500 0000.17A 1,290 1,290 00

LAN

00

DESCRIPTION

AWRENCE FEDERAL SAVINGS & LOA	-00-00 QUAKER BOTTOM ORCHARD		
DONTON OUTO			
RONTON. OHIO	0000.01A COM USE CODE 401		
APCEL-ID 18-073-1704.000			
INCEL ID TO OID TO TO TO	110 00 110		
		••••••	
ALL LOUN ID	-00-00 QUAKER BUILUM UNCHAND		
O DAD KUTCU DD	SUB DIV. TRACT 2		
26416	1 0004.60A RES USE CODE 510		
ARCEL-ID 18-073-1800.000			
ARCEL-ID 18-013-1800.000	6,920 9,350 16,270		
	0,720 7,750		
		••••••	
	AND AN OWAKER BOTTOM ORCHARD		
ALL, JOHN JR. & GAIL E.	-00-00 QUAKER BOTTOM ORCHARD SUB.DIV. TR. 21 PT NE COR 55' 0000.264 RES USE CODE 510		
8 PARKVIEW DR.	SUB-DIV. IK. 21 FINE CODE 510		
PHILIPPI, W. VA. 20410 000	0000.26A RES USE CODE 510		
	1,810 15,830 17,640		
	1,810 15,650 11,610		
	CHARGE BOTTOM ORCHARD S.D TRAC		
ALL, MARGUERITE LIFE EST REM	QUAKER BUTTOM ORCHARD 3-D TRAC		
HALL, HARVEY A JR. ETAL	1 22 4.29 ACRES		
R. 4 BOX 368	RES USE CODE 511		
PRUCIURVILLE, UH.	20-330		
010051 10 10 071 0200 000	6,400 13,930 20,330		
and the second se	HOMESITE VALUE LISTED BELOW		
	WEATEL		
02-03-88 CMBN FROM 18-074-030	0.000 HALL, MARGUERITEL		
02-03-88 CMBN FROM 18-074-030	2.001 HALL, MARGUERITE L.		
	CO-DO CUAKER BOTTOM DRCHARD		
HALL . MARGUERITE L. LIFE EST.	-00-00 CUAKER BOTTOM ORCHARD		
P. 4 BOX 368	SUB. DIV. TRACI 2		
PROCTORVILLE. OH.	2 0004.24A RES USE CODE 511		
PARCEI-ID 18-074-0300.000	00		
ANGLE TO TO ST. OFFICE	-00-00 CUARER BUTTOR TRACT 2 SUB. DIV. TRACT 2 2 0004.24A RES USE CODE 511 00 00 00 00 00		
02-03-88 TRNSF TO 18-074-030	0.000 HALL, MARGUERTIE L		
a succession of the second			
	AND ON OWAKER BOTTOM ORCHARD		
HALL MARGUERTLE L	-00-00 QUAKER BOTTOM ORCHARD		
P 4 BOX 368	SUB. DIV. TRACI 2		
PROCTORVILLE. OH.	-00-00 QUAKER BOTTOM ORCHARD SUB. DIV. TRACT 2 2 0004.24A RES USE CODE 511		
PARCEL-ID 18-074-0300.000			
ARCEL-ID IC OIT OSCOLOS			

MAILING ADDRESS	LAND IMPROVEMENTS TOTAL VALUE	TAXES CHARGED	DECEMBER	PENALTY	JUNE TAXES PENAL	DELINQUENT	C.D.	MEMO
	00 00 00					DELINGUENT	DATE	MEMO
ESI.	0.000 HALL, MARGUERITE L. LIFE							
2-03-88 CMBN TO 18-074-0300	a series of the second of the second s							
ALL, HARVEY A. JR. & CLARICE	-00-00 PT TR 22							
RT. 4 BOX 368 PROCTORVILLE, OHIO	0000.36A RES USE CODE 511							
	1,130 22,050 23,180 HOMESITE VALUE LISTED BELOW 1,130 22,050 23,180							
ALL, REBECCA S.	QUAKER BOTTOM ORCHARCD SUB DID							
	V TRACT 22 LESS 0.05 BAL 0.21A CS RES USE CODE 500							
	1,170 00 1,170							
ALL, MARGUERITE L.	QUAKER BOTTOM ORCHARD S.D. TRA			••••••				
RT. 4 BOX 368 PROCTORVILLE, OHIO 45669	CT 22 PT 0.05ACS RES USE CODE 500							
ARCEL-ID 18-074-0302.001	00 00 00							
LARICE I.	2.000 HALL, HARVEY A. JR. AND C							
2-03-88 CMBN TO 18-074-0300	.000 HALL, MARGUERTIE L							
AILEY, CLARENCE & ANITA &	-00-00 QUAKER BOTTOM ORCHARD							
ELPHREY, HARRY & JUDY R. 3 3	SUB. DIV. TRACT 2 3 0001.84A RES USE CODE 500							
PROCTORVILLE, OHIO	3,460 00 3,460							
010	-00-00 QUAKER BOTTOM ORCHARD SUB DIV TRACK 23 E 1/2							
51 NORTH HIGH STREET	0000.53A RES USE CODE 511							
COLUMBUS, OHIO 43251 ARCEL-ID 18-074-0401.000	2,010 13,900 15,910							
OME TOWNSHIP OF OHIO TRUSTEES	-00-00 QUAKER BOTTOM ORCHARD						•••••	
PROCTORVILLE, DHIO ARCEL-ID 18-074-0402.000	SUB DIV TRACT 23 E 1/2PT 0000.06A USE CODE 630							
	350 00 350							
UITER, HELEN								
	-00-00 QUAKER BOTTOM ORCHARD SUB.DIV. TR. 15 PT. 180' ON 0001.35A RES USE CODE 511						11	
ARCEL-ID 18-074-0600.000	6,200 11,540 17,740							
	6,200 11,540 17,740 HOMESITE VALUE LISTED BELOW 6,200 11,540 17,740							a contraint
ILLER HELEN L	-00-00 QUAKER BOTTOM ORCHARD		• • • • • • • • • • • • • • • • • • • •				•••••	
KAISER ST.	SUB.DIV. TR. 15 PT S PT. 75' 0000.31A RES USE CODE 510		127.16				11	
	under an							
								-
TAX RATE 00 A/R RED FACTOR 04.0546	GENERAL TAX LIST AN LAWRENCE COUNTY REA	ND DUPLICA OF REAL	AND PUBLIC	UTILITY PROP	ERTY	TAX YEAR		
OTH RED FACTOR 05.2538 T/	AX DISTRICT 18-ROME TWP-FAIRLAND S			Johnan	01/20/89			
OWNER'S NAME MAILING ADDRESS	DESCRIPTION LAND IMPROVEMENTS TOTAL VALUE	TAXES CHARGED	DECEMBER TAXES	PENALTY	JUNE TAXES	ALTY TOTAL DELINQUENT	C.D. DATE	
ARCEL-ID 18-074-0700.000	2,050 13,140 15,190							
	HOMESITE VALUE LISTED BELOW 2,050 13,140 15,190			A				
	-00-00 1 FEURT SUBDIVISION		••••••					•
RT. 4 BCX 130 PROCTORVILLE, OHIO 45669	0000.00A RES USE CODE 510							
ARCEL-ID 18-074-0900.000	3,260 14,830 18,090 HOMESITE VALUE LISTED BELOW							
	3,260 14,830 18,090							
2-09-88 270.80						and the second se	and the second	

.

6	12-09-88 270.80	3,260 14,830 18,090	 	 	 
6	OWSLEY, MARK A. & CARLA J. RT. 4 BOX 130 PROCTORVILLE, OHIO 45669 PARCEL-ID 18-074-1000.000	-00-00 2 FEURT SUBDIVISION 0000.00A RES USE CODE 500 1,930 00 1,930			

ARCEL ID IS ON ISSUES				A	
2-09-88 29.72					
ALYER, PAUL E. & BETTY J.	-00-00 5 FEURT SD LESS 159.2 1X230' E PT THIS LOT NOW 159	59			
RT. 4 BOX 113 PROCTORVILLE, OH. 45669-000. ARCEL-ID 18-074-1100.000	. 0000.00A RES USE CODE 5	510			
	3,830 10,570 14,4 HOMESITE VALUE LISTED BELOW				
	3,830 10,570 14,4	+00			
EADMON, K. W.	-00-00 FEURI SD LUI D L FI				
RT. 3 BUX 409A PROCTORVILLE; OH. 45669-000 PARCEL-ID 18-074-1101.000	0000.00A RESUSE CODE S				
	610 00 6				
	-00-00 FEURT SD LOT 5 F PT		•••••		
COLLINS, EARL L. & PAILY R.	-00-00 FEORI 30 LOI >				
0 0 004 510	1620 SQ FT ONLY 0000.00A RES USE CODE 5				
PARCEL-ID 18-074-1102.000		00			
07-05-88 TRNSF TO 18-074-1102	12.000 ANDRUS, BARBARA S.	00			
ANDRUS, BARBARA S.	-00-00 FEURT SD LOT 5 E PT				
ROUTE 4 BOX 136	1620 SQ FT ONLY	501			
PROCTORVILLE, OHIO 45669-000	0000.00A RES USE CODE 5	501			
PARCEL-1D 18-074-1102.000	480 00 4				
07-05-88 TRNSF FROM 18-074-110	02.000 ROLLINS, EARL L. & PAT	TTY			
PORTER, SHERMAN & PHYLLIS	-00-00 6 FEURT SUB DIV				
068	0000.00A RES USE CODE	510			
C/O FLEET FUNDING CORP. TAX DEPT	2,980 12,600 15,5				
P. D. DRAWER F 20 FLORENCE, SD. CAROL 29051		,580			
PARCEL-ID 18-074-1200.000			•••••		i in an and a start
MITCHEM, ALBERT E. & LEORA MAE RT. 4 BOX 128	E -00-00 10 FEURT SUBDIVISION 0000.00A RES USE CODE				
				A COLOR OF COLOR OF COLOR	

OWNER'S NAME MAILING ADDRESS	LAND	DESCRIPTION MPROVEMENTS TOTAL VALUE	TAXES CHARGED	DECEMBER TAXES	PENALTY	JUNE	PENALTY		C.D. DATE	мемо
ROCTORVILLE, OHIO 45669-000	0							LINGOLNI		
RCEL-1D 18-074-1300.000	2,980	14,870 17,850			and the second		1			
	2,980	LUE LISTED BELOW 14,870 17,850								
SLEY, MARK A. & CARLA J. T. 4 BOX 130		EURT RE-SUBDIVISIO		••••••	••••••		••••••			
ROCTORVILLE, DHIO 45669 RCEL-ID 18-074-1500.000	A00.000	RES USE CODE 500								
	1,330	00 1,330					1000			
-09-88 20.47				New York						
CK, ARLIE V. & ELIZABETH T. 4 BOX110		EURT RE-SUBDIVISIO	••••••••••••••••••••••••	•••••				••••••		
ROCTORVILLE, OHIO 45669 RCEL-ID 18-074-1600.000	A00.0000	RES USE CODE 510								
	1,330	10,400 11,730 LUE LISTED BELOW								
	1,330	10,400 11,730						1		
CK, ARLIE V. & ELIZABETH T.4 BOX 110		EURT RE-SUBDIVISIO	•••••••	••••••	•••••			••••••		
ROCTORVILLE, OHIO 45669-000 RCEL-ID 18-074-1700.000	A00.0000	RES USE CODE 500								
NOLE 10 10-014-1100.000	1,330	00 1,330						ALS PS		
T. 4 BCX 114	CORT RE-SUB	RES USE CODE 510						Real Street		
ROCTORVILLE, OHIO 45669 RCEL-ID 18-074-1800.000	1,330	12,900 14,230								
		LUE LISTED BELOW 12,900 14,230			13.00					
LLS, JAMES E. LIFE ESTATE & N		EURT RE-SUBDIVISIO	••••••	••••••	••••••	••••••	••••••	•••••	• • • • • • •	
HOLS, M. & WALLS, TERRY. REM T. 4 BOX 120	N 0000.00A	RES USE CODE 510			1220					
ROCTORVILLE, OHIO RCEL-ID 18-075-0100.000	1,770	11,880 13,650								
		LUE LISTED BELOW 11,880 13,650								
LLS, TERRY J.	-00-00 F F	EURT RE-SUBDIVISIO	••••••	••••••	••••••	••••••	••••••	•••••	•••••	
T. 4 BOX 129-C ROCTORVILLE, DHIO 45669	0000.00A	RES USE CODE 510					1000			
RCEL-ID 18-075-0200.000	1,770	16,080 17,850								
	N	EURT RE-SUBDIVISIO								
RCEL-ID 18-075-0300.000	A00.0000	RES USE CODE 510						10 3 10		
	HOMESITE VA	13,600 15,370 LUE LISTED BELOW								
		13,600 15,370								
BERTS, LOGAN AND BEATRICE T. 3	E 60' X 100	EURT RE-SUBDIV								
ROCTORVILLE, OHIO 45669-000 RCEL-ID 18-075-0400.000	0000.00A	RES USE CODE 500				(START				
-							3/10			
									-	
	1 - 4-21		ND DUPLICA OF REAL					TAX YEAR	1988	
A/R RED FACTOR 04.0546 OTH RED FACTOR 05.2538	LAWRENCE TAX DISTRICT	COUNTY RE	AL ESTATE TAXES AND S S.D.	PECIAL ASSE	SSMENTS	01/20		PAGE NO	2685	
OWNER'S NAME	1910.05.00	DESCRIPTION	TAXES CHARGED	DECEMBER	PENALTY	JUNE	PENALTY		C.D. DATE	MEMO
MAILING ADDRESS	LAND	MPROVEMENTS TOTAL VALUE		TAKES		TIOLES				
	2,140	00 2,140								
UNT, RONALD PAUL RT.4 BOX 127	SW COR 30"	FEURT RE SUB DIV X 130' ONLY	11			1.		To Market		
PROCTORVILLE, OHIO 45669-000 ARCEL-ID 18-075-0401.000	0000.00A	RES USE CODE 511	0	05						
	720	20,910 21,630	Ronald Paul & R	ose Marie	Hunl	1.1.1.1.1				
		FEURT RE-SUBDIV	pt.Cl. Tamara Ross —			••••••				
DSS, MARC & TAMARA		0'X130' ONLY	, 11						1 1	

DT 2	-00-00 I FEURT RE-SUBDIV E 60' X 100' ONLY 0000.00A RES USE CODE 500	
ARCEL-10 18-013-0300.000	1,050 00 1,050	
RT.4 BOX 127 PROCTORVILLE, OHIO 45669-000 PARCEL-ID 18-075-0501.000	-00-00 I FEURT RE SUB DIV W 60' X 130' ONLY 0000.00A RES USE CODE 500 1,450 00 1,450	RONING (aut 4 files files)
	-00-00 I FEURT RE-SUBDIV MID PT 60' X 130' DNLY 0000.00A RES USE CODE 500 2,170 00 2,170	Tamara Ross - RONALD Paul & Rose Marie Hurit -
		······································
MAYS, JAMES EDWARD & PHYLLIS RT. 2 BOX 230 PROCTCRVILLE, OHIO 45669	-00-00 1 L. & M. PARAVY SUB. 0000.00A RES USE CODE 510	
PARCEL-ID 18-075-0700.000	2,220 14,560 16,780 HOMESITE VALUE LISTED BELOW 2,220 14,560 16,780	
		· · · · · · · · · · · · · · · · · · ·
C/D JAMES E. MAYO	-00-00 L L. & M. PARAVY SUB. 0000.00A RES USE CODE 510	
PROCTORVILLE, OHIO 45669-000 PARCEL-ID 18-075-0700.000	0 00 00 00	
08-22-88 TRNSF TO 18-075-070	0.000 MAYS, JAMES EDWARD & PHY	
	-00-00 2 L. E. M. PARAVY SUD.	
P.G. BOX 607	0000.00A RES USE CODE 520	
PROCTORVILLE, OHIO PARCEL-ID 18-075-0800.000	1,770 9,810 11,580 HOMESITE VALUE LISTED BELOW 1,770 9,810 11,580	
	C.L. Charles and a straight and a straight and a straight and a straight a st	

ATTM TAX DEPARTMENT 30 WARDER STREET SPRINGFIELD, OHIO 45501 ARCEL-ID 18-075-0900.000 HAFER, JANE H. 1117 10TH AVE HUNTINGTON, W. VA 25701 ARCEL-ID 18-075-1000.000	0000.00A RES USE CODE 510 1,890 8,180 10,070 HOMESITE VALUE LISTED BELOW 1,890 8,180 10,070		DECEMBER		TAXES PENAL	DELINQUENT	C.D. MEMO
CORE, ROSS KENDALL & MARY LOU 013 C/O CITYFED MORTGAGE COMPANY ATTM TAX DEPARTMENT 30 WARDER STREET SPRINGFIELD, OHIO 45501 ARGEL-ID 18-075-0900.000 HAFER, JANE H. 1117 10TH AVE HUNTINGTON, W. VA 25701 ARGEL-ID 18-075-1000.000	0000.00A RES USE CODE 510 1,890 8,180 10,070 HOMESITE VALUE LISTED BELOW 1,890 8,180 10,070	••••••	•••••	••••••••			
C/O CITYFED MORTGAGE COMPANY ATTM TAX DEPARTMENT 30 WARDER STREET SPRINGFIELD, OH IO 45501 ARCEL-ID 18-075-0900.000 HAFER, JANE H. 1117 10TH AVE HUNTINGTON, W. VA 25701 ARCEL-ID 18-075-1000.000	1,890 8,180 10,070 HOMESITE VALUE LISTED BELOW 1,890 8,180 10,070						
30 WARDER STREET SPRINGFIELD, OH IO 45501 ARCEL-ID 18-075-0900.000 HAFER, JANE H. 1117 10TH AVE HUNTINGTON, W. VA 25701 ARCEL-ID 18-075-1000.000	HOMESITE VALUE LISTED BELOW 1,890 8,180 10,070						
ARCEL-ID 18-075-0900.000 HAFER, JANE H. L117 10TH AVE HUNTINGTON, W. VA 25701 ARCEL-ID 18-075-1000.000							
HAFER, JANE H. 1117 10TH AVE HUNTINGTON, W. VA 25701 ARCEL-ID 18-075-1000.000							
ARCEL-ID 18-075-1000.000	-00-00 4 L. & M. PARAVY SUB. 0000.00A RES USE CODE 520	••••••		••••••	•••••		•••••
	1,410 14,670 16,080						
L13204 MCKINLEY	-00-00 5 L. & M. PARAVY SUB. 0000.00A RES USE CODE 520						•••••
AYLOR, MICHIGAN 48180 ARCEL-ID 18-075-1100.000	1,410 14,900 16,310						
RT 2 BOX 110 A	-00-00 6 L. & M. PARAVY SUB. 0000.00A RES USE CODE 599						
AMLIN W.VA. 25523 ARCEL-ID 18-075-1200.000	1,410 70 1,480						
IOMAS, CORA							
RT. 4 GARNET ST. PROCTORVILLE, OHIO 45669-0000	-00-00 7 L. & M. PARAVY SUB. 0000.00A RES USE CODE 510						
RCEL-ID 18-075-1300.000	1,650 9,040 10,690 HOMESITE VALUE LISTED BELOW						
	1,650 9,040 10,690						
ARLTON, PERRY C. & ELIZABETH .D. 4, BOX 116	-00-00 8 L. & M. PARAVY SUB. 0000.00A RES USE CODE 599						
ROCTORVILLE, OHIO 45669-0000 RCEL-ID 18-075-1400.000			1.1.1.1.1.1.1	1000			
HARLTON, PERRY C. & ELIZABETH	-00-00 9 L. & M. PARAVY SUB. 0000.00A RES USE CODE 510						
.D. 4, BOX 116 ROCTORVILLE, OHIO 45669-0000	1,650 15,330 16,980						
ARCEL-1D 18-075-1500.000	HOMESITE VALUE LISTED BELOW 1,650 15,330 16,980		13.000				
AS, DEBBIE SUE	-00-00 10 L. & M. PARAVY SUB	••••••	•••••	•••••	•••••	•••	
RT. 4 BOX 119 PROCTORVILLE, OHIO 45669	0000.00A RES USE CODE 510						
ARCEL-ID 18-075-1600.000	1,650 20,090 21,740					- ( ( ''''')	
	HDMESITE VALUE LISTED BELOW 1,650 20,090 21,740		1.2.16			R DRUTT	
ENSLEY, ROGER CRAIG	-00-00 11 L. & M. PARAVY SUB						
013 C/O CITYFED MORTGAGE COMPANY	0000.00A RES USE CODE 520						
ATTM TAX DEPARTMENT 30 WARDER STREET	1,650 16,090 17,740						
SPRINGFIELD, OHIO 45501 ARCEL-ID 18-075-1700.000	HOMESITE VALUE LISTED BELOW 1,650 16,090 17,740						
						1 1 1 1 1	
					and a second		
		-					
							~
TAX RATE A TOTOR 04.0546		AND DUPLICATE OF REAL A				TAX YEAR INTEREST RATE	-
	AX DISTRICT 18-ROME TWP-FAIRLAND	S.D.			01/20/89	PAGE NO	
OWNER'S NAME MAILING ADDRESS	DESCRIPTION LAND IMPROVEMENTS TOTAL VALUE	TAXES CHARGED	DECEMBER TAXES	PENALTY	JUNE TAXES PENAL	LTY TOTAL DELINQUENT	C.D. MEMO
			1				
CARBERRY, WALTER R. JR. &	-00-00 12 L. & M. PARAVY SUB		000000810000				
CARBERRY, OWETA S.	0000.00A RES USE CODE 510	RHH 123 Gaine Proc. D	i i uo	7			
C/O TICOR REALTY TAX SERVICE 24650 CENTER RIDGE RD.	1,650 15,190 16,840						
WESTLAKE, OHIO 44145-5620	HOMESITE VALUE LISTED BELOW D 1,650 15,190 16,840						
ARCEL-ID 18-075-1800.000				1 marian	and and the second	110110000000000	
	-00-00 H A A A A A A A A A A A A A A A A A A						
HITLEY, JIMMY & CAROLE	-00-00 13 L. & M. PARAVY SUB 0000.00A RES USE CODE 510	1					

	HOMESITE VALUE LISTED BELOW 1,650 7,480 9,130		 	
URLEY, PAUL E. & MYRTLE RT. 4 BOX 127 A	-00-00 14 L. & M. PARAVY SUB			
PROCTORVILLE, UHIO 45669 ARCEL-ID 18-076-0200.000	0000.00A RES USE CODE 500	No La Contra State		
	1,650 00 1,650		 	
URLEY, PAUL E. & MYRTLE	-00-00 15 L. & M. PARAVY SUB			
/O PAUL E. TURLEY RT. 4 BOX 127 A PROCTORVILLE, OHIO 45669	0000.00A RES USE CODE 510			
ARCEL-ID 18-076-0300.000	1,650 20,110 21,760 HOMESITE VALUE LISTED BELOW 1,650 20,110 21,760			
URLEY, PAUL E. & MYRTLE	-00-00 16 L. & M. PARAVY SUB			
RT. 4 BOX 127 A	0000.00A RES USE CODE 500 1,650 00 1,650			
	1,650 00 1,650		 •••••	
RT. 4 BOX 66	-00-00 17 L. & M. PARAVY SUB			
PROCTORVILLE OHIO 45669	0000.00A RES USE CODE 500 1,650 00 1,650			
ELLIS, DON & FREDA RT. 4 BOX 375	0000.00A RES USE CODE 510			
PROCTORVILLE, DH. 45669-000 PARCEL-ID 18-076-0700.000	5,270 11,640 16,910 HOMESITE VALUE LISTED BELOW 5,270 11,640 16,910		 	
BOGGS, MARTHA M. RT. 4 BOX 90	-00-00 2 HARRY ELLIS SUBDIV. 0000.00A RES USE CODE 510			
PROCTORVILLE, OHIO PARCEL-ID 18-076-0800.000	1,570 5,020 6,590 HOMESITE VALUE LISTED BELOW 1,570 5,020 6,590			
ZUFALL, CLARA	-00-00 3 HARRY ELLIS SUBDIV.			

	TAX DISTRICT		REAL ESTATE TAXES AN	O SPECIAL ASSES		20/89 INTEREST R/ PAGE	NO 2688
OWNER'S NAME MAILING ADDRESS	LAND	DESCRIPTION IMPROVEMENTS TOTAL VALUE	UE TAXES CHARGED	DECEMBER	PENALTY JUNE TAXES	TOTAL	CO
RT. 4 BOX 88 PROCTORVILLE, OHIO 45669-000	A00.0000	RES USE CODE 5	510				
PARCEL-ID 18-076-0900.000	HOMESITE V	4,380 5,2 ALUE LISTED BELOW					
FULLER, JCHN CHARLES & REBA KA	880	4,380 5,2	and the second				
002 ELLIS DR.	0000.00A	RES USE CODE 5	500				
PROCTORVILLE, OHIO PARCEL-ID 18-076-1000.000	1,570	00 1,5	570		1011		
FULLER, JOHN CHARLES & REBA KA Y	-00-00 5 0000.00A	HARRY ELLIS SUBDIV. RES USE CODE	510	••••	•••••	••••	
002 ELLIS DRIVE PROCTORVILLE, OHIO 45669 PARCEL-ID 18-076-1100.000	1,570	8,980 10,5 ALUE LISTED BELOW 8,980 10,5	550				
		SUB SEWER ASSESSMEN		••••	••••••	••••	••••
PROCTORVILLE, OHIO 45669 PARCEL-ID 18-076-1100.222		RES USE CODE	500				
	00	00	00			14 100	
HOSEY, DAVID LEE & PEGGY	-00-00 6	HARRY ELLIS SUBDIV					
ELLIS DRIVE PROCTORVILLE, DHIO 45669	0000.00A	RES USE CODE 5	510			and the second	
PARCEL-ID 18-076-1200.000		10,040 11,6 ALUE LISTED BELOW 10,040 11,6					
NEW, JENNY S.	-00-00 7	HARRY ELLIS SUBDIV.		•••••	•••••	•••••	••••••••
020 RT. 1, ELLIS DR.	A00.0000						
PROCTORVILLE, OHIO PARCEL-ID 18-076-1300.000	1,570 HOMESITE V 1,570	8,100 9,6 ALUE LISTED BELOW 8,100 9,6					
GIBAS, THOMAS A. & ALMA LOU	-00-00 8	HARRY ELLIS SUBDIV.		•••••	•••••	•••••	••••
RI. 4, BOX 84 PROCTORVILLE, OHIO 45669-000		RES USE CODE					
PARCEL-ID 18-076-1400.000	1,570 HOMESITE V 1,570	9,580 11,1 ALUE LISTED BELOW 9,580 11,1					
GIBAS, THOMAS A. & ALMA LOU	-00-00 9	HARRY ELLIS SUBDIV		••••	•••••	•••••	••••
RT. 4, BOX 84 PROCTORVILLE, OHIO 45669-000 PARCEL-ID 18-076-1500.000	0000.00A 0 1,570	RES USE CODE 9				and the second	
MAUK, J.D. AND DONNA		HARRY ELLIS SUBDI					
RT 4 BOX 356 PROCTORVILLE, OHIO 45696	. 0000.00A						
PARCEL-ID 18-076-1600.000		7,150 8,	720				
	1,570						
MAUK, J.D. AND DONNA		HARRY ELLIS SUBDI		•••••			
		CENEDAL TAX LL	ST AND DUPLICA				EAR 1988
TAX RATE         TAX           A/R RED FACTOR         04.0546           OTH RED FACTOR         05.2538	LAWRENCE TAX DISTRICT	GENERAL TAX LI COUNT 18-ROME TWP-FAIRL	Y REAL ESTATE TAXES AN	ND SPECIAL ASSES	SMENTS	INTEREST R	
OWNER'S NAME MAILING ADDRESS	LAND	DESCRIPTION IMPROVEMENTS TOTAL VAL	UE TAXES CHARGED	DECEMBER TAXES	PENALTY JUNE TAXE	S PENALTY TOTA	L C.D. MEMO
RT 4 BOX 356	•						
PROCTORVILLE, OHIO 45669 PARCEL-ID 18-076-1700.000	0000.00A 1,570						
ELLIS, ALFRED E. & EDNA	-00-00 12	HARRY ELLIS SUBDI	V				
063 RT. 4 ELLIS DR.	•	RES USE CODE	510			THE REPORT OF THE PARTY OF	

RT. 4 ELLIS DR.	0000.00A RES USE CODE 510			
PROCTORVILLE, OHIO				
ARCEL-ID 18-076-1800.000	1,570 7,680 9,250 HDMESITE VALUE LISTED BELOW			
	1,570 7,680 9,250			
ALL, JERRY D. AND KAREN G.	-00-00 13 HARRY ELLIS SUBDIV			
RT. 4 BOX 81 PROCTORVILLE, OHIO 45669	0000.00A RES USE CODE 500			
ARCEL-ID 18-077-0100.000	1,570 00 1,570			
ALL, JERRY D. AND KAREN G.	-00-00 14 HARRY ELLIS SUBDIV			
RT. 4 BOX 81 PROCTORVILLE, OHIO 45669	0000.00A RES USE CODE 510			
ARCEL-ID 18-077-0200.000	1.400 8,550 9,950	ART CARLES AND		
	HOMESITE VALUE LISTED BELOW 1,400 8,550 9,950			
		•••••••••••••••••••••••••••••••••••••••	••••	
INCH, BELMA	-00-00 15 HARRY ELLIS SUBDIV			
RT. 4 BOX 81 PROCTORVILLE, OHIO 45669	PT. 0000.00A RES USE CODE 510			
PROCIDEVILLE, UHIO 45669 PARCEL-ID 18-077-0300.000	00 00 00			
2-01-88 TRNSF FROM 18-077-030	0.000 FINCH. BELMA			
12-01-88 TRNSF FROM 18-077-030	0.000 HALL, JERRY & KAREN			
		•••••••••••••••••••••••••••••••••••••••		
HALL, JERRY & KAREN	PT			
PROCTORVILLE, OHIO 45669	0000.00A RES USE CODE 510			
PARCEL-ID 18-077-0300.000	1,570 6,920 8,490			
12-01-88 TRNSF FROM 18-077-030	0.000 FINCH, BELMA			
		•••••••••••••••••••••••••••••••••••		
FINCH, BELMA	-00-00 IS HARRY ELLIS SOUDI			
517 BUFFINGTON ST. HUNTINGTON, W.VA. 25702	.PT. 0000.00A RES USE CODE 510			
ANCEL 10 10-011-0500.000	00 00 00			
12-01-88 TRNSF TO 18-077-03				
TAWNEY, RICHARD AND MARILYN	-00-00 15 HARRY ELLIS SOULT	and the second se		
010 C/O BANCOHIO MORTGAGE COM.	ODOO.OOA RESUSE CODE 500			
51 NORTH HIGH STREET COLUMBUS, CHIO 43251	1,570 00 1,570			
PARCEL-ID 18-077-0400.000			••••	
				Land Van V
Charles and the second s				

OWNER'S NAME MAILING ADDRESS		ESCRIPTION IOVEMENTS TOTAL	VALUE	TAXES CHARGED	DECEMBER	PENALTY	JUNE TAXES		E NO 2690		
AWNEY, RICHARD AND MARILYN	-00-00 14 1			S. S. S. S. S. S.			TAXES	DELING	UENT DA	E M	EMO
010 C/O BANCCHIO MORTGAGE COM.		ARRY ELLIS SUB	Second Second		A STATE						
51 NORTH HIGH STREET	0000.00A	RES USE CODE	510		3			11			
PARCEL-ID 18-077-0500.000	1,250 HOMESITE VALU 1,250	E LISTED BELO	6,900 W 6,900								
010	-00-00 17 H/			••••••	••••	••••••		•••••		••	
C/O BANCOHIO MORTGAGE COM. 51 NORTH HIGH STREET		RES USE CODE	500								
ARCEL-ID 18-077-0600.000	320	00	320		1			15718			
OSTER, LUCY	-00-00 17 H/	RRY ELLIS SUB	DIV	••••••	•••••••••••••••••••••••••••••••••••••••	••••••	••••••	•••••	•••••	••	
/O LUCY BOSTER RT. 4 BOX 77 ELLIS DR. PROCTCRVILLE, OHIO 45669-000	0000.00A	RES USE CODE	500					1.10			
ARCEL-ID 18-077-0700.000	00		00								
9-28-88 TRNSF TO 18-077-070	0.000 LAWHOF	N, MARIE M.									
AWHORN. MARIE M.	-00-00 17 40										
AWHORN, MARIE M. 137 IROQUIOS TRAIL ONA WEST VIRGINIA 25545	.S 10' X 170' 0000.00A	RES USE CODE	Eng								
ARCEL-ID 18-077-0700.000	1,570										
9-28-88 TRNSF FROM 18-077-070			1,570								
OSTER, LUCY /O LUCY BOSTER	-00-00 18 HA	RRY ELLIS SUB	DIV	••••••	••••	••••••	••••••	•••••	•••••	• •	
	0000.00A	RES USE CODE	599			1					
ARCEL-ID 18-077-0800.000	00	00	00								
9-28-88 TRNSF TO 18-077-080	0.000 LAWHOR	N, MARIE M.	1-1								
AWHORN, MARIE M.		RRY ELLIS SUB									
137 IRCQUIOS TRAIL	. 0000.00A										
ARCEL-ID 18-077-0800.000		730				2					
		E LISTED BELO									
9-28-88 TRNSF FROM 18-077-080	0.000 BOSTER	, LUCY						1.15			
HURCH, NANNIE											
RT. 4 BOX 76 PROCTORVILLE, OHIO	•	RRY ELLIS SUB									
ARCEL-ID 18-077-0900.000	0000.00A	RES USE CODE									
	1,570 HOMESITE VALU 1,570	E LISTED BELO	5,690 W 5,690								
CHINDLER, RAYMOND F. & CATHER NE M.	-00-00 1 KAI 0000.00A	SER SUBDIVISI RES USE CODE		••••••	•••••	••••••	••••••	•••••			
	0000.00A	NES USE CODE	510								
									1		
									1	1	Au
										•	

OWNER'S NAME	DESCRIPTION	TAXES CHARGED	DECEMBER	PENALTY	JUNE	PENALTY	TOTAL DELINQUENT	C.D. DATE	MEMO	
MAILING ADDRESS	LAND IMPROVEMENTS TO	OTAL VALUE	TAXES	· Store ·	TAXES		DELINQUENT	DATE		
RT. 4 BOX 171										
PROCTORVILLE, OHIO 45669	1,650 12,400	14,050		10000						
ARCEL- ID 18-077-1100.000	HOMESITE VALUE LISTED BI									
	1,650 12,400	14,050						and the second		
CHINDLER, RAYMOND F. & CATHER										
NE M.	0000.00A RES USE CI	ODE 500								
RT. 4 BOX 171			-	-		-		11		
PROCTORVILLE, OHIO 45669	1,650 00	1,650				1416		11		
PARCEL-ID 18-077-1200.000										
	-00-00 3 KAISER SUBDIV	ISION					1000			
SYDENSTRICKER, MARGARET						-				
RT. 4, BOX 144	0000.00A RES USE CO			1						
PROCTORVILLE, OHIO 45669 PARCEL-ID 18-077-1300.000	1,650 11,500	13,150		-				11		
ARCEL-ID 10-077-1300.000	HOMESITE VALUE LISTED B									
	1,650 11,500	13,150				1				

HOMESITE VALUE LISTED BELOW 1,650 11,500 13,150 

	HOMESITE VALUE LISTED BELOW 1,650 11,500 13,150	
EED ARBUTUS R.R. BOX 77	-00-00 4 KAISER SUBDIVISION 0000.00A RES USE CODE 500	
CHESAPEAKE, OHIO 45619 ARCEL-ID 18-077-1400.000	1,650 00 1,650	
OLDERBY, WILLIAM H. & JANET S	-00-00 5 KAISER SUBDIVISION 0000.00A RES USE CODE 510	
RT. 4, BCX 146 PROCTORVILLE, OHIO 45669 ARCEL-ID 18-077-1500.000	1,650 8,970 10,620 HOMESITE VALUE LISTED BELOW 1,650 8,970 10,620	
URCHAM, STEPHEN D. & DEBORAH	-00-00 6 KAISER SUBDIVISION 0000.00A RES USE CODE 510	
ARCEL-ID 18-077-1600-000	1,650 11,110 12,760 HOMESITE VALUE LISTED BELOW 1,650 11,110 12,760	
	-00-00 7 KAISER SUBDIVISION 0000.00A RES USE CODE 500 1,650 00 1,650	
	-00-00 & KAISER SUBDIVISION	
KAISER STREET           RT. 4, BOX 149           PROCTORVILLE, OHIO         45669           PROCTORVILLE, OHIO         45669	0000.00A RES USE CODE 510 1,650 18,570 20,220	
RT. 4 BOX 157	-00-00 9 KAISER SUBDIVISION 0000.00A RES USE CODE 510	
PROCTORVILLE, OHIO PARCEL-ID 18-078-0100.000	1,650 10,640 12,290 HOMESITE VALUE LISTED BELOW 1,650 10,640 12,290	
MICHAEL, BERKLEY & HESTER RT. 4 BOX 153 KAISER ST PROCTORVILLE, OHIO	-00-00 10 KAISER SUBDIVISION 0000.00A RES USE CODE 510	
PARCEL-ID 18-078-0200.000	1,650 9,350 11,000	

OWNER'S NAME MAILING ADDRESS	DESCRIPTION LAND IMPROVEMENTS TOTAL VALUE	TAXES CHARGED	DECEMBER TAXES	PENALTY	JUNE TAXES	PENALTY		C.D.	D. MEMO	
	HOMESITE VALUE LISTED BELOW						DECINCIDENT	DAT		
	1,650 9,350 11,000								1	
HEETS, DAVID H & SUSAN G. 063	-00-00 11 KAISER SUBDIVISION 0000.00A RESUSE CODE 510		•••••••			••••••				
RT. 4, BOX 165 PROCTORVILLE, OHIO 45669								ANT		
ARCEL-ID 18-078-0300.000	1,650 13,300 14,950 HOMESITE VALUE LISTED BELOW 1,650 13,300 14,950	50								
LUMLEY, EARL BERNARD & LUMLEY, VIVIAN M. RT. 4 BOX 156	-00-00 12 KAISER SUBDIVISION 0000.00A RESUSE CODE 510		••••••	••••••		••••••		•••••	••	
PROCTORVILLE, OHIO 45669-000 ARCEL-ID 18-078-0400.000		0								
	HOMESITE VALUE LISTED BELOW 1,650 9,850 11,500	0								
URPHY, GLENDENE RT. 4 BCX 158	-00-00 13 KAISER SUBDIVISION		••••••	••••••						
PROCTORVILLE, OHIO	0000.00A RES USE CODE 510					1531				
ARCEL-ID 18-078-0500.000	1,650 15,040 16,694 HOMESITE VALUE LISTED BELOW	0				A STATE	A CHERRY			
	1,650 15,040 16,690									
URPHY, GLENDENE RT. 4 BOX 158	-00-00 14 KAISER SUBDIVISION 0000.00A RES USE CODE 59									
PROCTORVILLE, CHIO 45669 ARCEL-ID 18-078-0600.000	1,650 1,660 3,31									
RAMMER, ROY CARL & EULA M. RT. 4 BOX 160 KAISER ST	-00-00 15 KAISER SUBDIVISION 0000.00A RES USE CODE 510									
PROCTORVILLE, OHIO 45669					-	4		417		
ARCEL-ID 18-078-0700.000	1,650 5,920 7,570 HOMESITE VALUE LISTED BELOW					4 21.24	A CONTRACT	47		
	1,650 5,920 7,57									
ARKER, JERRY R. & BETTY R. 063	-00-00 16 KAISER SUBDIVISION 0000.00A RES USE CODE 51					1000		4		
RT. 4 BCX 161 PROCTORVILLE, OHIO	1,610 8,280 9,89	20				1 de mar				
ARCEL-ID 18-078-0800.000	HOMESITE VALUE LISTED BELOW 1,610 8,280 9,89									
MITH, RHONDA K.	-00-00 17 KAISER SUBDIVISION				•••••					
002 RT. 4 BOX 163-A	0000.00A RES USE CODE 51							197		
PROCTORVILLE, OHIO 45669 ARCEL-ID 18-078-0900.000	1,890 9,040 10,93	06								
	HOMESITE VALUE LISTED BELOW 1,890 9,040 10,93									
LIFF, DENNIS R. & REBECCA D.	-00-00 18 KAISER SUBDIVISION				•••••				•••	
RT 4 BOX 163 KAISER ST. PROCTORVILLE, OHIO 45669	0000.00A RES USE CODE 50							ENT		
ARCEL-ID 18-078-1000.000	1,650 00 1,65	0			31837					
ARBOUR, CLYDE I. & ANNE B.	-00-00 19 KAISER SUBDIVISION				•••••					
RT. 4 BOX 159 PROCTORVILLE, OHIO	0000.00A RES USE CODE 50									
ARCEL-ID 18-078-1100.000	1,650 00 1,65	50		ani an			A STATE OF			
			a manage	and a						
									1	
		•								

OWNER'S NAME MAILING ADDRESS	DESCRIPTION	TOTAL VALUE	TAXES CHARGED	DECEMBER	PENALTY	JUNE	PENALTY		C.D. DATE	MEMO
INALING ADDRESS	LAND IMPROVEMENTS	TOTAL VALUE						1		
RBOUR, CLYDE I. & ANNE B. OX 175 KAISER ST. ROCTORVILLE, OHIO		E CODE 510								
RCEL-ID 18-078-1200.000	1,650 22,940 HOMESITE VALUE LISTE 1,650 22,940	D BELOW 24,590								
RBOUR, CLYDE I. & ANNE B. T. 4 BOX 159	-00-00 21 KAISER SU 0000.00A RES US	BDIVISION								
	1,650 00	NUMPER DE LA COMPANY		-						
RDNER, JCANNE O JOAN GARDNER	-00-00 22 KAISER SU 0000.00A RES US	BDIVISION E CODE 500								
T. 3 BOX 29 ROCTORVILLE, OH. 45669-000 RCEL-ID 18-078-1400.000										
RDNER, JOANNE O JOAN GARDNER	-00-00 23 KAISER SU 0000.00A RES US	SE CODE 500								
ROCTORVILLE, OH. 45669-000 RCCEL-ID 18-078-1500.000										
CHOLS, JAMES AND MELODYE D. T. 4 BOX 155A PROCTORVILLE, OHIO 45669-000	-00-00 24 KAISER SU 0000.00A RES US	RDIALZION								
RCEL-ID 18-078-1600.000	1,650 12,700 HOMESITE VALUE LISTE 1.650 12,700	D BELOW 14,350								
DNES, MARY MARTHA NT. 4, BOX 154 PROCTORVILLE, DH. 45669-000	-00-00 25 KAISER 50 0000.00A RES U	SE CODE 510								
ARCEL-ID 18-078-1700.000	1,650 10,970									
	0000.00A RES US	SE CODE 510		1216723						
RT. 4 BOX 152 PROCTORVILLE, OHIO 45669-000 ARCEL-ID 18-078-1800.000							-			
4-18-88 TRNSF TO 18-078-180	0.000 SHACKELFORD,	RONALD W. &								
HACKELFORD, RONALD W. & SANDR J.	-00-00 26 KAISER SU 0000.00A RES U	DEDIVISION SE CODE 510								
070 RT. 4 BOX 152 PROCTORVILLE, OHIO 45669-000 ARCEL-ID 18-078-1800.000	1,650 16,860 OHOMESITE VALUE LIST 1,650 16,860	ED BELOW								
4-18-88 TRNSF FROM 18-078-180										
CNES, JOHN W. & JOYCE M. 013	-00-00 27 KAISER S 0000.00A RES U	UBDIVISION SE CODE 510								
C/O CITYFED MORTGAGE COMPANY ATTM TAX DEPARTMENT	1,650 10,870	12,520								
				13.000 197	- 34					

Dot Market 1000000000000000000000000000000000000	OWNER'S NAME MAILING ADDRESS	1202 129.20	DESCRIPTION	1799122	TAVES OULBOATS	DECEMBER		01/20	/ 0 /	PAGE NO	2694	
ADDEL-101 14-974-100-0003         1459         10470         11499         10470         11499           ADDEL-101 14-974-100-0003         ADDEL-101 14-974         10470         11490         10470         11490           ADDEL-101 14-974-100-0003         ADDEL-101 14-974         ADDEL-101 14-974         10470         10470         10470           ADDEL-101 14-974-100-0000         ADDEL-101 14-100         Internet intern	MALING ADDRESS	LAND	MPROVEMENTS TOTAL	VALUE	TAXES CHARGED	DECEMBER	PENALTY	JUNE TAXES	PENALTY	TOTAL		MEMO
Add L-10 14-900-000         1459         10470         12,920           Add L-10 14-900-000         12000000         12000000         12000000         12000000           Machine Line Director Line Dir		HOMESITE VA	LUE LISTED BELO	H								
AND 10 10 10 10 10 10 10 10 10 10 10 10 10		1,650	10,870 12	2,520			186		1			
Alt 1.0 List of	2-16-88 291.81											
The The Thick List 200         Second Discould         Act S is C (Dis S is 0)         Act S is C (Dis C (Dis S i												
MILLED 18 - 1997-1900         1+500         9+42         11+200           MILLED 18 - 1997-1900         N-400         N-400         N-400         N-400           MILLED 18 - 1997-1900         AMU K CON 101         N-400         N-400         N-400           MILLED 18 - 1997-1900         AMU K CON 101         N-400         N-400         N-400           MILLED 18 - 1997-1900         SHOP 2011         SHOP 2011         N-400         N-400           MILLED 18 - 1997-1900         SHOP 2011         SHOP 2011         N-400         N-400           MILLED 18 - 1997-1900         SHOP 2011         SHOP 2011         N-400         N-400           MILLED 18 - 1997-1900         SHOP 2011         SHOP 2011         N-400         N-400           MILLED 18 - 1997-1900         SHOP 2011         SHOP 2011         N-400         N-400           MILLED 18 - 1997-1900         SHOP 2011         SHOP 2011         SHOP 2011         N-400           MILLED 18 - 1997-1900         SHOP 2011         SHOP 2011         SHOP 2011         SHOP 2011           MILLED 18 - 1997-1900         SHOP 2011         SHOP 2011         SHOP 2011         SHOP 2011           MILLED 18 - 1997-1900         SHOP 2011         SHOP 2011         SHOP 2011         SHOP 2011	KI. 4 BUX 150	0000.004	RES USE CODE	1 CN 510						•••••••		
PARCINE ALLA LISTO BED <sup>10</sup> / <sub>1</sub> N J. 2017         N J. 2017         N J. 2017         N J. 2017         Status         N J. 2017         Status         Status         N J. 2017         Status         Statu	ARCEL-ID 18-079-0200.000		9,640 1	1.290			-		-			
No. 1.4 - 2.00.70         No. 1.4 - 2.00.70         No. 1.4 - 2.00.70         No. 1.4 - 2.00.70           No. 1.4 - 2.00.70         No. 1.4 - 2.00.70         No. 1.4 - 2.00.70         No. 1.4 - 2.00.70           No. 1.4 - 2.00.70         No. 1.4 - 2.00.70         No. 1.4 - 2.00.70         No. 1.4 - 2.00.70           No. 1.4 - 2.00.70         No. 1.4 - 2.00.70         No. 1.4 - 2.00.70         No. 1.4 - 2.00.70           No. 1.4 - 2.00.70         No. 1.4 - 2.00.70         No. 1.4 - 2.00.70         No. 1.4 - 2.00.70           No. 1.4 - 2.00.70         No. 1.4 - 2.00.70         No. 1.4 - 2.00.70         No. 1.4 - 2.00.70           No. 1.4 - 2.00.70         No. 1.4 - 2.00.70         No. 1.4 - 2.00.70         No. 1.4 - 2.00.70           No. 1.4 - 2.00.70         No. 1.4 - 2.00.70         No. 1.4 - 2.00.70         No. 1.4 - 2.00.70           No. 1.4 - 2.00.70         No. 1.4 - 2.00.70         No. 1.4 - 2.00.70         No. 1.4 - 2.00.70           No. 1.4 - 2.00.70         No. 1.4 - 2.00.70         No. 1.4 - 2.00.70         No. 1.4 - 2.00.70           No. 1.4 - 2.00.70         No. 1.4 - 2.00.70         No. 1.4 - 2.00.70         No. 1.4 - 2.00.70           No. 1.4 - 2.00.70         No. 1.4 - 2.00.70         No. 1.4 - 2.00.70         No. 1.4 - 2.00.70           No. 1.4 - 2.00.70         No. 1.4 - 2.00.70         No. 1.4 - 2.00.70         No. 1.4 -		HOMESITE VA	LUE LISTED BELOW	N								
Market Name         Outou         See also Name         Ack use Core 101           See 2000         See 200         See 200         See 200         See 200           See 2000         See 200         See 200         See 200         See 200           See 2000         See 200         See 200         See 200         See 200           See 2000         See 200         See 200         See 200         See 200           See 2000         See 200         See 200         See 200         See 200           See 2000         See 200         See 200         See 200         See 200           See 2000         See 200         See 200         See 200         See 200           See 2000         See 200         See 200         See 200         See 200           See 2000         See 200         See 200         See 200         See 200           See 2000         See 200         See 200         See 200         See 200           See 2000         See 200         See 200         See 200         See 200           See 2000         See 200         See 200         See 200         See 200           See 2000         See 200         See 200         See 200         See 200           Se	ENKINS. JESSIE & MARY MAYINE											
Name         Name <th< td=""><td>RI.2 BOX 79</td><td>0025.004</td><td>AGR USE CODE</td><td>101</td><td></td><td>I COLORED</td><td></td><td></td><td></td><td></td><td></td><td></td></th<>	RI.2 BOX 79	0025.004	AGR USE CODE	101		I COLORED						
Name of the second seco	180790800		420	1,010								
MARKIER, MAZL WICEL-10 10-079-0300.000       L20       Image: 10 bit of the set of monitoring of the set of												
MACEL-10 18-079-0900.000 120 00 120 120		15-01-23 714	PT 66' ON RDX10	00.		••••••••	••••••		•••••	••••••		
Northology         Northology         Northology         Northology           Northology         1001-23 714         Active Scote         100         107230           Northology         1001-23 714         Active Scote         100         107230           Northology         1001-23 714         Active Scote         100         107230           Northology         1000-113         100         107230         100         107230           Northology         1000-113         100         107230         100         107200           Northology         120         00         120         100         100         100           Northology         120         00         120         100         100         100         100           Northology         120         00         120         100         100         100         100         100           Northology         120         00         120         100				610								
Market Addi 0005,714         Lose 27,714 0005,714         Lose 200 10,130         Lose 200 10,100		120	00	120								
Market Addi 0005,714         Lose 27,714 0005,714         Lose 200 10,130         Lose 200 10,100									-			
TAX INTERCED 104 -005-000       10-103       10-200       10-103       10-200         IPPART. GLEVEL 10 -10-07-000.000       10-103       10-103       10-103       10-103       10-103         IPPART. GLEVEL 10 -10-07-0700.000       10-103       120       10-103       120       10-103       10-103       10-103         IPPART. GLEVEL 10 -10-07-0700.000       10-103       120       10-103       120       10-103       1		15-01-23 714					••••••		••••••	•••••••		
NAMA, GLUBERT C. CCCKNOD AVE. INCCK.         In-oit-33 715 ST. W. ESSEN, NO. IN. DODY, LIA         USE CORE 610 LIA         In-oit-33 715 THA K BOD LIA	PROCTORVILLE, OHIO 45669	the second second second		Contraction in the								
Citcle Sold AVE. INCLUE 10: 10-070-0700.000         A 0009-134         USE CODE 610         I 20         I 20 <thi 20<="" th="">         I 20         <thi 20<="" th=""> <thi 20<="" th=""> <thi 20<="" th=""></thi></thi></thi></thi>	ARCEL-10 18-079-0600.000	10,130	160 10	0,290								
A         0009-134         USE CODE 610           120         00         120           120         00         120           120         00         120           120         00         120           120         00         120           120         00         120           120         00         120           120         00         120           120         00         120           120         00         730           00         730         00           1115         1501         1501           1117         1502         157,716 H EDD           000         730         00           1117         1502         157,716 H EDD           000         860         00           1115         HILL, OHD         0035,00A           AGE UDD         0035,00A         AGR USE CODE         100           1115         HILL, OHD         0035,00A         AGR USE CODE         100           1116         140         1501-23         157,116 H IDC         1003-000           1116         111-07-1000,000         860         00         860<	WMAN, GILBERT C.	15-01-23 714	ST. HY FASE NO.									
MARCEL-10.18-079-0700.000       120       120       00       120         MARCEL-10.18-079-0700.000       120       00       120       00       120         MARCEL-10.18-079-0800.000       730       00       730       00       730         MARCEL-10.18-079-0800.000       730       00       730       00       730         MARCEL-10.18-079-0800.000       730       00       730       00       730         MARCEL-10.18-079-0800.000       AGR USE CODE 100       00       00       00       00         MARCEL-10.18-079-0800.000       AGR USE CODE 100       00       00       00       00       00         MARCEL-10.18-079-0800.000       AGR USE CODE 100       00<		A		1000					The second			
TAX INTEGO         Control of the property property of the property of the property of the pro							1					
MN IAS, JESSIE & MARY MALINE [JS-01-23 715;716 M SIDE KD0;PT         MR ZEU-ID 18-079-0800.000       0034-004 AGE USE CODE 100         MR ZEU-ID 18-079-0800.000       730         MR ZEU-ID 18-079-0800.000       0035-004 AGE USE CODE 100         MR ZEU-ID 18-079-0800.000       000 860         MR ZEU-ID 18-079-0800.000       000 860         MR ZEU-ROTOR 05.0560-0000       AGE USE CODE 100         MR ZEU-ROTOR 05.0560       000 860         MR ZEU-ROTOR 05.0560       0035.004 AGE USE CODE 100         MR ZEU-ROTOR 05.0560       000 860         MR ZEU-ROTOR 05.0560       COMPARIANTICE         COUNTY HEAL ESTATE TAXES AND DUPLICA-OF REAL AND PUBLIC UTLITY PROPERTY AGE REAL TAX LIST AND DUPLICA-OF REAL AND PUBLIC UTLITY PROPERTY AGE REAL TAX LIST AND DUPLICA-OF REAL AND PUBLIC UTLITY PROPERTY AGE REAL TAX LIST AND DUPLICA-OF REAL AND PUBLIC UTLITY PROPERTY AGE REAL TAX LIST AND DUPLICA-OF REAL AND PUBLIC UTLITY PROPERTY AGE REAL TAX LIST AND DUPLICA-OF REAL AND PUBLIC UTLITY PROPERTY AGE REAL TAX LIST AND DUPLICA-OF REAL AND PUBLIC UTLITY PROPERTY AGE REAL TAX LIST AND DUPLICA-OF REAL AND PUBLIC UTLITY PROPERTY AGE REAL TAX LIST AND DUPLICA-OF REAL AND PUBLIC UTLITY PROPERTY AGE REAL TAX LIST AND TAXE AND AGE CODE 100 AGE AGE AGE AGE AGE AGE AGE AGE AGE AGE		120	00	120			111111		51.0000			
TA: 2 808 79       033-0.04       AGR USE CODE 100         TA: 2 808 79       030       730       00       730         SPAN, LOLA SELE ET AL.       19-01-23 715-716 N SIDE MD.PT       003-000       AUX         SPAN, LOLA SELE ET AL.       19-01-23 715-716 N SIDE MD.PT       003-000       AUX         NRCEL-101 18-079-0900.000       AUX       003-000       AGR USE CODE 100         NRCEL-101 18-079-0900.000       AUX       0035-00A       AGR USE CODE 100         NRCEL-101 18-079-0900.000       AUX       00       660         NRCEL-101 18-079-0900.000       AGR USE CODE 100       AUX         NRCEL-101 18-079-100.000       AGR USE CODE 100       AGR USE CODE 100         NRCEL-101 18-079-100.000       AGR USE CODE 100       AGR USE CODE 100         NRCEL-101 18-079-100.000       AGR USE CODE 100       AGR USE CODE 100         NRCEL-101 18-079-100.000       AGR USE CODE 100       AGR USE CODE 100         NRCEL-10 18-079-100.000       AGR USE CODE 100       AGR USE CODE 100         NRCEL-10 18-079-100.000       AGR USE CODE 100       AGR USE CODE 100         NRCEL-10 18-079-1100.000       AGR USE CODE 100       AGR USE CODE 100         NRCEL-10 18-079-1100.000       AGR USE CODE 100       AGR USE CODE 100         AGR USE CODE 100	NKINS, JESSIE & MARY MAXINE	15-01-23 715	716 W END									
TAX FATE       15-01-23 713/716 N SIDE MID.PT 0035-004 AGR USE CODE 100 AGR USE CODE 100 000 660       100       100         MMAN, LOLA BELLE ET AL VIT 1 BUX 42 UTITS HILL, OTO MACEL-10 19-079-0300,000 RECEL-10 19-079-0300,000 RECEL-10 19-079-0300,000 RECEL-10 19-079-0300,000 RECEL-10 19-079-1000,000 RECEL-10 19-079-1000,000 RECEL-10 19-079-1000,000 RECEL-10 19-079-1000,000 RECEL-10 19-079-1000,000 RECEL-10 19-079-1100,000 AUV       100       100       100         TAX FATE       15-01-23 715/716 N SIDE CODE 100 RECEL-10 19-079-1000,000 RECEL-10 19-079-1000,000 AUV       100       100       100       100         TAX FATE       15-01-23 715/716 V DY OF E END 0039-244 AGR USE CODE 100 AUV       100       100       100       100       100         TAX FATE       15-01-23 715/716 V DY OF E END 0139-244 AGR USE CODE 100 AUV       100       100       100       100       100         TAX FATE       15-01-23 715/716 V DY OF E END 0140 CUNTY FEAL ESTATE TAXE SAND SPECIAL ASSESSMENTS 01220/89       TAX FATE TAXE SAND SPECIAL ASSESSMENTS 01220/89       TAX VERA 1988         TAX FATE       15-01-23 715/716 V PT OF E END TAX DISTRICT       104-00       1000       100 </td <td>RT. 2 BOX 79</td> <td>0034.004</td> <td></td> <td>100</td> <td></td> <td></td> <td>-</td> <td></td> <td></td> <td>and an a state of the state of</td> <td></td> <td></td>	RT. 2 BOX 79	0034.004		100			-			and an a state of the state of		
N: 1 = BOX 42       035.00A       AGR USE CODE 100       035.00A       AGR USE CODE 100         MCEL-1D 19-079-0900.000       000       000       000       000       000         MCEL-1D 19-079-0900.000       000       000       000       000       000         MCEL-1D 19-079-0900.000       000       000       000       000       000         MCEL-1D 18-079-1000.000       000       000       000       000       000         MRCEL-1D 18-079-1000.000       000       000       000       000       000         MRCEL-1D 18-079-1000.000       000       000       000       000       000         MRCEL-1D 18-079-1100.000       10-1-23       15-716 MEL STOP OF E END       10-100       10-100       10-100         MRCEL-1D 18-079-1100.000       000-000       000-000       000-000       000-000       000-000       000-000       000-000         MRCEL-1D 18-079-1100.000       11-00-000       000-	ARCEL-ID 18-079-0800.000	730	00	730					1			
11 1 BOX 42       0035.000       AGR USE CODE 100       0035.000       AGR USE CODE 100         AND 000       000       000       000       000       000       000         ITTS MILL, DHID       0035.000       AGR USE CODE 100       000       000       000         INVANS, JESSIE 6 MARY MAXINE       15-01-23 H5,716 MID.       0035.000       AGR USE CODE 100       000       000         INVENCEL-10 18-079-1000.000       060       00       000       000       000       000         INVAN, LOLA BELLE ET AL HS H14. OHID       15-01-23 H5,716 M PT OF E END         TAX RATE       15-01-23 H5,716 M PT OF E END       15-01-23 H5,716 M PT OF E END       16-01       16-01       16-01         INCEL-10 18-079-1100.000       003.000       AGR USE CODE 100       16-01       16-01       16-01       16-01         TAX RATE       000       AGR USE CODE 100       15-01-23 H5,716 M PT OF E END       17.000       17.000       17.000       17.0000       17.0000       17.0000       17.0000       17.00000       10000000       100000000       1000000000000000000000000000000000000												
LITIS HILL OHIO RECELTO 18-079-0900.000       AGR USE CODE 100 AUV 860       AGR USE CODE 100 AUV 87000       AGR USE CODE 100												
BEOD         DO         BEOD         DO         BEOD           INN. INS., JESSIE & MARY MAXINE         15-01-23 715,716 MID.         0035-00.00         ACR USE CODE         100           INC. INS., JESSIE & MARY MAXINE         15-01-23 715,716 MID.         0035-00.00         860         00         860           INC. ILL. COLA BELLE ET AL T.T. N. I. BOX 42         15-01-23 715,716 MID TO FE END TAX HATE         15-01-23 715,716 MID TO FE END TO 303-244, ACR USE CODE 100 AUV         100         100         100         100           TAX HATE         CLAR BELLE ET AL T.T. N. I. BOX 42         15-01-23 715,716 MID TO FE END TO 303-244, ACR USE CODE 100 AUV         100			AGR USE CODE	100								
V1-2 80X 79 MRCETORVILLE, OHIO 4569-0000       0035.00A       AGR USE CODE 100 860       00       00       860			00	860			1					
NT-2 80X 79 MRCC10W1LLE, DNID 4569-0000       0035.00A       AGR USE CODE 100 860       00       860       00       860         NRCC10W1LLE, DNID 4569-0000       860       00       860       00       860       00       860         SMMAN, LOLA BELLE ET AL TAT. 1 LOX 42       15-01-23 715,716 W PT OF E END 717 N PT. OF E END 717 N PT. OF E END 717 N PT. OF E END 710 39:2%       15-01-23 715,716 W PT OF E END 710 4 AGR USE CODE 100       100												
PROCTOR VILLE, DNID 45669-000 AUV RECEL-10 18-019-100.000 860 00	RT.2 BOX 79	0035.00A		100		11 11 11 11 11 11 11 11 11 11 11 11 11						
MMAN, LOLA BELLE ET AL. (17.1 B BX 42 XITTS HILL, CHID ARCEL-10 18-079-1100.000         15-01-23 715,716 W PT OF E END 039,24A         AGR USE CODE 100 AUV         AGR USE CODE 100 AUV         AGR USE CODE 100 AUV           TAX RATE AR RED FACTOR 04.0546 OTH RED FACTOR 05.2538         LAWRENCE TAX DISTINCT         GENERAL TAX LIST AND DUPLICATOR FRAL ESTATE TAXES AND SPECIAL ASSESSMENTS         D1/20/89         TAX YEAR 1988 PRACTOR 05.2538           MALING ADDRESS         LAWRENCE TAX DISTINCT         GENERAL TAX LIST AND DUPLICATOR FRAL ESTATE TAXES AND SPECIAL ASSESSMENTS         D1/20/89         TAX YEAR 1988 PRACTOR 05.2538           MALING ADDRESS         LAWRENCE TAX DISTINCT         GENERAL TAX LIST AND DUPLICATOR FRAL ESTATE TAXES AND SPECIAL ASSESSMENTS         D1/20/89         TAX YEAR 1988 PRACTOR 05.2538           MALING ADDRESS         LAWRENCE TAX DISTINCT         13-01 FOF TAX LIST AND DUPLICATOR FRAL ESTATE TAXES AND SPECIAL ASSESSMENTS         D1/20/89         TAX YEAR 1988 PRACTOR 05.2538           MALING ADDRESS         LAWRENCE TAX DISTINCT         13-01 FOF TAXES CHARGED         DECEMBER PRACTY         D1/20/89         TAX YEAR 1988 PRACTY           EXAMAN, LOLIA BELLE ET AL REST FUEL         STAT, YEAR 1988 PRACTY         D1/20/89         D1/20/89         D1/20/89         D1/20/89           MALING ADDRESS         LAND         MALING ADDRESS         LAND         MALING ADDRESS         LAND         D1/20/89         D1/20/89         D1/20/89		OO AUV										
HMAN, LOLA PELLE ET AL XI. 1 80X 42       15-01-23 715,716 H PT OF E END 039,244       15-01-23 715,716 H PT OF E END 0039,244       15-01-23 715,716 H PT OF E END 0039,244       16         TAX RATE ARGEL-ID 18-079-1100.000       000       AGR USE CODE 100       0039,244       AGR USE CODE 100         TAX RATE ARGEL-ID 18-079-1100.000       0039,244       AGR USE CODE 100       010       110         TAX RATE ARGEL-ID 18-079-1100.000       ELAWRENCE TAX DISTRICT       GENERAL TAX LIST AND DUPLICATOF REAL AND PUBLIC UTILITY PROPERTY COUNTY REAL ESTATE TAXES AND SPECIAL ASSESSMENTS       TAX YEAR 1988         TAX RATE ARGED FACTOR 04.0546 OTH RED FACTOR 04.0546       ELAWRENCE TAX DISTRICT       GENERAL TAX LIST AND DUPLICATOF REAL AND PUBLIC UTILITY PROPERTY COUNTY REAL ESTATE TAXES AND SPECIAL ASSESSMENTS       D1/20/95       INTEREST RATE PAGE NO 2695         OWNER'S MAME MAILING ADDRESS       CESCRIPTION LANO       TAXES CHARGED       DECAURTR TAXES       PENALTY       ONA         MAILING ADDRESS       CESCRIPTION HAILING ADDRESS       DESCRIPTION USE CODE 610 ADDOUT FAS USE CODE 610 ADDOUT FAS       DISTRICT       DISTRICT       DISTRICT       DISTRICT       TAXES CHARGED       DISTRICT       DISTRICT <td>INCEL-10 10 017 10001000</td> <td>The second state</td> <td></td> <td></td> <td></td> <td></td> <td>-</td> <td></td> <td>-</td> <td></td> <td></td> <td></td>	INCEL-10 10 017 10001000	The second state					-		-			
Clifis Hill, CHIO         0039-24A         AGR USE CODE         Loo           ARCEL-ID 18-079-1100.000         AUV         AGR USE CODE         Loo           AUV         AUV         AGR USE CODE         Loo           Tax BATE         General Tax List AND DUPLICATOR REAL AND PUBLIC UTILITY PROPERTY         Tax YEAR 1988           Tax BATE         COUNTY REAL ESTATE TAXES AND SPECIAL ASSESSMENTS         01/20/89           MEMO         COUNTY REAL ESTATE TAXES AND SPECIAL ASSESSMENTS         01/20/89           MEMO         COUNTY REAL ESTATE TAXES AND SPECIAL ASSESSMENTS         01/20/89           MEMO         COUNTY REAL ESTATE TAXES AND SPECIAL ASSESSMENTS         01/20/89           MEMO         COUNTY REAL ESTATE TAXES AND SPECIAL ASSESSMENTS         01/20/89           MEMO         COUNTY REAL ESTATE TAXES CHARGED         01/20/89           MEMO         COUNTREAL ESTATE TAXES CHARGED         01/20/89           MEMO         COUNTREAL ESTATE TOTAL VALUE         TAXES CHARGED           MALING ADDRESS         CECABETION         TAXES CHARGED           MALING ADDRESS         CECABETON         TAXES CHARGED           960         00         960         0           960         00         960         0           120         USE CODE         0 <td></td> <td>15-01-23 715</td> <td>716 W PT OF E</td> <td></td> <td></td> <td>••••••</td> <td>••••••</td> <td></td> <td></td> <td>••••••</td> <td></td> <td></td>		15-01-23 715	716 W PT OF E			••••••	••••••			••••••		
ARCEL-ID 18-079-1100.000 AUV				100			2					
AIR RED FACTOR 04.0546 OTH RED FACTOR 05.2538       LAWRENCE TAX DISTRICT       COUNTY REAL ESTATE TAXES AND SPECIAL ASSESSMENTS       01/20/89       INTEREST RATE PAGE NO       2695         OWNER'S NAME MAILING ADDRESS       DESCRIPTION       TAXES CHARGED       DECEMBER TAXES       PENALTY       JUNE TAXES       OTTAL DELINOUENT       CO.0. CO.0. CO.0.       MEMO         IEWMAN, LOLA BELLE ET AL RT. 2       15-01-23       715,716 H PT OF E END ST.HY.EASE.NO. 9LA       ST.HY.EASE.NO. 9LA       ST.HY.EASE.NO. 9LA       ST.HY.EASE.NO. 9LA         IOSTER, EDGAR & RHODA RT. 1       15-01-23       715,716 E END ST.HY.EASE.NO. 13LA       IS-01-23       715,716 E END ST.HY.EASE.NO. 13LA       IS-01-23       IS				13								
AIR RED FACTOR 04.0546 OTH RED FACTOR 05.2538       LAWRENCE TAX DISTRICT       COUNTY REAL ESTATE TAXES AND SPECIAL ASSESSMENTS       01/20/89       INTEREST RATE PAGE NO       2695         OWNER'S NAME MAILING ADDRESS       DESCRIPTION       TAXES CHARGED       DECEMBER TAXES       PENALTY       JUNE TAXES       OTTAL DELINOUENT       CO.0. CO.0. CO.0.       MEMO         IEWMAN, LOLA BELLE ET AL RT. 2       15-01-23       715,716 H PT OF E END ST.HY.EASE.NO. 9LA       ST.HY.EASE.NO. 9LA       ST.HY.EASE.NO. 9LA       ST.HY.EASE.NO. 9LA         IOSTER, EDGAR & RHODA RT. 1       15-01-23       715,716 E END ST.HY.EASE.NO. 13LA       IS-01-23       715,716 E END ST.HY.EASE.NO. 13LA       IS-01-23       IS												
AIR RED FACTOR 04.0546 OTH RED FACTOR 05.2538       LAWRENCE TAX DISTRICT       COUNTY REAL ESTATE TAXES AND SPECIAL ASSESSMENTS       01/20/89       INTEREST RATE PAGE NO       2695         OWNER'S NAME MAILING ADDRESS       DESCRIPTION       TAXES CHARGED       DECEMBER TAXES       PENALTY       JUNE TAXES       PENALTY       TOTAL DELINOUENT       C.O. DATE       MEMO         IEWMAN, LOLA BELLE ET AL RT. 2 KITTS HILL, CHID 'ARCEL-ID 18-079-1200.000       15-01-23 715,716 H PT OF E END ST.+HY-EASE-NO. 13LA       STHY-EASE-NO. 13LA       STHY-EASE-NO. 13LA       STHY-EASE-NO. 13LA												
AIR RED FACTOR 04.0546 OTH RED FACTOR 05.2538       LAWRENCE TAX DISTRICT       COUNTY REAL ESTATE TAXES AND SPECIAL ASSESSMENTS       01/20/89       INTEREST RATE PAGE NO       2695         OWNER'S NAME MAILING ADDRESS       DESCRIPTION       TAXES CHARGED       DECEMBER TAXES       PENALTY       JUNE TAXES       PENALTY       TOTAL DELINOUENT       C.O. DATE       MEMO         WANN, LOLA BELLE ET AL RT. 2 KITTS HILL, OHID       15-01-23       715,716 H PT OF E END ST.+HY EASE.NO. 9LA       ST.+HY EASE.NO. 9LA       ST.+HY EASE.NO. 9LA       ST.+HY EASE.NO. 9LA       ST.+HY EASE.NO. 9LA         BOSTER, EDGAR & RHODA RT. 1       15-01-23       715,716 E END ST.+HY EASE.NO. 13LA       IS-01-23       TIS,716 E END ST.+HY EASE.NO. 13LA       IS-01-23       IS-01-23       TIS,716 E END ST.+HY EASE.NO. 13LA       IS-01-23       IS-01-23       TIS,716 E END ST.+HY EASE.NO. 13LA       IS-01-23       IS-01-23 <td></td>												
AIR RED FACTOR 04.0546 OTH RED FACTOR 05.2538       LAWRENCE TAX DISTRICT       COUNTY REAL ESTATE TAXES AND SPECIAL ASSESSMENTS       01/20/89       INTEREST RATE PAGE NO       2695         OWNER'S NAME MAILING ADDRESS       DESCRIPTION       TAXES CHARGED       DECEMBER TAXES       PENALTY       TOTAL DELINOUENT       C.O. DATE       MEMO         10       MARENCE ET AL RT. 2 KITTS HILL, CHID       15-01-23       715,716 H PT OF E END ST.+HY-EASE-NO. 9LA       ST.+HY-EASE-NO. 9LA       ST.+HY-EASE-NO. 9LA       ST.+HY-EASE-NO. 13LA       ST.+HY-EASE-NO. 13LA		1										
AIR RED FACTOR 04.0546 OTH RED FACTOR 05.2538       LAWRENCE TAX DISTRICT       COUNTY REAL ESTATE TAXES AND SPECIAL ASSESSMENTS       01/20/89       INTEREST RATE PAGE NO       2695         OWNER'S NAME MAILING ADDRESS       DESCRIPTION       TAXES CHARGED       DECEMBER TAXES       PENALTY       TOTAL DELINOUENT       C.O. DATE       MEMO         10       MARDOVEMENTS       TOTAL VALUE       TAXES CHARGED       DECEMBER TAXES       PENALTY       TOTAL DELINOUENT       C.O. DATE       MEMO         10       MARDOVEMENTS       TOTAL VALUE       TAXES CHARGED       DECEMBER TAXES       PENALTY       TOTAL DELINOUENT       C.O. DATE       MEMO         10       MARDOVEMENTS       TOTAL VALUE       TAXES CHARGED       DECEMBER TAXES       PENALTY       TOTAL TAXES       C.O. DATE       MEMO         10       MARDOVEMENTS       TOTAL VALUE       TAXES CHARGED       DECEMBER TAXES       PENALTY       TOTAL TAXES       C.O. DATE       MEMO         10       00       00       960       00       960       00       10       00       10 </td <td></td> <td>•</td> <td></td>											•	
AIR RED FACTOR 04.0546 OTH RED FACTOR 05.2538       LAWRENCE TAX DISTRICT       COUNTY REAL ESTATE TAXES AND SPECIAL ASSESSMENTS       01/20/89       INTEREST RATE PAGE NO       2695         OWNER'S NAME MAILING ADDRESS       IB-ROME TWP-FAIRLAND S.D.       TAXES CHARGED       DECEMBER TAXES       PENALTY       TOTAL DELINOUENT       C.D. Control       MEMO         000       960       00       960       00       960       Improvements       Total value       Taxes Charged       DECEMBER TAXES       PENALTY       Total value       C.D. DELINOUENT       C.D. Control       MEMO         IEWMAN, LOLA BELLE ET AL RT. 2 KITTS HILL, OHID       15-01-23 715,716 W PT OF E END ST.+HY-EASE.NO. 9LA 0000.76A       USE CODE 610       Improvement of the provement												
AIR RED FACTOR 04.0546 OTH RED FACTOR 05.2538       LAWRENCE TAX DISTRICT       COUNTY REAL ESTATE TAXES AND SPECIAL ASSESSMENTS       01/20/89       INTEREST RATE PAGE NO       2695         OWNER'S NAME MAILING ADDRESS       DESCRIPTION       TAXES CHARGED       DECEMBER TAXES       PENALTY       JUNE TAXES       PENALTY       TOTAL DELINOUENT       C.O. DATE       MEMO         WMAN, LOLA BELLE ET AL RT. 2       15-01-23 715,716 W PT OF E END ST.HY.EASE.NO. 9LA       ST.HY.EASE.NO. 9LA       ST.HY.EASE.NO. 9LA       ST.HY.EASE.NO. 9LA       ST.HY.EASE.NO. 9LA         IOSJEER, EDGAR & RHODA       15-01-23 715,716 E END ST.HY.EASE.NO. 13LA       ST.HY.EASE.NO. 13LA       ST.HY.EASE.NO. 13LA       ST.HY.EASE.NO. 13LA												
OWNER'S NAME MAILING ADDRESS     DESCRIPTION     TAXES CHARGED     DECEMBER TAXES     PENALTY     JUNE TAXES     PENALTY     TOTAL DELINQUENT     C.D. DATE     MEMO       960     00     960 </td <td></td> <td>LAWRENCE</td> <td></td> <td></td> <td></td> <td></td> <td></td> <td></td> <td></td> <td>EREST RATE</td> <td>-</td> <td></td>		LAWRENCE								EREST RATE	-	
MARCING ADDALOG         LAND         IMPROVEMENTS         IDTAL VALUE           960         00         960         9	OTH RED FACTOR 05.2538	TAX DISTRICT	18-ROME TWP-FAIR	RLAND S.	.D.			01/20				
960       00       960         960       00       960         NEWMAN, LOLA BELLE ET AL       15-01-23       715,716 W PT OF E END         RT. 2       ST.HY.EASE.NO. 9LA         VITTS HILL, OHIO       0000.76A         120       00         120       00         120       120         VOSTER, EDGAR & RHODA       15-01-23         RT. 1       ST.HY.EASE.NO. 13LA	OWNER'S NAME MAILING ADDRESS	LAND	and the second se	VALUE	TAXES CHARGED	DECEMBER	PENALTY	JUNE TAXES	PENALTY	TOTAL DELINQUENT	C.D. DATE	MEMO
HEWMAN, LOLA BELLE ET AL       15-01-23 715,716 W PT OF E END         RT. 2       ST.HY.EASE.NO. 9LA         KITTS HILL, OHIO       0000.76A         VARCEL-ID 18-079-1200.000       120         120       00         120       120         00STER, EDGAR & RHODA       15-01-23 715,716 E END         RT. 1       ST.HY.EASE.NO. 13LA	,									5 12		
NEWMAN, LOLA BELLE ET AL       15-01-23 715,716 W PT OF E END         RT. 2       ST.HY.EASE.NO. 9LA         KITTS HILL, OHIO       0000.76A         ARCEL-ID 18-079-1200.000       120         120       00         120       120         SOSIER, EDGAR & RHODA       15-01-23 715,716 E END         RT. 1       ST.HY.EASE.NO. 13LA		960	00	960					Marcall			
RT. 2 KITTS HILL, OHIO ARCEL-ID 18-079-1200.000 SOSTER, EDGAR & RHODA RT. 1 ST.HY.EASE.NO. 9LA 0000.76A USE CODE 610 120 120 120 120 120 120 120 1							••••••				•••••	
KITTS HILL, OHIO       0000.76A       USE CODE 610         PARCEL-ID 18-079-1200.000       120         BOSTER, EDGAR & RHODA       15-01-23 715,716 E END         RT. 1       ST.HY.EASE.NO. 13LA				END					-			
120         00         120           BOSTER, EDGAR & RHODA RT. 1         15-01-23 715,716 E END ST.HY.EASE.NO. 13LA         15-01-23 715,716 E END	KITTS HILL, CHIO			610					-			
RT. 1 ST.HY.EASE.NO. 13LA	ARCEL-ID 18-079-1200.000	120	00	120								
RT. 1 ST.HY.EASE.NO. 13LA												
	OSTER, EDGAR & RHODA											
		CT UV EACE	NO 131A									
			NO. 13LA USE CODE	610 120								

......

JTTON, LYNDEL E. & ALMA	15-01-23 715,716	6 E END PT.				
2600 CADILLAC ST.	ST.HY.EASE.NO. 1 0000.25A	14LA USE CODE	610			
DAYTON 39, OHIO ARCEL-ID 18-079-1400.000	and the second se		010			
RCEL-10 10-019-1400.000	120	00	120			
ILLER, NONDAS	15-01-23 715,716	6 E END PI.				
C/C JULIA SHAMBLIN	ST. HY. FASE NO.	16LA				
MILLER, CHIO	0006.70A	USE CODE	610			
ARCEL-ID 18-079-1500.000						
	120	00	120			
					 ••••••	
AUDERMAN, EARL & ALICE	15-01-23 715,716	A E END PT.				
RT. 1	ST. HY. FASE NO.	15LA				
PROCTORVILLE, OHIO	0000.17A	USE CODE	610			
ARCEL-ID 18-079-1600.000						
Note to to orr setting	120	00	120			
	and the second se	A CONTRACTOR			 	
		E END PT.				
HAMBLIN, JULIA L. & MILLER,	N15-01-23 115,110	10314				
			610			
PARCEL-ID 18-079-1700.000						
	120	00	120			
WOOD, WINFORD & NORMA	15-01-23 /15,/10	O FIO L LIND	A REG TO THE REAL	Charles and the second		
1433 GRANT DR.	CT HY EASE NO.	12LA	610			
HUNTINGTON, W. VA.	0001.00A	USE CODE	010			
PARCEL-ID 18-079-1800.000	120	00	120			
1433 GRANT DR.	ERIVER ST.HY.EAS	SE. NO.	11L			
1433 GRANT DR. HUNTINGTON, W. VA.	A 0003.65A	USE CODE	610			
PARCEL-ID 18-080-0100.000			120			
	120	00	120			
BOSTER, DANIEL	15-01-23 716,717	7 E END				
RT. 1, BOX 87, BIG PADDY	OT UN FACE NO	1110	ALCONTRACTOR AND			
PROCTORVILLE, OHIO	0002.00A	USE CODE	610	AND DOG AND DESCRIPTION		
PROOTORTILLET SHIE						
			100 m 100 m 100			1.1
						1

Contraction of the local division of the loc	LAWRENCE TAX DISTRICT	GENERAL 18-ROME TWP-	TAX LIST AN COUNTY REA FAIRLAND S	D DUPLICATE OF REAL L ESTATE TAXES AND S .D.	AND PUBLIC	UTILITY PE	OPERTY	/89 INT	TAX YEAR EREST RATE PAGE NO		
OWNER'S NAME MAILING ADDRESS	LAND	DESCRIPTION MPROVEMENTS T	OTAL VALUE	TAXES CHARGED	DECEMBER	PENALTY	JUNE	PENALTY	TOTAL	C.D.	
PARCEL-ID 18-080-0200.000							TAAES		DELINQUENT	DATE	МЕМО
	120	00	120								
MCCOMAS, LCWELL E. & MAUD C. RT. 4 BOX 218 GARDNER L PROCTORVILLE, OHIO 45669-000 PARCEL-ID 18-080-0300.000	15-01-23 71 ST HY EASE	4. 717 E END	0 10-L		••••••	•••••••		••••••	••••••	•••••	
	120	00	120								
	15-01-23 710 LESS 2 A 0037.06A AUV 910	6 717 AGR USE C 00		•••••••	••••••	••••••		••••••		•••••	
AIREMAN, PAUL & BONNIE RT. 4 BOX 659 PROCTORVILLE, OHIO 45669 PARCEL-ID 18-080-0401.000	15-01-23 714 0002.94A 2.080	RES USE C	The state of the	••••••	•••••••					•••••	
		160	2,240								
P.O. BOX 203	15-01-23 710 0000.50A	AGR USE C	D					••••••	•••••		
CROWN CITY, OHIO PARCEL-ID 18-080-0500.000	120	00	120		-						
	15-01-23 716 A	717 W END L	31. 1.	••••••	••••••	••••••		••••••		•••••	
CROWN CITY, CHIC PARCEL-ID 18-080-0600.000	0045.30A 6,970	AGR USE CI	0DE 100 6,970								
ICCOMAS, LOWELL E. & MAUD C. RT. 4 BOX 218 GARDNER L PROCTORVILLE, DHID 45669-000 ARCEL-ID 18-080-0700.000	ST HY EASEN	E END ON RI ENT PT PARCNO USE CO 00	0 10-L		•••••••	••••••				•••••	
ELSON, LLCYD R. & PATRICIA G. RT. 2 BOX 469	15-01-23 718 1719	719 WHOLE 7	186E P		••••••	••••••		••••••	••••••	•••••	
SOUTH POINT, OHIO 45680-000 ARCEL-ID 18-080-0800.000		AGR USE CO	DDE 100								
VERBY, ANNA H. & KIMBER-LOU				••••••	••••••	••••••	••••••	••••••	••••••		
RT. 3 PROCTORVILLE, OHIO ARCEL-ID 18-080-0900.000	ST.HY.EASE. 0002.57A 120	ND. 4E NE PT USE CI	T. ODE 610		•						
VERBY, ANNA H. & KIMBER-LOU RI. 1 BOX 397		AGR USE C								•••••	
PROCTORVILLE, OHIO 45669 ARCEL-ID 18-080-1000.000	6,550	00	6,550								
				•							)
TAX RATE A/R RED FACTOR 04.0546 OTH RED FACTOR 05.2538	LAWRENCE TAX DISTRICT		OUNTY REAL	D DUPLICATOF REAL ESTATE TAXES AND S			OPERTY 01/20		TAX YEAR REST RATE PAGE NO	-	
OWNER'S NAME MAILING ADDRESS	LAND I	DESCRIPTION MPROVEMENTS TO	OTAL VALUE	TAXES CHARGED	DECEMBER TAXES	PENALTY	JUNE TAXES	PENALTY	TOTAL DELINQUENT	C.D. DATE	мемо
DINGUS, BILL & DONNA & GILLEN, H. ROBERT & DOLLIE F.		E END LESS AGR USE C									

1070 

 GILLEN, H. ROBERT & DOLLIE F.
 0028.24A
 AGR USE CODE 100

 RT. 1 BOX 437
 AUV

 SOUTH POINT,, OHIO 45680
 670
 00

 PARCEL-ID 18-080-1100.000
 15-01-23
 717 E END LESS 10AC.

 GILLEN, H. ROBERT & DOLLIE F.
 15-01-23
 717 E END LESS 10AC.

 ST. HY.EASE.NO. 8LA E PT.
 0004.31A
 USE CODE 610

 PARCEL-ID 18-080-1200.000
 120
 00
 120

 (m •••• .... ..... .... .... 6 6 120 00 120 ----MCRROW, JEWELL WHEATON RT. 1, BCX 297 DO10.00A AGR USE CODE 101 .... 6 ..... .... ..... 

RT. 1, BOX 297 PROCTORVILLE, OHIO	0010.00A AGR USE CODE	101				
ARCEL-ID 18-080-1300.000	HOMESITE VALUE LISTED BELC 3,500 9,360 1	2,860				
EVISAY & WEST, INC. N OHIO CORP.	15-01-23 718 W END 0012.08A AGR USE CODE					
P.O. BOX 203 CROWN CITY, OHIO ARCEL-ID 18-080-1400.000		1,850				
ILLETTE, PAUL M.	15-01-23 419 PT W END LESS 0.29ACS					
RT. 1 BOX 590 PROCTORVILLE, OHIO PARCEL-ID 18-080-1500.000	0001.36A RES USE CODE	511				
ARGEL ID TO OUT ISCOULD	HOMESITE VALUE LISTED BELC	4,960 )W 4,500				
			••••••••••	••••••	•••••••••••••••••••••••••••••••••••••••	
GILLETTE, PAUL M. LIFE EST & ILLETTE, GARY R., REM R. 1 BOX 590	0000.29A RES USE CODE					
PROCTORVILLE, OHIO 45669 PARCEL-ID 18-080-1501.000	HOMESITE VALUE LISTED BELC	5,690				
DROWN, HOMER & MARGARET	15-01-23 718 NE COR ON RIVE 0000.50A RES USE CODE					
RT. 1 BOX 581 PROCTORVILLE, DH. 45669-00 PARCEL-ID 18-080-1600.000	HOMESITE VALUE LISTED BELC	L1,000				
	1,650 9,350 1	1,000				
GILLETTE, ROBERT P. & GERTRUE RT. 1 BOX 595	DE15-01-23 719W END LESS 1.65	5A P				
RT. 1 BOX 595 PROCTORVILLE, DHIO 45669-00 PARCEL-ID 18-080-1700.000	AUV	2,590				
	21550 00					
HAGER, ALVIN & AVENELLE C/D JACK LOCKHART	15-01-23 719 W END PT 0000.34A RES USE CODE		-			
RT 4 BOX 348 CHESAPEAKE, OHIO 45619 PARCEL-ID 18-080-1701.000	1,090 00	1,090				
PARCEL 10 10 10 10	NOT STOLEN AND					
	The second second second					

e

06903

C-23582

.

-

4

6

TAX RATE 37:10 A/R RED FACTOR 04.0546 OTH RED FACTOR 05.2538	LAWRENCE GENERAL TAX LIST A	ND DUPLICATE OF REAL AND P AL ESTATE TAXES AND SPECIA	UBLIC UTILITY PROPERTY	TAX YEAR 1988	
OWNER'S NAME MAILING ADDRESS	TAX DISTRICT 18-ROME TWP-FAIRLAND DESCRIPTION LAND IMPROVEMENTS TOTAL VALUE	TAXES CHARGED DEC	01/20/	PENALTY TOTAL C.D.	
HAGER, ALVIN D. & AVENELL L. C/O JACK LOCKHART RT.4 BOX 348 CHESAPEAKE, OH. 45619-00	0000.34A RES USE CODE 501			DELINQUENT DATE	MEMO
PARCEL-ID 18-080-1702.000 DORNON, WILLARD E. & EUNICE RT. 1 JEWELL DR, PROCTORVILLE, OHIO 45669 PARCEL-ID 18-080-1703.000	L. 15-01-23 719 W END PT 0000.34A RES USE CODE 501	•••••	••••••		
05-05-88 TRNSF FROM 18-080-1	703.000 REHME, JOHN & MARGARET				
REHME, JOHN & MARGARET R.R. 2 BOX 186 SOUTH WEBSTER, OHIO PARCEL-ID 18-080-1703.000	0000.34A RES USE CODE 501	•••••	••••••	••••••	
	703.000 DORNON, WILLARD E. & EUNI				
BRISTER, JAMES MICHAEL AND DI RA ANN 019 C/O FIREMAN'S FUND MORT. COM	EB15-1-23 719 W END PT (SURVEY- 83 DUP) LESS 0.19A. BAL≡0.04AC S. RES USE CODE 501 RP	•••••	••••••	••••••	
27555 FARMINGTON ROAD P. C. BOX 1800 FARMINGTON HILLS, M 48018 PARCEL-ID 18-080-1704.000	280 00 280				
TOWNSEND, PAUL R. 2 BOX 492 PROCTORVILLE, DHIO 45669 PARCEL-ID 18-080-1705.000	15-1-23 719 W END PT LESS 0.15 A. BAL. 0.19ACS. RES USE CODE 501	•••••	•••••	•••••	
	00 00 00 705.000 MACRI, DCN Τ. & BETTY R.				
MACRI, DON T. & BETTY R. 3242 CHASE ST. HUNTINGTON, WVA 25704 PARCEL-ID 18-080-1705.000	15-1-23 719 W END PT LESS 0.15 A. BAL. 0.19ACS. RES USE CODE 501 1,250 00 1,250		••••••	•••••	
03-15-88 TRNSF FROM 18-080-17					
CALLICCAT, KENNETH & BEITY R. 1 BOX 566 PROCTORVILLE, OHIO 45669-00 PARCEL-ID 18-080-1706.000	15-01-23 719 W END PT 0000.35A RES USE CODE 511				
BRISTER, JAMES MICHAEL AND DE RA ANN 019	0000.19A RES USE CODE 511	•••••	•••••	••••••	
C/O FIREMAN'S FUND MORT. COR 27555 FARMINGTON RCAD P. C. BCX 1800 FARMINGTON HILLS, M 48018	RP 1,730 12,400 14,130				
		•			
TAX RATE A/R RED FACTOR 04.0546	LAWRENCE COUNTY RE	ND DUPLICA OF REAL AND P AL ESTATE TAXES AND SPECIA		TAX YEAR 1988	
OTH RED FACTOR 05-2538 OWNER'S NAME MAILING ADDRESS	TAX DISTRICT 18-ROME TWP-FAIRLAND DESCRIPTION LAND IMPROVEMENTS TOTAL VALUE	DEC		PENALTY TOTAL C.D. DELINQUENT DATE	мемо
PARCEL-ID 18-080-1707.000					
BRISTER, JAMES MICHAEL AND D RA ANN 019 C/D FIREMAN'S FUND MORT. CO	RP RES USE CODE 500				
27555 FARMINGTON ROAD P. O. BOX 1800 FARMINGTON HILLS, M 48018 PARCEL-ID 18-080-1708.000	2,220 · 00 2,220				
HAGAR, ALVA D. & AVENELL C/O JACK LOCKHART RT. 4 BOX 348	15-01-23 PT. 0000.32A RES USE CODE 501				

/O JACK LOCKHART RT. 4 BOX 348	0000.32A	RES USE	CODE 501						
CHESAPEAKE, OHIO 45619 ARCEL-ID 18-080-1800.000	1,090	00	1,090	 					
ILLETTE, ROBERT P. PROCTORVILLE, OHIO ARCEL-ID 18-081-0100.000	15-01-23 719	9 PI W ENU							
ARCEL-10, 18-081-0100.000	120		State of the second second						
				 		• • • • • • • • • • • • • • • • • • • •			
3242 CHASE ST	15-01-23 719 0000.23A	9 W END PT.							
HUNTINGTON, WVA 25704 PARCEL-ID 18-081-0200.000	850	00							
MEADOWS, BERNARD & ESTHER REB RT. 1 BOX 569	e -00-00 PI	RES USE	CODE 501	-	-		-		
PROCTORVILLE, OHIO 45669-00 PARCEL-ID 18-081-0201.000	2,460			-					
				 		• • • • • • • • • • • • • • • • • • • •			
RT. 1 BOX 569	0000.21A								
PROCTORVILLE, OHIO 45669-00 PARCEL-ID 18-081-0202.000	100	23,210							
DORNON, WILLARD E. & EUNICE	LESS 0.14	S PT				023 20			
PROCTORVILLE, OHIO 45669 PARCEL-ID 18-081-0300.000	1,770	00	1,770						
				 			No.		
BALL, DONALD D. & LOIS J.	15-01-25 71								
RT. 1 BOX 565 PROCTORVILLE, OHIO 45669-00	0 0000.14A	RES USE	CODE 501						
PARCEL-ID 18-081-0301.000	1,370	00	1,370						
				 			121		
BALL, DONALD D. & LOIS J. RT. 1 BOX 565		9 PT. RES USE							
PROCTORVILLE, OHIO PARCEL-ID 18-081-0400.000	4,870 HOMESITE V	20,690 ALUE LISTED 20,690	25,560 BELOW 25,560	31 1855					
	4,870	20,090						1 1	
	4,870	20,890				12.5			

OWNER'S NAME	LAWR ENCE TAX DISTRICT	GENERAL TA COI 18-ROME TWP-FA DESCRIPTION	UNTY RE	AND DUPLICATE OF REAL A AL ESTATE TAXES AND S S.D.	PECIAL ASSE	UTILITY P	ROPERTY 01/20	INTER	TAX YEAR REST RATE PAGE NO		
MAILING ADDRESS	LAND		L VALUE	TAXES CHARGED	DECEMBER TAXES	PENALTY	JUNE TAXES	PENALTY	TOTAL	C.D. DATE	МЕМО
ALL, DONALD D. & LOIS J.	15.01 22 23										West States
RT. 1 BOX 565 PROCTORVILLE, OHIO 45669-000	15-01-23 71 0000.12A		E 501					••••••••			
ARCEL-ID 18-081-0500.000	440	00	440	Contraction of the second			1.1.1				
ALL, DONALD D. & LOIS J.		9 PT W END PT									
RT. 1 BOX 565 PROCTORVILLE, OHIO	0000.21A		E 501	No. of Concession, Name						•••••	
ARCEL-ID 18-081-0501.000	810	00	810		1						
ALLICCAT, LORAL W. & MYRTA	15-01-23 71	9 PT W END									
R. 1 BOX 564-A PROCTORVILLE, OHIO 45669-000	0000.25A		E 501				1 augustion of				
ARCEL-ID 18-081-0600.000	850	00	850								
ALLICCAT, LORAL W. & MYRTA	15-01-23 71	9 PT 93' ON RIV	ER D	•••••		•••••					
R. 1 BOX 564-A PROCTORVILLE, OHIO 45669-000	R					-	1.000	Lo in a			
ARCEL-ID 18-081-0700.000	640	00	640								
R. 1 BOX 564-A	0000.50A	9 NE COR 100 X1	95' E 511				•••••••			•••••	
PROCTORVILLE, OHIO 45669-000 ARCEL-ID 18-081-0800.000	4,630	22,540	27.170			-		1			
	4,630		27,170								
DORE, NEWTON M.	15-01-23 71	9 E PT 100'X185	•	••••••	••••••	•••••	•••••				
006 C/O TICOR REALTY TAX SERVICE		RES USE CODI									
24650 CENTER RIDGE RD. SUITE 245 WESTLAKE, OHIO 44145-562	4,590 HOMESITE V	ALUE LICTED DEL		1	1.1						
ARCEL-ID 18-081-0900.000			17,790	in the second second				-			
JGGIERO, JOHN L. & ANNETTE M. 022	15-01-23 71	9 PT.		••••••	•••••	••••••	•••••	•••••••	••••••	•••••	
C/O TRANSAMERICA	0000.32A										
REAL ESTATE TAX SERVICE	2,380	16,430	18,810								
ARCEL-ID 18-081-1000.000							1				
TEPHENS, CHARLES L. & JOAN Y. RT. 1 BOX 568		OVERLOOK SUBDIV		•••••••••••••••••••••••••••••••••••••••			•••••		••••••	•••••	
PROCTORVILLE, OHIO 45669 ARCEL-ID 18-081-1200.000	1,930										
3-24-88 TRNSF FROM 18-081-120			1,930								
5 24 00 INNSI INGN 10 001 120			• • 50								
ALLICOAT, KEITH D. & SOWARDS, RT.1 BOX 578		OVERLOOK SUBDIV									
PROCTORVILLE, OHIO 45669 ARCEL-ID 18-081-1200.000	00		00								
					12.						
									_		
		CENEDAL TA	VILICT A	ND DUPLICA OF REAL			OPERTY		TAX YEAR	988	
A/R RED FACTOR 04.0546 OTH RED FACTOR 05.2538	LAWRENCE TAX DISTRICT	18-ROME TWP-FA	JNTY RE	AL ESTATE TAXES AND SE	PECIAL ASSE	SSMENTS			PAGE NO	1000	
OWNER'S NAME MAILING ADDRESS	LAND	DESCRIPTION IMPROVEMENTS TOTA	L VALUE	TAXES CHARGED	DECEMBER TAXES	PENALTY	JUNE TAXES	PENALTY	TOTAL	C.D. DATE	МЕМО
3-24-88 TRNSF TO 18-081-120	0.000 STE	PHENS, CHARLES	L. & J(								
					••••••		•••••	••••••			
TEPHENS, CHARLES LESTER & JOA RT.1 BOX 578	0000.00A	RES USE COD	E 510			19 m m					
	0										
PROCTORVILLE, OHIO 45669-000 ARCEL-ID 18-081-1300.000	1,170	27,830	29,000								
ARCEL-ID 18-081-1300.000	1,170 HOMESITE V 1,170	ALUE LISTED BEL 27,830	0W 29,000								
ARCEL-ID 18-081-1300.000 TEPHENS, CHARLES LESTER & JOA	1,170 HOMESITE V 1,170	ALUE LISTED BEL 27,830 OVERLOOK SUBDIV	OW 29,000					••••••		•••••	
ARCEL-ID 18-081-1300.000	1,170 HOMESITE V 1,170 -00-00 3 0000.00A	ALUE LISTED BEL 27,830 OVERLOOK SUBDIV RES USE COD	OW 29,000 E 500	24				••••••		••••	

	-00-00 4 0 0000.00A	RES USE COD	DE 500			
PROCTORVILLE OHIO 45669		00				
AVIS, HERMAN E. JR. & DORIS S RT. 1, BOX 579	-00-00 5 0000.00A	OVERLOOK SUBDI	[V.			
PROCTORVILLE OHIO 45669 PARCEL-ID 18-081-1600.000	1,930		1,930			
				miteo PA Minntinkon,	wa 25not	
RAINES, MICHAEL E. & SUSAN A. 109 VALLEY VIEW DRIVE HUNTINGTON, W.V. 25704 PARCEL-ID 18-081-1700.000	6 OVERLOOK	RES USE CO	DE 500	aller per than a	Marine MA	
HUNTINGTON, W.V. 25104 ARCEL-ID 18-081-1700.000	1,930	00	1,930	M& Hildey Anne	Chaulder	
YORK, VICTOR SHERMAN & YORK, J ENNIFER LYNN KENDALL	A00.0000	RES USE CO				
6339 ARACOMA DR. HUNTINGTON, W. VA. 25705 PARCEL-ID 18-081-1800.000	1,930		1,930			
		OVERLOOK SUBDI				
YORK, VICTOR SHERMAN & YORK, J ENNIFER LYNN KENDALL	1 -00-00 X	RES USE CO				
HONTINGTON 10 082-0100 000	and the second se	00	1,930			
MACRI, DON T. & BETTY R. 3242 CHASE STREET	0000.00A	UVERLOOK SCORE				
HUNTINGTON, W. VA. 25704 \$14,000 SALE ON 8/12/85			1,930			
PARCEL-ID 18-082-0200.000				••••••		
MACRI, DON I. & BETTY R. 3242 CHASE STREET	-00-00 10 0000.00A	U UVERLOOK SODD				
HUNTINGTON, W. VA. 25704 \$14,000 SALE ON 8/12/85 PARCEL-ID 18-082-0300.000	and the second se		1,930			
ROSWALL, DAVID & CORA RT. 1 BOX 575	-00-00 11 0000.00A	1 OVERLOOK SUBD RES USE CO	JDE 500			
PROCTORVILLE, OHIO PARCEL-ID 18-082-0400.000	1,930	00	1,930			
	200000000000000000000000000000000000000					_

OWNER'S NAME MAILING ADDRESS	And the second	SCRIPTION	AL VALUE	TAXES CHARGED	DECEMBER	PENALTY	JUNE TAXES	DENAL TY	PAGE NO	CD	
			IL VALUE		TAXES		TAXES	PENALTY	DELINQUENT	DATE	МЕМО
DSWALL, DAVID L.	-00-00 12 OVE										
RT. 1 BOX 575 PROCTORVILLE, OHIO	0000.00A	RES USE CODI	E 510								
ARCEL-ID 18-082-0500.000	1,930 1	4.200	16,130								
	Propheter States and a state of the state of	14,200	16,130								
DSWALL, DAVID L. RT. 1 BOX 575	-00-00 13 OVE	ERLOOK SUBDI	v.	••••••	••••••	••••••					
PROCTORVILLE, OHIO ARCEL-ID 18-082-0600.000		RES USE CODI									
	1,930	00	1,930								
SWALL, DAVID L. AND CORA E.	-00-00 14 OVE	ERLOOK SUBDI	IV.	•••••	••••••						
PROCTORVILLE 45669		RES USE CODI			-			1			
ARCEL-ID 18-082-0700.000	1,930	00	1,930								1111111
DSWALL, DAVID L. & CORA E.	-00-00 15 OVE	ERLOOK SUBDI	IV.	•••••	••••••••		••••••				•
RT 1 BOX 575 PROCTORVILLE, OHIO 45696	0000.00A		E 500								
ARCEL-ID 18-082-0800.000	1,930	00	1,930					1			
DSWALL, DAVID L. & CORA E.	-00-00 16 OVE	ERLOOK SUBDI	IV.	••••••			•••••				
PROCTORVILLE, OHIO 45696	0000.00A	RES USE COD	E 500								
ARCEL-ID 18-082-0900.000	1,930	00	1,930								
REMEANS, ELDON D.	-00-00 17 OVE	ERLOOK SUBDI	IV.	••••••		••••••					
RT. 1 NOX 574 PROCTORVILLE, OHIO 45669	0000.00A										
ARCEL-ID 18-082-1000.000	1,730 1 HOMESITE VALUE		16,290 .0W			10000		T			
	1,730 1	14,560	16,290								
	-00-00 18 OVE										•
PROCTORVILLE, OHIO 45669 ARCEL-ID 18-082-1100.000	1,930		1,930								
											an and
ROWNING, ALLEN & BLANCHE C. ITIZENS MORTGAGE CORP.	-00-00 20 OVE	RES USE COD									•
019 C/O FIREMAN'S FUND MORT. CORP			1,930		The second						
27555 FARMINGTON ROAD P. 0. BOX 1800	1,,,,,	00	1,750								
FARMINGTCN HILLS, M 48018 ARCEL-ID 18-082-1200.000					and the second			10055			
ROWNING ALLEN A	-00-00 19 OVE										
ITIZENS MCRTGAGE CORP.		RES USE COD									
C/O FIREMAN'S FUND MORT. CORP			17,030								
27555 FARMINGTON ROAD P. C. BOX 1800	HOMESITE VALUE		17,030		10.012						
FARMINGTON HILLS, M 48018											
TAX RATE 00 A/R RED FACTOR 04.0546	LAWRENCE			AND DUPLICATE OF REAL				INT	TAX YEAR EREST RATE		•
OTH RED FACTOR 05.2538 T	TAX DISTRICT 18-						01/20	/89	PAGE NO	2703	
OWNER'S NAME MAILING ADDRESS		SCRIPTION	TAL VALUE	TAXES CHARGED	DECEMBER	PENALTY	JUNE TAXES	PENALTY	TOTAL DELINQUENT	C.D. DATE	
ARCEL-ID 18-082-1300.000											
ILLETTE, PAUL	-00-00 21 DVE	ERLOOK SUBDI	IV.								
RT. 1 BOX 590 PROCTORVILLE, OHIO	1,930		1,930		100						
ARCEL-ID 18-082-1400.000	1,950	00	11,30								
			TV					The second	COLUMN T	1 1	19 10 10 10 10 10
HEPHERD, MICHAEL R. & EBECCA L.	-00-00 22 OVE									1 : 1	

.

-

PROCTORVILLE, OHIO 45669-0000	1,930	00 1,930	
ARCEL-ID 18-082-1500.000			
9-19-88 29.72	A CONTRACTOR OF CONTRACTOR		 
HEPHERD, MICHAEL R. &	-00-00 23 OVERLO 0000.00A RES	OK SUBDIV.	
PROCTORVILLE, OHIO 45669-0000 ARCEL-ID 18-082-1600.000	1,050	00 1105	
9-19-88 25.41			
AVIS, HERMAN E. JR. & DORIS S	-00-00 24 DVERLO 0000.00A RES	OK SUBDIV.	
RT. 1, BOX 579 PROCTORVILLE, OHIO 45669 ARCEL-ID 18-082-1700.000			
ARCEL-10 18-082-1100.000			
AVIS, HERMAN E. JR. & DORIS S RT. 1. BOX 579	-00-00 25 OVERLO 0000.00A RES	UN SUDDIA.	
PROCTORVILLE, OHIO 45669	1,170 20,5 HOMESITE VALUE LI	80 21,75	
	1,170 20,5	80 21,75	 
AVIS, HERMAN E. JR. & DORIS S RI. 1, BOX 579	-00-00 26 DVERLO 0000.00A RES		
PROCTORVILLE, OHIO 45669 ARCEL-ID 18-083-0100.000			
	and the second		
AVIS, HERMAN E. AND DURIS S.	-00-00 27 OVERLO 0000.00A RES		
PROCTORVILLE, OHIO 45669 ARCEL-ID 18-083-0200.000	1,170 13,4		
5529 OHIO RIVER RD.	0000.00A RES	USE CODE 51	
HUNTINGTON, W.VA. 25702-0000 PARCEL-ID 18-083-0300.000	1,170		
11-18-88 1.98			 
5529 OHIO RIVER RD.	-00-00 29 OVERLO 0000.00A RES	S USE CODE 50	
	1,170	00 1,17	
11-18-88 1.98			

6

OWNER'S NAME MAILING ADDRESS	DESCRIPTION LAND IMPROVEMENTS	TOTAL VALUE	TAXES CHARGED	DECEMBER	PENALTY	JUNE PENALTY	TOTAL C.D.	
							DELINQUENT DATE	МЕМО
MITH, MARSHALL AND MARY LOU RT. 1 BOX 586	-00-00 30 OVERLOOK	SUBDIV. E CODE 500			••••••	••••••	•••••••	
PROCTORVILLE, OHIO 45669-000 ARCEL-ID 18-083-0500.000	)	1,170						
					1			
T. 2	-00-00 31 OVERLOOK	SUBDI V.			•••••	•••••	•••••••	
PROCTORVILLE, OHIO ARCEL-ID 18-083-0600.000	0000.00A US	E CODE 610						
	110 00	110						
AITH, MARSHALL L. & MARY LOU	-00-00 32 OVERLOOK	SUBDIV.			••••••			
	ST.HY.EASE.NO.7LA W	E CODE 610						
	110 00	110						
TTH, MARSHALL LEE & MARY LOU	-00-00 33 OVERLOOK	SUBDI V.						
PROCTORVILLE, OHIO 45669-0000	0000.00A RES USI	E CODE 500						
	1,530 00							
AITH, MARSHALL AND MARY LOU T. 1 BOX 586	-00-00 34 OVERLOOK	SUBDI V.	••••••		•••••	•••••	•••••	
ROCTORVILLE, OHIO 45669-0000 RCEL-ID 18-083-0900.000	)	E CODE 500						
		1,530						
TTH, MARSHALL LEE & MARY LOU T. 1 BOX 586	-00-00 35 OVERLOOK :	SUBDIV. E CODE 500			•••••	•••••	••••••	
ROCTORVILLE, DHID 45669-0000		1,530						
T. 1 BOX 586	0000.00A RES US	SUBDIV. E CODE 500	1					
RCEL-ID 18-083-1100.000	1,530 00	1,530						
ITH, MARSHALL LEE & MARY LOU	-00-00 37 OVERLOOK	SUBDIV						
T. 1 BOX 586 PROCTORVILLE, OHIO 45669-0000	0000.00A RES US	E CODE 500						
	1,530 00	1,530						
ITH, MARSHALL LEE & MARY LOU	-00-00 38 OVERLOOK				•••••		•••••	
25 2ND AVENUE	0000.00A RES US	E CODE 510						
	1,530 10,540	12,070						
	-00-00 39 OVERLOOK	SUBDI V.	••••••		•••••		••••••	
ROCTORVILLE, OHIO 45669		E CODE 500						
RCEL-ID 18-083-1400.000	1,530 11,390	12,920						
					1			
				State 1				
			-				-	
							V	
TAX RATE	GENER		D DUPLICATE OF REAL ESTATE TAXES AND			INT	TAX YEAR 1988	
	AX DISTRICT 18-ROME T					01/20/89	PAGE NO 2705	
OWNER'S NAME MAILING ADDRESS	DESCRIPTION LAND IMPROVEMENTS	TOTAL VALUE	TAXES CHARGED	DECEMBER TAXES	PENALTY	JUNE TAXES PENALTY	TOTAL C.D. DELINQUENT DATE	MEMO
LIS, WILLIAM RILEY & STELLA	-00-00 40 OVERLOOK 0000.00A RES US	SUBDIV.						
RT. 1, BOX 576           PRCTORVILLE, OHIO           45669           PRCEL-ID           18-083-1500-000		1,530		-				
ARCEL-ID 18-083-1500.000	HOMESITE VALUE LISTE	DBELOW		a when				
LIS, WILLIAM RILEY. & STELLA	-00-00 41 OVERLOOK	SUBDI V.	••••••	••••••••	••••••		•••••	
RT. 1, BOX 576 PROCTORVILLE, OHIO 45669	0000.00A RES US	E CODE 510						
DODIONTILLLI UNIO 4000	1,530 13,100							

.

SCOTTOWN, CH. ARCEL-ID 18-083-1700.000	1,530	00	1,530				
				 •••••	••••••	•••••	
AYES. FRED L. & PATTY L.	-00-00 43 0000.00A	OVERLOOK SUE	BDI V.				
CCOTTOWN OH	1,530	00	1,530				
VERBY, ANNA H. & KIMBER-LOU RT. 1 BOX 397	-00-00 44	OVERLOOK SUE RES USE C	BDI V.				
THE AROUNTLES OUTC LELLO	1,530	00	1,530				
	Ister and and			 			
VERBY, ANNA H. & KIMBER-LOU	-00-00 45	OVERLOOK SUE RES USE (					
		00					
VVERBY, ANNA H. & KIMBER-LOU RT. 1 BOX 397		OVERLOOK SUE					
PROCTORVILLE, OHIO 45669 PARCEL-ID 18-084-0300.000		00					
DVERBY, ANNA H. & KIMBER-LOU RT. 1 BOX 397	-00-00 47	OVERLOOK SUE	JBDIV.				
PROCTORVILLE, OHIO 45669 PARCEL-ID 18-084-0400.000	And the second se	00	7				
SHEPHERD, TERRY A. & LORITA T.	0000.00A	RES USE	CODE 500				
PROCTORVILLE, OHIO 45669-000 PARCEL-ID 18-084-0500.000	0 1,530	00	1,530				
09-19-88 23.56				 		•••••	
	00-00 49	OVERLOOK SU	JBDIV.				
RT. 1, BOX 568 PROCTORVILLE, OHIO 45669-000	0000.00A	RES USE 1					
PARCEL-1D 18-084-0600.000		ALUE LISTED	BELOW				
	-						

6

•

OWNER'S NAME MAILING ADDRESS	LAND	DESCRIPTION IMPROVEMENTS TOTAL	LVALUE	TAXES CHARGED	DECEMBER TAXES	PENALTY	JUNE TAXES PEN	ALTY TOTAL	T C.D. DATE	МЕМО
No. of Concession, Name	1,850	11,980	3,830							
9-19-88 207.03								10000		
VERBY, ANNA H. & KIMBER-LOU RT. 1 BOX 397	-00-00 50 0000.00A	OVERLOOK SUBDI				••••••	••••••	••••		
PROCTORVILLE, OHIO 45669 ARCEL-ID 18-084-0700.000		RES USE CODE	500		- 10.7-			1000		
	1,330	00	1,330		1.0.0					
VERBY, ANNA H. & KIMBER-LOU	-00-00 51	OVERLOOK SUBDI								
RT. 1 BOX 397 PROCTORVILLE, OHIO 45669	0000.00A	RES USE CODE								
ARCEL-ID 18-084-0800.000	120	00	120		-	-		-		
VERBY, ANNA H. & KIMBER-LOU	-00-00 52	OVERLOOK SUBDI								
RT. 1 BOX 397 PROCTORVILLE, OHIO 45669	0000.00A	RES USE CODE	500							
ARCEL-ID 18-084-0900.000	120	00	120			a all				
VERBY, ANNA H. & KIMBER-LOU	-00 00 00									
RT. 1 BOX 397	0000.00A	OVERLOOK SUBDI	500							
PROCTORVILLE, OHIO 45669 ARCEL-ID 18-084-1000.000	120	00	120							
VERBY, ANNA H. & KIMBER-LOU RT. 1 BOX 397	-00-00 54	RES USE CODE								
PROCTORVILLE, OHIO 45669 ARCEL-ID 18-084-1100.000	120	00	120							
VERBY, ANNA H. & KIMBER-LOU RT. 1 BOX 397	-00-00 55	RES USE CODE	- 500					•••••	•••••	
PROCTORVILLE, OHIO 45669 ARCEL-ID 18-084-1200.000	120	00	124							
	120	00	120							
VERBY, ANNA H. & KIMBER-LOU RT. 1 BOX 397	-00-00 56	OVERLOOK SUBDI			•••		•••••	• • • • • • • • • • • • • • • • • • • •		
PROCTORVILLE, OHIO 45669		RES USE CODE								
ARCEL-ID 18-084-1300.000	120	00	120							
VERBY, ANNA H. & KIMBER-LOU	-00-00 57	OVERLOOK SUBDI				••••••	•••••••••	•••••		
RT. 1 BOX 397 PROCTORVILLE, OHIO 45669	0000.00A	RES USE CODE	500							
ARCEL-ID 18-084-1400.000	120	00	120				CONTRACTOR OF	12 1 1 1 1		
VER BY, ANNA H. & KIMBER-LOU	-00-00 58	OVERLOOK SUBDI			••••	• • • • • • • •	••••••	••••		
RT. 1 BOX 397 PROCTORVILLE, OHIO 45669	0000.00A	RES USE CODE	500		1	-				
ARCEL-ID 18-084-1500.000	120	00	120							
	-00.00.00									
VEREY, ANNA H. & KIMBER-LOU RT. 1 BOX 397	-00-00 59 0000.00A	RES USE CODE								
PROCTORVILLE, OHIO 45669 ARCEL-ID 18-084-1600.000	120	00	120							
and a subscription of the state of										
									-	
				•						
			VIIOT AN				OPEDTY	TAV VE	AR 1988	
A/R RED FACTOR 04.0546	LAWRENCE	COL	JNTY REAL	ESTATE TAXES ANI			01/20/89	INTEREST RA		
	AX DISTRICT	18-ROME TWP-FA	REAND S		AFORMATA			TOTAL		
OWNER'S NAME MAILING ADDRESS	LAND	DESCRIPTION IMPROVEMENTS TOTA	L VALUE	TAXES CHARGED	DECEMBER	PENALTY	JUNE TAXES PE	NALTY DELINQUE	NT DATE	MEMO

1616 
 EARLY, DANIEL F.
 -00-00 61 OVERLOOK SUBDIV.

 C/D JOHN FETTY
 0000.00A
 RES USE CODE 510

 RT. 1 BPX 587
 1,170 13,670 14,840

 PARCEL-ID 18-084-1800.000
 1,170 13,670 14,840
 -----6 1,170 13,670 14,840 HOMESITE VALUE LISTED BELOW 1,170 13,670 14,840 -00-00 62 OVERLOOK SUBDIV. 0000.00A RES USE CODE 500 ---------6 SMITH, MARSHALL & MARY LOU RT.1 BOX 586 PROCTORVILLE, OHIO 45669-0000 -6 11

6

6

6

¢

PROCTORVILLE, OHIO 45669-0000 ARCEL-ID 18-085-0100.000	1.170	00	1.170			
		OVERLOOK SUB	DI V.			
MITH, MARSHALL & MARY LOU RT.1 BOX 586	0000.00A	RES USE CI	DE 500			
PROCTORVILLE. OHIC 45669-0000						
ARCEL-ID 18-085-0200.000	1,170	00	1,170			
WITH MADSHALL S MARY INI	-00-00 64	UVERLUUK JUDI				
PT. 1 BOX 586	0000.00A	RES USE CI	UDE DOU			
PROCIORVILLE, OHIO 45669-0000	1 170	00	1.170			
ARCEL-ID 18-085-0300.000	1,170	00				
				•••••••••••••••••••••••••••••••••••••••		
PT. 1 BOX 586	0000.00A	RES USE C	002 500			
PROCTORVILLE, OHIO 45669-0000 ARCEL-ID 18-085-0400.000	1.170	00	1,170			
ANOLE ID IT THE						
SMITH, MARSHALL LEE & MARY LUU	-00-00 66	RES USE C	ODE 500			
hier box see						
PARCEL-ID 18-085-0500.000	1,170	00	1,170			
	-00-00 67	OVERLOOK SUB	DI V.			
MITH, MARSHALL LEE & MARY LOU RT.1 BOX 586	0000.00A	RES USE C	ODE 500			
PROCTORVILLE. OHIO 45669-0000			1 170			
SMITH, MARSHALL LEE & MARY LOU	-00-00 68	OVERLOOK SUB	DI V.			
RT. 1 BUX 586				The second s		
PROCTORVILLE, OHIO 45669-0000	640	00	640			
SMITH, MARSHALL LEE & MARY LUU	00 00 01	0 ES 115E C	ODE 510			
RT. 1 BOX 586	0000.004	HES OSE O				
RT. 1 BOX 586 PROCTORVILLE, OHIO 45669-0000 PARCEL-ID 18-085-0800.000	1,690	19,920	21,610		and a second	
			1000			
					6	

OWNER'S NAME MAILING ADDRESS	LAND	DESCRIPTION IMPROVEMENTS TOTAL	VALUE	TAXES CHARGED	DECEMBER	PENALTY	JUNE TAXES	PENALTY TOTAL DELINQUENT	C.D. DATE MEMO
ITH. MARSHALL & MARY LOU	-00-00 70	OVERLOOK SUBDIV.							
T. 1 BCX 586 PROCTORVILLE, OHIO 45669-0000	0000.00A	RES USE CODE	500						
RCEL-ID 18-085-0900.000	1,890	00 1							
IITH, SUSAN T. 1. BOX 587 AA	-00-00 71	OVERLOOK SUBDIV				••••••			
	0000.00A 10 1,010	RES USE CODE	500						
ITH, SUSAN	-00-00 72	OVERLOOK SUBDIV.							
T. 1, BOX 587 AA ROCTORVILLE, OHIC 45669	0000.00A	RES USE CODE	510						
RCEL-ID 18-085-1100.000	1,090	10,970 12	2.060						
ITH, MARSHALL & MARY LOU		OVERLOOK SUBDIV						••••••	
T. 1 BOX 586 ROCTORVILLE, OHIC 45669-0000 RCEL-ID 18-085-1200.000	0000.00A	RES USE CODE	500						
RCEL-ID 18-085-1200.000	890	00	890						
ITH, MARSHALL & MARY LOU T.1 BOX 586		OVERLOOK SUBDIV				••••••		••••••	
T.1 BOX 586 ROCTORVILLE, OHIO 45669-0000 RCEL-ID 18-085-1300.000	0000.00A 0 930								
RCEL-ID 18-085-1300.000	930	00	930		1				
ITH, MARSHALL & MARY LOU T. 1 BOX 586	-00-00 75	OVERLOOK SUBDIV				••••••	•••••		
ROCTORVILLE, OHIO 45669-0000 RCEL-ID 18-085-1400.000	0000.00A 0 930		930					Carlos Carlos	
		OVERLOOK SUBDIV.							
7 FAIRFAX DR. UNTINGTON, W. VA. 25705	970								
RCEL-ID 18-085-1500.000									
LEN, MARY E. ET-AL D MRS. PEGGY CODK		OVERLOOK SUBDIV							
61 FCREST RD. UNTINGTON, W. VA. RCEL-ID 18-085-1600.000	1,610		1,610						
RROW, JEWELL T. 1. BOX 297					•••••••	••••••	••••••	••••••	
T. 1, BOX 297 ROCTORVILLE, OHIO RCEL-ID 18-085-1700.000	0000.00A 640		500 640						
CEL-1D 18-085-1700.000									
RROW, JEWELL O OVERBY, ANN	-00-00 79 0000.00A	OVERLOOK SUBDIV							
ROCTORVILLE, OHIO 45669	1,170		1,170						
RCEL-ID 18-085-1800.000	-00-00.00	OVERLOCK SUBDIV							
RROW, JEWELL F. 1, BOX 297		RES USE CODE							
				-					
				•					
TAX RATE AND ALL TAX RA	LAWRENCE			ND DUPLICATE OF REAL				TAX YEAR INTEREST RATE	
A/R RED FACTOR 04.0546 OTH RED FACTOR 05.2538		18-ROME TWP-FAI			LUIAL ASS	Suren 18	01/20	D/89 PAGE NO	2709
OWNER'S NAME MAILING ADDRESS	LAND	DESCRIPTION IMPROVEMENTS TOTAL	L VALUE	TAXES CHARGED	DECEMBER TAXES	PENALTY	JUNE TAXES	PENALTY TOTAL DELINQUENT	T DATE MEMO
		TOTA							
ROCTÓRVILLE, OHIO RCEL-ID 18-086-0100.000	1,170	00	1,170						
						••••••			
E, OKEY & IMOGENE .O. BOX 138	-00-00 81 0000.00A	L OVERLOOK SUBDIV	v.						
IDKIFF, W. VA. 25540-000 RCEL-ID 18-086-0200.000			1,170						
						••••••		••••••	
E, CKEY & IMOGENE		THERE DOY CHOOT							

•

	and the second states of the second states and		
	-00-00 83 OVERLOOK SUBDIV. 0000.00A RES USE CODE		
MIDKIEF. W. VA. 25540-0000			
the second s			
RT. 1 BOX 587A	0000.00A RES USE CODE		
PROCTORVILLE, OH. 45669-0000 ARCEL-ID 18-086-0500.000	HOMESITE VALUE LISTED BELOW	W	
	1,170 10,440 11		•••••
VERBY, ANNA H. & KIMBER-LOU	-00-00 85 OVERLOOK SUBDIV. 0000.00A RES USE CODE		
ANOLE IN IT THE AND	1,170 00 1		
NVERBY, ANNA H. & KIMBER-LOU	-00-00 86 OVERLOOK SUBDIV. 0000.00A RES USE CODE	500	
	1,170 00 1		
	-00-00 87 OVERLOOK SUBDIV. 0000.00A RES USE CODE		
6325 PEARIDGE RD. HUNTINGTON, W. VA. 25701-0000	930 00	930	
ARCEL-ID 18-086-0800.000	THE REAL OVERLOOK SUBDIV.		
THOMPSON, JACK A. & MARGARET	0000.00A RES USE CODE	500	
6325 PEARIDGE RD. HUNTINGTON, W. VA. 25701-0000 PARCEL-ID 18-086-0900.000			
THOMPSON, JACK 6325 PEA RIDGE RD.	0000.00A RES USE CODE	500	
PARCEL-ID 18-086-1000.000	150		
THOMPSON, JACK	-00-00 89 OVERLOOK SUBDIV		
THOMPSON, JACK 6325 PEA RIDGE RD. HUNTINGTON, W.VA. 25705-0000		500	

OWNERS NAME         Determining         TAXES COUNCED         PARALTY         PARALTY </th <th>TAX RATE 37:70 A/R RED FACTOR 04.0546 OTH RED FACTOR 05.2538</th> <th>LAWRENCE TAX DISTRICT</th> <th>GENERAL TAX LIST A COUNTY RE 18-ROME TWP-FAIRLAND</th> <th>AND DUPLICATE OF REAL AL ESTATE TAXES AND S.D.</th> <th>AND PUBLIC</th> <th>UTILITY PR</th> <th>OPERTY 01/20</th> <th>INTE</th> <th>TAX YEAR I</th> <th></th> <th></th>	TAX RATE 37:70 A/R RED FACTOR 04.0546 OTH RED FACTOR 05.2538	LAWRENCE TAX DISTRICT	GENERAL TAX LIST A COUNTY RE 18-ROME TWP-FAIRLAND	AND DUPLICATE OF REAL AL ESTATE TAXES AND S.D.	AND PUBLIC	UTILITY PR	OPERTY 01/20	INTE	TAX YEAR I		
		LAND	and the second	TAXES CHARGED	DECEMBER	PENALTY			TOTAL		
Normality 14/2         Normali		-	TOTAL VALUE		TAXES	A CITAL IT	TAXES	PENALTY	DELINQUENT	DATE M	EMO
Index adds max adds				The second second		1000					
Market Res         Property Structure         Property Struct	THUMPSUN. JACK	-00-00 01	OVERIOOK CURDEN	••••••							
MALEL-D L H=MB-L200-000       430       00       430       00       430         ASS 56 4 RDE 80.       0000.000       450 000       0000.000       450 000       450         SMECL-D L H=MB-L00.000       0000.000       450 000       0000.000       450 000       450 000         SMECL-D L H=MB-L00.000       0000.000       450 000       1100       0000.000       450 000         SMECL-D L H=MB-L00.000       0100.000       450 000       1110       00       1110       00       1110         SMECL-D L H=MB-L00.000       1110       00       1110       00       1110       00       1110         SMECL-D L H=MB-L00.000       1110       00       1110       00       1110       00       1110         SMECL-D L H=MB-L00.000       1110       00       1110       00       1110       00       1110         SMECL-D L H=MB-L00.000       1110       00       1110       00       1110       00       1100       00       1100       00       1100       00       1100       00       100       00       100       00       100       00       100       00       100       00       100       00       100       100       00	HUNTINGTON, W.VA. 25705-000	0000.00A	RES USE CODE 500			1					
mass 3/2 file         mass 3/2 file       mass 3/2 file       mass 3/2 file       mass 3/2 file       mass 3/2 file         mass 3/2 file       mass 3/2 file       mass 3/2 file       mass 3/2 file       mass 3/2 file         mass 3/2 file       mass 3/2 file       mass 3/2 file       mass 3/2 file       mass 3/2 file         mass 3/2 file       mass 3/2 file       mass 3/2 file       mass 3/2 file       mass 3/2 file         mass 3/2 file       mass 3/2 file       mass 3/2 file       mass 3/2 file       mass 3/2 file         mass 3/2 file       mass 3/2 file       mass 3/2 file       mass 3/2 file       mass 3/2 file         mass 3/2 file       mass 3/2 file       mass 3/2 file       mass 3/2 file       mass 3/2 file         mass 3/2 file       mass 3/2 file       mass 3/2 file       mass 3/2 file       mass 3/2 file       mass 3/2 file         mass 3/2 file       mass 3/2 file       mass 3/2 file       mass 3/2 file       mass 3/2 file       mass 3/2 file       mass 3/2 file         mass 3/2 file       mass 3/2 file       mass 3/2 file       mass 3/2 file       mass 3/2 file       mass 3/2 file       mass 3/2 file       mass 3/2 file       mass 3/2 file       mass 3/2 file <t< td=""><td>PARCEL-10 18-086-1200.000</td><td>450</td><td></td><td></td><td></td><td></td><td></td><td></td><td></td><td></td><td></td></t<>	PARCEL-10 18-086-1200.000	450									
North Tool, N.Y., Toology 000-004         Applied Call B + 000	THUMPSUN, JACK	-00-00 92	OVERLOOK SUBDLY.	•••••••							
APRCEL-10 II-06-1300.000         90         90         90         90           FT :         State 7.50         0000-000         1110         00         1111           State 7.50         0000-000         RES 130000         0000-000         1110         00         1110           State 7.50         0000-000         RES 130000         0000-000         RES 130000         0000-000         RES 130000           State 7.50         0000-000         RES 1500         0000-000         RES 1500         0000-000         RES 1500           State 7.50         0000-000         RES 1500         0000-000         RES 1500         0000-000         RES 1500           State 7.50         0000-000         RES 1500         0000-000         1110         0000-1100         1100	HUNTINGTON, W.VA. 25705-000	0000.00A	RES USE CODE 500								
Bit 1,	PARCEL-ID 18-086-1300.000	930	00 930								
No. L. 2013 560         JUDDO-DAX         RES USE CODE 500           SPECIE 10 1500-1600-0000         L110         D0         L110           SPECIE 10 1500-1600-0000         L110         D0         L110           SPECIE 10 1500-1600-0000         L110         D0         L110           SPECIE 10 1500-1000-0000         SPECIE 10 1500-1000         SPECIE 10 1500-1000         SPECIE 10 1500-1000           SPECIE 10 1500-1000-0000         L100         D000-000         RES USE CODE 500         L000           SPECIE 10 15000         L000         D000-000         RES USE CODE 500         L000         L000           SPECIE 10 150000         L000         D000-000         RES USE CODE 500         L000         L000           SPECIE 10 150000         L000         D000-000         RES USE CODE 500         L000         L000         L000         L000	SMITH, M. L.	-00-00 03									
ARACLE 10         LIND         DO         LIND           Bit L 100 * 30         0000-503 * FE USE CONF 500         0000-503 * FE USE CONF 500         0000-503 * FE USE CONF 500           Bit L 100 * 30         0000-503 * FE USE CONF 500         0000-503 * FE USE CONF 500         0000-503 * FE USE CONF 500           Bit L 200 * 500         0000-503 * FE USE CONF 500         0000-503 * FE USE CONF 500         0000-503 * FE USE CONF 500           Setter 10         1000 * 100         0.1170         0000-1170         0000-1170           Setter 10         1000 * 100         1.170         0000-1170         0000-100           Setter 10         1000 * 1000         1.170         0000-100         1.170           Setter 10         1000 * 1000         1.170         1.170         1.170           Setter 10         1000 * 1000         1.170         1.170         1.170           Setter 10         1000 * 1000         1.170         1.170         1.170           Setter 10         1000 * 1000 <td>RT. 1 BOX 586</td> <td>0000 004</td> <td>RES USE CODE 500</td> <td></td> <td>1 States of</td> <td></td> <td></td> <td></td> <td></td> <td></td> <td></td>	RT. 1 BOX 586	0000 004	RES USE CODE 500		1 States of						
Mill R. L.: More and the set of the	PARCEL-ID 18-086-1400.000	1,170	00 1,170								
Macheney Line         Macheney	SMITH. N. L.	-00-00 0									
ARCEC-10 18-08-150,000       1,170       00       1,170       00       1,170         SHIT, A. L.       -00-00 59 OVELCOX SUBJY, FROM THE STORE CONSTRUCT       -00-00 59 OVELCOX SUBJY, FROM THE STORE CONSTRUCT       000       000       000         SHIT, A. L.       -00-00 59 OVELCOX SUBJY, FROM THE STORE CONSTRUCT       000	NI. I DUA 300	A00.000	RES USE CODE 500								
Millin R. L. 30         -305-00 45 UVERLOK SUBRY.           MORCHWEILE, DIT-08-160.000         1.170         0.1170           MILLING         -005-00 46 UVERLOK SUBRY.         -005-00 46 UVERLOK SUBRY.           MORCHWEILE, DIT-08-160.000         -005-00 47 UVERLOK SUBRY.         -005-00 47 UVERLOK SUBRY.           MILLING         -005-00 47 UVERLOK SUBRY.         -005-00 47 UVERLOK SUBRY.           MORCHWEILE, DIT-08-1700.000         -300-00 47 UVERLOK SUBRY.         -005-00 47 UVERLOK SUBRY.           MORCHWEILE, DIT-08-1700.000         -300-00 47 UVERLOK SUBRY.         -005-00 47 UVERLOK SUBRY.           MORCHWEILE, DIT-08-1700.000         -300-00 47 UVERLOK SUBRY.         -005-00 47 UVERLOK SUBRY.           MORCHWEILE, DIT-08-180.000         -300-00 47 UVERLOK SUBRY.         -005-00 47 UVERLOK SUBRY.           MORCHWEILE, DIT-08-180.000         -005-00 47 UVERLOK SUBRY.         -005-00 47 UVERLOK SUBRY.           MORCHWEILE, DIT-08-180.000         -005-00 47 UVERLOK SUBRY.         -005-00 47 UVERLOK SUBRY.           STITH, MASSHALL & MARY LOU         -005-00 47 UVERLOK SUBRY.         -005-00 47 UVERLOK SUBRY.           DO00-004 RES USE CODE 500         -000-00 47 UVERLOK SUBRY.         -005-00 47 UVERLOK SUBRY.           STITH, MASSHALL & MARY LOU         -005-00 47 UVERLOK SUBRY.         -005-00 47 UVERLOK SUBRY.           STITH, MASSHAL & MARY LOU         -005-00 47 UVERLOK SUBR	PARCEL-ID 18-086-1500.000	1,170	00 1,170		-						
RT BCX 58       0000-000       7425 025 CODE 500         PARCEL-10 14-000-100-0000       1x170       00       1x170         RT BCX 58       0000-000       1x170       00       1x170         RT BCX 58       0000-000       730       00       1x170         RT BCX 58       0000-000       730       00       1x170         RT BCX 58       0000-000       730       00       730         RT BCX 58       0000-000       1000       1200       1200         SATTM. MASHALL EE CARAY LOU       -00-00 39 OVERLOX SUBDIV- STATM. MASHALL EE CARAY LOU       -00-00 39 OVERLOX SUBDIV- STATM. MASHALL EE CARAY LOU       -00-00 39 OVERLOX SUBDIV- STATM. MASHALL E MARY LOU </td <td>смтты, м .</td> <td></td>	смтты, м .										
AACCE-10 18-08-160.0.000       1.110       00       1.170         SHITA, A. L.       -00-00.000       900       000         MARCE-10 18-08-1700.000       930       00       930         MARCE-10 18-08-1700.000       930       00       930         MARCE-10 18-08-1700.0000       1.100       1.100       1.100         MARCE-10 18-08-1700.0000       1.100       1.100       1.100         MARCE-10 18-08-1700.0000       1.100       1.100       1.100         MARCE-10 18-08-1700.0000       1.100       1.130       1.1350         MARCE-10 18-08-1800.0000       1.100       1.130       1.1350         MARCE-10 18-08-1800.0000       1.100       1.130       1.1350         MARCE-10 18-08-1800.0000       1.000       1.000       1.000         MARCE-10 18-08-1800.0000       1.000       0.000       1.000         MARCE-10 18-08-1800.0000       1.000       1.000       1.000         MARCE-10 18-08-1800.0000       1.000       1.000       1.000         MARCE-10 18-08-1900.0000       1.000       1.000       1.000         Stitts, MARSMALL & KAKY LUU       51-00.000       1.20       0.000.000       1.20         Stitts, MARSMAL & KAKY LUU       -00-00.000	RT. 1 BCX 586	A00.0000	RES USE CODE 500								
SMTH, M. L.	PROCTORVILLE, OHIO 45669-000 PARCEL-ID 18-086-1600.000	1,170	00 1,170								
BATH, N. L. 30         -00-00 46 OVERLOX SUBDIV.           DOIDSTOOD         930         00         930           PARCE-TO 18-08-1700.000         930         00         930           SMITH, N. L.         -00-00 97 OVERLOX SUBDIV.         -00-00 97 OVERLOX SUBDIV.           SMITH, N. L.         -00-00 97 OVERLOX SUBDIV.         -00-00 97 OVERLOX SUBDIV.           FXI L 18 0K 586         -00-00 97 OVERLOX SUBDIV.         -00-00 97 OVERLOX SUBDIV.           FXI L 18 0K 586         -00-00 97 OVERLOX SUBDIV.         -00-00 97 OVERLOX SUBDIV.           FXI L 18 0K 586         -00-00 97 OVERLOX SUBDIV.         -00-00 97 OVERLOX SUBDIV.           FXI L 18 0K 586         -00-00 97 OVERLOX SUBDIV.         -00-00 97 OVERLOX SUBDIV.           FXI L 18 0K 786         -00-00 97 OVERLOX SUBDIV.         -00-00 97 OVERLOX SUBDIV.           FXI L 18 0K 786         -00-00 97 OVERLOX SUBDIV.         -00-00 97 OVERLOX SUBDIV.           FXI L 20 K 786         -00-00 97 OVERLOX SUBDIV.         -00-00 97 OVERLOX SUBDIV.           FXI L 20 K 786         -00-00 97 OVERLOX SUBDIV.         -00-00 97 OVERLOX SUBDIV.           FXI L 20 K 786         -00-00 97 OVERLOX SUBDIV.         -00-00 97 OVERLOX SUBDIV.           FXI L 20 K 786         -00-00 97 OVERLOX SUBDIV.         -00-00 97 OVERLOX SUBDIV.           FXI L 20 K 786         FXI L XK 105 T AND DU											
TAUE NUMBER UND - 00-0000         930         930         930         930           STATE - 10 - 000 - 100 - 0000         300 - 000 - 930	SMITH, M. L. RT. 1 BOX 586	-00-00 96 0000.00A	RES USE CODE 500								
NUMERAL LAND NAMES         Description of the state	PRUCILRVILLE, UHIO 45669-000	0									
SMITH, M. L. Rit, T. BUT, SM.       D-0-0-0-0-0-0-0-0-0-0-0-0-0-0-0-0-0-0-0									and the second		
PROCEDURATILES, ONED 4-5669-0000 PROCEDID 18-086-100-000 INFO HAULANDO BREAK TAS SHITH, MASSARL LEE & MARY LOU -00-00 98 OVERLOX SUBDIV. ESS # FRO PROCEDURATES ONED 4-5669-000 IL-100 LOOP 00 1-000 IL-100 LOOP 00 1-000 IL-100 LOOP 00 IL-000 IL-100 LOOP 00 IL-000 IL-000 LOOP 00 IL-000 IL	SMITH, M. L.	-00-00 97	OVERLOOK SUBDIV.								
HOMESSTE VALUE LISTED BELOW         HOMESSTE VALUE LISTED BELOW         HATSHALL         HATSHALL LIE C MARY LOU         DOTO 99 BY OVERLOOK SUBDIV.           SKITH, MARSHALL LIE C MARY LOU         LESS WERD         LESS WERD         LESS WERD         LESS WERD         LESS WERD           PROCTORVILLE, OHIO 45669-000         1.090         00         1.090         0         I.090           SKITH, MARSHALL LIE C MARY LOU         -00-00 99 OVERLOOK SUBDIV.         -00-00 99 OVERLOOK SUBDIV.         -00-00 99 OVERLOOK SUBDIV.         -00-00 99 OVERLOOK SUBDIV.           SKITH, MARSHALL CH MARY LOU         -00-00 99 OVERLOOK SUBDIV.         -00-00 190 OVERLOOK SUBDIV.         -00-00 190 OVERLOOK SUBDIV.         -00-00 100 OVERLOOK SUBDIV.         -00-00 100 OVERLOOK SUBDIV.         -00-00 100 OVERLOOK SUBDIV.         -00-00 100 OVERLOOK SUBDIV.	PROCTORVILLE, OHIO 45669-000	0		14				-			
SMITH:         MACHAIL LEE C MAY LOU FROCTOR VILLE:         OHIO -00 39 OVERLOCK SUBDIV- ESS # 500         OHIO -00 00         OHIO		HOMESITE V	ALUE LISTED BELOW								
RT. 1. BCX 596       LESS W END         PMCCTEW1LE, OHIO 4564-0LES       LESS W END         OD00.00A       RES USE CODE 500         J. 090       00         III, PROSHALE LIEG MARY LOU       -00-00 98 DVERLOX SUBDY- 50000.00A         SMITH, MARSHALE LIEG MARY LOU       -00-00 99 DVERLOX SUBDY- 00000.00A         SMITH, MARSHALE LIEG MARY LOU       -00-00 99 DVERLOX SUBDY- 0000.00A         SMITH, MARSHALE LIEG AMAY LOU       -00-00 99 DVERLOX SUBDY- 0000.00A         SMITH, MARSHALE C MARY LOU       -00-00 99 DVERLOX SUBDY- 0000.00A         SMITH, MARSHALE C MARY LOU       -00-00 99 DVERLOX SUBDY- 0000.00A         SMITH, MARSHALE C MARY LOU       -00-00 99 DVERLOX SUBDY- 0000.00A         SMITH, MARSHALE C MARY LOU       -00-00 99 DVERLOX SUBDY- 0000.00A         SMITH, MARSHALE C MARY LOU       -00-00 99 DVERLOX SUBDY- 0000.00A         SMITH, MARSHALE C MARY LOU       -00-00 99 DVERLOX SUBDY- 0000.00A         SMITH, MARSHALE C MARY LOU       -00-00 99 DVERLOX SUBDY- 100000000         SMITH, MARSHALE C MARY LOU       -00-00 99 DVERLOX SUBDY- 100000000         SMITH, MARSHALL C MARY LOU       -00-00 100 DVERLOX SUBDY- 1000000000         SMITH, MARSHALL C MARY LOU       -00-00 100 DVERLOX SUBDY- 1000000000         SMITH, MARSHALL C MARY LOU       -00-00 100 DVERLOX SUBDY- 1000000000       1000         SMITH, MARSHALL MAR ANAY L											
PARCEL-10 18-087-0100,000 I 1090 00 1,090 PARCEL-10 18-087-0100,000 I 1090 00 1,090 PARCEL-10 18-087-0100,000 I 20 00 120 SNITH, MARSHALL LEE & MARY LOU PARCEL-10 18-087-0200,000 I 20 00 120 SNITH, MARSHALL & MARY LOU RT. 1 BUX 596 COMMENT SAME COMMENT SAM	RT. 1 BCX 586	LESS W END									
SMITH: MARSHALL LEE C MARY LOU       -00-00 99 OVERLOOK SUDDIV.         MARCEL-10 18-007-0200.000       SILTA: LASE MULACALA # END 0000.000       SILTA: SILTA: SILTA: LASE MULACALA # END 0000.000       SILTA: SILTA	PROCTORVILLE, OHIO 45669-000 PARCEL-ID 18-087-0100.000			and the second second							
PROCTORVILLE, 0H10       ST.HY.EASE,NO.6ALA # ENO         PARCEL-ID 18-087-0200.000       ST.HY.EASE,NO.6ALA # ENO         120       00       120         120       00       120         SHIH, MARSHALL & MARY LOU       -00-00 99 OVERLOOK SUBDIV.         RT. 1       BOX 586         AR RED SECTOR 04.0546       -00-00 99 OVERLOOK SUBDIV.         COUNTY REL ESTATE TAXE SAD       -00-00 99 OVERLOOK SUBDIV.         TAX RATE-OO       -00-00 99 OVERLOOK SUBDIV.         AR RED FACTOR 04.0546       LAWRENCE         GENERAL TAX LIST AND DUPLICA OF REAL AND PUBLIC UTILITY PROPERTY       TAX YEAR 1988         COUNTY REAL ESTATE TAXES AND SPECIAL ASSESSMENTS       01/20/99         INTERESTRATE       DESCRIPTION         COUNTY REAL ESTATE TAXES AND SPECIAL ASSESSMENTS       01/20/99         INTERESTRATE       DESCRIPTION         OWNERS MANES       DESCRIPTION         DESCRIPTION       DESCRIPTION         PARCEL-ID 18-087-0300.000       1,170         SATIL HAND MARY LOU       -00-00 100 OVER		1,090	00 1,090								
PARCEL-ID 18-087-0200.000       0000.00A       RES USE CODE 500         120       00       120         SHITH, MASJALL & MARY LOU       -00-00.99 GVERLOK SUBDIV. 0000.00A       -00-00.90 GVERLOK SUBDIV. 0000.00A       -00-00.90 GVERLOK SUBDIV. 0000.00A       -00-00.100 GVERLOK SUBDIV. 1.170       -00-00.100 GVERLOK SUBDIV. 0000.00A       -00-00.100 GVERLOK SUBDIV. 0000.00A       -00-00.100 GVERLOK SUBDIV. 1.170       -00-00.100 GVERLOK SUBDIV. 0000.00A       -00-00.100 GVERLOK SUBDIV. 1.170       -00-00.100 GVERLOK SUBDIV. 0000.00A       -00-00.100 GVERLOK SUBDIV. 0000.00A       -00-00.100 GVERLOK SUBDIV. 1.170       -00-				••••••		••••••	••••••			•••••	
SMITH, MARSHALL & MARY LOU         -00-00 99 OVERLOOK SUBDIV- D000.00A         -00-00 99 OVERLOOK SUBDIV- RES USE CODE 500         -00        <	PROCTORVILLE, DHIO PARCEL-ID 18-087-0200.000										
SMITH, MARSHALL & MARY LOU         -00-00 99 OVERLOOK SUBDIV- D000.00A         -00-00 99 OVERLOOK SUBDIV- RES USE CODE 500         -00        <		120	00 120								
SHITH, MARSHALL & MARY LOU       -00-00 99 OVERLOOK SUBDIV. 0000.000 RES USE CODE 500       -00-00 100 OVERLOOK SUBDIV. 0000.000 RES USE CODE 500         TAX RATE       GENERAL TAX LIST AND DUPLICATED FREAL AND PUBLIC UTILITY PROPERTY COUNTY PRATE DETATION OTH RED FACTOR 04.0546       TAX RED COUNTY PRATE ESTATE TAXES AND SPECIAL ASSESSMENTS 01/20/89       TAX YEAR 1988 INTEREST RATE PAGE NO         OWNERS NAME MAILING ADDRESS       DESCRIPTION LANG END       TAXES CHARGED       DESCRIPTION TAXES       TAXES PENALTY       OUNCL TO TAXES         PROCTOR VILLE, OHID 45669-0000       1,170       00       1,170       TAXES CHARGED       DESCRIPTION TAXES PENALTY       OUNCL TO TAXES NEW       OUNCL TO TAXES       DOUD TO TAXES NEW       OUNCL TO TAXES       DISTINCT       DISTINCT       OUNCL TAXES       PENALTY       OUNCL TO TAXES											
TAX RATE         GENERAL TAX LIST AND DUPLICATED FREAL AND PUBLIC UTILITY PROPERTY COUNTY REAL ESTATE TAXES AND SPECIAL ASSESSMENTS         TAX YEAR         1988 01/20/89           TAX RATE         LAW RENCE COUNTY REAL ESTATE TAXES AND SPECIAL ASSESSMENTS         01/20/89         INTEREST RATE PAGE TO 03.2338         TAX YEAR         1988 0           TAX RATE         LAW RENCE COUNTY REAL ESTATE TAXES AND SPECIAL ASSESSMENTS         01/20/89         INTEREST RATE PAGE TO 03.2338         TAX YEAR         1988 0           TAX RATE         DESCRIPTION TAXED TO TAL VALUE         TAXES CHARGED         PENALTY         TAXES         PENALTY           TAXES         TAXES CHARGED         PENALTY         TAXES         PENALTY         TAXES           PROCTOR VILLE, OHIO         45669-0000         1,170         0         1,170         Intermodule           SMITH, MARSHALL AND MARY LOU         -00-00 100 OVERLOOK SUBDIV- IT. 1 BCK 586         -00-00 100 OVERLOOK SUBDIV- IT. 000 0.00A         Intermodule         Intermodule         Intermodule           SMITH, MARSHALL AND MARY LOU         -00-00 100 OVERLOOK SUBDIV- IT. 1 BCK 586         Intermodule         Intermodule         Intermodule         Intermodule           SMITH, MARSHALL AND MARY LOU         -00-00 100 OVERLOOK SUBDIV- IT. 1 BCK 586         Intermodule         Intermodule         Intermodule         Intermodule           SMITH,		-00-00 99	OVERLOOK SUBDIV.								
AIR RED FACTOR 04.0546 OTH RED FACTOR 05.2538       LAWRENCE TAX DISTRICT       LAWRENCE IB-ROME TWP-FAIRLAND S.D.       COUNTY REAL ESTATE TAXES AND SPECIAL ASSESSMENTS       DI/20/89       INTEREST RATE PAGE NO 2711         OWNER'S NAME MAILING ADDRESS       DESCRIPTION       TAXES CHARGED       DECEMBER TAXES CHARGED       DECEMBER TAXES       PENALTY       JUNE TAXES       PENALTY       TOTAL       C.D. DELINOUENT       MEMO         PROC TOR VILLE, OHIO       45669-0000       1,170       00       1,170       00       1,170       Interest Rate       Interest Rate       Interest Rate       MEMO         SMITH, MARSHALL AND MARY LOU RT. 1       BCX 586       -00-00       100       0VERLOOK SUBDIV- LESS W END       Interest Code       Interest Rate       Interest Rate </td <td></td> <td>COULD ON</td> <td></td> <td></td> <td>1 11 15</td> <td>196</td> <td></td> <td></td> <td></td> <td></td> <td></td>		COULD ON			1 11 15	196					
AIR RED FACTOR 04.0546 OTH RED FACTOR 05.2538       LAWRENCE TAX DISTRICT       LAWRENCE IB-ROME TWP-FAIRLAND S.D.       COUNTY REAL ESTATE TAXES AND SPECIAL ASSESSMENTS       DI/20/89       INTEREST RATE PAGE NO 2711         OWNER'S NAME MAILING ADDRESS       DESCRIPTION       TAXES CHARGED       DECEMBER TAXES CHARGED       DECEMBER TAXES       PENALTY       JUNE TAXES       PENALTY       TOTAL       C.D. DELINOUENT       MEMO         PROC TOR VILLE, OHIO       45669-0000       1,170       00       1,170       00       1,170       Interest Rate       Interest Rate       Interest Rate       MEMO         SMITH, MARSHALL AND MARY LOU RT. 1       BCX 586       -00-00       100       0VERLOOK SUBDIV- LESS W END       Interest Code       Interest Rate       Interest Rate </td <td></td> <td></td> <td></td> <td></td> <td></td> <td>-</td> <td></td> <td></td> <td></td> <td></td> <td></td>						-					
AIR RED FACTOR 04.0546 OTH RED FACTOR 05.2538       LAWRENCE TAX DISTRICT       LAWRENCE IB-ROME TWP-FAIRLAND S.D.       COUNTY REAL ESTATE TAXES AND SPECIAL ASSESSMENTS       DI/20/89       INTEREST RATE PAGE NO 2711         OWNER'S NAME MAILING ADDRESS       DESCRIPTION       TAXES CHARGED       DECEMBER TAXES CHARGED       DECEMBER TAXES       PENALTY       JUNE TAXES       PENALTY       TOTAL       C.D. DELINOUENT       MEMO         PROC TOR VILLE, OHIO       45669-0000       1,170       00       1,170       00       1,170       Interest Rate       Interest Rate       Interest Rate       MEMO         SMITH, MARSHALL AND MARY LOU RT. 1       BCX 586       -00-00       100       0VERLOOK SUBDIV- LESS W END       Interest Code       Interest Rate       Interest Rate </td <td></td>											
AIR RED FACTOR 04.0546 OTH RED FACTOR 05.2538       LAWRENCE TAX DISTRICT       LAWRENCE IB-ROME TWP-FAIRLAND S.D.       COUNTY REAL ESTATE TAXES AND SPECIAL ASSESSMENTS       DI/20/89       INTEREST RATE PAGE NO 2711         OWNER'S NAME MAILING ADDRESS       DESCRIPTION       TAXES CHARGED       DECCEMBER TAXES       PENALTY       JUNE TAXES       PENALTY       TOTAL       C.O. DELINOUENT       C.O. DESCRIPTION       MEMO         PROC TOR VILLE, OHIO 45669-0000 PARCEL-ID 18-087-0300.000       1,170       00       1,170       TAXES CHARGED       DECEMBER TAXES CHARGED       PENALTY       JUNE TAXES       PENALTY       TOTAL       C.O. DELINOUENT       MEMO         PROC TOR VILLE, OHIO 45669-0000 PARCEL-ID 18-087-0300.000       1,170       00       1,170       00       1,170       Immediate       Immedia											-
ARR RED FACTOR 04.0546 OTH RED FACTOR 05.2538 TAX DISTRICT 18-ROME TWP-FAIRLAND S.D. DESCRIPTION MAILING ADDRESS DESCRIPTION TAXES CHARGED DECEMBER MAILING ADDRESS DESCRIPTION TAXES CHARGED DECEMBER PROCTOR VILLE, OHIO 45669-0000 PAR CEL-ID 18-087-0300.000 1,170 00 1,170 SMITH, MARSHALL AND MARY LOU RT. 1 BCX 586 PROCTOR VILLE, OHIO 45669-0000 PARCEL-ID 18-087-0400.000 1,090 00 1,090 SMITH, MARSHALL AND MARY LOU RT. 1 PROCTOR VILLE, OHIO 45669-0000 PARCEL-ID 18-087-0400.000 1,090 00 1,090 SMITH, MARSHALL AND MARY LOU RT. 1 PROCTOR VILLE, OHIO ST.HY.EASE.ND.5LA W END 0000.00A USE CODE 610 PROCTOR VILLE, OHIO RT. 1 PROCTOR VILLE, OHIO PARCEL-ID 18-087-0500.000											
AR RED FACTOR 04.0546 OTH RED FACTOR 05.2538 LAWRENCE TAX DISTRICT 18-ROME TWP-FAIRLAND S.D. DESCRIPTION MAILING ADDRESS DESCRIPTION TAXES CHARGED DECEMBER MAILING ADDRESS DESCRIPTION TAXES CHARGED DECEMBER PROCTOR VILLE, OHIO 45669-0000 PARCEL-ID 18-087-0300.000 1,170 00 1,170 SMITH, MARSHALL AND MARY LOU RT. 1 BCX 586 PARCEL-ID 18-087-0400.000 ARES USE CODE 500 PARCEL-ID 18-087-0400.000 1,090 00 1,090 SMITH, MARSHALL AND MARY LOU RT. 1 PROCTOR VILLE, OHIO PARCEL-ID 18-087-0500.000 COD-00 100 OVERLOOK SUBDIV- RT. 1 PROCTOR VILLE, OHIO SMITH, MARSHALL AND MARY LOU RT. 1 PROCTOR VILLE, OHIO PARCEL-ID 18-087-0500.000 COD-00 100 OVERLOOK SUBDIV- RT. 1 PROCTOR VILLE, OHIO PROCTOR VILLE, OHIO	•										
AIR RED FACTOR 04.0546 OTH RED FACTOR 05.2538       LAWRENCE TAX DISTRICT       LAWRENCE IB-ROME TWP-FAIRLAND S.D.       COUNTY REAL ESTATE TAXES AND SPECIAL ASSESSMENTS       DI/20/89       INTEREST RATE PAGE NO 2711         OWNER'S NAME MAILING ADDRESS       DESCRIPTION       TAXES CHARGED       DECEMBER TAXES CHARGED       DECEMBER TAXES       PENALTY       JUNE TAXES       PENALTY       OTAL VALUE       TAXES CHARGED       DECEMBER TAXES       PENALTY       TOTAL VALUE       TAXES CHARGED       DECEMBER TAXES       PENALTY       TOTAL VALUE       TAXES CHARGED       DECEMBER TAXES       PENALTY       TOTAL VALUE       OTAL VALUE       TAXES CHARGED       DECEMBER TAXES       PENALTY       JUNE TAXES       PENALTY       TOTAL VALUE       OTAL VALUE       TAXES CHARGED       DECEMBER TAXES       PENALTY       JUNE TAXES       PENALTY       TOTAL VALUE       OTAL VALUE       TOTAL VALUE       TAXES CHARGED       DECEMBER TAXES       PENALTY       JUNE TAXES       PENALTY       TOTAL VALUE       OTAL VALUE       TAXES CHARGED       DECEMBER TAXES       PENALTY       JUNE TAXES       PENALTY       TOTAL VALUE       TOTAL VALUE       TOTAL VALUE       TAXES CHARGED       DECEMBER TAXES       PENALTY       TOTAL VALUE       TOTAL VALU											
OTH RED FACTOR 05.2538     TAX DISTRICT     18-ROME TWP-FAIRLAND S.D.     01/20/89     PAGE NO 2711       OWNER'S NAME MAILING ADDRESS     DESCRIPTION     TAXES CHARGED     DESCEMBER TAXES     PENALTY     JUNE TAXES     PENALTY     DOTAL DELINQUENT     C.D. DATE     MEMO       PROC TÓR VILLE, OHIO     45669-0000     1,170     00     1,010     1000000000000000000000000000000000000		LAWRENCE								1988	
MAILING ADDRESS         LAND         IMPROVEMENTS         TOTAL VALUE         TAXES         PENALTI         TAXES         PENALTI         DELINQUENT         DATE         MILIO           PROCTOR VILLE, OHIO         45669-0000         1,170         00         1,170         0         0         1,170         0         0         0         0<	OTH RED FACTOR 05.2538	TAX DISTRICT	18-ROME TWP-FAIRLAND	S.D.	OF LOTAL ASS	LOOMENTS	01/2		PAGE NO	2711	
PROCTÓR VILLE, OHIO 45669-0000         IMPROVEMENTS         TOTAL VALUE           PARCEL-ID 18-087-0300.000         1,170         00         1,170           SMITH, MARSHALL AND MARY LOU RT. 1 BCX 586         -00-00 100 OVERLOOK SUBDIV. LESS W END         -00-00 100 OVERLOOK SUBDIV. LESS W END         -00-00 100 OVERLOOK SUBDIV.           PROCTORVILLE, OHIO 45669-000         0000.00A         RES USE CODE 500         0000.00A         RES USE CODE 500           SMITH, MARSHALL AND MARY LOU RT. 1         -00-00 100 OVERLOOK SUBDIV.         -00-00 1,090         -00-00 1,090           SMITH, MARSHALL AND MARY LOU RT. 1         -00-00 100 OVERLOOK SUBDIV.         -00-00 100 OVERLOOK SUBDIV.         -00-00 100 OVERLOOK SUBDIV.           ST. HY.EASE.NO.5LA W         END 0000.00A         USE CODE 610         -00-00 100 OVERLOOK SUBDIV.		ADALES MARKIN		TAXES CHARGED	DECEMBER	PENALTY	JUNE	PENALTY		C.D. DATE	MEMO
PARCEL-ID 18-087-0300.000       1,170       00       1,170         SMITH, MARSHALL AND MARY LOU       -00-00 100 OVERLOOK SUBDIV. LESS W END       -00-00 100 OVERLOOK SUBDIV. LESS W END         PROCTORVILLE, OHIO 45669-000       0000.00A       RES USE CODE 500         PARCEL-ID 18-087-0400.000       1,090       00         SMITH, MARSHALL AND MARY LOU       -00-00 100 OVERLOOK SUBDIV. SMITH, MARSHALL AND MARY LOU       -00-00 100 OVERLOOK SUBDIV. SMITH, MARSHALL AND MARY LOU         RT. 1       O0-00 100 OVERLOOK SUBDIV. ST.HY.EASE.ND.5LA W END O000.00A       USE CODE 610         PARCEL-ID 18-087-0500.000       0000.00A       USE CODE 610	IIALING ADDILESS	LAND	IMPROVEMENTS TOTAL VALUE								3.57
SMITH, MARSHALL AND MARY LOU       -00-00 100 OVERLOOK SUBDIV. LESS W END         PROCTORVILLE, OHIO 45669-000       0000.00A         PARCEL-ID 18-087-0400.000       1,090         SMITH, MARSHALL AND MARY LOU       -00-00 100 OVERLOOK SUBDIV. I.090         SMITH, MARSHALL AND MARY LOU       -00-00 100 OVERLOOK SUBDIV. ST. HY.EASE.NO.5LA W END 0000.00A         PROCTORVILLE, OHIO       0000.00A         VECTORVILLE, OHIO       0000.00A         USE CODE 610											
RT. 1       BCX 586       LESS W END         PROCTORVILLE, OHIO 45669-000       0000.00A       RES USE CODE 500         PARCEL-ID 18-087-0400.000       1,090       00         SMITH, MARSHALL AND MARY LOU       -00-00 100 OVERLOOK SUBDIV.         SMITH, MARSHALL AND MARY LOU       -00-00 100 OVERLOOK SUBDIV.         RT. 1       ST.HY.EASE.ND.5LA W END         PROCTORVILLE, OHIO       0000.00A         USE CODE 610	PARCEL-ID 18-087-0300.000	1,170	00 1,170	and the state of the							
RT. 1       BCX 586       LESS W END         PROCTORVILLE, OHIO 45669-000       0000.00A       RES USE CODE 500         PARCEL-ID 18-087-0400.000       1,090       00         SMITH, MARSHALL AND MARY LOU       -00-00 100 OVERLOOK SUBDIV.         SMITH, MARSHALL AND MARY LOU       -00-00 100 OVERLOOK SUBDIV.         RT. 1       ST.HY.EASE.ND.5LA W END         PROCTORVILLE, OHIO       0000.00A         USE CODE 610											
PARCEL-ID 18-087-0400.000         1,090         00         1,090           SMITH, MARSHALL AND MARY LOU         -00-00 100 OVERLOOK SUBDIV.         -00-00 100 OVERLOOK SUBDIV.           RT. 1         ST.HY.EASE.NO.5LA W         END           PROCTORVILLE, OHIO         0000.00A         USE CODE 610	RT. 1 BCX 586	LESS W END									
SMITH, MARSHALL AND MARY LOU -00-00 100 OVERLOOK SUBDIV. RT. 1 PROCTORVILLE, OHIO 0000.00A USE CODE 610 PARCEL-ID 18-087-0500.000					1	10000					
SMITH, MARSHALL AND MARY LOU         -00-00 100 OVERLOOK SUBDIV.           RT. 1         ST.HY.EASE.NO.5LA W END           PROCTORVILLE, OHIO         0000.00A         USE CODE 610           PARCEL-ID 18-087-0500.000         000											
PROCTORVILLE, OHIO 0000.00A USE CODE 610 PARCEL-ID 18-087-0500.000	SMITH, MARSHALL AND MARY LOU	-00-00 10	OO OVERLOOK SUBDIV.		-	1					
	PROCTORVILLE, OHIO										
	FARGEL-10 18-001-0500.000	120	00 120					-			

		DIV.			
	UVERLOOK JOSS	JIV.			
	COM USE CO	DE 499			
990	3.900	4,890			
-00-00 101	OVERLOOK SUP	DIV.			
ST. HY. FASE .NO	NO.5LA W END	4D			
A00.000A	USE CO	DE 610			
120	00	120			
-00-00 102	OVERLOOK SUB	DIV.			
				11	
0000.00A	RES USE CO	DE 500			
1,090	00	1,090			
A00.0000	USE CO	DE 610			
120	00	120			
-00-00 103	OVERLOOK SUB	DIV.			
0000.00A	RES USE CU	DE SUU			
and the second					
930	00	930			
-00-00 104	OVERLOOK SUD	DIV.		11	
PT.	ALC USE CO	DE 500			
0000.00A	KES USE CO.	DE JOC			
. 220	00	1.330			
1,550	00				
	OVERLOOK SUP	ADIV.			
CT UY EASE N	NO. 61 A 10' STE	TRIP W			
SI-HI-EASLE	USE CF	DE 610			
0000.004					
1					
		ALL BEST OF			
A STATE OF THE OWNER					
					Ĩ
•	-00-00 101 LESS W END 0000.00A 990 -00-00 101 ST.HY.EASE.N 0000.00A 120 -00-00 102 LESS W END 0000.00A 1,090 -00-00 102 ST.HY.EASE.N 0000.00A 120 -00-00 103 0000.00A 930 -00-00 104 PT. 0000.00A 1,330 -00-00 104 PT.	-00-00 101 OVERLOOK SUBU LESS W END 0000.00A COM USE COU 990 3,900 -00-00 101 OVERLOOK SUBU ST.HY.EASE.NO.5LA W END 0000.00A USE COU 120 00 -00-00 102 OVERLOOK SUBU 1.090 00 -00-00 102 OVERLOOK SUBU ST.HY.EASE.NO.5LA W END 0000.00A RES USE COU 120 00 -00-00 103 OVERLOOK SUBU 0000.00A RES USE COU 120 00 -00-00 104 OVERLOOK SUBU 930 00 -00-00 104 OVERLOOK SUBU 930 00 -00-00 104 OVERLOOK SUBU 930 00 -00-00 104 OVERLOOK SUBU 930 00 -00-00 104 OVERLOOK SUBU	-00-00 101 OVERLOOK SUBDIV. LESS W END 0000.00A COM USE CODE 499 990 3,900 4,890 -00-00 101 OVERLOOK SUBDIV. ST.HY.EASE.NO.5LA W END 0000.00A USE CODE 610 120 00 120 -00-00 102 OVERLOOK SUBDIV.	-00-00 101 OVERLOOK SUBDIV. LESS W END 0000.00A COM USE CODE 499 990 3,900 4,890 -00-00 101 OVERLOOK SUBDIV. ST.HY.EASE.NO.5LA W END 0000.00A USE CODE 610 120 00 120 -00-00 102 OVERLOOK SUBDIV. LESS W END 0000.00A RES USE CODE 500 1,090 00 1,090 -00-00 102 OVERLOOK SUBDIV. ST.HY.EASE.NO.5LA W END 0000.00A USE CODE 610 120 00 100 100 100 -00-00 102 OVERLOOK SUBDIV. ST.HY.EASE.NO.5LA W END 0000.00A USE CODE 610 120 00 120 -00-00 103 OVERLOOK SUBDIV. 0000.00A RES USE CODE 500 930 00 930 -00-00 104 OVERLOOK SUBDIV. PT. 0000.00A RES USE CODE 500 1,330 00 1,330 -00-00 104 OVERLOOK SUBDIV. PT. 0000.00A RES USE CODE 500 1,330 00 1,330	-00-00 101 OVERLOOK SUBDIV- LESS W END 990 3,900 4,890 -00-00 101 OVERLOOK SUBDIV- ST.HY-EASE-NO.5LA W END 0000.00A USE CODE 610 120 00 120 -00-00 102 OVERLOOK SUBDIV- LESS W END 0000.00A RES USE CODE 500 1,090 00 1,090 -00-00 102 OVERLOOK SUBDIV- ST.HY-EASE-NO.5LA W END 0000.00A USE CODE 610 120 00 120 -00-00 102 OVERLOOK SUBDIV- 0000.00A USE CODE 610 120 00 120 -00-00 103 OVERLOOK SUBDIV- 0000.00A RES USE CODE 610 0000.00A RES USE CODE 610 120 00 120 -00-00 103 OVERLOOK SUBDIV- 930 00 930 -00-00 104 OVERLOOK SUBDIV- 930 00 1,330 -00-00 104 OVERLOOK SUBDIV- 700-00 104 OVERLOOK SUBDIV- 930 00 1,330

C

OWNER'S NAME MAILING ADDRESS	DESCRIPTION LAND IMPROVEMENTS TOTAL VALUE	TAXES CHARGED	DECEMBER	PENALTY	JUNE	PENALTY		C.D.	-
					TAXES		DELINQUENT	DATE	MEMO
	120 00 12	0	STATIST'S	Constant of		-			
OMPSON, MARGARET	-00-00 105 OVERLOOK SUBDIV. PT.			••••••		••••••	•••••		
UNTINGTON, WVA. RCEL-ID 18-087-1300.000	0000.00A RES USE CODE 50	00							
	1,050 00 1,0	50		Sec.					
ISER, W. H.	-00-00 105 OVERLOOK SUBDIV.		•••••						
THALIA, OHIO RCEL-ID 18-087-1400.000	ST.HY.EASE.NO.102LA 10 FT. ST R 0000.00A USE CODE 61	0		Sec. 54		-			
	120 00 12		- manager						
OMPSON, MARGARET									
325 PEA RIDGE	-00-00 106 OVERLOOK SUBDIV. PT.								
UNTINGTON, WVA. RCEL-ID 18-087-1500.000	0000.00A RESUSE CODE 50	00	C. C. S.	Contra la		1	-		
	140 00 14	+0							
ISER, W. H.	-00-00 106 OVERLOOK SUBDIV.								
T. 3 BOX 529 ROCTORVILLE, OHIO	ST.HY.EASE.ND.102LA 10FT. STR I 0000.00A USE CODE 61		determ of						
RCEL-ID 18-087-1600.000		and the second second second		-		1			
	120 00 12	20		Marshall.		11.1.22			
OMPSON, MARGARET	-00-00 107 OVERLOOK SUBDIV.	•••••••••••••••••••••••••••••••••••••••	••••••	••••••		••••••	•••••		
325 PEA RIDGE UNTINGTON, WVA.	PT. 0000.00A RES USE CODE 50	00	1996 102			1.2.0	Sural In		
RCEL-ID 18-087-1700.000	140 00 14					1			
ISER, W. H. THALIA, OHIO	-00-00 107 OVERLOOK SUBDIV. ST.HY.EASE.NO.102LA 10FT. STR								
RCEL-ID 18-087-1800.000	I 0000.00A USE CODE 61	10	1/10/2-51			1	1.1.1		
	120 00 12	20	1						
OMPSON, MARGARET									
325 PEA RIDGE	-00-00 108 GVERLOOK SUBDIV. PT.					161			
UNTINGTON, WVA. RCEL-ID 18-088-0100.000	0000.00A RES USE CODE 50	00	6	1.			1199		
	140 00 14	•0							
OMPSON, MARGARET	-00-00 108 OVERLOOK SUBDIV.								
325 PEA RIDGE	ST.HY.EASE.ND.102LA 10FT. STR								
RCEL-ID 18-088-0200.000	I 0000.00A USE CODE 6	and the second	1.1.1.1.1.1.1.1			-	1000		
	120 00 13	20				12069	Rest Car		
OMPSON, MARGARET	-00-00 109 OVERLOOK SUBDIV.		••••••				••••••		
325 PEA RIDGE	ST.HY.EASE.NO.102LA 10FT. STR						The state of the s		
							-		
		•						•	
TAX RATE 300	GENERAL TAX LIS	T AND DUPLICA OF REAL	AND PUBLIC	UTILITY PR	OPERTY		TAX YEAR	1988	
A/R RED FACTOR 04.0546 OTH RED FACTOR 05.2538	LAWRENCE COUNTY TAX DISTRICT 18-ROME TWP-FAIRLA	REAL ESTATE TAXES AND S ND S.D.	SPECIAL ASSE	SSMENTS	01/20		TEREST RATE PAGE NO	2713	
OWNER'S NAME MAILING ADDRESS	DESCRIPTION	TAXES CHARGED	DECEMBER	PENALTY	JUNE TAXES	PENALT		C.D. DATE	MEMO
MAILING ADDRESS	LAND IMPROVEMENTS TOTAL VALU		TAKES		TAAES		DELINGOLIN		
UNTINGTON, WVA.	I 0000.00A USE CODE 6	10		TREAM		1000	CHERKS I		
RCEL-ID 18-088-0300.000	110 00 1						and the second		
IOMPSON, MARGARET	-00-00 109 OVERLOOK SUBDIV. PI.								
UNTINGTON, WV	0000.00A RES USE CODE 5	00							
ARCEL-ID 18-088-0400.000	140 00 1	40							
							•••••		
ARTRAM FLOYD F & WINONA RT 1 BOX 563	-00-00 110 OVERLOOK SUBDIV. ST.HY.EASE.NO.102LA 10FT. STR								
PROCTORVILLE, OHIO 45669	I 0000.00A USE CODE 6	10				3		11	
ARCEL-ID 18-088-0500.000									

		•• •••••• ••••	••••••
ARTRAM FLOYD & WINONA	-00-00 110 OVERLOOK SUBDIV.		
RT 1 BOX 563 PROCTORVILLE OHIO 45669	0000.00A RES USE CODE 500	0	
ARCEL-ID 18-088-0600.000			
	540 00 540	0	
			••••••
ARTRAM, FLOYD F. & WINONA E.	-00-00 111 OVERLOOK SUBDIV.		
RT. 1 BOX 563	PT.		
PROCTORVILLE, OHIO 45669-000	0000.00A RES USE CODE 510		
ARCEL-ID 18-088-0700.000	1,090 8,310 9,400	0	
	HOMESITE VALUE LISTED BELOW		
and the second	1,090 8,310 9,40		
ARTRAM, FLOYD F. & WINONA E.	-00-00 111 OVERLOOK SUBDIV.		
PROCTORVILLE, OHIO	ST. HY. EASE. NO. 101 10' STRIP W		
ARCEL-ID 18-088-0800.000	0000.00A USE CODE 610	0	
	110 00 110	0	
		•••••••••••••••••••••••••••••••••••••••	
VERBY, ANNA H. & KIMBER-LOU	-00-00 112 OVERLOOK SUBDIV. 0000.00A RES USE CODE 500	0	
RT. 1 BOX 397 PROCTORVILLE, OHIO 45669			
ARCEL-ID 18-088-0900.000	1,170 00 1,17	0	
VERBY, ANNA H. & KIMBER-LOU	-00-00 113 OVERLOOK SUBDIV.		
RT. 1 BOX 397	0000.00A RES USE CODE 50	0	
PROCTORVILLE, OHIO 45669	1,170 00 1,17	0	
ARCEL-ID 18-088-1000.000	1,170 00 1111		
OVERBY, ANNA H. & KIMBER-LOU	OCTOT 114 OVERLUUK SU		
RT. 1 BOX 397	0000.00A RES USE CODE 50		
PROCTORVILLE, OHIO 45669 PARCEL-ID 18-088-1100.000	1,170 00 1,17	0	
	ACTOR 115 OVERLOOK SUBDIV.		
THOMPSON, RICHARD H. & LOIS I.	-00-00 115 OVERLOOK SUBDIV. 116 ST.HY.EASE.NO.100 10' STR		
PARCEL-ID 18-088-1200.000	I 0000.00A USE CODE 61	0	
	and the second se		

0

ŀ	OWNER'S NAME MAILING ADDRESS	and the second se	DESCRIPTION PROVEMENTS	TOTAL V	ALUE	TAXES CHARGED	DECEMBER	PENALTY	JUNE	PENALTY TOTAL		
l		Cardina Sta							TAXES	DELINQUEN	IT DATE	MEMO
ļ		110	00		110			-				
	RAMEY, ROGER G AND ROBIN S	-00-00 115	OVERLOOK	SUBDIV				••••••	•••••	•••••		
1	RT 2 BOX 364 PROCTORVILLE, OHIO 45669	116 50' X 1. 1 0000.00A	RES US	25" X	1 510			12.2.18		STORE STOR		
ľ	PARCEL-ID 18-088-1300.000	1,090								1. 2. 1		
ŀ		HOMESITE VAL	UE LISTE	D BELOW	,460		ALL T	1771		COLUMN STREET		
		1,090										
1	LONG, ANNA LEE 002	-00-00 116 117 SW1/2 2	OVERLOOK	SUBDIV					••••••	••••••		
ľ	R. 1 BOX 588	1 0000.00A	RES US	ECODE	510							
Ŧ	PROCTORVILLE, OHIO PARCEL-ID 18-088-1400.000	1,690	9,180	10	,870							
		HOMESITE VAL		D BELOW	. 870					1		
	R. 1 BOX 588	-00-00 116 117 ST.HY.E	ASE.NO.10	0 10' S	TR				1. 1. 2			
1	PROCTORVILLE, OHIO PARCEL-ID 18-088-1500.000	I 0000.00A	US	E CODE	610							
		110	00		110			-				
1	RT. 1 BOX 397	-00-00 118 0000.00A	OVERLOOK RES US	SUBDIV	500							
	PROCTORVILLE, OHIO 45669 PARCEL-ID 18-088-1600.000									12 10 10 10 10 10		
	ARCEL-10 18-088-1800.000	1,170	00	1	,170							
	OVERBY, ANNA H. & KIMBER-LOU	-00-00 119		SUBDIV		••••••						
	RT. 1 BOX 397	0000.00A	RES US	E CODE	500							
	PROCTORVILLE, OHIO 45669 PARCEL-ID 18-088-1700.000	1,170	00	1	,170		-	-				
	DVERBY, ANNA H. & KIMBER-LOU RT. 1 BOX 397		OVERLOOK	SUBDIV								
	PROCTORVILLE, OHIO 45669			ECODE	500			-				
ł	PARCEL-ID 18-088-1800.000	1,210	00	1	,210							
	RT. 1 BOX 397	-00-00 121 0000.00A	RES US	E CODE	500							
1	PROCTORVILLE, OHIO PARCEL-ID 18-089-0100.000	1,450	00	1	,450							
							and the second					
	DVERBY, ANNA H. & KIMBER-LOU	-00-00 122								••••••		
	RT. 1 BOX 397 PROCTORVILLE, OHIO	0000.00A	RES US	E CODE	500			1000				
	PARCEL-ID 18-089-0200.000	1,170	00	1	,170							
	BRAMMER, DAVID F. RT. 2, BOX 143	-00-00 123 0000.00A		SUBDIV E CODE								
	CHESAPEAKE, DHIO				100							
	PARCEL-ID 18-089-0300.000	1,170	00	1	,170					125		
							1					
							20.000			1559 1002 0		
							and the second second			A REAL PORT		
											11	

GENERAL TAX LIST AND DUPLICATE OF REAL AND PUBLIC UTILITY PROPERTY COUNTY REAL ESTATE TAXES AND SPECIAL ASSESSMENTS 18-ROME TWP-FAIRLAND S.D. 01/2 TAX YEAR 1988 INTEREST RATE PAGE NO 2715 TAX RATE 3 0 A/R RED FACTOR 04.0546 OTH RED FACTOR 05.2538 LAWRENCE 01/20/89 TAX DISTRICT DESCRIPTION C.D. DATE JUNE TOTAL OWNER'S NAME MAILING ADDRESS DECEMBER TAXES PENALTY TAXES CHARGED PENALTY IMPROVEMENTS TOTAL VALUE LAND OVERBY, ANNA H. & KIMBER-LOU RT. 1 BOX 397 PROCTORVILLE, OHIO 45669 PARCEL-ID 18-089-0400.000 -00-00 124 OVERLOOK SUBDIV. 0000.00A RES USE CODE 500 00 930 930 -00-00 125 OVERLOOK SUBDIV. 0000.00A RES USE CODE 500 ----

in ( 6 6 OVERBY, ANNA H. & KIMBER-LOU RT. 1 BOX 397 PROCTORVILLE, OHIO PARCEL-ID 18-089-0500.000 6 6 00 930 930 6 .... OVERBY, ANNA H. & KIMBER-LOU RT. 1 BOX 397 PROCTORVILLE, OHIO PARCEL-ID 18-089-0600.000 -00-00 126 OVERLOOK SUBDIV. 0000.00A RES USE CODE 500 6 6 -930 930 00 6

RCEL-10 18-089-0000.000		and the second				
	22 20 127 OVERLOOK SUBDI		•••••			
CE, OKEY & IMOGENE 0. BOX 138	-00-00 IZT UVERLOUK SOUDT	500				
.O. BOX 138	0000.00A RES USE COUL	500				
IDKIEF. W. VA. 25540-0000	)					
ARCEL-ID 18-089-0700.000	930 00	930				
DE, OKEY & IMOGENE P.O. BOX 138	20-00 128 OVERLOOK SUBDI	V.				
JE, OKEY & IMUGENE	PES USE CODE	500				
.C. BOX 138	0000.00A RES 032 0002	500				
ARCEL-ID 18-089-0800.000	930 00	930				
INCLE IS I						
		• • • • • • • • • • • • • • • • • • • •				
DE. OKEY & IMOGENE	-00-00 129 OVERLOOK SUBDI	v.				
DE, OKEY & IMOGENE P.C. BOX 138	0000-00A RES USE CODE	500				
.U. BUX 136 25540-000	0000000					
MIDKIFF, W. VA. 25540-000	J 030 00	930				
P.O. BOX 138 MIDKIFF, W. VA. 25540-000 ARCEL-ID 18-089-0900.000	930 00	130				
ORROW, JEWELL RT. 1, BOX 297	-00-00 130 OVERLOUK SUBDI	V.				
OT 1. BOX 297	0000.00A RES USE CODE	500				
PROCTORVILLE, OHIO						
ARCEL-ID 18-089-1000.000	1.170 00	1,170	Contraction of the second			
	-00-00 131 OVERLOOK SUBDI	V	A STATE OF A			
ORROW, JEWELL	-00-00 131 OVEREDOR USE CODE	500				
ORROW, JEWELL RT. 1, BOX 297	0000.00A RES USE CODE	500				
DEOCTORVILLE, OHIO						
PROCTORVILLE, OHIO ARCEL-ID 18-089-1100.000	1,170 00	1,170				
ARCEL-10 10-009-11000000						
	-00-00 132 OVERLOOK SUBDI	۷.				
ORROW, JEWELL	0000.00A RES USE CODE	500				
RT. 1, BCX 297	0000.00A RES 052 0002		S			
PROCTORVILLE, OHIO	00	1.090				
ARCEL-ID 18-089-1200-000	1,090 00	1,050			a second a s	
VERBY, ANNA H. & KIMBER-LOU	-00-00 133 OVERLOOK SUBDI	v.		and the second se		
	0000.00A RES USE CODE	500				
PROCTORVILLE, OHIO	1,450 00	1.450				
PARCEL-ID 18-089-1300.000	1,450 00					
VERBY, ANNA H. & KIMBER-LOU	-00-00 134 OVERLOOK SUBDI	v.				
VERDITY PRIME IN CONTRACT						
				and the second se		
			and the second se	the second		

C

6

-

C

6

.

٠

-

MEMO

OWNER'S NAME MAILING ADDRESS	DESCRIPTION LAND IMPROVEMENTS		S CHARGED DECEMBER TAXES	PENALTY JUNE TAXES	PENALTY TOTAL DELINQUEN	T C.D. MEMO
RT. 1 BOX 397 PROCTORVILLE, OHIO 45669	0000.00A RES US	SE CODE 500				
ARCEL-ID 18-089-1400.000	1,450 00					
VERBY, ANNA H. & KIMBER-LOU RT. 3 PROCTORVILLE, OHIO	-00-00 135 OVERLOOK 0000.00A RES US	K SUBDIV. SE CODE 500		••••••	••••••	•••••
ARCEL-ID 18-089-1500.000						
ERBY, ANNA H. & KIMBER-LOU T. 1 BOX 397	-00-00 136 OVERLOOK	K SUBDIV. SE CODE 500		••••••		
RCEL-ID 18-089-1600.000	1,450 00					
VERBY, ANNA H. & KIMBER-LOU RT. 1 BOX 397	-00-00 137 DVERLOOK 0000.00A RES US	K SUBDIV.				
PROCTORVILLE, OHIO 45669 ARCEL-ID 18-089-1700.000	1,450 00					
VERBY, ANNA H. & KIMBER-LOU	-00-00 138 OVERLOOK	K SUBDIV.				
RT. 3 PROCTORVILLE, DHIO RCEL-ID 18-089-1800.000	0000.00A RES US	States and the second				
ERBY, ANNA H. & KIMBER-LOU	-00-00 139 OVERLOOK					
RT. 1 BOX 397 PROCTORVILLE, OHIO 45669	0000.00A RES US	SE CODE 500				
RCEL-ID 18-090-0100.000	1,450 00					
VERBY, ANNA H. & KIMBER-LOU RT. 1 BOX 397 PROCTORVILLE, OHIO 45669	-00-00 140 DVERLOOK 0000.00A RES US	K SUBDIV. SE CODE 500				
RCEL-ID 18-090-0200.000	1,450 00	1,450				
T. 1 BOX 397	-00-00 141 OVERLOOK 0000.00A RES US					
RCCTORVILLE, OHIO 45669 RCCL-ID 18-090-0300.000	1,450 00					
VERBY, ANNA H. & KIMBER-LOU	-00-00 142 OVERLOOK	K SUBDIV.				
RT. 1 BOX 397 PROCTORVILLE, DHIO 45669 ARCEL-ID 18-090-0400.000	0000.00A RES US 1,450 00	SE CODE 500 1,450				
VERBY, ANNA H. & KIMBER-LOU						
RT. 1 BOX 397 PROCTORVILLE, OHIO 45669	0000.00A RES US	SE CODE 500				
ARCEL-ID 18-090-0500.000						
VERBY, ANNA H. & KIMBER-LOU RT. 1 BOX 397	-00-00 144 OVERLOOK					
PROCTORVILLE, OHIO 45669						
TAX RATE OF 04.0546		ERAL TAX LIST AND DUPLIC COUNTY REAL ESTATE			TAX YE/	AR 1988
A/R RED FACTOR 04.0546	LAWRENCE TAX DISTRICT 18-ROME 1	COUNTY REAL ESTATE	TAXES AND SPECIAL ASSE	O1/2	INTEREST RA	NO 2717
A/R RED FACTOR 04.0546	LAWRENCE	COUNTY REAL ESTATE TWP-FAIRLAND S.D.		O1/2	INTEREST RA	NO 2717
A/R RED FACTOR 04.0546 OTH RED FACTOR 05.2538 OWNER'S NAME MAILING ADDRESS	LAWRENCE TAX DISTRICT 18-ROME 1 DESCRIPTION	COUNTY REAL ESTATE TWP-FAIRLAND S.D. TAXES	TAXES AND SPECIAL ASSE	O1/2	INTEREST RA	NO 2717
A/R RED FACTOR 04.0546 OTH RED FACTOR 05.2538 OWNER'S NAME MAILING ADDRESS ARCEL-ID 18-090-0600.000	LAWRENCE TAX DISTRICT 18-ROME 1 DESCRIPTION LAND IMPROVEMENTS 1,450 00 -00-00 145 OVERLOOK	COUNTY REAL ESTATE TWP-FAIRLAND S.D. TOTAL VALUE 1,450 K SUBDIV.	TAXES AND SPECIAL ASSE	O1/2	INTEREST RA	NO 2717
A/R RED FACTOR 04.0546 OTH RED FACTOR 05.2538 OWNER'S NAME MAILING ADDRESS ARCEL-ID 18-090-0600.000 VERBY, ANNA H. & KIMBER-LOU RT. 1 BOX 397 PROCTORVILLE, OHIO 45669	LAWRENCE TAX DISTRICT 18-ROME 1 DESCRIPTION LAND IMPROVEMENTS 1,450 00 -00-00 145 DVERLOOD 0000.00A RES US	COUNTY REAL ESTATE TWP-FAIRLAND S.D. TOTAL VALUE 1,450 K SUBDIV. ISE CODE 510	TAXES AND SPECIAL ASSE	O1/2	INTEREST RA	NO 2717
A/R RED FACTOR 04.0546 OTH RED FACTOR 05.2538 WAILING ADDRESS ARCEL-ID 18-090-0600.000 VERBY, ANNA H. & KIMBER-LOU RT. 1 BOX 397 PROCTORVILLE, OHIO 45669 ARCEL-ID 18-090-0700.000	LAWRENCE TAX DISTRICT 18-ROME 1 DESCRIPTION LAND IMPROVEMENTS 1,450 00 -00-00 145 DVERLOOD 0000.00A RES US 4,830 7,710 HOMESITE VALUE LISTE 4,830 7,710	COUNTY REAL ESTATE TWP-FAIRLAND S.D. TOTAL VALUE 1,450 K SUBDIV. ISE CODE 510 ED BELOW 12,540 ED BELOW 12,540	TAXES AND SPECIAL ASSE	O1/2	INTEREST RA	NO 2717
A/R RED FACTOR 04.0546 OTH RED FACTOR 05.2538 OWNER'S NAME MAILING ADDRESS ARCEL-ID 18-090-0600.000 VERBY, ANNA H. & KIMBER-LOU RT. 1 BOX 397 PROCTORVILLE, OHIO 45669 ARCEL-ID 18-090-0700.000	LAWRENCE TAX DISTRICT 18-ROME 1 DESCRIPTION LAND IMPROVEMENTS 1,450 00 -00-00 145 OVERLOOM 0000.00A RES US 4,830 7,710 HOMESITE VALUE LISTE 4,830 7,710 -00-00 145 OVERLOOM ST.HY.EASE.NO.4-E N	COUNTY REAL ESTATE TWP-FAIRLAND S.D. TAXES 1,450 K SUBDIV. SE CODE 510 ED BELOW 12,540 K SUBDIV. PT. 0.2	TAXES AND SPECIAL ASSE	O1/2	INTEREST RA	NO 2717
A/R RED FACTOR 04.0546 OTH RED FACTOR 05.2538 OWNER'S NAME MAILING ADDRESS ARCEL-ID 18-090-0600.000 VERBY, ANNA H. & KIMBER-LOU RT. 1 BOX 397 PROCTORVILLE, OHIO 45669 ARCEL-ID 18-090-0700.000 VERBY, ANNA H. & KIMBER-LOU RT. 3 PROCTORVILLE, OHIO	LAWRENCE TAX DISTRICT 18-ROME 1 DESCRIPTION LAND IMPROVEMENTS 1,450 00 -00-00 145 OVERLOOP 0000.00A RES US 4,830 7,710 HOMESITE VALUE LISTE 4,830 7,710 -00-00 145 OVERLOOP	COUNTY REAL ESTATE TWP-FAIRLAND S.D. TOTAL VALUE 1,450 K SUBDIV. ISE CODE 510 12,540 ED BELOW 12,540 K SUBDIV. PT. 0.2 SE CODE 610	TAXES AND SPECIAL ASSE	O1/2	INTEREST RA	NO 2717
A/R RED FACTOR 04.0546 OTH RED FACTOR 05.2538 WAILING ADDRESS ARCEL-ID 18-090-0600.000 VERBY, ANNA H. & KIMBER-LOU RT. 1 BOX 397 PROCTORVILLE, OHIO 45669 ARCEL-ID 18-090-0700.000 VERBY, ANNA H. & KIMBER-LOU RT. 3 PROCTORVILLE, OHIO ARCEL-ID 18-090-0800.000	LAWRENCE TAX DISTRICT 18-ROME 1 DESCRIPTION LAND IMPROVEMENTS 1,450 00 -00-00 145 OVERLOOM 0000.00A RES US 4,830 7,710 HOMESITE VALUE LISTE 4,830 7,710 -00-00 145 OVERLOOM ST.HY.EASE.NO.4-E N 1 0000.00A US 110 00	COUNTY REAL ESTATE TWP-FAIRLAND S.D. TAXES 1,450 K SUBDIV. SE CODE 510 12,540 ED BELOW 12,540 K SUBDIV. PT. 0.2 SE CODE 610 110	TAXES AND SPECIAL ASSE	O1/2	INTEREST RA	NO 2717
A/R RED FACTOR 04.0546 OTH RED FACTOR 05.2538 WILLING ADDRESS ARCEL-ID 18-090-0600.000 VERBY, ANNA H. & KIMBER-LOU RT. 1 BOX 397 PROCTORVILLE, OHIO 45669 ARCEL-ID 18-090-0700.000 VERBY, ANNA H. & KIMBER-LOU RT. 3 PROCTORVILLE, OHIO ARCEL-ID 18-090-0800.000	LAWRENCE TAX DISTRICT 18-ROME 1 DESCRIPTION LAND IMPROVEMENTS 1,450 00 -00-00 145 OVERLOOD 0000.00A RES US 4,830 7,710 HOMESITE VALUE LISTE 4,830 7,710 -00-00 145 OVERLOOD ST.HY.EASE.NO.4-E N 1 0000.00A US 110 00 -00-00 146 OVERLOOD 0000.00A RES US	COUNTY REAL ESTATE TWP-FAIRLAND S.D. TOTAL VALUE 1,450 K SUBDIV. ISE CODE 510 D BELOW 12,540 ED BELOW 12,540 K SUBDIV. PT. 0.2 SE CODE 610 D 110 K SUBDIV. ISE CODE 500	TAXES AND SPECIAL ASSE	O1/2	INTEREST RA	NO 2717
A/R RED FACTOR 04.0546 OTH RED FACTOR 05.2538 WWNER'S NAME MAILING ADDRESS ARCEL-ID 18-090-0600.000 VERBY, ANNA H. & KIMBER-LOU RT. 1 BOX 397 PROCTORVILLE, OHIO 45669 ARCEL-ID 18-090-0700.000 VERBY, ANNA H. & KIMBER-LOU RT. 3 PROCTORVILLE, OHIO ARCEL-ID 18-090-0800.000 VERBY, ANNA H. & KIMBER-LOU RT. 1 BOX 397 PROCTORVILLE, OHIO 45669 ARCEL-ID 18-090-0900.000	LAWRENCE TAX DISTRICT 18-ROME 1 DESCRIPTION LAND IMPROVEMENTS 1,450 00 -00-00 145 OVERLOOD 0000.00A RES US 4,830 7,710 HOMESITE VALUE LISTE 4,830 7,710 -00-00 145 OVERLOOD ST.HY.EASE.NO.4-E N 1 0000.00A US 110 00 -00-00 146 OVERLOOD 0000.00A RES US 1,450 00	COUNTY REAL ESTATE TWP-FAIRLAND S.D. TOTAL VALUE 1,450 K SUBDIV. SE CODE 510 2,540 ED BELOW 12,540 K SUBDIV. PT. 0.2 SE CODE 610 110 K SUBDIV. SE CODE 500 1,450	TAXES AND SPECIAL ASSE	O1/2	INTEREST RA	NO 2717
A/R RED FACTOR 04.0546 OTH RED FACTOR 05.2538 WILLING ADDRESS ARCEL-ID 18-090-0600.000 VERBY, ANNA H. & KIMBER-LOU RT. 1 BCX 397 PROCTORVILLE, OHIO 45669 ARCEL-ID 18-090-0700.000 VERBY, ANNA H. & KIMBER-LOU RT. 3 PROCTORVILLE, OHIO ARCEL-ID 18-090-0800.000 VERBY, ANNA H. & KIMBER-LOU RT. 1 BCX 397 PROCTORVILLE, OHIO 45669 ARCEL-ID 18-090-0900.000	LAWRENCE TAX DISTRICT 18-ROME 1 DESCRIPTION LAND IMPROVEMENTS 1,450 00 -00-00 145 DVERLOOD 0000.00A RES US 4,830 7,710 HOMESITE VALUE LISTE 4,830 7,710 -00-00 145 OVERLOOD ST.HY.EASE.NO.4-E N 1 0000.00A US 110 00 -00-00 146 OVERLOOD 0000.00A RES US 1,450 00	COUNTY REAL ESTATE TWP-FAIRLAND S.D. TOTAL VALUE 1,450 K SUBDIV. SE CODE 510 2,540 ED BELOW 12,540 K SUBDIV. PT. 0.2 SE CODE 610 110 K SUBDIV. SE CODE 500 1,450	TAXES AND SPECIAL ASSE	O1/2	INTEREST RA	NO 2717
A/R RED FACTOR 04.0546 OTH RED FACTOR 05.2538 ARCEL-ID 18-090-0600.000 VERBY, ANNA H. & KIMBER-LOU RT. 1 BOX 397 PROCTORVILLE, OHIO 45669 ARCEL-ID 18-090-0700.000 VERBY, ANNA H. & KIMBER-LOU RT. 3 PROCTORVILLE, OHIO ARCEL-ID 18-090-0800.000 VERBY, ANNA H. & KIMBER-LOU RT. 1 BOX 397 PROCTORVILLE, OHIO 45669 ARCEL-ID 18-090-0900.000	LAWRENCE TAX DISTRICT 18-ROME 1 DESCRIPTION LAND IMPROVEMENTS 1,450 00 -00-00 145 OVERLOOD 0000.00A RES US 4,830 7,710 HOMESITE VALUE LISTE 4,930 7,710 -00-00 145 OVERLOOD ST.HY.EASE.NO.4-E N 1 0000.00A US 110 00 -00-00 146 OVERLOOD 0000.00A RES US 1,450 00	COUNTY REAL ESTATE TWP-FAIRLAND S.D. TOTAL VALUE 1,450 K SUBDIV. ISE CODE 510 ED BELOW 12,540 ED BELOW 12,540 K SUBDIV. PT. 0.2 SE CODE 610 110 K SUBDIV. ISE CODE 500 1,450	TAXES AND SPECIAL ASSE	O1/2	INTEREST RA	NO 2717
A/R RED FACTOR 04.0546 OTH RED FACTOR 05.2538 WWREN'S NAME MAILING ADDRESS ARCEL-ID 18-090-0600.000 VERBY, ANNA H. & KIMBER-LOU RT. 1 BOX 397 PROCTORVILLE, OHIO 45669 ARCEL-ID 18-090-0700.000 VERBY, ANNA H. & KIMBER-LOU RT. 3 PROCTORVILLE, OHIO ARCEL-ID 18-090-0800.000 VERBY, ANNA H. & KIMBER-LOU RT. 1 BOX 397 PROCTORVILLE, OHIO 45669 PARCEL-ID 18-090-0900.000 OVERBY, ANNA H. & KIMBER-LOU RT. 1 BOX 397 PROCTORVILLE, OHIO 45669 PARCEL-ID 18-090-1000.000	LAWRENCE TAX DISTRICT 18-ROME 1 DESCRIPTION LAND IMPROVEMENTS 1,450 00 -00-00 145 DVERLOOD 0000.00A RES US 4,830 7,710 HOMESITE VALUE LISTE 4,830 7,710 -00-00 145 OVERLOOD ST.HY.EASE.NO.4-E N 1 0000.00A US 110 00 -00-00 146 OVERLOOD 0000.00A RES US 1,450 00 -00-00 147 OVERLOOD 0000.00A RES US 1,450 00	COUNTY REAL ESTATE TWP-FAIRLAND S.D. TAXES 1,450 K SUBDIV. SE CODE 510 12,540 ED BELOW 12,540 K SUBDIV. PT. 0.2 SE CODE 610 110 K SUBDIV. SE CODE 500 1,450 X SUBDIV. SE CODE 500 1,450	TAXES AND SPECIAL ASSE	O1/2	INTEREST RA	NO 2717
A/R RED FACTOR 04.0546 OTH RED FACTOR 05.2538 WEREY, ANNA ARCEL-ID 18-090-0600.000 VERBY, ANNA H. & KIMBER-LOU RT. 1 BOX 397 PROCTORVILLE, OHIO 45669 ARCEL-ID 18-090-0700.000 VERBY, ANNA H. & KIMBER-LOU RT. 3 PROCTORVILLE, OHIO ARCEL-ID 18-090-0800.000 VERBY, ANNA H. & KIMBER-LOU RT. 1 BOX 397 PROCTORVILLE, OHIO 45669 PARCEL-ID 18-090-0900.000 VERBY, ANNA H. & KIMBER-LOU RT. 1 BOX 397 PROCTORVILLE, OHIO 45669 PARCEL-ID 18-090-1000.000 VERBY, ANNA H. & KIMBER-LOU RT. 1 BOX 397 PROCTORVILLE, OHIO 45669 PARCEL-ID 18-090-1000.000	LAWRENCE TAX DISTRICT 18-ROME 1 DESCRIPTION LAND IMPROVEMENTS 1,450 00 -00-00 145 OVERLOOH 0000.00A RES US 4,830 7,710 HOMESITE VALUE LISTE 4,830 7,710 -00-00 145 OVERLOOH ST.HY.EASE.NO.4-E N 1 0000.00A US 110 00 -00-00 146 OVERLOOH 0000.00A RES US 1,450 00 -00-00 148 OVERLOOH	COUNTY REAL ESTATE TWP-FAIRLAND S.D. TAXES 1,450 I,450 I,450 I,450 I,2,540 ED BELOW 12,540 I,2,540 ED BELOW 12,540 K SUBDIV. PT. 0.2 SE CODE 610 III0 K SUBDIV. ISE CODE 500 I,450 I,450 IX SUBDIV. ISE CODE 500 I,450	TAXES AND SPECIAL ASSE	O1/2	INTEREST RA	NO 2717
A/R RED FACTOR 04.0546 OTH RED FACTOR 05.2538 ARCEL-ID 18-090-0600.000 VERBY, ANNA H. & KIMBER-LOU RT. 1 BOX 397 PROCTORVILLE, OHIO 45669 ARCEL-ID 18-090-0700.000 VERBY, ANNA H. & KIMBER-LOU RT. 3 PROCTORVILLE, OHIO ARCEL-ID 18-090-0800.000 VERBY, ANNA H. & KIMBER-LOU RT. 1 BOX 397 PROCTORVILLE, OHIO 45669 PARCEL-ID 18-090-0900.000 VERBY, ANNA H. & KIMBER-LOU RT. 1 BOX 397 PROCTORVILLE, OHIO 45669 PARCEL-ID 18-090-1000.000 OVERBY, ANNA H. & KIMBER-LOU RT. 1 BOX 397 PROCTORVILLE, OHIO 45669 PARCEL-ID 18-090-1000.000	LAWRENCE TAX DISTRICT 18-ROME 1 DESCRIPTION LAND IMPROVEMENTS 1,450 00 -00-00 145 OVERLOOD 0000.00A RES US 4,830 7,710 HOMESITE VALUE LISTE 4,830 7,710 -00-00 145 OVERLOOD ST.HY.EASE.NO.4-E N 1 0000.00A US 110 00 -00-00 146 OVERLOOD 0000.00A RES US 1,450 00 -00-00 148 OVERLOOD 0000.00A RES US 1,450 00 -00-00 148 OVERLOOD 0000.00A RES US 1,450 00 -00-00 149 OVERLOOD	COUNTY REAL ESTATE TWP-FAIRLAND S.D. TOTAL VALUE 1,450 X SUBDIV. SE CODE 510 2,540 ED BELOW 12,540 X SUBDIV. PT. 0.2 SE CODE 610 110 X SUBDIV. SE CODE 500 1,450 X SUBDIV. SE CODE 500 1,450 X SUBDIV. SE CODE 500 1,450 X SUBDIV.	TAXES AND SPECIAL ASSE	O1/2	INTEREST RA	NO 2717
A/R RED FACTOR 04.0546 OTH RED FACTOR 05.2538 ARCEL-ID 18-090-0600.000 VERBY, ANNA H. & KIMBER-LOU RT. 1 BOX 397 PROCTORVILLE, OHIO 45669 ARCEL-ID 18-090-0700.000 VERBY, ANNA H. & KIMBER-LOU RT. 3 PROCTORVILLE, OHIO ARCEL-ID 18-090-0800.000 VERBY, ANNA H. & KIMBER-LOU RT. 1 BOX 397 PROCTORVILLE, OHIO 45669 ARCEL-ID 18-090-0900.000 VERBY, ANNA H. & KIMBER-LOU RT. 1 BOX 397 PROCTORVILLE, OHIO 45669 ARCEL-ID 18-090-1000.000 OVERBY, ANNA H. & KIMBER-LOU RT. 1 BOX 397 PROCTORVILLE, OHIO 45669 ARCEL-ID 18-090-1000.000 OVERBY, ANNA H. & KIMBER-LOU RT. 1 BOX 397 PROCTORVILLE, OHIO 45669 ARCEL-ID 18-090-1000.000	LAWRENCE TAX DISTRICT 18-ROME 1 DESCRIPTION LAND IMPROVEMENTS 1,450 00 -00-00 145 DVERLOOD 0000.00A RES US 4,830 7,710 HOMESITE VALUE LISTE 4,830 7,710 -00-00 145 OVERLOOD ST.HY.EASE.NO.4-E N 1 0000.00A US 110 00 -00-00 146 OVERLOOD 0000.00A RES US 1,450 00 -00-00 148 DVERLOOD 0000.00A RES US 1,450 00 -00-00 148 DVERLOOD 0000.00A RES US 1,450 00 -00-00 149 OVERLOOD	COUNTY REAL ESTATE TWP-FAIRLAND S.D. TOTAL VALUE 1,450 K SUBDIV. ISE CODE 510 ED BELOW 12,540 CD BELOW 12,540 K SUBDIV. PT. 0.2 SE CODE 610 110 K SUBDIV. ISE CODE 500 1,450 IK SUBDIV. ISE CODE 500 0 1,450	TAXES AND SPECIAL ASSE	O1/2	INTEREST RA	NO 2717
A/R RED FACTOR 04.0546 OTH RED FACTOR 05.2538 ARCEL-ID 18-090-0600.000 VERBY, ANNA H. & KIMBER-LOU RT. 1 BOX 397 PROCTORVILLE, OHIO 45669 ARCEL-ID 18-090-0700.000 VERBY, ANNA H. & KIMBER-LOU RT. 3 PROCTORVILLE, OHIO ARCEL-ID 18-090-0800.000 VERBY, ANNA H. & KIMBER-LOU RT. 1 BOX 397 PROCTORVILLE, OHIO 45669 PARCEL-ID 18-090-0900.000 VERBY, ANNA H. & KIMBER-LOU RT. 1 BOX 397 PROCTORVILLE, OHIO 45669 PARCEL-ID 18-090-1000.000 VERBY, ANNA H. & KIMBER-LOU RT. 1 BOX 397 PROCTORVILLE, OHIO 45669 PARCEL-ID 18-090-1000.000 DVERBY, ANNA H. & KIMBER-LOU RT. 1 BOX 397 PROCTORVILLE, OHIO 45669 PARCEL-ID 18-090-1000.000	LAWRENCE TAX DISTRICT 18-ROME 1 DESCRIPTION LAND IMPROVEMENTS 1,450 00 -00-00 145 DVERLOOD 0000.00A RES US 4,830 7,710 HOMESITE VALUE LISTE 4,830 7,710 -00-00 145 OVERLOOD ST.HY.EASE.NO.4-E N 1 0000.00A US 110 00 -00-00 146 OVERLOOD 0000.00A RES US 1,450 00 -00-00 148 OVERLOOD 0000.00A RES US 1,450 00 -00-00 148 OVERLOOD 0000.00A RES US 1,450 00 -00-00 149 OVERLOOD 0000.00A RES US 1,450 00 -00-00 149 OVERLOOD 0000.00A RES US 1,450 00 -00-00 149 OVERLOOD	COUNTY REAL ESTATE TWP-FAIRLAND S.D. TOTAL VALUE 1,450 K SUBDIV. ISE CODE 510 12,540 ED BELOW 12,540 K SUBDIV. PT. 0.2 SE CODE 610 110 K SUBDIV. PT. 0.2 SE CODE 610 110 K SUBDIV. ISE CODE 500 1,450 K SUBDIV. ISE CODE 500 K SUBDIV. K	TAXES AND SPECIAL ASSE	O1/2	INTEREST RA	NO 2717
A/R RED FACTOR 04.0546 OTH RED FACTOR 05.2538 ARCEL-ID 18-090-0600.000 VERBY, ANNA H. & KIMBER-LOU RT. 1 BOX 397 PROCTORVILLE, OHIO 45669 ARCEL-ID 18-090-0700.000 VERBY, ANNA H. & KIMBER-LOU RT. 3 PROCTORVILLE, OHIO ARCEL-ID 18-090-0800.000 OVERBY, ANNA H. & KIMBER-LOU RT. 1 BOX 397 PROCTORVILLE, OHIO 45669 PARCEL-ID 18-090-0900.000 OVERBY, ANNA H. & KIMBER-LOU RT. 1 BOX 397 PROCTORVILLE, OHIO 45669 PARCEL-ID 18-090-1000.000 OVERBY, ANNA H. & KIMBER-LOU RT. 1 BOX 397 PROCTORVILLE, OHIO 45669 PARCEL-ID 18-090-1000.000 OVERBY, ANNA H. & KIMBER-LOU RT. 1 BOX 397 PROCTORVILLE, OHIO 45669 PARCEL-ID 18-090-1100.000 OVERBY, ANNA H. & KIMBER-LOU RT. 1 BOX 397 PROCTORVILLE, OHIO 45669 PARCEL-ID 18-090-1200.000	LAWRENCE TAX DISTRICT 18-ROME T DESCRIPTION LAND IMPROVEMENTS 1,450 00 -00-00 145 OVERLOOD 0000.00A RES US 4,830 7,710 HOMESITE VALUE LISTE 4,830 7,710 -00-00 145 OVERLOOD ST.HY.EASE.NO.4-E N 1 0000.00A US 110 00 -00-00 146 OVERLOOD 0000.00A RES US 1,450 00 -00-00 148 OVERLOOD 0000.00A RES US 1,450 00 -00-00 148 OVERLOOD 0000.00A RES US 1,450 00 -00-00 149 OVERLOOD 0000.00A RES US 1,450 00 -00-00 149 OVERLOOD 0000.00A RES US 1,450 00 -00-00 149 OVERLOOD 0000.00A RES US 1,450 00	COUNTY REAL ESTATE TWP-FAIRLAND S.D. TOTAL VALUE 1,450 X SUBDIV. SE CODE 510 2,540 ED BELOW 12,540 CD BELOW 12,540 X SUBDIV. PT. 0.2 SE CODE 610 110 X SUBDIV. SE CODE 500 1,450 X SUBDIV. SE CODE 500 1,450 X SUBDIV. SE CODE 500 1,450 X SUBDIV. SE CODE 500 1,450 X SUBDIV. SE CODE 500 1,450	TAXES AND SPECIAL ASSE	O1/2	INTEREST RA	NO 2717
A/R RED FACTOR 04.0546 OTH RED FACTOR 05.2538 ARCEL-ID 18-090-0600.000 VERBY, ANNA H. & KIMBER-LOU RT. 1 BOX 397 PROCTORVILLE, OHIO 45669 ARCEL-ID 18-090-0700.000 VERBY, ANNA H. & KIMBER-LOU RT. 3 PROCTORVILLE, OHIO ARCEL-ID 18-090-0800.000 VERBY, ANNA H. & KIMBER-LOU RT. 1 BOX 397 PROCTORVILLE, OHIO 45669 ARCEL-ID 18-090-0900.000 VERBY, ANNA H. & KIMBER-LOU RT. 1 BOX 397 PROCTORVILLE, OHIO 45669 ARCEL-ID 18-090-1000.000 OVERBY, ANNA H. & KIMBER-LOU RT. 1 BOX 397 PROCTORVILLE, OHIO 45669 ARCEL-ID 18-090-1000.000 OVERBY, ANNA H. & KIMBER-LOU RT. 1 BOX 397 PROCTORVILLE, OHIO 45669 ARCEL-ID 18-090-1000.000 OVERBY, ANNA H. & KIMBER-LOU RT. 1 BOX 397 PROCTORVILLE, OHIO 45669 PARCEL-ID 18-090-1200.000	LAWRENCE TAX DISTRICT 18-ROME 1 DESCRIPTION LAND IMPROVEMENTS 1,450 00 -00-00 145 OVERLOOD 0000.00A RES US 4,830 7,710 HOMESITE VALUE LISTE 4,830 7,710 -00-00 145 OVERLOOD ST.HY.EASE.NO.4-E N 1 0000.00A US 110 00 -00-00 146 OVERLOOD 0000.00A RES US 1,450 00 -00-00 148 OVERLOOD 0000.00A RES US 1,450 00 -00-00 149 OVERLOOD 0000.00A RES US 1,450 00 -00-00 149 OVERLOOD 0000.00A RES US 1,450 00 -00-00 149 OVERLOOD 0000.00A RES US 1,450 00 -00-00 150 OVERLOOD 0000.00A RES US 1,450 00	COUNTY REAL ESTATE TWP-FAIRLAND S.D. TOTAL VALUE 1,450 K SUBDIV. SE CODE 510 2,540 ED BELOW 12,540 12,540 K SUBDIV. PT. 0.2 SE CODE 610 110 K SUBDIV. SE CODE 500 1,450 K SUBDIV. SE CODE 500 1,450	TAXES AND SPECIAL ASSE	O1/2	INTEREST RA	NO 2717
A/R RED FACTOR 04.0546 OTH RED FACTOR 05.2538 ARCEL-ID 18-090-0600.000 VERBY, ANNA H. & KIMBER-LOU RT. 1 BOX 397 PROCTORVILLE, OHIO 45669 ARCEL-ID 18-090-0700.000 VERBY, ANNA H. & KIMBER-LOU RT. 3 PROCTORVILLE, OHIO ARCEL-ID 18-090-0800.000 VERBY, ANNA H. & KIMBER-LOU RT. 1 BOX 397 PROCTORVILLE, OHIO 45669 PARCEL-ID 18-090-0900.000 DVERBY, ANNA H. & KIMBER-LOU RT. 1 BOX 397 PROCTORVILLE, OHIO 45669 PARCEL-ID 18-090-1000.000 DVERBY, ANNA H. & KIMBER-LOU RT. 1 BOX 397 PROCTORVILLE, OHIO 45669 PARCEL-ID 18-090-1000.000 DVERBY, ANNA H. & KIMBER-LOU RT. 1 BOX 397 PROCTORVILLE, OHIO 45669 PARCEL-ID 18-090-1000.000 DVERBY, ANNA H. & KIMBER-LOU RT. 1 BOX 397 PROCTORVILLE, OHIO 45669 PARCEL-ID 18-090-1200.000 DVERBY, ANNA H. & KIMBER-LOU RT. 1 BOX 397 PROCTORVILLE, OHIO 45669 PARCEL-ID 18-090-1200.000	LAWRENCE TAX DISTRICT 18-ROME 1 DESCRIPTION LAND IMPROVEMENTS 1,450 00 -00-00 145 DVERLOOD 0000.00A RES US 4,830 7,710 HOMESITE VALUE LISTE 4,830 7,710 -00-00 145 OVERLOOD ST.HY.EASE.NO.4-E N 1 0000.00A US 110 00 -00-00 146 OVERLOOD 0000.00A RES US 1,450 00 -00-00 148 OVERLOOD 0000.00A RES US 1,450 00 -00-00 148 OVERLOOD 0000.00A RES US 1,450 00 -00-00 148 OVERLOOD 0000.00A RES US 1,450 00 -00-00 149 OVERLOOD 0000.00A RES US 1,450 00 -00-00 149 OVERLOOD 0000.00A RES US 1,450 00 -00-00 150 OVERLOOD 0000.00A RES US -00-00 150 OVERLOOD -00-00 150 OVERLOOD 0000.00A RES US -00-00 150 OVERLOOD -00-00 150 OVERLOOD	COUNTY REAL ESTATE TWP-FAIRLAND S.D. TOTAL VALUE 1,450 K SUBDIV. ISE CODE 510 12,540 ED BELOW 12,540 K SUBDIV. PT. 0.2 SE CODE 610 110 K SUBDIV. ISE CODE 500 1,450 K SUBDIV. ISE CODE 500 1,450	TAXES AND SPECIAL ASSE	O1/2	INTEREST RA	NO 2717
A/R RED FACTOR 04.0546 OTH RED FACTOR 05.2538 ARCEL-ID 18-090-0600.000 VERBY, ANNA H. & KIMBER-LOU RT. 1 BOX 397 PROCTORVILLE, OHIO 45669 ARCEL-ID 18-090-0700.000 VERBY, ANNA H. & KIMBER-LOU RT. 3 PROCTORVILLE, OHIO ARCEL-ID 18-090-0800.000 OVERBY, ANNA H. & KIMBER-LOU RT. 1 BOX 397 PROCTORVILLE, OHIO 45669 PARCEL-ID 18-090-1000.000 OVERBY, ANNA H. & KIMBER-LOU RT. 1 BOX 397 PROCTORVILLE, OHIO 45669 PARCEL-ID 18-090-1000.000 OVERBY, ANNA H. & KIMBER-LOU RT. 1 BOX 397 PROCTORVILLE, OHIO 45669 PARCEL-ID 18-090-1000.000 OVERBY, ANNA H. & KIMBER-LOU RT. 1 BOX 397 PROCTORVILLE, OHIO 45669 PARCEL-ID 18-090-1000.000 OVERBY, ANNA H. & KIMBER-LOU RT. 1 BOX 397 PROCTORVILLE, OHIO 45669 PARCEL-ID 18-090-1200.000 OVERBY, ANNA H. & KIMBER-LOU RT. 1 BOX 397 PROCTORVILLE, OHIO 45669 PARCEL-ID 18-090-1200.000 OVERBY, ANNA H. & KIMBER-LOU RT. 1 BOX 397 PROCTORVILLE, OHIO 45669 PARCEL-ID 18-090-1200.000	LAWRENCE TAX DISTRICT 18-ROME 1 DESCRIPTION LAND IMPROVEMENTS 1,450 00 -00-00 145 DVERLOOD 0000.00A RES US 4,830 7,710 -00-00 145 OVERLOOD ST.HY.EASE.NO.4-E N 1 0000.00A US 110 00 -00-00 146 OVERLOOD ST.HY.EASE.NO.4-E N 1 0000.00A RES US 1,450 00 -00-00 147 OVERLOOD 0000.00A RES US 1,450 00 -00-00 148 OVERLOOD 0000.00A RES US 1,450 00 -00-00 149 OVERLOOD 0000.00A RES US 1,450 00 -00-00 149 OVERLOOD 0000.00A RES US 1,450 00 -00-00 149 OVERLOOD 0000.00A RES US 1,450 00 -00-00 150 OVERLOOD 0000.00A RES US 1,450 00	COUNTY REAL ESTATE TWP-FAIRLAND S.D. TOTAL VALUE 1,450 K SUBDIV. ISE CODE 510 12,540 ED BELOW 12,540 K SUBDIV. PT. 0.2 SE CODE 610 110 K SUBDIV. ISE CODE 500 1,450 K SUBDIV. ISE CODE 500 1,450	TAXES AND SPECIAL ASSE	O1/2	INTEREST RA	NO 2717
A/R RED FACTOR 04.0546 OTH RED FACTOR 05.2538 ARCEL-ID 18-090-0600.000 WERBY, ANNA H. & KIMBER-LOU RT. 1 BOX 397 PROCTORVILLE, OHIO 45669 ARCEL-ID 18-090-0700.000 DVERBY, ANNA H. & KIMBER-LOU RT. 3 PROCTORVILLE, OHIO ARCEL-ID 18-090-0800.000 DVERBY, ANNA H. & KIMBER-LOU RT. 1 BOX 397 PROCTORVILLE, OHIO 45669 PARCEL-ID 18-090-1000.000 DVERBY, ANNA H. & KIMBER-LOU RT. 1 BOX 397 PROCTORVILLE, OHIO 45669 PARCEL-ID 18-090-1000.000 DVERBY, ANNA H. & KIMBER-LOU RT. 1 BOX 397 PROCTORVILLE, OHIO 45669 PARCEL-ID 18-090-1000.000 DVERBY, ANNA H. & KIMBER-LOU RT. 1 BOX 397 PROCTORVILLE, OHIO 45669 PARCEL-ID 18-090-1000.000 DVERBY, ANNA H. & KIMBER-LOU RT. 1 BOX 397 PROCTORVILLE, OHIO 45669 PARCEL-ID 18-090-1200.000 OVERBY, ANNA H. & KIMBER-LOU RT. 1 BOX 397 PROCTORVILLE, OHIO 45669 PARCEL-ID 18-090-1200.000 OVERBY, ANNA H. & KIMBER-LOU RT. 1 BOX 397 PROCTORVILLE, OHIO 45669 PARCEL-ID 18-090-1300.000	LAWRENCE TAX DISTRICT 18-ROME 1 DESCRIPTION LAND IMPROVEMENTS 1,450 00 -00-00 145 OVERLOOD 0000.00A RES US 4,830 7,710 HOMESITE VALUE LISTE 4,930 7,710 -00-00 145 OVERLOOD ST.HY.EASE.NO.4-E N 1 0000.00A US 110 00 -00-00 146 OVERLOOD 0000.00A RES US 1,450 00 -00-00 148 OVERLOOD 0000.00A RES US 1,450 00 -00-00 149 OVERLOOD 0000.00A RES US 1,450 00 -00-00 149 OVERLOOD 0000.00A RES US 1,450 00 -00-00 150 OVERLOOD 0000.00A RES US 1,450 00	COUNTY REAL ESTATE TWP-FAIRLAND S.D. TOTAL VALUE 1,450 K SUBDIV. ISE CODE 510 12,540 ED BELOW 12,540 K SUBDIV. PT. 0.2 SE CODE 610 110 K SUBDIV. ISE CODE 500 1,450 K SUBDIV. ISE CODE 500 1,450	TAXES AND SPECIAL ASSE	O1/2	INTEREST RA	NO 2717
A/R RED FACTOR 04.0546 OTH RED FACTOR 05.2538 ARCEL-ID 18-090-0600.000 VERBY, ANNA H. & KIMBER-LOU RT. 1 BOX 397 PROCTORVILLE, OHIO 45669 ARCEL-ID 18-090-0700.000 VERBY, ANNA H. & KIMBER-LOU RT. 3 PROCTORVILLE, OHIO ARCEL-ID 18-090-0800.000 OVERBY, ANNA H. & KIMBER-LOU RT. 1 BOX 397 PROCTORVILLE, OHIO 45669 PARCEL-ID 18-090-0900.000 OVERBY, ANNA H. & KIMBER-LOU RT. 1 BOX 397 PROCTORVILLE, OHIO 45669 PARCEL-ID 18-090-1000.000 OVERBY, ANNA H. & KIMBER-LOU RT. 1 BOX 397 PROCTORVILLE, OHIO 45669 PARCEL-ID 18-090-1000.000 OVERBY, ANNA H. & KIMBER-LOU RT. 1 BOX 397 PROCTORVILLE, OHIO 45669 PARCEL-ID 18-090-1100.000 OVERBY, ANNA H. & KIMBER-LOU RT. 1 BOX 397 PROCTORVILLE, OHIO 45669 PARCEL-ID 18-090-1200.000 OVERBY, ANNA H. & KIMBER-LOU RT. 1 BOX 397 PROCTORVILLE, OHIO 45669 PARCEL-ID 18-090-1200.000 OVERBY, ANNA H. & KIMBER-LOU RT. 1 BOX 397 PROCTORVILLE, OHIO 45669 PARCEL-ID 18-090-1300.000	LAWRENCE TAX DISTRICT 18-ROME 1 DESCRIPTION LAND IMPROVEMENTS 1,450 00 -00-00 145 DVERLOOD 0000.00A RES US 4,830 7,710 HOMESITE VALUE LISTE 4,930 7,710 -00-00 145 OVERLOOD ST.HY.EASE.NO.4-E N 1 0000.00A US 110 00 -00-00 146 OVERLOOD 0000.00A RES US 1,450 00 -00-00 148 OVERLOOD 0000.00A RES US 1,450 00 -00-00 148 OVERLOOD 0000.00A RES US 1,450 00 -00-00 149 OVERLOOD 0000.00A RES US 1,450 00 -00-00 149 OVERLOOD 0000.00A RES US 1,450 00 -00-00 150 OVERLOOD 0000.00A RES US 1,450 00	COUNTY REAL ESTATE TWP-FAIRLAND S.D. TOTAL VALUE 1,450 K SUBDIV. ISE CODE 510 12,540 ED BELOW 12,540 K SUBDIV. PT. 0.2 SE CODE 610 110 K SUBDIV. PT. 0.2 SE CODE 610 110 K SUBDIV. SE CODE 500 1,450 K SUBDIV. ISE CODE 500 1,450	TAXES AND SPECIAL ASSE	O1/2	INTEREST RA	NO 2717
A/R RED FACTOR 04.0546 OTH RED FACTOR 05.2538 ARCEL-ID 18-090-0600.000 WERBY, ANNA H. & KIMBER-LOU RT. 1 BOX 397 PROCTORVILLE, OHIO 45669 ARCEL-ID 18-090-0700.000 WERBY, ANNA H. & KIMBER-LOU RT. 3 PROCTORVILLE, OHIO PARCEL-ID 18-090-0800.000 OVERBY, ANNA H. & KIMBER-LOU RT. 1 BOX 397 PROCTORVILLE, OHIO 45669 PARCEL-ID 18-090-0900.000 OVERBY, ANNA H. & KIMBER-LOU RT. 1 BOX 397 PROCTORVILLE, OHIO 45669 PARCEL-ID 18-090-1000.000 OVERBY, ANNA H. & KIMBER-LOU RT. 1 BOX 397 PROCTORVILLE, OHIO 45669 PARCEL-ID 18-090-1000.000 OVERBY, ANNA H. & KIMBER-LOU RT. 1 BOX 397 PROCTORVILLE, OHIO 45669 PARCEL-ID 18-090-1100.000 OVERBY, ANNA H. & KIMBER-LOU RT. 1 BOX 397 PROCTORVILLE, OHIO 45669 PARCEL-ID 18-090-1200.000 OVERBY, ANNA H. & KIMBER-LOU RT. 1 BOX 397 PROCTORVILLE, OHIO 45669 PARCEL-ID 18-090-1300.000 OVERBY, ANNA H. & KIMBER-LOU RT. 1 BOX 397 PROCTORVILLE, OHIO 45669 PARCEL-ID 18-090-1300.000	LAWRENCE TAX DISTRICT 18-ROME 1 DESCRIPTION LAND IMPROVEMENTS 1,450 00 -00-00 145 OVERLOOD 0000.00A RES US 4,830 7,710 HOMESITE VALUE LISTE 4,830 7,710 -00-00 145 OVERLOOD ST.HY.EASE.NO.4-E N 1 0000.00A US 110 00 -00-00 146 OVERLOOD 0000.00A RES US 1,450 00 -00-00 148 OVERLOOD 0000.00A RES US 1,450 00 -00-00 148 OVERLOOD 0000.00A RES US 1,450 00 -00-00 148 OVERLOOD 0000.00A RES US 1,450 00 -00-00 150 OVERLOOD 0000.00A RES US 1,450 00	COUNTY REAL ESTATE TWP-FAIRLAND S.D. TOTAL VALUE 1,450 X SUBDIV. SE CODE 510 12,540 ED BELOW 12,540 X SUBDIV. PT. 0.2 SE CODE 610 110 X SUBDIV. SE CODE 500 1,450 X SUBDIV. SE CODE 500 1,450	TAXES AND SPECIAL ASSE	O1/2	INTEREST RA	NO 2717
A/R RED FACTOR 04.0546 OTH RED FACTOR 05.2538 ARCEL-ID 18-090-0600.000 VERBY, ANNA H. & KIMBER-LOU RT. 1 BOX 397 PROCTORVILLE, OHIO 45669 ARCEL-ID 18-090-0700.000 OVERBY, ANNA H. & KIMBER-LOU RT. 3 PROCTORVILLE, OHIO ARCEL-ID 18-090-0800.000 OVERBY, ANNA H. & KIMBER-LOU RT. 1 BOX 397 PROCTORVILLE, OHIO 45669 PARCEL-ID 18-090-1000.000 OVERBY, ANNA H. & KIMBER-LOU RT. 1 BOX 397 PROCTORVILLE, OHIO 45669 PARCEL-ID 18-090-1000.000 OVERBY, ANNA H. & KIMBER-LOU RT. 1 BOX 397 PROCTORVILLE, OHIO 45669 PARCEL-ID 18-090-1000.000 OVERBY, ANNA H. & KIMBER-LOU RT. 1 BOX 397 PROCTORVILLE, OHIO 45669 PARCEL-ID 18-090-1200.000 OVERBY, ANNA H. & KIMBER-LOU RT. 1 BOX 397 PROCTORVILLE, OHIO 45669 PARCEL-ID 18-090-1200.000 OVERBY, ANNA H. & KIMBER-LOU RT. 1 BOX 397 PROCTORVILLE, OHIO 45669 PARCEL-ID 18-090-1200.000 OVERBY, ANNA H. & KIMBER-LOU RT. 1 BOX 397 PROCTORVILLE, OHIO 45669 PARCEL-ID 18-090-1200.000	LAWRENCE TAX DISTRICT 18-ROME 1 DESCRIPTION LAND IMPROVEMENTS 1,450 00 -00-00 145 OVERLOOD 0000.00A RES US 4,830 7,710 HOMESITE VALUE LISTE 4,830 7,710 -00-00 145 OVERLOOD ST.HY.EASE.NO.4-E N 1 0000.00A US 110 00 -00-00 146 OVERLOOD 0000.00A RES US 1,450 00 -00-00 147 OVERLOOD 0000.00A RES US 1,450 00 -00-00 148 OVERLOOD 0000.00A RES US 1,450 00 -00-00 149 OVERLOOD 0000.00A RES US 1,450 00 -00-00 149 OVERLOOD 0000.00A RES US 1,450 00 -00-00 150 OVERLOOD 0000.00A RES US 1,450 00 -00-00 151 OVERLOOD 0000.00A RES US 1,450 00 -00-00 151 OVERLOOD 0000.00A RES US 1,450 00 -00-00 153 OVERLOOD	COUNTY REAL ESTATE TWP-FAIRLAND S.D. TOTAL VALUE 1,450 K SUBDIV. SE CODE 510 12,540 ED BELOW 12,540 K SUBDIV. PT. 0.2 SE CODE 610 110 K SUBDIV. SE CODE 500 1,450 K SUBDIV. SE CODE 500 K SUBDIV. K SUBDIV. K SUBDIV. K SUBDIV. K SUBDIV. K SUBDIV. K SUBDIV. K	TAXES AND SPECIAL ASSE	O1/2	INTEREST RA	NO 2717

OWNER'S NAME	LAWRENCE TAX DISTRICT	18-ROME TWP-	COUNTY RE		ECIAL ASSES	SSMENTS		TAX YEAR INTEREST RATE PAGE NO		
MAILING ADDRESS	LAND		TOTAL VALUE	TAXES CHARGED	DECEMBER TAXES	PENALTY	JUNE TAXES PENA	LTY TOTAL DELINQUENT	C.D. DATE MEMO	
PARCEL-ID 18-090-1600.000	1,450	00	1,450							
OVERBY, ANNA H. & KIMBER-LOU	-00-00 154	OVERLOOK S	UBDIV.							
RT. 1 BOX 397 PROCTORVILLE, OHIO 45669	A00.0000	RES USE (	CODE 500				Section and			
PARCEL-ID 18-090-1700.000	1,170		1,170							
VERBY, ANNA H. & KIMBER-LOU RT. 1 BOX 397	-00-00 155	OVERLOOK SI	UBDIV.	••••••	••••••	•••••	•••••			
PROCTORVILLE, OHIO 45669 ARCEL-ID 18-090-1800.000	2,740		2,740							
RALEY, JIMMIE A. & CATHIE E. /O JIMMIE A. & CATHIE E. GRAU RT. 3 BOX 625	RD. X 534"						••••••			
PROCTORVILLE, OHIO 45669-000 ARCEL-ID 18-091-0200.000	0001.00A 6,040	RES USE (								
		LUE LISTED I	38,890 BELOW 38,890			-				
INCENT, ROBERT P. & MARGARET	15-01-27 733	PT W PT 81.		•••••	•••••	•••••	••••••••••••			
RT. 3 BOX 626 PROCTORVILLE, OHIO 45669-000	RD. X 534'		CODE 511							
PARCEL-ID 18-091-0300.000	6,040	20,650	26,690	A DAVIS AND						
		LUE LISTED 1 20,650	26,690							
VANS, EDWARD J. 444 5TH AVE.	15-01-27 732 RI VER				•••••	W.C		••••	•••••	
HUNTINGTON, W. VA. 25701 PARCEL-ID 18-091-0400.000	0001.83A	RES USE	CODE 511	ERNEST L. + San	nRla	VISAU		1 million		
	9,380	7,490	16,870	CANCE - L. I Dail	n ne he	Buy		Ser anno		
VANS, ECWARD J. 444 5TH AVE.	15-01-27 732 &RI VER	2 PT E1/2 BE	T. RD.	•••••	•••••	•••••	•••••	••••		
HUNTINGTON, W. VA. 25701 ARCEL-ID 18-091-0500.000	0000.75A	RES USE	CODE 501	-sar	9-			100000000000000000000000000000000000000		
	5,680	00	5,680	Sall	L.					
EWIS, LINDA K.	15-01-27 732	PT E1/2 BE	T. RD.	••••••	•••••	•••••	•••••••••		•••••	
RT. 3 BOX 542 PROCTORVILLE, OHIO	&RIVER 0000.12A	RES USE	CODE 511							
ARCEL-ID 18-091-0600.000		6,920 ALUE LISTED	8,890							
	1,970	6,920	8,890							
CVE, ARLEY M. JR. AND HAZEL E										
RT. 3 BOX 545B PROCTORVILLE, OHIO 45669	0000.20A	RES USE						-		
ARCEL-ID 18-091-0700.000	2,660		9,040							
	15-01-27 732 &RIVER 44	2 PT E1/2 BE								
	and the start of									
						14.9				
									-	
TAX RATE 0 A/R RED FACTOR 04.0546	LAWRENCE	GENERA		AL ESTATE TAXES AND S				TAX YEAR	1988	
OTH RED FACTOR 05-2538	TAX DISTRICT						01/20/89	PAGE NO		
OWNER'S NAME MAILING ADDRESS	LAND	DESCRIPTION	TOTAL VALUE	TAXES CHARGED	DECEMBER TAXES	PENALTY	JUNE TAXES PEN	ALTY TOTAL DELINQUENT	C.D. DATE MEM	0
PROCTORVILLE, OHIO 45669	0000.12A	RES USE	CODE 511							
PARCEL-ID 18-091-0800.000	0000.124		00							
02-08-88 TRNSF TO 18-091-08			. & RUBY			1000				
	15-01-27 73			••••••	•••••	•••••	••••••••••	••••		
P.O. BOX 781 PROCTORVILLE, OHIO 45669	&RIVER 44'	RES USE	CODE 511							
PARCEL-ID 18-091-0800.000		6,420 ALUE LISTED								
02-08-88 TRNSF FROM 18-091-08	1,970	6,420	8,390							
NASH, WILLIAM E. & JUNE	15-01-27 73	2 E1/2 100"	X 100 .		1					

ASH, WILLIAM E. & JUNE R.R. 3 BOX 545	15-01-27 732 E1/2 100 ON RD. FR.	× 100				
PROCTORVILLE, OHIO ARCEL-ID 18-091-0900.000		E CODE 511				
	2,780 8,880 HOMESITE VALUE LISTER 2,780 8,880	11,660 D BELOW 11,660				
			 	•••••••••••••••••••••••••••••••••••••••	••••••	
REEVES, HARRY E. & KATHLYN F. RT. 3 BCX 566	15-01-27 732 PT W1/2 &RIVER	BEI. KD.				
PROCTORVILLE, OHIO ARCEL-ID 18-091-1000.000		E CODE 501				
	1,650 00					
REEVES, HARRY E. & KATHLYN F.	15-01-27 732 PT W1/2	BET. RD.	 ,			
RT. 3 BOX 566 PROCTORVILLE, OHIO	ON RIVER	E CODE 501				
ARCEL-ID 18-091-1100.000	2,170 00	2,170				
			 	••••••		•
REYNOLDS, SHIRLEY J.	15-01-27 732 PT W1/2	BET. RD.				100000000
R.F.D. 3 BUX 548 PROCTORVILLE, OHIO 45669 PARCEL-ID 18-091-1200.000	8,660 78,900	87,560				
	HOMESITE VALUE LISTE	84,940				
	15-01-27 PT LOT 732	•••••••••••••••••••••••••••••••••••••••				
FRY, EARL L. & TERRIE L. RI. 3 BOX 550 PROCTORVILLE, OH. 45669-000	9040 SO. FT.	E CODE 511	2000			
PARCEL-ID 18-091-1201.000	2.380 9.980	12,360				
	HOMESITE VALUE LISTE 2,380 9,980	12,300	 			
FRY, EARL L. & TERRIE L.	UNION ROME SUB SEWER	ASSESSMEN				
RT 3 BOX 550 PROCTORVILLE, OH 45669	T	E CODE 500				
PARCEL-ID 18-091-1201.222	00 00	00				
			 ••••••			
REYNOLDS, SHIRLEY	15-01-27 732 PT W 1/2	BEI. RU				
	Contraction of the second second	A CONTRACTOR				

OWNER'S NAME MAILING ADDRESS	LAND IN	DESCRIPTION MPROVEMENTS TOTAL VALUE	TAXES CHARGED	DECEMBER TAXES	PENALTY	JUNE TAXES PE	ENALTY TOTAL DELINQUENT	C.D.	МЕМО
ROUTE 3 EOX 548	RIVER PT						OCCINQUENT		Lind
PROCICRVILLE, OHIO 45669 ARCEL-ID 18-091-1202.000	RIVER PT 0000.18A	RES USE CODE 50	1	151512					
10 091-1202.000	2,380	00 2,38							
EYNOLDS. SHIRLEY									
EYNOLDS, SHIRLEY ROUTE 3 BOX 548	RIVER PT	PT W 1/2 BET RD							
PROCTCRVILLE, OHIO 45669 ARCEL-ID 18-091-1203.000	0000.18A	RES USE CODE 50							
	2,380	00 2,38	10	10000					
EEVES, HARRY E. & KATHLYN F.	15-01-27 732								
RT. 3 BOX 566 PROCTORVILLE, OHIO		RES USE CODE 51	.1						
ARCEL-ID 18-091-1300.000	10,470 HOMESITE VA		0	-	Contra la				
	6,040	LUE LISTED BELOW 13,570 19,61							
ILEY, RAYMOND L.	15-01-27 731		and the state of the	••••••••	•••••••	••••••••	•••••	• • • • • •	
RT. 1, BOX 17-A PROCTORVILLE, OHIO	0000.06A	RES USE CODE 51							
ARCEL-ID 18-091-1400.000	400	20,900 21,30	00						
HITLEY, JACKIE & SHARON	-00-00 S P		•••••••••••••••••••••••••••••••••••••••						
RT. 4 BOX 671 HOLIDAY D PROCTORVILLE, DH. 45669-00	0000.50A	RES USE CODE 51	1						
ARCEL-ID 18-091-1401.000	3,020	15,600 18,62	0						
	HOMESITE VA 3,020	LUE LISTED BELOW 15,600 18,62	10						
ILEY, GARY R.	15-01-27 731		•••••••••••••••••••••••••••••••••••••••	••••••••	•••••••	•••••••	•••••		
BOX 637 RT. 4 PROCTORVILLE, OHIO	LESS .32A 0004.34A	COM USE CODE 40	13						
ARCEL-ID 18-091-1500.000		South States and the	the state of the s			- Stranger			
ILEY, GARY R. & HELEN J.	15-01-27 PT	731, 732 PT				••••••	•••••	•••••	
RT. 4 BOX 637 PROCTORVILLE, OHIO 45669-00		RES USE CODE 52							
ARCEL-ID 18-091-1501.000	1,330								
LEY, DARRELL & GLORIA	18-01-27 731	S PT.			•••••••				
RT. 4 BOX 669 PROCTORVILLE, OHIO 45669	0000.41A	RES USE CODE 51	11						
ARCEL-ID 18-091-1600.000	1,490		50						
	HOMESITE VA 1,490	LUE LISTED BELOW 26,570 28,06	0						
ILEY, GARY R. & HELEN J.	15-01-27 731				•••••••	•••••••••••••••••••••••••••••••••••••••		• • • • • • •	
BOX 637 RT. 4 PROCTORVILLE, OHIO	0001.16A	RES USE CODE 50							
ARCEL-10 18-091-1700.000		00 2,58 LUE LISTED BELOW	30						
		LUE LISTED BELOW							
EVENS, BERNARD S. &	15-01-27 731	,732 S PT 102' ON							
RGINIA J.	HOLIDAY DR.	A 185'							
	1151			-			The second		
			•						
TAN DATE		CENERAL SU			ÚTIL ITY T	PEDTY	-	1988	
TAX RATE 300 A/R RED FACTOR 04.0546		COUNTY	T AND DUPLICATE OF REAL REAL ESTATE TAXES AND				TAX YEAR INTEREST RATE		
OTH RED FACTOR 05.2538	I AX DISTRICT	18-ROME TWP-FAIRLAN				01/20/89			
OWNER'S NAME MAILING ADDRESS	LAND	DESCRIPTION MPROVEMENTS TOTAL VALUE	E TAXES CHARGED	DECEMBER TAXES	PENALTY	JUNE TAXES	PENALTY TOTAL DELINQUENT	C.D. DATE	MEMO
RT 4 BOX 668 PROCTORVILLE, OHIO 45669	0000.43A	RES USE CODE 5	11						
PROCTORVILLE, OHIO 45669 ARCEL-ID 18-091-1800.000	1,490		90						
	1,490								
ANDLEY, CHARLES HENRY &	15-01-27 731	1,732 PT LOT 1							
NNA MAE RT. 4 HOLIDAY DR.	UNRECORDED		11						
PROCTORVILLE, OHIO	2,220								
ARCEL-ID 18-092-0100.000	HOMESITE VA	LUE LISTED BELOW			12201				
		15,650 17,87			••••••			• • • • • • •	
EARNS, JAMES H. & LUCILLE H. RT. 4 BOX 663 PROCTORVILLE, OHIO 45669	15-01-27 731 UNRECORDED	PLAT							

PROCTORVILLE, OHIO 45669 ARCEL-ID 18-092-0200.000	0001.00A RES USE CODE 511			
	2,220 16,560 18,780 HOMESITE VALUE LISTED BELOW			
	2,220 16,560 18,780		 	
ATTERSCN, ROBERT J. & PHYLLIS 063	15-01-27 731,732 PT. LOT 3 UNRECORDED PLAT			
RT. 4 BOX 644 HOLIDAY D PROCTORVILLE, OHIO	0001.00A RES USE CODE 511			
ARCEL-ID 18-092-0300.000	2,220 22,450 24,670 HOMESITE VALUE LISTED BELOW 2,220 22,450 24,670			
ATTERSON, ROBERT J. & PHYLLIS RT. 4 BOX 644	SUNION ROME SUB SEWER ASSESMENT RES USE CODE 500			
HOLIDAY DRIVE PROCTORVILLE, OHIO 45669 ARCEL-ID 18-092-0300.222			 	
	15-01-27 733 PT 40' ON RD. X100	• • • • • • • • • • • • • • • • • • • •		
COO NO BLVD H	0000.09A RES USE CODE 500			
ARCEL-ID 18-092-0400.000	1,490 00 1,490			
RUCE, ROY G. & MARY JO	15-01-27 733 E PT 40' ON RD G			
428 NO BLVD W HUNTINGTON, W. VA. ARCEL-ID 18-092-0500.000	0000.68A RES USE CODE 510			
	5,440 330 5,770		 	
ALHOUN, LOUETTA	LINRECORDED PLAT			
PROCTORVILLE, OH. 45669 ARCEL-ID 18-092-0600.000	0001.00A RES USE CODE 511 000 00 00			
	00.000 COWHIG, DENNIS M. & KATH		 	
OWHIG, DENNIS M. & KATHLEEN	UNDECORDED PLAT			
665 HOLIDAY DR. PROCTORVILLE, OH. 45669	0001.00A RES USE CODE 511			
		and the second second		
			6	

6

TAX RATE 37:10 A/R RED FACTOR 04.0546 OTH RED FACTOR 05.2538	LAWRENCE TAX DISTRICT	GENERAL TAX LIST COUNTY RE B-ROME TWP-FAIRLAND	AND DUPLICATE OF REAL A EAL ESTATE TAXES AND SI S.D.	AND PUBLIC I	JTILITY PR SSMENTS	OPERTY 01/20/6	TAX YEA INTEREST RAT 39 PAGE N	R 1988	
OWNER'S NAME MAILING ADDRESS		DESCRIPTION ROVEMENTS TOTAL VALUE	TAXES CHARGED	DECEMBER	PENALTY	JUNE TAXES		C.D.	14
				TALES		TAXES	DELINQUEN	T DATE	MEMO
PARCEL-ID 18-092-0600.000	2,220	28,460 30,680	No. of the second s			_			
01-25-88 TRNSF FROM 18-092-0	600.000 CALHOU	UN, LOUETTA				100000			
OLDERBY, MARY EVELYN RT. 4 BOX 636	15-01-27 731 1	IN E1/2 PT W PT							
PROCTORVILLE, OHIO	150' ON ROAD 0000.65A	RES USE CODE 511							A Contraction
ARCEL-ID 18-092-0700.000	2,010		132000000000000000000000000000000000000	-	-				
	HOMESITE VALU	JE LISTED BELOW							
	2,010	9,740 11,750							
VANS, ECWARD J. II RT. 3 BOX 546A	15-01-27 731 M	W PT			•••••••		••••••		
PROCTORVILLE, OHIO 45669	0003.61A	RES USE CODE 501							
ARCEL-ID 18-092-0800.000	13,240	00 13,240		VELON INST					
		. Contany we have a star							
ENNISON, ROBERT RUSSELL & E	L115-1-27 PT 73	1 W PT. LESS 1.25	••••••••••••••••••••••	•••••	••••••	•••••			
ABETH P.O. BOX 3186	A. BAL. 0. 5540	RES USE CODE 511	A REAL PROPERTY AND						
HUNTINGTON, W.VA. 25702 ARCEL-ID 18-092-0801.000	1.910			1.1.1.1					
				10000					
ENNISON, ROBERT RUSSELL & E	LI15-01-27 PT 7	31 W PT	••••••	•••••	•••••				
ABETH P.C. BCX 3186		RES USE CODE 530		1					
HUNTINGTON, W.VA. 25702	1,450	15,260 16,710							
ARCEL-ID 18-092-0802.000	1								
ELL, ARVEL & LINDA		L, W PT 0.81ACS.			•••••		up.		
2000 MIDVILLE HGTS. LAVALETTE, W. VA. 25535		RES USE CODE 501	Ceet Dougl D 12 D	Palat	Darl	-1	and the second se		
\$39,000 SALE ON 5/7/84 ARCEL-ID 18-092-0803.000	1,790	'00 1,790	Aquel Bell Q	R. NODERT I	LUSSEL 4	ZIIZABETH	L. DENNISON		
ABOR, HASEL & RUBY HOLIDAY DR.	15-01-27 731, UNRECORDED PL								
PROCTORVILLE, OHIO	0001.00A	RES USE CODE 511							
ARCEL-ID 18-092-0900.000	2,220	24,030 26,250							
	HOMESITE VALU	JE LISTED BELOW							
OLIDAY DRIVE CHURCH OF THE	NA15-01-27 731, 0001.26A	732 W PT. USE CODE 685		1.					
PROCTORVILLE, OHIO ARCEL-ID 18-092-1000.000				10					
ARCEL-10 18-092-1000.000	2,420	25,690 28,110							
OLIDAY DRIVE CHURCH OF THE			••••••••••••••••••••••	•••••	••••••		•••••		
C/O MRS. HELEN DAY (TREAS)		USE CODE 685							
RT. 2, BOX 192 A PROCTORVILLE, OHIO	950	00 950							
ARCEL-ID 18-092-1100.000									
CLIDAY DRIVE CHURCH OF THE	NA15-01-27 731,	732 CEN. PT 18' 0							
RT. 1 PROCTCRVILLE, OHIO	NST.HY. 7 0000.19A	USE CODE 685							
					1				
0			•						
		GENERAL TAX LIST	AND DUPLICA OF REAL	AND PUBLIC	UTILITY PF	OPERTY	TAX YEA	R 1988	
A/R RED FACTOR 04.0546 OTH RED FACTOR 05.2538 OWNER'S NAME		COUNTY RI B-ROME TWP-FAIRLAND	EAL ESTATE TAXES AND S S.D. TAXES CHARGED	DECEMBER	PENALTY	01/20/ JUNE	TOTAL	C.D.	мемо
MAILING ADDRESS	LAND	ROVEMENTS TOTAL VALUE	TAXES CHANGED	TAXES		TAXES	DELINQUE	IT DATE	and the second second
ARCEL- ID 18-092-1200.000	810	00 810							
COD, PHILIP A.	15-01-27 731,	732 LOT 1	••••••••••••••••••••••••	•••••					
019	UNRECORDED PI	LAT		10000		Street St.			
C/O FIREMAN'S FUND MORT. CO 27555 FARMINGTON ROAD	KP 0001.00A	RES USE CODE 511							
P. O. BOX 1800	2,220	14,220 16,440		102					
FARMINGTON HILLS, M 48018 ARCEL-ID 18-092-1300.000									
ERGUSCN JOSEPH TOBIAS		732 LOT 2 UNREC.	•••••••	•••••	••••••				
875 VICTOR AVE APT # 338	PLAT						CONTRACTOR OF CONTRACTOR		
INGLEWOOD CA. 90302 PARCEL-ID 18-092-1400.000		RES USE CODE 501							
	2,220	00 2,220			1				

	21220						
				• • • • • • • • • • • • • • • • • • • •	••••		
MARSHALL, CHARLENE 2908 MOSS SPRINGS DR.	15-01-27 731 0000.05A	RES USE C	ODE 501				
PARCEL-ID 18-092-1500.000	320						
WATTS, HOWARD & DELLA A.	12-01-21 131	132 110					
ROUTE 4 BOX 652	0000.95A	RES USE C					
PROCTORVILLE, OHIO 45669 PARCEL-ID 18-092-1600.000	2,170	17,560	19,730				
HADCHALL CHARLENE	15-01-27 731	· / 32 Pl.					
			ODE 511				
2908 MOSS SPRINGS DR. ANTIOCH, TENN. 37013 PARCEL-ID 18-092-1700.000	2,170	18,520	20,690				
WATTS, HOWARD & DELLA A.							
			CODE 501				
HOLIDAY DRIVE PROCTORVILLE, OHIO 45669 PARCEL-ID 18-092-1800.000							
ROBERTS, JAMES E. & PATIENCE	15-01-27 731	149' ON RD.	x280.0				
RT. 4 BOX 655 PROCTORVILLE, OHIO 45669		RES USE (					
PARCEL-ID 18-093-0100.000	2,220	25,900	28,120				
	HOMESITE VA 2,190	25.900	28,090				
ESTEP, HOWARD FRANKLIN & PATR RT. 4 BOX 654	0000.01A	RES USE					
PROCTORVILLE, OHIO 45669-000 PARCEL-ID 18-093-0200.000	110	00	110				
ESTEP, HOWARD FRANKLIN & PAIR	115-01-27 TOL	PLAT					
RI. 4 BOX 654 PROCTORVILLE, OHIO 45669-00 PARCEL-ID 18-093-0300.000	0 0001.00A	RES USE					
	2,220	16,480	18,700				
	and the second second						
						6	

.

OWNER'S NAME MAILING ADDRESS	LAND	DESCRIPTION MPROVEMENTS T	OTAL VALUE	TAXES CHA	RGED	DECEMBER TAXES	PENALTY	JUNE TAXES	PENALTY	PAGE NO TOTAL DELINQUENT	C.D.	мемо
	HOMESITE VA	LUE LISTED B	ELOW									
FULKS, NORMAN P. & NELL F. RT. 4 BCX 656 HOLIDAY D PROCTORVILLE, DHIO 45669-000 PARCEL-ID 18-093-0400.000	15-01-27 731 UNRECORDED	16,480 ,732 PLAT LO PLAT RES USE C	T 7		••••••	••••••	•••••	••••••	••••••	••••••	•••••	
	HOMESITE VA	18,190 LUE LISTED B 15,670	20,410 ELOW 17,890			~	R					
HAGER, CAVID & DOTTY R. 4 BOX 657 PROCTORVILLE, OH. 45669 PARCEL-ID 18-093-0500.000		.732 PT. LOT	8	••••••	•••••		19 Me	88		••••••	••••••	
THE REPORT OF THE	2,220 HOMESITE VA 2,220	9,580 LUE LISTED B 9,580	11,800 EL OW 11,800			/ \-		- (				
MORELAND, JAMES L. & EDNA L. RT. 4 BOX 658 PROCTORVILLE, OHIO 45669-000 PARCEL-ID 18-093-0600.000	15-01-27 731 UNRECORDED	732 LOT 9		•••••	•••••					••••••	••••••	
	HOMESITE VA	12,900 LUE LISTED B 12,900										
NIREMAN, PAUL & BONNIE RT. 4 BOX 666 PROGTORVILLE, OH.	15-01-27 731 UNRECORDED	,732 LOT 10 PLAT	ALC: NO.	•••••	•••••					••••••	•••••	
ARCEL-ID 18-093-0700.000	0001.00A 4,470	RES USE C	57,360									
UNDIFF, JACK W. & BOBBIE C. P.C. BOX 517 PROCTORVILLE, OHIO 45669	15-01-27 731 UNRECORDED 0001.50A	,732 PT LOT PLAT RES USE C		•••••						•••••	••••••	
ARCEL-ID 18-093-0800.000	3,340	00	3,340									
UNDIFF, JACK W. & BOBBIE C. P.C. BOX 517	15-01-27 731 154-361 ON	8732 PT. LOT HOLIDAY DR X	12-	•••••	••••••	•••••	••••••		••••••	•••••	••••••	
	• 0001.00A 6,320	RES USE C	ODE 510									
	HOMESITE VA 6,320	LUE LISTED B 15,630	ELOW 21,950									
P.O. BOX 517 PROCTORVILLE, OHIO 45669		,732 PT. LOT DR. X 280' U RES USE C	NRECOR									
ARCEL-ID 18-093-1000.000	. 200	00	200							-		
EFFERS, ARTHUR C. & JUDY M. C/O ARTHUR JEFFERS RT. 4 BCX 660	15-01-27 731 0000.74A	,732 PT. RES USE C	ODE 511		•••••	••••••	•••••	•••••		•••••	••••	
PROCTORVILLE, OHIO 45669 ARCEL-ID 18-093-1100.000	2,050 HOMESITE VA 2,050	24,870 LUE LISTED B 24,870	26,920 EL OW 26,920	Michael	5. 9	VAMIE	L.N	ester	WD			
a harring a start					ALTIN							



.

•

